

Agenda

of the

General Meeting

Held in the Warren Truss Chamber 45 Glendon Street Kingaroy

on Wednesday, 20 May 2020

Commencing at 9.00 am

Chief Executive Officer: Mark Pitt

	Our Vision "South Burnett Region, working together building a strong, vibrant and safe community"				
Our A C H	Values Accountability: Community: Harmony:	We accept responsibility for our actions and decisions in managing the regions resources. Building partnerships and delivering quality customer service. Our people working cooperatively to achieve common goals in a supportive and safe environment.			
L	Innovation:	Encouraging an innovative and resourceful workplace.			
Е	Ethical Behaviour:	We behave fairly with open, honest and accountable behaviour and consistent decision- making.			
V E	Vision: Excellence:	This is the driving force behind our actions and responsibilities. Striving to deliver excellent environmental, social and economic outcomes.			
-		Carving to deriver execution environmental, social and economic balcomes.			

SOUTH BURNETT REGIONAL COUNCIL AGENDA

Wednesday, 20 May 2020

ORDER OF BUSINESS:

1.	LEAVE OF ABSENCE1
2.	Prayers1
3.	RECOGNITION OF TRADITIONAL OWNERS1
4.	CONFIRMATION OF MINUTES OF PREVIOUS MEETING1
4.1	South Burnett Regional Council Minutes1
5.	DECLARATION OF INTEREST16
6.	PETITIONS / PRESENTATIONS16
7.	PORTFOLIO – SOCIAL & CORPORATE PERFORMANCE, PEOPLE & CULTURE, COMMUNICATIONS/MEDIA, FINANCE AND ICT16
7.1	Social & Corporate Performance, People & Culture, Communications/Media, Finance and ICT Portfolio Report
7.2	Monthly Financial Report including Third Quarter Review of 2019/20 Operating and Capital Budgets
7.3	Sundry Debtors Write-Off
7.4	Disposal of Assets Policy Review - May 2020
7.5	Minutes of the Audit Advisory Committee Meeting held on Thursday 27 February 2020
7.6	Recommending the Date, Time and Location for the Special Budget Meeting Of
7.0	Council
7.7	Media Relations Policy
7.8	Corporate and Community Plan Review
7.9	Appointment of Directors to the Board of Directors of South Burnett Community Hospital Foundation Limited (SBCHF)
8.	Portfolio - Roads & Drainage161
8.1	Roads & Drainage Portfolio Report
8.2	Alford Street Carpark
8.3	Bridge Renewal Program165
9.	PORTFOLIO - COMMUNITY, ARTS, HERITAGE AND SPORT & RECREATION
9.1	Community, Arts, Heritage, Sport and Recreation Portfolio Report
10.	PORTFOLIO – RURAL SERVICES, NATURAL RESOURCE MANAGEMENT, PLANNING, COMPLIANCE SERVICES
10.1	Rural Services, Natural Resource Management, Planning and Compliance Services Portfolio Report
11.	PORTFOLIO – LOCAL DISASTER MANAGEMENT, WATER & WASTEWATER, WASTE 170
11.1	Local Disaster Management, Water, Waste Water and Waste Management Portfolio Report
12.	Portfolio – Rural Resilience, Parks & Gardens, Property & Facility Management, Indigenous Affairs171
12.1	Rural Resilience, Parks & Gardens, Property & Facility Management and Indigenous Affairs Portfolio Report

13.	Portfolio – Economic Development – (Industry, Agriculture, Wat Tourism)	•
13.1	Economic Development Portfolio Report	172
13.2	South Burnett Tourism Advisory Committee February 2020 Minutes	173
14.	CONSIDERATION OF NOTICES OF MOTION	
15.	INFORMATION SECTION	
15.1	List of Correspondence Pending Completion of Assessment Report	
15.2	Delegated Authority Report	
16.	CONFIDENTIAL SECTION	
16.1	Technology One	182
16.2	Insurance Claim	

1. Leave Of Absence

Nil.

2. Prayers

A representative of the Kingaroy District Ministers Association/Barambah Ministers Association, offered prayers for Council and for the conduct of the Council meeting.

3. Recognition of Traditional Owners

4. Confirmation of Minutes of Previous Meeting

4.1 South Burnett Regional Council Minutes

Précis

Confirmation of Minutes of meeting of the South Burnett Regional Council held in the Warren Truss Chamber, 45 Glendon Street Kingaroy.

Officer's Recommendation

That the minutes of the previous meeting held on Wednesday 29 April 2020 as recorded be confirmed.



Minutes

Of The

General Council Meeting

Held in the Warren Truss Chamber, 45 Glendon Street Kingaroy

On Wednesday 29 April 2020

Chief Executive Officer: Mark Pitt



SOUTH BURNETT REGIONAL COUNCIL MINUTES

Wednesday 29 April 2020

ORDER OF BUSINESS:

1,	LEAVE OF ABSENCE1
2.	(A) PRAYERS1
	(B) ACKNOWLEDGEMENT OF COUNTRY 1
3.	CONFIRMATION OF MINUTES OF PREVIOUS MEETING1
3.1	South Burnett Regional Council Minutes1
3.2	South Burnett Regional Council Post Election Minutes1
4.	DECLARATION OF INTEREST
5.	PORTFOLIO - ECONOMIC DEVELOPMENT AND CORPORATE PERFORMANCE
5.1	Councillor Statement
5.2	ECONOMIC DEVELOPMENT (ED)
5.2.1	ED - 2681889 - Economic Development 2020- Marketing Plan
5.3	CORPORATE PERFORMANCE (CP)2
5.3.1	CP - 2681976 - Adoption of Portfolio Representative Policy2
5.3.2	CP - 2682224 - Assignment of Councillor Portfolio Representation
5.3.3 and C	CP - 2682021 - Appointment of Councillor Representatives on Council Committees other Organisations
5.3.4 (LGA	CP - 2682018 - Election of the Local Government Association of Queensland's Q) Executive District Representative
5.3.5	CP - 2682016 - Adoption of the Expenses Reimbursement Policy for Councillors 5
5.3.6	CP - 2681981 - Adoption of Councillor Code of Conduct Policy
5.3.7	CP - 2682005 - Adoption of Acceptable Request Guidelines
5.3.8 Progr	CP - 2682014 - Annual Operational Plan 2019/2020 Implementation Third Quarter ess Report
6.	PORTFOLIO - ROADS & DRAINAGE
6.1	Councillor Statement
7.	PORTFOLIO - COMMUNITY, ARTS, TOURISM AND HEALTH SERVICES
7.1	Councillor Statement
8.	PORTFOLIO - PLANNING & PROPERTY
8.1	Councillor Statement
9.	PORTFOLIO - WATER, WASTE WATER, WASTE MANAGEMENT, SPORT & RECREATION 7
9.1	Councillor Statement
9.2	WATER & WASTE WATER (W&WW)
9.2.1	W&WW - 2680410 - Water and Sewerage Declared Service Areas
9.2.2 Water	W&WW - 2680553 - South Burnett Regional Council Customer Service Standards and Wastewater 5 Year Review
10. Indigenc	PORTFOLIO - NATURAL RESOURCE MANAGEMENT, RURAL SERVICES, PARKS AND DUS AFFAIRS
10.1	Councillor Statement
11.	PORTFOLIO - FINANCE, ICT & HUMAN RESOURCES

SOUTH BURN	ETT REGIONAL COUNCIL GENERAL MEETING – MINUTES – WEDNESDAY 29 APRIL 2020
11.1	Councillor Statement
11.2	FINANCE (F)
	1 F - 2681898 - Monthly Financial Report Including Third Quarter Review of 2019/20 ating and Capital Budgets
11.2.2	F - 2682025 - Revenue Policy for the Financial Year Ending 30 June 2021
11.2.3	3 F - 2681957 - Fees and Charges Schedule10
11.2.4 2019	 F - 2681659 - Sale of Land for Overdue Rates Update - Auction Held 19 November 10
12.	CONSIDERATION OF NOTICES OF MOTION
13.	INFORMATION SECTION (IS)
13.1	IS - 2673757 - List of Correspondence Pending Completion of Assessment Report 10
13.2	IS - 2681808 - Delegated Authority Report
14.	CONFIDENTIAL SECTION

Minutes of the meeting of the South Burnett Regional Council, held in the Warren Truss Chamber, 45 Glendon Street Kingaroy on 29 April 2020 at 9.00am

PRESENT:

Councillors:

Cr BW Otto (Mayor), Cr RJ Frohloff, Cr GA Jones, Cr DA Potter, Cr KM Schumacher, Cr KA Duff, Cr SW Henschen

Council Officers:

Mark Pitt (Chief Executive Officer), Susan Jarvis (General Manager Finance & Corporate), Peter O'May (General Manager Community), Aaron Meehan (General Manager Infrastructure)

1. Leave Of Absence

Nil.

2. (a) Prayers

A representative of the Kingaroy District Ministers Association, Pastor Lyle Slinger, offered prayers for Council and for the conduct of the Council meeting.

(b) Acknowledgement of Country

3. Confirmation of Minutes of Previous Meeting

3.1 South Burnett Regional Council Minutes

Resolution:

Moved Cr DA Potter, seconded Cr GA Jones.

That the minutes of the previous meeting held on Wednesday 18 March 2020 as recorded be confirmed.

Carried 7/0 FOR VOTE - Councillors voted unanimously

3.2 South Burnett Regional Council Post Election Minutes

Resolution:

Moved Cr DA Potter, seconded Cr GA Jones.

That the minutes of the Post Election meeting held on Monday 20 April 2020 as recorded be confirmed.

Carried 7/0 FOR VOTE - Councillors voted unanimously

4. Declaration of Interest

Nil.

CONSIDERATION OF BUSINESS SECTIONS INCLUDING BUSINESS ARISING OUT OF MINUTES OF PREVIOUS MEETINGS

See Business Function Headings

5. Portfolio - Economic Development and Corporate Performance

5.1 Councillor Statement

Resolution:

Moved Cr RJ Frohloff, seconded Cr KA Duff.

That Cr Schumacher's Portfolio Statement be received

Carried 7/0 FOR VOTE - Councillors voted unanimously

5.2 Economic Development (ED)

Officer's Report

5.2.1 ED - 2681889 - Economic Development 2020- Marketing Plan

Resolution:

Moved Cr KA Duff, seconded Cr SW Henschen.

That the marketing plan be received for information and reviewed in light of COVID-19.

Carried 7/0 FOR VOTE - Councillors voted unanimously

5.3 Corporate Performance (CP)

Officer's Report

5.3.1 CP - 2681976 - Adoption of Portfolio Representative Policy

Resolution:

Moved Cr DA Potter, seconded Cr RJ Frohloff.

That Council adopts the Councillor Portfolio Representative Policy.

Carried 7/0 FOR VOTE - Councillors voted unanimously

5.3.2 CP - 2682224 - Assignment of Councillor Portfolio Representation

Resolution:

Moved Cr KA Duff, seconded Cr DA Potter.

That Council adopts the assignments of specific portfolios as:

Portfolio	Portfolio Councillor
Social & Corporate Performance People & Culture Communications/ Media Finance ICT	Mayor Brett Otto
Rural Resilience Parks & Gardens Property & Facility Management Indigenous Affairs	Cr Kathy Duff
Community Arts Heritage Sport & Recreation	Cr Danita Potter
Local Disaster Management Water Wastewater Waste	Cr Roz Frohloff
Economic Development - industry - agriculture - water security - tourism	Cr Kirstie Schumacher
Rural Services Natural Resource Management Planning Compliance Services	Cr Scott Henschen
Roads & Drainage	Cr Gavin Jones

Carried 7/0 FOR VOTE - Councillors voted unanimously

5.3.3 CP - 2682021 - Appointment of Councillor Representatives on Council Committees and Other Organisations

Resolution:

Moved Cr SW Henschen, seconded Cr RJ Frohloff.

That the following Councillors be appointed as the Council representatives to Council Committees and other organisations as listed below:

Committees for nomination of Councillor appointments	Councillor Membership	Councillor/s allocation
South Burnett Regional Council Audit Advisory Committee	2 Councillors with 1 appointed as the Chair	Mayor Brett Otto Cr Kirstie Schumacher
South Burnett Regional Council Australia Day Judging Panel	3 Councillors	Mayor Brett Otto Deputy Mayor Gavin Jones

Committees for nomination of Councillor appointments	Councillor Membership	Councillor/s allocation
and the second second	· · · · · · · · · · · · · · · · · · ·	Cr Kathy Duff
Blackbutt Pool Committee	Division 2 Councillor	Deputy Mayor Gavin Jones
Boondooma Homestead Management Advisory Committee	2 Councillors	Cr Kathy Duff Cr Scott Henschen
Burnett Inland Economic Development Organisation (BIEDO)	1 Councillor	Cr Kirstie Schumacher
South Burnett Community Police Consultative Committee	2 Councillors	Cr Danita Potter Cr Scott Henschen
Murgon Sports Association	1 Councillor	Cr Kathy Duff
Reconciliation Action Plan Committee	Mayor & 2 Councillors	Mayor Brett Otto Deputy Mayor Gavin Jones Cr Kathy Duff
South Burnett Community Consultative Committee (Health)	1 Councillors	Cr Danita Potter
South Burnett Community Network Committee (Interagency)	3 Councillors	Cr Danita Potter Cr Kathy Duff Cr Scott Henschen
Traffic Advisory Committee	3 Councillor	Deputy Mayor Gavin Jones Cr Scott Henschen Cr Roz Frohloff
Wide Bay Burnett Regional Organisation of Councils (WBBROC)	Mayor & Deputy Mayor	Mayor Brett Otto Deputy Mayor Gavin Jones
Wide Bay Burnett Regional Road Transport Group (WBBRRTG)	Mayor & Deputy Mayor	Mayor Brett Otto Deputy Mayor Gavin Jones
Wide Bay Burnett Regional Sport & Recreation Advisory Committee	Portfolio Councillor	Cr Danita Potter
South Burnett Tourism Advisory Committee	2 Councillors will be appointed to the Committee, 1- Council's Tourism Portfolio Holder who will perform the role of Committee Chairperson. 1 Councillor appointed to the Committee as Deputy Chair.	Cr Kirstie Schumacher Deputy Mayor Gavin Jones
Wide Bay Burnett Regional Arts Committee	Councillor	Cr Danita Potter
Kingaroy Stakeholder Consultative Group	Mayor	Mayor Brett Otto
South Burnett Local Drug Action Team	Portfolio Councillor	Cr Danita Potter
BIEDO Sub Committee - Ag Network	2 Councillor	Cr Kathy Duff Cr Kirstie Schumacher Cr Scott Henschen
Mundubbera – Jandowae Road Working Group	2 Councillors	Cr Kathy Duff Deputy Mayor Gavin Jones
South Burnett Drought Resilience Committee	2 Councillors	Cr Kathy Duff Cr Danita Potter

Carried 7/0

FOR VOTE - Councillors voted unanimously

South Burnett Regional Council General Meeting - Minutes - Wednesday 29 April 2020

5.3.4 CP - 2682018 - Election of the Local Government Association of Queensland's (LGAQ) Executive District Representative

Resolution:

Moved Cr KA Duff, seconded Cr DA Potter.

That Council:

- nominate Mayor Brett Otto to the Local Government Association of Queensland for the Executive District Representatives for 2020-2024 to represent Wide Bay and Burnett District; and
- 2. delegate Mayor Brett Otto and Deputy Mayor Gavin Jones to vote on behalf of South Burnett Regional Council at the Local Government Association of Queensland Executive Elections in June 2020.

Carried 7/0 FOR VOTE - Councillors voted unanimously

5.3.5 CP - 2682016 - Adoption of the Expenses Reimbursement Policy for Councillors

Resolution:

Moved Cr RJ Frohloff, seconded Cr GA Jones.

That Council adopt the Expenses Reimbursement Policy for Councillors.

Carried 7/0 FOR VOTE - Councillors voted unanimously

5.3.6 CP - 2681981 - Adoption of Councillor Code of Conduct Policy

Resolution:

Moved Cr DA Potter, seconded Cr GA Jones.

That Council adopt the Councillor Code of Conduct Policy.

Carried 7/0 FOR VOTE - Councillors voted unanimously

5.3.7 CP - 2682005 - Adoption of Acceptable Request Guidelines

Resolution:

Moved Cr DA Potter, seconded Cr KA Duff.

That Council adopt the Acceptable Request Guidelines Policy.

Carried 7/0 FOR VOTE - Councillors voted unanimously

5.3.8 CP - 2682014 - Annual Operational Plan 2019/2020 Implementation Third Quarter Progress Report

PROCEDURAL MOTION:

Moved Cr KA Duff, seconded Cr DA Potter.

That the previous item lay on the table until the May meeting.

The Procedural motion was withdrawn with the consent of the mover and seconder and the leave of the meeting.

Resolution:

Moved Cr GA Jones, seconded Cr SW Henschen.

That Council adopt the Annual Operational Plan 2019/2020 Implementation Third Quarter Progress Report for the period 1 July 2019 to 31 March 2020.

Carried 7/0 FOR VOTE - Councillors voted unanimously

6. Portfolio - Roads & Drainage

6.1 Councillor Statement

Resolution:

Moved Cr DA Potter, seconded Cr RJ Frohloff.

That Cr Jones's Portfolio Statement be received.

Carried 7/0 FOR VOTE - Councillors voted unanimously

7. Portfolio - Community, Arts, Tourism and Health Services

7.1 Councillor Statement

Resolution:

Moved Cr DA Potter, seconded Cr GA Jones.

That Cr Potter's Portfolio Statement be received.

Carried 7/0 FOR VOTE - Councillors voted unanimously

8. Portfolio - Planning & Property

8.1 Councillor Statement

Resolution:

Moved Cr SW Henschen, seconded Cr KA Duff.

That Cr Henschen's Portfolio Statement be received.

Carried 7/0 FOR VOTE - Councillors voted unanimously

9. Portfolio - Water, Waste Water, Waste Management, Sport & Recreation

9.1 Councillor Statement

Resolution:

Moved Cr RJ Frohloff, seconded Cr KA Duff.

That Cr Frohloff's Portfolio Statement be received.

Carried 7/0 FOR VOTE - Councillors voted unanimously

9.2 Water & Waste Water (W&WW)

Officer's Reports

9.2.1 W&WW - 2680410 - Water and Sewerage Declared Service Areas

Resolution:

Moved Cr KA Duff, seconded Cr DA Potter.

It is recommended that Council declare the additional water supply and sewerage service areas as follows and that Council, as registered Service Provider (491), is responsible for the provision of the services within these areas, including the operation and maintenance of the water and sewerage infrastructure that provide these services:

Potable Water Supply Service Area	Extent of Service Area	
Yallakool Water Supply Service Area	Maps – Water Service Area Yallakool	
Sewerage Service Area	Extent of Service Area	
Sewerage Service Area Boondooma Sewerage Service Area	Extent of Service Area Maps – Sewerage Service Area Boondooma	

In addition, it is recommended that Council adopt the current boundary extents for the declared Water Supply and Sewerage Service areas for the 2020-2021 financial year, as provided in the attached report Development of Water Service Areas and Sewerage Service Areas (Morris Water 2020) and subsequent maps of the services areas, as follows:

Potable Water Supply Service Area	Extent of Service Area	
Blackbutt Water Supply Service Area	Maps ¹ – Water Service Area Blackbutt	
Boondooma Water Supply Service Area	Maps ¹ – Water Service Area Boondooma	
Kingaroy Water Supply Service Area	Maps ¹ – Water Service Area Kingaroy Region & Water Service Area Kingaroy Town	
Murgon Water Supply Service Area	Maps ¹ – Water Service Area Murgon	
Nanango Water Supply Service Area	Maps ¹ – Water Service Area Nanango	
Proston Water Supply Service Area	Maps ¹ – Water Service Area Proston (Town)	
Wondai Water Supply Service Area	Maps ¹ – Water Service Area Wondai & Maps ¹ – Water Service Area Tingoora	
Yallakool Water Supply Service Area	Maps ¹ – Water Service Area Yallakool	

Notes: 1 Refers to Maps contained in Appendix A-Water Service Areas of Development of Water Service Areas and Sewerage Service Areas

Non-Potable Water Supply Service Area	Extent of Service Area
Kumbia Water Supply Service Area	Maps – Water Service Area Kumbia
Proston Rural Water Supply Service Area	Maps – Water Service Area Proston (Region) & Maps – Water Service Area Proston (Rural)
Wooroolin Water Supply Service Area	Maps – Water Service Area Wooroolin

Notes: 1 Refers to Maps contained in Appendix A-Water Service Areas of Development of Water Service Areas and Sewerage Service Areas

Sewerage Service Area	Extent of Service Area
Blackbutt Sewerage Service Area	Maps ² – Sewerage Service Area Blackbutt
Boondooma Sewerage Service Area	Maps ² – Sewerage Service Area Boondooma
Kingaroy Sewerage Service Area	Maps ² – Sewerage Service Area Kingaroy
Murgon Sewerage Service Area	Maps ² – Sewerage Service Area Murgon
Nanango Sewerage Service Area	Maps ² – Sewerage Service Area Nanango
Proston Sewerage Service Area	Maps ² – Sewerage Service Area Proston (Town)
Wondai Sewerage Service Area	Maps ² – Sewerage Service Area Wondai
Yallakool Sewerage Service Area	Mans ² – Sewerage Service Area Yallakool

 Yallakool Sewerage Service Area
 Maps – Sewerage Service Areas and Sewerage

 Notes: 2 Refers to Maps contained in Appendix B – Sewerage Service Areas or Development of Water Service Areas and Sewerage

 Service Areas

The Development of Water Service Areas and Sewerage Service Areas (Morris Water 2020) report details the extent of the service areas and the reasons used for establishing the boundary extents. The service area maps are to be reviewed and updated as necessary each financial year.

Carried 7/0 FOR VOTE - Councillors voted unanimously

9.2.2 W&WW - 2680553 - South Burnett Regional Council Customer Service Standards Water and Wastewater 5 Year Review

Resolution:

Moved Cr RJ Frohloff, seconded Cr DA Potter.

That the South Burnett Regional Council – Customer Service Standards: Water and Wastewater be adopted.

Carried 7/0 FOR VOTE - Councillors voted unanimously

10. Portfolio - Natural Resource Management, Rural Services, Parks and Indigenous Affairs

10.1 Councillor Statement

Resolution:

Moved Cr KA Duff, seconded Cr DA Potter.

That Cr Duff's Portfolio Statement be received.

Carried 7/0 FOR VOTE - Councillors voted unanimously

11. Portfolio - Finance, ICT & Human Resources

11.1 Councillor Statement

Resolution:

Moved Cr BW Otto, seconded Cr RJ Frohloff.

That Mayor Otto's Portfolio Statement be received.

Carried 7/0 FOR VOTE - Councillors voted unanimously

11.2 Finance (F)

Officer's Reports

11.2.1 F - 2681898 - Monthly Financial Report Including Third Quarter Review of 2019/20 Operating and Capital Budgets

PROCEDURAL MOTION:

Moved Cr KA Duff, seconded Cr KM Schumacher.

That the item lay on the table until the May General meeting.

Carried 7/0 FOR VOTE - Councillors voted unanimously

11.2.2 F - 2682025 - Revenue Policy for the Financial Year Ending 30 June 2021

Resolution:

Moved Cr DA Potter, seconded Cr KA Duff.

That in accordance with Section 193 of the Local Government Regulation 2012 the following Revenue Policy for the year ending 30 June 2021 be adopted.

Carried 7/0 FOR VOTE - Councillors voted unanimously

11.2.3 F - 2681957 - Fees and Charges Schedule

Resolution:

Moved Cr KA Duff, seconded Cr RJ Frohloff.

That the Fees and Charges listed be received and adopted effective from 1 July 2020 continuing in place until further reviewed by Council.

Carried 7/0 FOR VOTE - Councillors voted unanimously

11.2.4 F - 2681659 - Sale of Land for Overdue Rates Update - Auction Held 19 November 2019

Resolution:

Moved Cr DA Potter, seconded Cr KA Duff.

That this report be received and Council approve a write-off to the value of \$306,047.87 in unpaid rates and interest charges, plus \$2,250.47 in unpaid overgrown allotment charges, that were not cleared by the proceeds of the rates auction. Total requested write-off is valued at \$308,298.34.

Carried 7/0 FOR VOTE - Councillors voted unanimously

12. Consideration of Notices of Motion

No Report.

13. Information Section (IS)

13.1 IS - 2673757 - List of Correspondence Pending Completion of Assessment Report

Resolution:

Moved Cr DA Potter, seconded Cr KA Duff.

That the List of Correspondence Pending Completion of Assessment Report be received.

Carried 7/0 FOR VOTE - Councillors voted unanimously

13.2 IS - 2681808 - Delegated Authority Report

Resolution:

Moved Cr KA Duff, seconded Cr GA Jones.

That the Delegated Authority Report be received.

Carried 7/0 FOR VOTE - Councillors voted unanimously

14. Confidential Section

No Report.

There being no further business the meeting was declared closed at 10.48am.

MAYOR

5. Declaration of Interest

Nil.

6. Petitions / Presentations

Nil.

CONSIDERATION OF BUSINESS SECTIONS INCLUDING BUSINESS ARISING OUT OF MINUTES OF PREVIOUS MEETINGS

See Business Function Headings

- 7. Portfolio Social & Corporate Performance, People & Culture, Communications/Media, Finance and ICT
- 7.1 Social & Corporate Performance, People & Culture, Communications/Media, Finance and ICT Portfolio Report

Document Information

ECM ID 2685686

Author Mayor, South Burnett Regional Council

Date 15 May 2020

Précis

Social & Corporate Performance, People & Culture, Communications/Media, Finance and ICT Portfolio Report

Summary

Mayor Otto presented his Social & Corporate Performance, People & Culture, Communications/Media, Finance and ICT Portfolio Report to Council.

Officer's Recommendation

That Mayor Otto's Social & Corporate Performance, People & Culture, Communications/Media, Finance and ICT Portfolio Report to Council be received.

7.2 Monthly Financial Report including Third Quarter Review of 2019/20 Operating and Capital Budgets

Document Information

ECM ID	2686066
--------	---------

Author Manager Finance

Endorsed

By General Manager Finance and Corporate

Date 11 May 2020

Précis

Monthly Financial Report as at 30 April 2020 in conjunction with the third quarter review of Council's 2019/2020 operating and capital budgets.

Summary

The following information provides Council's position as at 30 April 2020. This includes a review of the 2019/2020 Budget undertaken as at 30 April 2020. The amended Operational Budget results in a net operating deficit of \$3,669,388.

Changes to the capital budget resulted in an increase of \$3,198,682 bringing the total available budget up to \$37,405,240.

Officer's Recommendation

That

- 1. in accordance with Section 204 of the *Local Government Regulation 2012*, Monthly Financial Report including Capital Works, Road Maintenance Expenditure and Works for Queensland (W4Q3) as at 30 April 2020 be received and noted.
- 2. in accordance with Section 170(3) of the Local Government Regulation 2012 the revised 2019/2020 operational and capital financial budgets be adopted.

Financial and Resource Implications

The revised budget maintains the link with achieving the Operational Plan 2019/2020 and is generally in line with the revenue and expenditure priorities of the Original Budget as adopted by Council on 24 June 2019.

Link to Corporate/Operational Plan

EXC1.1 Ensure Council's financial management planning is based on realistic, sustainable, equitable policies and practices.

Communication/Consultation (Internal/External)

Budgets were reviewed by the relevant budget manager.

Legal Implications (Statutory Basis, Legal Risks)

The budget review has been undertaken in accordance with Section 170(3) of the Local Government Regulation 2012.

Monthly financial report prepared in accordance with Section 204 of the Local Government Regulation 2012.

Policy/Local Law/Delegation Implications

Budget reviews allows expenditure to be incurred by delegation or approval of Council.

Asset Management Implications

Depreciation is used as a source of funds to enable capital expenditure. The Asset Registers for all Asset Classes will be adjusted as required for capital projects when the expenditure is transferred from Work in Progress.

Report

At the April General Meeting it was voted unanimously to lay the Monthly Financial Report including Third Quarter Review of 2019/20 Operating and Capital Budgets on the table until the May General Meeting.

TitleF - 2681898 - Monthly Financial Report Including Third Quarter Review of 2019/20Operating and Capital Budgets

Officer's Recommendation

That in accordance with Section 204 of the Local Government Regulation 2012, the Monthly Financial Report including Capital Works, Road Maintenance Expenditure and Works for Queensland (W4Q3) as at 31 March 2020 be received and noted.

That in accordance with Section 170(3) of the Local Government Regulation 2012 the revised 2019/20 operational and capital financial budgets be adopted.

PROCEDURAL MOTION:

Moved Cr KA Duff, seconded Cr KM Schumacher.

That the previous item lay on the table until the May General meeting.

Carried 7/0 FOR VOTE - Councillors voted unanimously

Please see attached April meeting reports inclusive of third quarter budget revision.



South Burnett Regional Council Monthly Financial Report Interim April 2020



Executive Summary

This monthly report is designed to illustrate the financial performance and position of South Burnett Regional Council compared to the proposed third quarter budget, at an organisational level, for the period ended 30 June 2020. This financial report is prepared based on <u>interim</u> financial results as at 30 April 2020.

Overall, recurrent revenue is tracking high at 91% due to the rates being levied in February and the timing of the rates write offs which will be processed in the next month.

Fees and charges and rental income are also tracking high at 99% and 97% respectively due to the timing of applications and annual invoices/ registrations. Due to the impact of COVID-19 on the economy we do not anticipate receiving any more substantial fees and charges by 30 June 2020.

Overall, recurrent expenditure is tracking on target at 83%. Materials and Services is tracking high at 86% mainly due to the timing of end of year provision adjustments and the credit for the adjustment in KPMG fees relating to the fuel tax credit claim. There are also a number of annual invoices that have been paid. This will be monitored by finance through to year end.

Finance costs are still tracking slightly low at 63% due to the number of end of year adjustments that will be performed at 30 June 2020, including landfill and gravel provisions.

It should be noted that:

- Whilst Depreciation is tracking on target, the processing of WIP and disposals remains underway for Roads, Fleet and ICT which may impact the final year-end balance.
- Employee benefits is tracking on target however the amount of capitalised wages, end
 of year adjustments and EB negotiations will affect the final June numbers.
- Cash and Cash Equivalents are sitting at \$46.6m. This is high due to the rates discount ending last month. This balance will decrease over the next few months as revenue streams reduce to a minimum.

AR Debtors 90-day balance has significantly reduced this month with the Niagara Road Project payments being drawn down from Trust. While debt collection has been temporarily suspended due to the impact of COVID-19 outstanding debts are still being monitored and followed up internally.

Rate in arrears in currently \$7.263m or 12.8%. This has again decreased since the previous month.

The current monthly ratios are tracking on target, except for the operating cash ratio, which is sitting above the target benchmark. This is due to the spike in trade and other receivables from the February rate run.

Of the total available capital budget of \$37.4m, 70% has been spent to date including committed costs.

Road maintenance has increased approximately \$677k from March to a total actual and committed cost of \$5.404m.

Works for Queensland has \$3.078m of actuals to date with a further \$809k in committed costs. The next milestone claim has been submitted with the \$1.8m expected to be received within the next month.

The external audit plan has been finalised and Council's first interim audit is currently underway with auditors commencing their first interim audit remotely on 27 April 2020. The next visits are scheduled for May and September 2020.

Council is in the process of preparing the 2020/21 original budget.

	CUTIVE SUMMARY	
1.0	THIRD QUARTER BUDGET REVISION	
	1.1 OPERATING BUDGET	
	1.1.1 Income Statement	
	1.1.2 Balance Sheet	
2.0	1.2 CAPITAL BUDGET	
2.0	and a manager provide the relation of the second	and a class start, and
	2.1 REVENUE	
	2.1.1 Rates Levies and Charges	
	2.1.2 Fees and Charges	
	2.1.3 Rental Income	
	2.1.4 Interest Received	
	2.1.5 Sales Revenue	
	2.1.6 Other Income	
	2.1.7 Operational Grants 2.1.8 Capital Grants	
	2.2 Expenditure	
	2.2.1 Employee Benefits	
	2.2.2 Materials and Services	
	2.2.3 Finance Costs	
	2.2.4 Depreciation	
	2.2.5 Capital Expense	
3.0	INTERIM STATEMENT OF FINANCIAL POSITION (BALANCE S	SHEET)
	3.1 CURRENT ASSETS	
	3.1.1 Cash and Cash Equivalents	
	3.1.2 Trade and Other Receivables	
	3.1.3 Inventories	
	3.2 NON-CURRENT ASSETS	
	3.2.1 Trade and Other Receivables	
	3.2.2 Property, Plant and Equipment	
	3.2.3 Intangible Assets	
	3.3 LIABILITIES	
	3.3.1 Trade and other Payables	
	3.3.2 Borrowings	
	3.3.3 Provisions	
4.0	3.3.4 Other Liabilities	
4.0	3.3.4 Other Liabilities	
4.0 5.0	3.3.4 Other Liabilities	
	3.3.4 Other Liabilities	
5.0	3.3.4 Other Liabilities INTERIM CASH FLOW INTERIM CHANGES IN EQUITY	
5.0 6.0	3.3.4 Other Liabilities INTERIM CASH FLOW INTERIM CHANGES IN EQUITY FINANCIAL RATIOS	

1.0 Third Quarter Budget Revision

Third quarter review of Council's 2019/20 operating and capital budgets.

1.1 Operating Budget

1.1.1 Income Statement

A review of the 2020 Income Statement budget has been undertaken as at 30 April 2020. The proposed operational budget results in an operating deficit of \$3,669,388.

The table below shows the proposed changes compared to the second quarter budget:

	19/20 Amended	Budget (BUD2)	19/20 Proposed	Budget (BUD3)	Variance		Operating
	REVENUE	EXPENDITURE	REVENUE	EXPENDITURE	REVENUE	EXPENDITURE	(Surplus)/Deficit
General Operations	61,432,694	64,274,650	60,546,624	64,642,751	885,070	368,101	4,096,127
Plant & Fleet	8,723,060	8,813,537	8,723,060	8,973,795		160,258	250,735
Sewerage	6,420,654	6,239,136	6,595,453	6,236,936	174,799	2,200	358,517
Water	- 10,612,857	10,245,332	- 10,836,766	10,708,978	223,909	463,646	- 127,788
Waste	5,462,178	4,940,950	5,820,823	5,659,654	358,645	718,704	161,169
Activated Events			30,000		30,000		30,000
TOTAL	- 92,651,442	94,513,604	- 92,552,726	96,222,114 -	98,717	- 1,708,509	3,569,388

Main Changes

The operating deficit for the third quarter review increased by \$1,807,226 over the second quarter. A summary of the main changes are listed below:

- Decrease to rates, levies and charges of \$372,855:
 - Reduction to general rates revenue \$464,472 relating to rates write-offs due to sale of property in arrears and rates refunds due to property amalgamation/splits;
 - Decrease \$8,383 relating to minor changes to discount/pensioner remissions; and
 - Increase to rates revenue within waste \$100,000 to match actual revenue received, partially offsets increase in contractors.
- Decrease to Fees and Charges \$265,121:
 - Decrease \$789,012 in tourist park income due to parks being closed by COVID-19 restrictions, unknown when parks will reopen;
 - Decrease \$50,000 in internment plot reservation application;
 - Increase \$28,000 in Animal Registration Fees;
 - Increase \$109,910 in compliance income i.e. building application fees and plumbing fees to reflect higher demand earlier in the year;
 - Increase \$247,635 in the Waste department to offset the increase in materials and services previously budgeted for as net revenue;
 - Increase \$182,460 water sales and water and wastewater connections not previously budgeted for; and
 - Increase \$5,886 other minor adjustments across all departments.
- Increase to Other Income \$373,119:
 - Increase \$108,516 for storm damage insurance claim;
 - Increase \$148,500 to tourist park other income, relating to kiosk income which is now split, previously recognised in accommodation 'fees and charges';

Monthly Financial Report | Interim April 2020

	 Increase \$110,339 Kingaroy Wastewater for the sale of irrigation produce, n previously budget for; and
	 Increase \$5,764 other minor adjustments across all departments.
•	Increase to Operational Grants, Subsidies, Contributions and Donations \$179,3
	to reflect a number of smaller grants received to date and not previously budgeted for
•	Increase to Capital Grants, Subsidies, Contributions and Donations \$3,443,247:
	 \$2,265,000 Capital contribution for Niagara Road Project not previously budget for;
	 \$2,460,000 Roads to Recovery not previously budgeted for; and
	 Reduction of \$1,281,753 to other capital grants, mainly W4Q3, to correctly reflection of expected receipt of milestone payments
•	Increase to Materials and Services \$509,152:
	 (\$256,033) Credit adjustment to materials and services for the adjustment to landfill and gravel restoration provision;
	 Increase in contractors within the Water department \$438,706, of which \$347,77 is funded by restricted cash as it relates to MIPP grant revenue received a unspent in 2018/19 remaining \$90,909 offset by an increase in operational gran
	 Increase in contractors \$159,324 within the Waste department, partially offset an increase to rates revenue;
	 Increase in commercial waste expenses \$200,465 offset by an increase commercial tip fees 'fees and charges' (this relates to the State Waste Levy a will be monitored and reconciled at year end);
	 Increase of \$130,557 within NRM and Parks partially offset by a reduction \$99,824 in internal plant hire mainly due to the changing demands of the department. The drought caused an extended period of low mowing requirement since rain the demand is high therefore external contractors and labour hire has been engaged to keep up with workload;
	 Increase \$23,075 additional budget required to cover refund of Fuel Tax Credit Review;
	 Decrease \$183,000 within Tourist Parks to partially offset the reduction in revenue. As the parks are closed cost savings have been identified including the following reductions; \$43k managers entitlements as their duties have reduced caretaker, \$67k kiosk stock purchases, \$45k electricity, \$20k fuel purchases an \$8k materials; and
	 Decrease \$3,942 other minor adjustments across all departments.
	Increase to Finance costs \$977,743:
	• \$107,559 Land tax bill;
	\$725,300 Landfill and gravel restoration provision (including provision unwinding
	and change in discount rate);
	 \$136,108 Expected Credit Loss Allowance (bad debts provision 2020/21); and
	 \$8,776 Minor adjustments to bank fees and loan interest.

Increase in depreciation \$277.639 split between:

- Buildings \$62,705;
- Transport \$11,437;
- Intangibles \$62,254;
- Plant and Fleet \$137,183;
- Sewerage (\$27,736) and Water \$24,940; and
- Waste \$6,856.
- Increase to Capital Expenses \$6,512,986 to reflect loss on disposal of assets.

It should be noted that of the \$2,086,933 increase, non-cash items make up \$883k of the balance with a further \$348k being funded from restricted cash.

1.1.2 Balance Sheet

A review of the 2020 balance sheet budget has been undertaken as at 30 April 2020. The main changes made to the balance sheet are listed below:

- Decrease to cash and cash equivalents \$3m and an increase to trade and other receivables \$2m as Council does not anticipate to receive its originally anticipated payments due to the impact of COVID-19;
- Decrease to property, plant and equipment reflecting the third quarter capex revision; and
- Increase in current and non-current provision \$1.76m to reflect the review that finance undertook anticipating end of year adjustments to landfill and gravel restoration provisions and long service leave provisions.
- 1.2 Capital Budget

The Capital Budget third quarter revision report is attached with an overall adjustment made of \$3,198,681.54.

There were some minor changes between projects within the buildings asset class resulting in an overall decrease of \$50,000. The Waste department also decreased their budget by \$32,103 and there were no changes in Plant and ICT.

Works had an overall increase of \$3,280,785. This is made up of a \$2,000,000 adjustment for Niagara Road which is fully funded under the Coopers Gap Local Roads Infrastructure Agreement. The remaining increases relate to Roads to Recovery Drought Funding and Transport Infrastructure Development (TIDS), all of which are funded through Capital Grants. Works had a number of other adjustments between approved projects.

Water and Wastewater had a number of minor changes between projects however no change overall for these departments.

Monthly Financial Report | Interim April 2022

		nplete			
	2020 \$	Original Budget \$	Amended Budget \$	Proposed Budget \$	Varian %
Income				-	
Revenue					
Recurrent Revenue					
Rates, Levies and Charges	49,297,080	49,280.421	49,280,421	48,907,566	101%
Fees and Charges	3,534,457	3,820,174	3,820,174	3,555,053	99%
Rental Income	467,786	478,066	478,066	484,341	97%
Interest Received	929,323	1.071,653	1,071,653	1,108,153	
Sales Révenue	1,727,406	3,080,551	3,080,551	3,080,551	56%
Other Income	759,675	598,202	598,202	971,321	78%
Grants, Subsidies, Contributions and Donalion		7,756,779	8,001,363	8,180,753	41%
	60,110,671	66,085,846	66,330,430	66,287,739	91%
Capital Revenue		1 700 701	1 708 201	0 547 555	-
Grants, Subsidies, Contribution and Donations		4,783,791	4,783,791	8,227,038	72%
Total Income	66,054,700	70,869,637	71,114,221	74,514,776	89%
Expenses					
Recurrent Expenses	A.A. 6	1 . A	1.19.00.00	Sec. A	
Employee Benefits	19,259,067	23,039,167	23,076,868	23,076,869	83%
Materials and Services	20,748,351	23, 106, 138	23,635,233	24,144,385	86%
Finance Costs	1,894,649	2,048,815	2,048,815	3,026,558	63%
Depreciation and Amortisation	16,273,371	19,431,676	19,431,676	19,709,315	83%
	58,175,437	67,625,796	68,192,592	69,957,127	83%
Capital Expense	6,379,602	(457,202)	(457.202)	6,055,784	105%
Total Expense	64,555,040	67,168,594	67,735,390	76,012,911	85%
Net Result	1,499,660	3,701,043	3,378,831	(1,498,134)	_
Net Operating Result	1,935,233	(1.539,950)	(1.862,162)	(3,669,388)	-

2.1 Revenue

2.1.1 Rates Levies and Charges

This item shows South Burnett Regional Council's total net income from general rates, service charges (water, sewerage and waste) and special charges.

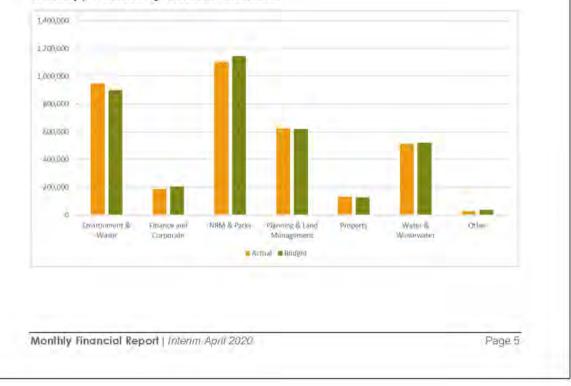
Rate or Charge	ACTUALS 2019/2020		ORIGINAL BUDGET 2019/2020	AMENDED BUDGET 2019/2020		PROPOSED BUDGET 2019/2020
General Rates	\$ 28,495,026	\$	28,779,471	\$ 28,779,471	S	28,315,000
Water Charges	\$ 9,982,491	\$	9,673,161	\$ 9,673,161	\$	9,673,161
Sewerage Charges	\$ 5,726,614	\$	5,775,952	\$ 5,775,952	\$	5,775,952
Waste Collection Charges	\$ 2,215,293	\$	2,136,701	\$ 2,136,701	\$	2,236,701
Community Rescue and Evacuation Levy	\$ 69,444	S	73,975	\$ 73,975	\$	69,500
Waste Management Levy	\$ 2,615,844	\$	2,639,086	\$ 2,639,086	\$	2,639,086
Memerambi Estate Levies	\$ 192,368	\$	202,075	\$ 202,075	\$	198,167
Total	\$ 49,297,080	\$	49,280,421	\$ 49,280,421	\$	48,907,566

As at 30 April 2020, rates, levies and charges are tracking slightly over by 1% due to the timing of the rates write off which will be processed in the next month.

2.1.2 Fees and Charges

User charges are for the recovery of service delivery costs through the charging of fees to users of Council services. Fees are determined in two categories; regulatory and commercial.

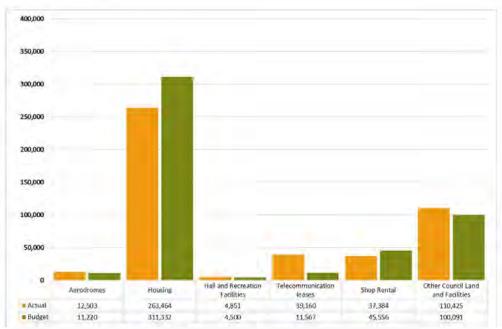
As at 30 April 2020, fees and charges are tracking high at 99%. Annual fees from animal registrations and seasonal fluctuations in some areas (ie swimming pools) saw total budgeted income already having been recognised earlier in the year. Planning saw an influx in revenue in the first half of the year however low to no applications are expected in the next few months due to the impact of COVID-19. NRM and Parks are tracking slightly below budget due to cemetery plot fees being lower than forecasted.



2.1.3 Rental Income

Council operates various facilities from which it derives a rental income such as commercial premises, caravan parks, community housing and airport.

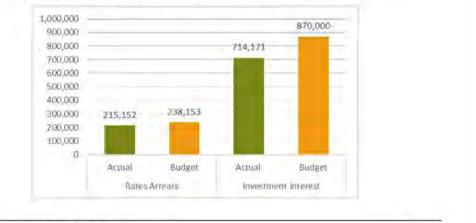
As at 30 April 2020, rental income is tracking high at 97%, which is due to the timing of annual rent invoices being issued.



2.1.4 Interest Received

Interest revenue includes interest on investments and rate arrears.

As at 30 April 2020, interest received is tracking slightly high at 84%. Council anticipates interest on rates in arrears will be effected by the impact of COVID-19 and that investment interest may be slightly under budget due to decreases in interest rates.



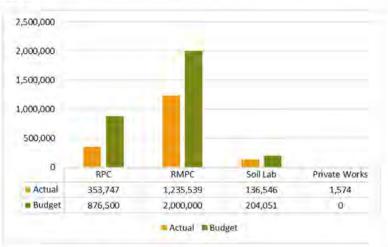
Monthly Financial Report | Interim April 2020

2.1.5 Sales Revenue

Sales revenue is income received from undertaking work for Main Roads, private works and recoverable works conducted by the Soil Laboratory.

As at 30 April 2020, sales revenue is tracking low at 56%. Infrastructure are currently in the process of submitting the March and April RMPC claims which total \$206,032 and \$251,500 respectively.

RPC has 3 claims in process, two smaller claims worth \$35k and a large claim of \$236k to be claimed in May. The \$236 is the first claim of a larger project with an anticipated final claim of \$264k by June.



2.1.6 Other Income

Other income is sundry income derived from all other sources.

As at 30 April 2020, other income is tracking under at 78%. Council is on target to meet budget as it is currently anticipated that another round of scrap steel collection will go ahead in May. Council does however anticipate a reduction in receipts from other income due the Visitor Information Centres currently being closed. Legal Recovery is under budget however this is offset by being under budget for legal costs under materials and services.

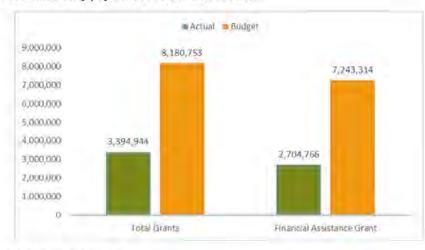
Income Stream		Actual 2019/2020		Proposed Budget 2019/2020
VIC Income	\$	69,339	\$	102,826
Art Gallery Income	\$	634	\$	11,293
Pool Income	5	44,874	\$	32,540
Irrigation Produce	\$	110,339	\$	110,339
Fines	\$	34,278	\$	47,746
Scrap Steel	\$	17,262	\$	77,060
Library Sales	\$	3,653	\$	4,681
Museum Sales	S	2,185	\$	1,476
Agency Income	\$	38,719	\$	43,198
Tourist Parks	\$	178,550	\$	178,500
Legal Recovery	\$	92,422	\$	200,000
Insurance Claims	\$	110,441	\$	108,516
Misc Other	\$	56,978	\$	53,146
Total	\$	759,675	\$	971,321

Monthly Financial Report | Interim April 2020

2.1.7 Operational Grants

Operating grants include all monies received from State and Federal sources for the purposes of funding the delivery of South Burnett Regional Council services to ratepayers.

As at 30 April 2020, operating grants are tracking low at 41%. This is largely due to the timing of the Federal Assistant Grant which Council is expecting to receive \$901,588 in May as well as an estimated early payment of \$3.6 million in June.



2.1.8 Capital Grants

Capital grants and contributions include all monies predominantly received from State and Federal government sources for the purposes of funding the capital works program.

As at 30 April 2020, capital grants are sitting just below target at 72%. They are tracking on target to meet the third quarter proposed budget estimate of \$8,227,038 by year end. A progress claim of \$1.8m for W4Q3 has now been submitted and a further \$457k claim for TIDS is also expected to be billed by the end of June.

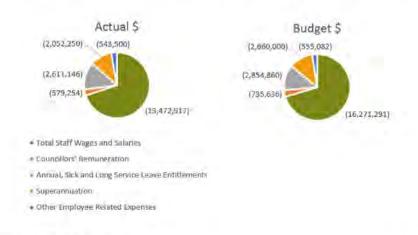
Monthly Financial Report | Interim April 2020

2.2 Expenditure

2.2.1 Employee Benefits

Employee costs include labour related expenditure such as wages, leave entitlements, WorkCover costs, superannuation, training, personal protective equipment, payroll and fringe benefits taxes.

As at 30 April 2020, employee benefits are tracking on target however, capitalised wages, end of year adjustments and EB negotiations will affect the final June numbers.



2.2.2 Materials and Services

Materials and services cover the purchases of consumables, payments to contractors for the provision of services and utility costs and internal plant charges and recoveries. As at 30 April 2020, materials and services is tracking slightly over target at 86%. Mainly due to;

- \$250k credit adjustment for landfill provision reflected in 3rd quarter budget with actual adjustment to be made at year end
- \$115k credit adjustment to be made within plant and fleet for the refund of KPMG's
 adjusted fees for fuel tax credit review, actual adjustment to be made in May 2020
- \$130k overrun in Disaster management to be reviewed
- Plant and Fleet materials is tracking high at 95% mainly due to annual insurance and registration fees being processed, this area will be monitored through to year end

All areas of materials and services will be closely monitored with managers from now to year end to make sure there are no overruns.

Expenditure Description	Actual	Budget	*
Donations	448,779	632,238	71%
Materials & Services	21,910,864	25,400,916	86%
Internal Plant Charges	4,886,013	6,461,231	76%
Internal Plant Recoveries	-6,497,305	-8,350,000	78%
	20,748,351	24,144,385	86%

Monthly Financial Report | Interim April 2020

2.2.3 Finance Costs

Finance costs relate to interest charged by financial institutions on funds borrowed as well as bank fees and the unwinding of the discount for landfill and quarry provisions.

As at 20 April 2020, finance costs are tracking low at 63%. This is largely due to the third quarter budget adjustments made for expected credit losses and landfill and gravel provisions, the corresponding actual adjustments will be made after 30 June 2020 as a part of the year end process.

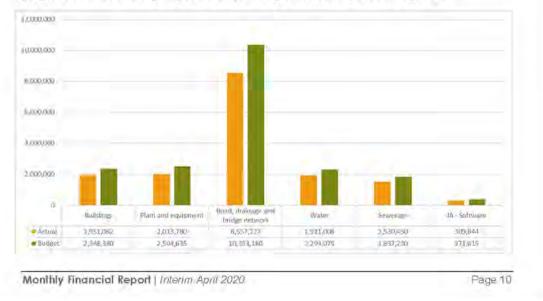
An additional \$136k was added for the expected credit loss (provision) for the 2020/21 financial year as well as an additional \$549k for the anticipated gravel and landfill provisions, this includes calculations for the unwinding of the discount and changes in discount rates.

1 hold The Paid	107,559		
Durdoba Pashi s	0 136,109		
London Code - Universiting of Prindsion	788,492		
Bank charges	52,500 47,377		
browness cost inclosed by GTC		1,451,225	1,835,40
	integer Accust		

2.2.4 Depreciation

Depreciation is an accounting measure that estimates the usage of South Burnett Regional Council's property, infrastructure, plant and equipment. The depreciation reflects the current valuations and is distributed as follows:

As at 30 April 2020, depreciation is tracking on target at 83%. Clearing the current work in progress balance and any disposals is continuing which will impact this expense.



2.2.5 Capital Expense

Capital expense is the net proceeds or loss on assets that have been sold or disposed of. A loss on asset disposal is recognised when a current asset is disposed of out of Council's asset register before it is fully depreciated and therefore before it's written down value is nil. To dispose of the asset it's written down value is recognised in Council's accounts as a loss on disposal.

Adjustments were made in the third quarter budget revision to reflect the loss on assets that have been disposed of year to date as at 30 April 2020. While finance did not anticipate any further disposals after March, through review of building revaluation data a number of assets were identified that needed to be disposed of. Roads department is still finalising capitalisations and disposals, this number may vary by year end.

Asset Class	Actual YTD	Budget	*	
Plant & Equipment	-268,699	-250,000	107%	
Buildings	1,515,933	1,368,503	111%	
Land	295,182	295,182	100%	
Roads	3,895,088	3,700,000	105%	
Water	942,099	942,099	100%	
1947 - Ali	6,379,602.23	6,055,784.25		

Monthly Financial Report | Interim April 2020

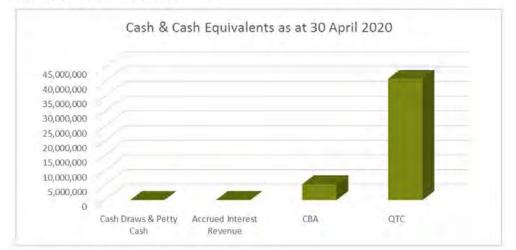
	of Financia as at 30 April 2020	al Position		
	2020 April \$	Original Budget	Amended Budget \$	Proposed Budget \$
Current Assets Cash and Cash Equivalents	45,624,598	42,985,357	42,670,938	39,576,68
Trade and Other Receivables	7,689,602		5,029,234	7,103,40
Inventories	836,203	1.1.1.1.2.	966,809	966,80
Total Current Assets	55,150,403	48,976,949	48,666,981	47,646,90
Non-Current Assels	10000	-		1000
Trade and Other Receivables	1,558,487	1,536,684	1,536,684	1,536,68
Property, Plant and Equipment	891,213,822	895,546,932	895,546,932	893,405,03
Intangible Assets Total Non-Current Assets	8.354,944	and the second se	8,649,939	8,799,67
INTERNISIE CORES	2011127,202	500,130,000		500,741,00
TOTAL ASSETS	956,277,655	954,710,504	954,400,536	951,388,29
Current Labilities	in complete			
Trade and Other Payables	3,529,794	3,694,630	3,706,875	3,805,87
Borrowings	2,747,723		2,747,723	2,747,72
Provisions	4,026,507	1,801,025	1,801,025	2,995,69
Other Liabilities Total Current Liabilities	455,484	1,646,868	1,646,868 9,902,491	1,646,86
TORG STRITTER LICENNERS	10,799,305	9,090,240	2,002,481	11,180,15
Non-Current Liabilities.			_	-
Borrowings	33,512,903		32,845,520	32,845,52
Provisions Other Liabilities	13,939,359 1,141,135	14,067,167 1,633,784	14,067,167	14,638,22
Total Non-Current Liabilities	48,593,396	48,546,471	48,546,471	49,117,53
	59,352,904	58,436,717	58,448,961	60,313,68
TOTAL LIABILITIES	59,352,904	58,436,717	58,445,901	00,313,08
NET COMMUNITY ASSETS	896,924,751	896,273,787	895,951,575	891,074,60
Community Equity				
Retained Surplus/(Deficiency)	432,969,828		433,314,643	428,437,67
Asset Revaluation Surplus	463,954,923	462,636,932	462,636,932	462,636,93
TOTAL COMMUNITY EQUITY	896,924,751	896,273,787	895,951,575	891,074,60

3.1 Current Assets

3.1.1 Cash and Cash Equivalents

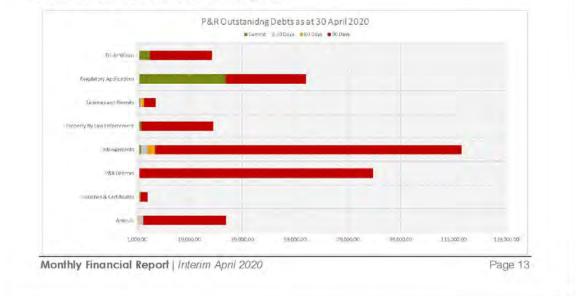
Cash and cash equivalents includes cash on hand, all cash and cheques receipted but not banked at month end, deposits held at call with financial institutions and term deposits with maturities of three months or less.

As at 30 April 2020, Council's actual cash and cash equivalents balance was \$46,624,598. This is showing as high compared to budget at this point in time due to the rates discount period ending in March resulting in a large influx of cash for the month. This balance will decrease over the next few months as revenue inflows reduce. The below table shows the breakup of this balance sheet element.

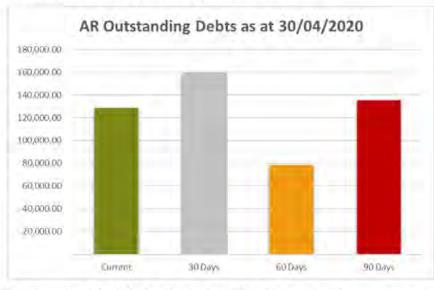


3.1.2 Trade and Other Receivables

Current trade and other receivables are made up of notices and invoices that have been issued but cash has not yet been collected. The below tables show the breakdown of the components in this balance sheet element – excluding rates.



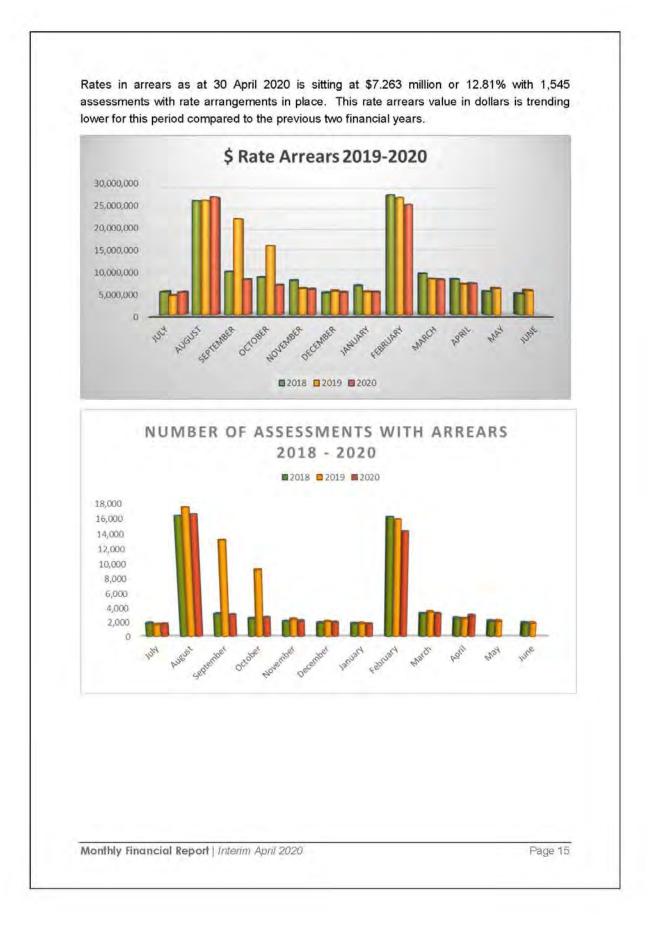
Finance are continuing to work with managers to clean up old outstanding debtors from our property and rating system. Finance are currently preparing a write-off report to present to Council to write-off any uncollectable debts, which will be applied against the credit loss provision prior to year end. The currently identified uncollectable debts largely relate to infringement notices, which have previously been registered with SPER and other debts that are now outside of the six (6) year statue period for collection.

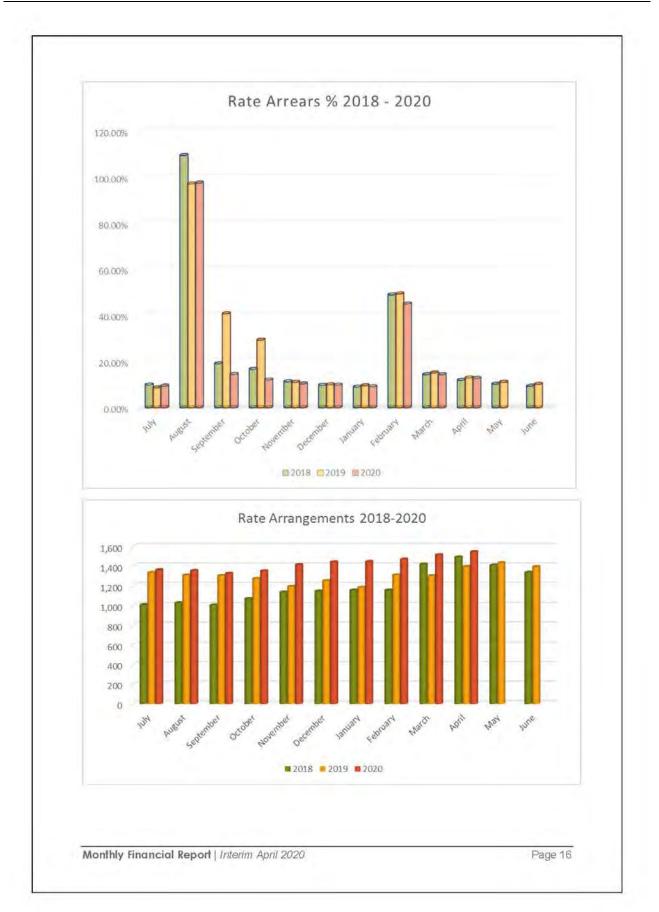


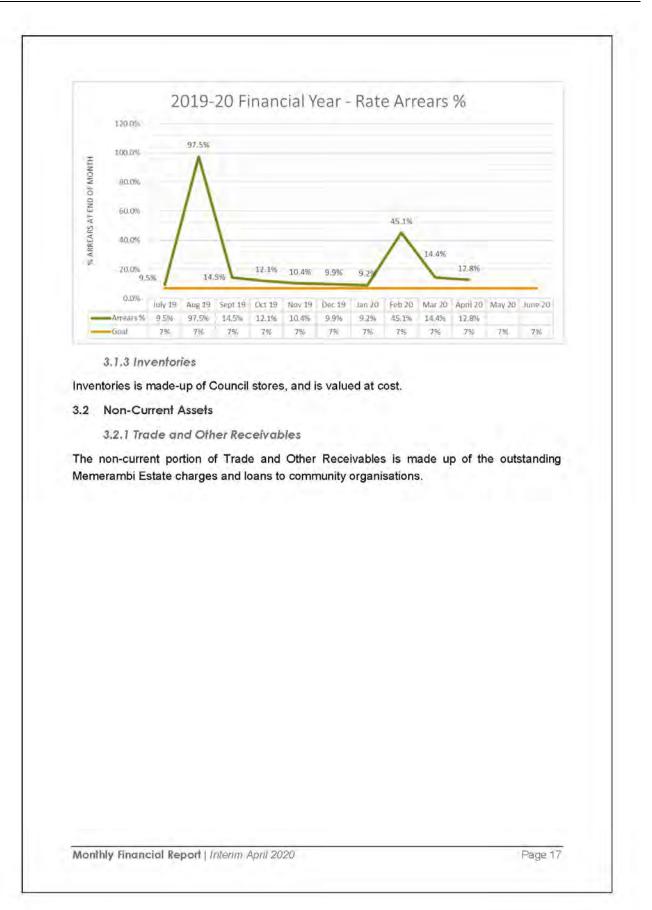
The AR outstanding debts 90+ days has reduced from last month with some payments made by major contractors. Council has now drawn down the bond money held in trust for the Niagara Road project contractors who were previously in last month's 90 days balance. 54% of the 90 + days balance are debtors whose invoices are sitting with debt collectors and a further 16% in this date range have paid their debt after month end.

Follow-up of outstanding debts is currently suspended in response to the current COVID-19 pandemic. Council does not anticipate receiving payments for overdue accounts prior to end of financial year.

Monthly Financial Report | Interim April 2020







3.2.2 Property, Plant and Equipment

The total available capital budget is \$37.4m. Actual expenditure with committed costs as at 30 April 2020 is \$26.3m, which is tracking below target at 70%. Of the \$26.3m, \$19.65m is actual expenditure with the remainder sitting as committed costs. 1,950,389.61 950.389.6 1,960,389.61 950.389.61 10,000.00 10,000.00 15,000.00 35,000.00 10,000.00 15.000.00 10.000.00 10,000.00 15,000.00 1,950,389.61 35,000.00 15.000.00 10,000.00 ,950,389.61 Fotal Availa Budget 2019/2020 Capex Report for Council 15,000.00 250,833 16 10,000.00 10,000.00 15.000.00 250,833,16 264,000.00 264,000.00 - as at 30 April 2020 -1,937,222.77 1,937,222.77 10,000.00 35,000.00 15,000.00 10,000.00 10,000.00 10,000.00 35,000.00 15,000.00 10,000.00 10,000.00 10,000.00 10.000.00 2019/2020 Adopted Budget 005916 Kroy Admin Office-Replace Smoke Detect Nanango Administr Aerodrome - Wondai 005770 CAP - Wondai Airport-Boundary Fence Cemeteries - Kingaro 005865 New Plinths - Taabinga Lawn Cemetery 005863 New Plinths - Nanango Lawn Cerreten Cemeteries - Murgon 005864 New Plinths - Murgon Lawn Cemetery Aerodrome - Kingaroy 005771 CAP - Aerodromes - Kingaroy Airport 005862. New Plinths - Wondai Lawn Cemetery Project Daw 005041 Office Refurbishment ildings & Other Structures Admin Office - Kinga Cemeteries - Nanango Admin Office - Nanan Cemeteries - Wondal Monthly Financial Report | Interim April 2020 Page 18

SOUTH BURNETT REGIONAL COUNCIL G	NERAL MEETING – AGENDA – WEDNESDAY 20 MAY 2020

Other state District is the state Inter Durine is the state District is the state D	2019/2020 2019/2020 Astual Astual Expenditure & Expenditure Committeents	а. <u>т</u>	4			- 10,178,64	- 10,178.64	21,488.96 21,488.96 22,200.00 22,200.00	43,688.96 43,688.96	19,178,36 19,178,36	19,178.36 19,178.36		1	3		9,174.56 30.581.84 11,381.82 37.87272	20,536,38 68,454,56	
Janaget Augest Budget Budget Budget Budget Budget Budget Budget Budget Budget Budget Budget Budget Budget Budget Budget Budget Budget Budget Budget Budget Budget Budget Budget Budget Budget Budget Budget Budget Budget Budget Budget Budget Budget Budget Budget Budget Budget Budget Budget Budget Budget Budget Budget Budget Budget Budget Budget Budget Budget Budget Budget Budget Budget Budget Budget Budget Budget Budget Budget Budget Budget Budget Budget Budget Budget Budget Budget Budget Budget Budget Budget Budget Budget Budget Budget Budget Budget Budget Budget Budget Budget Budget Budget Budget Budget Budget Budget Budget Budget Budget Budget Budget Budget Budget Budget Budget Budget Budget Budget Budget Budget Budget Budget Budget Budget Budget Budget Budget Budget Budget Budget Budget Budget Budget Budget Budget Budget Budget Budget Budget Budget Budget Budget Budget Budget Budget Budget Budget Budget Budget Budget Budget Budget Budget Budget Budget Budget Budget Budget Budget Budget Budget Budget Budget Budget Budget Budget Budget Budget Budget Budget Budget Budget Budget Budget Budget Budget Budget Budget Budget Budget Budget Budget Budget Budget Budget Budget Budget Budget Budget Budget Budget Budget Budget Budget Budget Budget Budget Budget Budget Budget Budget Budget Budget Budget Budget Budget Budget Budget Budget Budget Budget Budget Budget Budget Budget Budget Budget Budget Budget Budget Budget Budget Budget Budget Budget Budget Budget Budget Budget Budget Budget Budget Budget Budget Budget Budget Budget Budget Budget Budget Budget Budget Budget Budget Budget Budget Budget Budget Budget Budget Budget Budget Budget Budget Budget Budget Budget Budget Budget Budget Budget Budget Budget Budget Budget Budget Budget Budget Budget Budget Budget Budget Budget Budget Budget Budget Budget Budget Budget Budget Budget Budget Budget Budget Budget Budget Budget Budget Budget Budget Budget Budget Budget Budget Budget Budget Budget Budget Budget Budget Budget Budget Budget Budget Budget Budget				4		10,178.84	10,179.64					÷		4				
Joint Matter Manuer Thin Output Joint Matter Manuer Fundare Fundare Bunger Anjustments Anjustments Bunger Anjustments Anjustments Bunger Anjustments Anjustments Bunger Scinction Scinction Scinction Bunger Zanon Zanon Scinction Scinction Bunger Anjustments Anjustments Scinction Scincon Bunger		25,000.00	25,000,00	×	4	20,000,00	20,000,00	21,489.00	43,489,00	20,000,00	40,000.00	r	÷	20,000,05	20,000.00	60,000.00 40,000.00	100,000,001	
2019/2020 Manppasi Bunger Bunger Bunger Bunger Bunger Bunger Bunger Canyover Adusments Inst Cuanter Bunger Bunger Canyover Sciptocio Sciptocio Sciptocio Sciptocio Sciptocio Sciptocio Sciptocio Sciptocio Sciptocio Sciptocio Sciptocio Sciptocio Sciptocio Sciptocio Sciptocio Sciptocio Sciptocio Sciptocio Sciptocio Sciptocio Sciptocio Sciptocio Sciptocio Sciptocio Sciptocio Sciptocio Sciptocio Sciptocio Sciptocio Sciptocio Sciptocio Sciptocio Sciptocio Sciptocio Sciptocio Sciptocio Sciptocio Sciptocio Sciptocio Sciptocio Sciptocio Sciptocio Sciptocio Sciptocio Sciptocio Sciptocio Sciptocio Sciptocio Sciptocio Sciptocio Sciptocio Sciptocio Sciptocio Sciptocio Sciptocio Sciptocio Sciptocio Sciptocio Sciptocio Sciptocio Sciptocio Sciptocio Sciptocio Sciptocio Sciptocio Sciptocio Sciptocio Sciptocio Sciptocio Sciptocio Sciptocio Sciptocio Sciptocio Sciptocio Sciptocio Sciptocio Sciptocio Sciptocio Sciptocio Sciptocio Sciptocio Sciptocio Sciptocio Sciptocio Sciptocio Sciptocio Sciptocio Sciptocio Sciptocio Sciptocio Sciptocio Sciptocio Sciptocio Sciptocio Sciptocio Sciptocio Sciptocio Sciptocio Sciptocio Sciptocio Sciptocio Sciptocio Sciptocio Sciptocio Sciptocio Sciptocio Sciptocio Sciptocio Sciptocio Sciptocio Sciptocio Sciptocio Sciptocio Sciptocio Sciptocio Sciptocio Sciptocio Sciptocio Sciptocio Sciptocio Sciptocio Sciptocio Sciptocio Sciptocio Sciptocio Sciptocio Sciptocio Sciptocio Sciptocio Sciptocio Sciptocio Sciptocio Sciptocio Sciptocio Sciptocio Sciptocio Sciptocio Sciptocio Sciptocio Sciptocio Sciptocio Sciptocio Sciptocio Sciptocio Sciptocio Sciptocio Sciptocio Sciptocio Sciptocio Sciptocio Sciptocio Sciptocio Sciptocio Sciptocio Sciptocio Sciptocio Sciptocio Sciptocio Sciptocio Sciptocio Sciptocio Sciptocio Sciptocio Sciptocio Sciptocio Sciptocio Sciptocio Sciptocio Sciptocio Sciptocio Sciptocio Sciptocio Sciptocio Sciptocio Sciptocio Sciptocio Sciptocio Sciptocio Sciptocio Sciptocio Sciptocio Sciptoci Sciptoci Sciptocio Sciptocio Sciptocio Sciptocio Sciptocio Scipt		30,000,00	30,000.00	40,000.00	40,000.00	-	1	21,489.00 22,000.00	43,489.00	44	4	418,800.00	415,600,00	•	ŝ	∞ r	÷	
2019/87/2000 2019/87/20145 2019/87/20145 Metrythest Exadigret Exadigret 30,000,000 - - - 30,000,000 - - - - 30,000,000 - - - - - 20,000,000 - - - - - - - 20,000,000 - - - - - - - - - - - - - - - - - - - - - - - - - - - - - - - - - - - - - - - - - - - - - - - - - - - - - - - - - - - - - - - - - <td< td=""><td></td><td>25,000.00</td><td>25,000.00 -</td><td>40,000.00</td><td>40,000.00 -</td><td>¢</td><td>8</td><td>α ¢</td><td></td><td>i⊛ (</td><td></td><td>200,000.00 -</td><td>÷.</td><td>3</td><td>10</td><td>C.E</td><td>•</td><td>- 0202 judy 50 s</td></td<>		25,000.00	25,000.00 -	40,000.00	40,000.00 -	¢	8	α ¢		i⊛ (200,000.00 -	÷.	3	10	C.E	•	- 0202 judy 50 s
8.5 **				1		m	1	(-)		<u>.</u>	•	200/000/00 -	200,000.00 -	•	ŝ	- r	•	÷
Ject Description Fencing - Murgon Depot ce-Murgon Depot Frue! Tank&Sned-Wondai C From Common H Hal Auoio Visual Equipment Hal - Floor Seal & Sand Hal - Floor Seal & Sand Hal - Floor Seal & Sand Hal - Replace Sound System U real Centre Sound System U	2019/2020 Adapted Budget	30,000.00	30,000.00	÷	14	20,000.00	20,000.00	6.1	Ŷ	20,000.00	40,000.00	416,600.00	416,600,00	20,000.00	20,000.00	60,000.00 40,000.00	100,000,00	
Project Fronect Fronection Ceales Install Security 005858 Install Security 005867 External Pave Hall - King Town Com Hall - Murgon Town 005807 External Pave 005807 External Pave Murgon Town 005807 Murgon Town 005807 Murgon Town 005807 Murgon Cuttu 005807 Murgon Cuttu 005808 Mondure Hall 005868 Maruter Hall 005841 Diayron St Um 005842 Brighthaven U 005842 Brighthaven U	ct Project Description	Bepot - Murgon 005838 Install Security Fencing - Murgon Depot 005884 Workshop Office-Murgon Depot		Depot - Wondai 005885 Decommission Fuel Tank&Shed-Wondai E		Hall - King Town Com 005837 External Pave/s/Fcotpath-Town Common I		Hall - Murgon Town 005873 Murgon Town Hall Auolo Visual Equipment 005921 Murgon Town Hall - Floor Seal & Sand		4ail - Nanango Cuttu 005839 Nanango Cuttural Centre-Oven Replaceme 005840 Nanango Cuttural Centre-Sound System U		4ail - Mondure 005838 Mondure Hall Refurbishment		tall - Maidenwell 005865 Maidenwell Hal - Replace Softfall		Housing 005641 Drayton St Units-Bathroom Refurbishment 006842 Brightnaven Units-Bathroom Refurb	11	

		South Burnett Regional Council General Meeting – Agenda – Wednesday 20 May 2020
--	--	---------------------------------------------------------------------------------

2019/2020 Actual Expenditure & Commitments		620.20	2 965.00	2,955.00	148,983.47	148,983.47	6707.61	6,707.61	8	ŝ	23.495.61	23,495.61	47 778.05	47,778.05	20,485,00	20,485.00	
2019/2020 Astual Expenditure	620.20	620.20	x	ŝ	9,480,27	9,480.27	1,527,99	1,527,99	ľ	\$	23,495.61	23,495.61	1	4		ľ	
2019/2020 Commitments	-4	ž,	2,955,00	2,955.00	136,503,20	139,503,20	5,179,62	5,179.62	da	÷	***	d.	47,778.05	47,778.05	20,485,00	20,485.00	
Total Avaijabie Budget	20,000.00	20,000.00	80,000,00	80,000,00	193,000.00	193,000.00	8,500.00	8,500.00	X	×,	500,000 00 23,500,00	523,500.00	60,000 00	60,000,00	41,000.00	41,000.00	
Third Quarter Budgei Adjustments	-0	P	80,000.00	80,000.00			50,000,00	50,000,00	123,377.58	123,377.18	• •	×			a	>	
First Quarter Budger Adjustments	a.	4	x	2	8	•	x x	8.142	ò	100	23,500,00	23,500.00	X	2	÷	>	
2018/2018 Budget Canyover		10	x	×	a;	•	8,500,00	8,500.00	123 377,18	123,377.18	** 1	×	•	×		>	
2019/2020 Addpred Budget	20,000.00	20,000.00 193,000.00 50,000.00 50,000.00 500,000.00 60,000.00 41,000.00 41,000.00 41,000.00 41,000.00 41,000.00 41,000.00 41,000.00															
Project Description	Waseum - Boondooma H 005646 Boondooma Heritage Bullding - Morrar		Nuseum - Wondal Heri 005924 Wondal Records Facility - Compactus		Nuseum - Nanango Rin D05843 Ringsfield House-Resheet roof		Parks & Gardens 005493 Signage 46 Hour Overnight Areas 005667 Boarowalk Renewal - Goodger		Priv Hospital - Buil 005071 Building Repairs - Private Hospitals		Swimming Pool - King 005846 Kingaroy Pool - Refurbishment 005883 PM - Kingaroy Pool - Expension Joints		Swimming Pool - Murg 006845 Murgon Pool - Solar System		owimming Pool - Nana 005844 South Burnett Aquatic Centre		
Project Code	Museum - Boandooma Heri 005846 Boondooma Heri		Museum - Wondal Heri 006924 Wondal Recor		Museum - Nanango Rin 005843 Ringsfield Hous		Parks & Gardens 005493 Signage 005867 Boarowe		Priv Hospital - Bull 005071 Building R		Swimming Pool - King 005846 Kingaroy Poo 005883 PM - Kingaroy		Swimming Pool - Murg 005845 Murgon Pool -		O05844 South Burnett		

2019/2020 2019/2020 Astual Commitments Expenditure	6,954 67 24 000 M	3,365.36	p				11		Ш			31,064,55	31,064.55		
2020 tments		3,36,5	528.70	31,855.18	18,767,89	21,253.76	49,312.56			æ		e.	~		
2019/2020 Commitmed	8,713,75	44,835.00	20,845.89 80,878,05	162,927,27	4,543,00	7,386.36	11,929.36	ġ.	4	÷	1	31,064.55	31,064.55		
Total Available Budgeb	8,500.00 19,000.00 25,000.00	71,000,000	25,000 00	352,000.00	41,000.00	25,000.00	79,500.00	ě	×.	18,000.00	18,000.00	32,000.00	32,000.00		
Tilird Quarter Budgei Adjustments	() () () () () ()	10,000,00		10,000.00	14	e e		15,000.00	15,000.00	•	•	32,000.00	32,000.00		
First Quarter Budget Adjustments	13	* * *	113,500.00	113,500,00 -	Ŷ	12	•	4	1	÷	Ş	4	d.		- 85 at 36 April 2020 -
2018/2019 Budget Carryover	8,500,00		n n	8,500.00	×	83	×		×	•	•	ç			1
1950216102 020216102	18,000.00	71,000.00	25,000.00	240,000.00	41,000.00	25,000.00 13,500.00	75,500.00	15,000.00	15,000.00	18,000.00	18,000.00	Ŷ	a.		
Project Description	-Yatlakool Yatlakool Tourst Park - Severage line CAP-Yatlakool TP-Jarground/Pool softal CAP Vatakoor TP-Jarground/Pool softal	CAP-Yalakool IP-Cebin Furniture Replace CAP-Yalakool TP-Powemead Replacemen CAP-Yalakool TP-Ensuite Refundishment	CAP-Yalakool TP-Office Screen/Picnic Ar Yalakool TP-Raw Water Supply intake		- Lake Boondooma tolet block upgrade	CAP-Lake Boondooma-CabinFurniture Rei CAP-Lake Boondooma - Aircond Replacen		Tourism - King VIC 005835 Install Light Bar - Kingaroy Art Gallery		-uono convenuences 005758 CAP - Tollets - Stuait River Rest Arce		Spiground-Wondai 005926 Wondai Sportsground Grandstand - Repair			
Phoject Code			005767 CA 005887 Yai			005769 CA		005835 Inst	and a state	005758 CAP - Tollets		Spiground-Wondar 005926 Wondar Sp			

2019/2020 2019/2020 2019/2020 Accord Actual Accord Accord Accord Actual Expenditure A		- 84,367 85 84 367 85 28,600.25 22 73 28,622.95	2273	56 016 00 312 73 69 328 73	5,232 73		214,056.82 214,056.82 70,720,49 70,720,49		213,078.89 478,523.93 692,002.82	11.111.11 11.111.11.			- 13,430,26 13,430,26 - 17,393,18 17,393,18	1,600.00 52,804.55 54,404.55	16 688.18 16 686.18		16,688,18 - 16,688,18	- 35,450 69 32 450.69 691.92 110,915.55 111 597.37	681.82 149.376.24 150,058.05	- 88,039.42 88,039.42 - 41,353.00 41,355.00	- 129,392,42 129,392,42
Total Avaliable 2019/2020 Budget Commuments	an Albert Sec	55,000.00 28,6				15,000.00	75,000.00	30,000,00	660,000.00 213,0	18.078.00			13,647 06 20,000 00	74,225.06 1,6	20,000.00		20,000.00 16,6	42,500.00	173,922,00	88,000.00 41,353.00	129,353,00
Titra Quarter T Budgel Adjustments						and the second s	10,000,00	15,000.00	10,000.00	20,622,60	-		6,147.06	14,774.94	20.000.00	20,000,00	×	21,500.00	20,922.00	3,853.00	3,953,00
First Quarter Budger Adjustments		a 4	r	0.9	×	×.	6 == 6 < <	4				3	8.3			1	×			9.4	8
2018/2019 Budget Cartyover		r 4	.0) (2	÷		•	•	ľ	1		80			. 11	×	- 1 - 4 -	x	n 1	•
2019/2020 Adapted Budget	an and a	55,000.00	10,000.00	70,000,00	30,000 00	15,000.00	235,000.00	15,000.00	650,000.00	39,000.00	16,000.00	7,500.00	20,000 00	89,000.00		20,000.00	20,000,00	64,000.00 89,000.00	153,000.00	88,000.00 37,500.00	125,500.00
Project Description	d3	W403 - Murgon Swimming Pool W403 - Wondai Swimming Pool Solar Ins	W4Q3 - Wondai Swimming Pool Filtrat	W403 - Moy 301 Lab Litts: Extract a W403 - Wondai Sportsoround Grandsta		W4Q3 - Durong Hall Improvements	W4G3 - Merronal Park Softall W4G3 - Apek Park Softall	W403 - Vlaidenwell Toriet Upgrade		Parks - Kingaroy 005754 - CAP - Parks - Woorodin Park soffiall	CAP - Parks - Kingaroy Skate Park	CAP - Parks - Mount Wooroolin BBQ repla	CAP - Parks - River Road Cricket pitch Lookout Renovations-Apex Park-Kingaroy	,,	Parks - Nanango 006759 CAP - Parks - Nanando Skate Park	Shade Structure Renewal-Ploneer Park N/		Parks - Blackburtt 006752 CAP - Parks - Benarkin Playground & Soft 005755 CAP - Parks - Les Muter Park. Equip		Parks - Murgon 005753 CAP - Parks - Murgon Lions Park softfall 005756 CAP - Parks - Murgon State Park shelter	4
Project Cede		005808 W		005611 W			005719 W			005754 CAP - F	005757 CH		005767 C/ 005869 Lo		Parks - Nanango 006759 CAP - P	005868 8h		Parks - Blackbutt 006752 CAP - P 006755 CAP - P		Parks - Murgon 005753 CAP - 005755 CAP -	

South Burnett Regional Council General Meeting – Agenda – Wednesday 20 May 2020

Z019/2020 Actual Expenditure & Commitments		÷	500.00	500.00			612020	6,262.73	3,679,312.75	39 488 47 36 191.82	75,678,29	75,678.29	244 571.80	244,571.80	17 27273	17.272.73	
2019/2020 Astum Expenditure	4	*	500.003	500.00		ų. •		- 14 -	2,961,082.26	29,094,20 14,881,00	43,775.20	43,775,20	244,571 80	244,571,90			
2019/2020 Commitments	-1	240	ĸ	e	<u>)</u> - 4	• •	6/202.73	6,262.73	718,230.49	10,392.27 21,510,82	31,903,09	31,903,09	-	÷	-7,272,73	17,272,73	
Total Available Budget	10,000,00	10,000.00	22,500.00	22,500.00	15,079.00	70,000.00	00/000/01	1,449,605.24	6,240,983.91	585,787,57	565,767,57	565,787,57	244,571,80	244,571,80	20,000.00	20,000,00	
Third Charter Budget Adjustments	- (0.80	6		605,321.24	70,000,00	10,000,01	685,321.24	70,000.04	(j.)		*	24,571,80	44,571.80	20,000.00	20,000.00	
First Quarter Budger Adjustmems	a.	ġ.	1	3	88,500,00 264,000,00	111,837.00	>	464,331.00	198,331.00 -	- • •	×	121	×		×		- 45 M 36 April 2020 -
2018/2018 F Sudget Carryover	-1	0.40	¢	×	103,579,00	а (4) (4)	,	103,579.00 -	2,381,178,95 -	565,767,568	565,767,57	565.767.57	4	4	¢		8.
2019/2020 Adopted Budget	10,000.00	10,000.00	22,500.00	22,500.00	1 013,205 00	111,831.00	1	1,125,036,00	4,128,136,00	44	ų.		200,000.00	200,000.00	,	è	
Etroject Description	Parks - Wondari 005570 Wondai Dingo Sculpture Pond Renovation:	11	tail Trails 005762 CAP - Rail Trai - Murgon/Kingaroy sross		General - Condition Assessment: Priorities Building Condition Priorities	Priorities Identified-NRMSParks Mulgon Shops - Remove Asbestos	Boondooms Heritage-Lank Stand & Replay	11	11	angibles Jusiness System Jusiness Operating System 005011 Agenda Software			nt & Equipment Admin Office - Kinga 005483 Council Chambers Aucio Video		Swimming Pool - Murg 005920 Murgon Pool Cleaner	1	
Project Code	Parks - Wondar 005670 Wond		Rail Trails 005762 CA		General 005508 Ge 005847 Bu		000818 80			Intangibles Business System 000380 Business 005911 Agenda			Plant & Equipment Admin Office - Kinga 005483 Council Cha		Olise20 Murgon Pool C		

Z013/2020 Actual Expenditure & Commitments	135 364.22 132 427.49 2 003 80	1 705 00	8988.40	299,620.41	597 716.65 2,235,044,74	2,832,761.39	3,394,226.33	966 394.34 348 913.14 231 505.71	1,547,813.19	•	÷	
2019/2020 Actual Expenditure	135,364 22 132,427 49 2 003 80	Want I	8,588 40 1,614 50	282,211.41	200,741-18	1,362,510.42	1,889,293.63	442,746 24 339,085 85 193,105 71	974,517.81	,	÷	
2019/2020 Commitments	2.43	•	17,409.00	17,409.00	396,975.47 1,073,275.50	1,470,250.97	1,504,932.70	522,648,10 (0,847,28 38,400,00	85,895,38	v	I,	
Total Available Budget	195,364.70 135,000.00 20.000.00	an orthogram	8,988 40 10,063 50	433,428.20	688,145 63 2,745,745,00	3,433,894,63	4,131,894,63	500,000 00 350,000 00 350,000 00	950,000.00	x	×	
Third Quarter Budget Adjustments	54,635.30	27,000.00	6,011,60	44,571,80		×	20,000.00	>	×	in.	•	
First Quarter Budger Adjustments		•		×	¢٦	2	8	- 02	1.41	÷	×	- as a 50 April 2020 -
2018/2018 Budget Cartyover	115,000,00	•		115,000.00	588,146,63	688,146.63	803,146.63	->: *	*	t i	ę	
2019/2020 Adapted Budget	135,000.00 135,000.00 20,000.00	27,000.00	15,000.00	363,000.00	2,745,748.00	2,745,748.00	3,308,748,00	500,000 00 350,000 00 100,000 00	950,000.00	ī	×	
+ Project Description	irtlo Serv - ICT 000379 Computer Intrastructure & Upgrade 000381 Server Harware				Plant & Fleet Manage 005486 Plant and Fleet Replacement 16-19 FY 005524 Plant and Fleet Replacement 2019-20		1.	ads wdo. Found 3 005715 WHQ3 - FP. Murgon CED Footpath Repla 005716 WHQ3 - Tow - Britsone Street Dransge In 005717 WHQ3 - Town Entry Signage		DCP 005602 DCP1-Gravel Resheeting		
Project Code	1mto Sen 000379 000387	004919	006329		Plant & 005498 005820			Roads WHO - Ro 005715 005715 005775		005800		

Optimization Optimization<
Flored Description 2019/2010 Florent Considiate Florent Tag (Lunner) Florent Tag (Lunner) Florent <thtag (lunner)<br="">Florent <thtag (lunner)<br="">Flore</thtag></thtag>
Function 2013/2000 Encrypter Budgets 2013/2000 Encrypter Encrypter Budget 2013/2000 Encrypter Budget 2013/2000 Encrypter Budget Consider Budget First Chainter Budget Titel Budget Titel Budget Titel Budget Titel Budget Titel Budget Encrypter Budget Encrypter Budget Encrypter Budget Encrypter Budget Encrypter Budget Encrypter Budget Encrypter Budget Encrypter Budget Titel Budget Titel Budget Titel Budget Titel Budget Encrypter Budget Encryp
Thrance Tensor 2019/0000 2019/0000 2019/0000 2019/0000 Europer Thrance Tensor Th
Traject Creating 2019/2000 Encigate 2019/2000 Encigate 2019/2000 Encigate Rist Cuanter Encigate Inst Cuanter Encigate Finance 297/200 297/200 297/200 2 Ward Create, Ironood Enciga Repared or Create, Ironood Enciga Repared 2 2 2 Ward Create, Ironood Enciga Repared 2 297/2003 2 Ward Create, Ironood Enciga Repared 2 297/2003 2 Ward Create, Ironood Enciga Repared 2 297/2003 2 Ward Create, Ironood Enciga Repared 2 2 2 2 Ward Ure 2 2000000 1 2 2 2 Materian Resolution 2 2 2 2 2 2 Materian Resolution 2 2 2 2 2 2 2 2 Materian Resolution 2 2 2 2 2 2 2 2 2 2 2 2 2 2 2 2 2 2 2
Photect Description 2019/2000 Jagrossic Fromost Programment Buogate amode Reterment Jamar Road uble Betterment Jamar Road uble Betterment Risement Jamar Road uble Betterment Jamar
Project Description 20 Project Creek, Ironoid Enridge Replace yard Creek, Ironoid Enridge Replace yard Creek, Ironoid Enridge Replace bete Beterment - Manar Koad bete Beterment - Jorae Creek Roax ge Works - Romewal ked Raads Gavel Restinecting - 18/11 - GR - Cayndart Hisesrille Rd - GR - Wissons Rd - GR - Wordner Elementer Bid - GR - Wissons Rd - GR - Worden Pd Rd - GR - Watters Rd - GR - Mondure Rd - GR - Watters Rd - GR - Mondure Rd - GR - Resheeting - GR - Resheeting - GR - Resheeting - GR - Resheeting - Veorooin Rood Gravel Resheeting - Veorooin Rood Gravel Resheeting
Froject Description Stone and Sinder - Stanelands Boughyard Creek, Ironoot Bridge Rapiace Boughyard Creek, Ironoot Bridge Rapiace T C bebbie Betarment - Manar Road T C bebbie Betarment - Manar Road T C bebbie Betarment - Manar Road Distinge Works - Romewal I - Distinge Works - Romewal Distinge Works - Romewal Uniseaked Roads Gravel Reshreeting - 18/11 W423 - GR - Mordan Flac W423 - GR - Mordan Flac W424 - GR -
Project Codia: Codia: Project Codia: Project Codia: Project Codia: Project Codia: Project Codia: Project Codia: Project Codia: Codia: Codia: Codia: Codia: Codia: Codia: Codia: Codia: Codia: Codia: Codia: Codia: Codia: Codia: Codia: Codia: Codia: Codia: Codia: Codia: Codia: Codia: Codia: Codia: Codia: Codia: Codia: Codia: Codia: Codia: Codia: Codia: Codia: Codia: Codia: Codia: Codia: Codia: Codia: Codia: Codia: Codia: Codia: Codia: Codia: Codia: Codia: Codia: Codia: Codia: Codia: Codia: Codia: Codia: Codia: Codia: Codia: Codia: Codia: Codia: Codia: Codia: Codia: Codia: Codia: Codia: Codia: Codia: Codia: Codia: Codia: Codia: Codia: Codia: Codia: Codia: Codia: Codia: Codia: Codia: Codia: Codia: Codia: Codia: Codia: Codia: Codia: Codia: Codia: Codia: Codia: Codia: Codia: Codia: Codia: Codia: Codia: Codia: Codia: Codia: Codia: Codia: Codia: Codia: Codia: Codia: Codia: Codia: Codia: Codia: Codia: Codia: Codia: Codia: Codia: Codia: Codia: Codia: Codia: Codia: Codia: Codia: Codia: Codia: Codia: Codia: Codia: Codia: Codia: Codia: Codia: Codia: Codia: Codia: Codia: Codia: Codia: Codia: Codia: Codia: Codia: Codia: Codia: Codia: Codia: Codia: Codia: Codia: Codia: Codia: Codia: Codia: Codia: Codia: Codia: Codia: Codia: Codia: Codia: Codia: Codia: Codia: Codia: Codia: Codia: Codia: Codia: Codia: Codia: Codia: Codia: Codia: Codia: Codia: Codia: Codia: Codia: Codia: Codia: Codia: Codia: Codia: Codia: Codia: Codia: Codia: Codia: Codia: Codia: Codia: Codia: Codia: Codia: Codia: Codia: Codia: Codia: Codia: Codia: Codia: Codia: Codia: Codia: Codia: Codia: Codia: Codia: Codia: Codia: Codia: Codia: Codia: Codia: Codia: Codia: Codia: Codia: Codia: Codia: Codia: Codia: Codia: Codia: Codia: Codia: Codia: Codia: Codia: Codia: Codia: Codia: Codia: Codia: Codia: Codia: Codia: Codia: Codia: Codia: Codia: Codia: Codia: Codia: Codia: Codia: Codia: Codia: Codia: Codia: Codia: Codia: Codia: Codia: Codia: Codia: Codia: Codia: Codia: Codia: Codia: Codia: Codia: Codia: Codia: Codia: Codia: Codia: Codia: Codia: Codia: Codia: Codia: Codia: Codia: C

2019/2020 Actual Expenditure &	54 972.98	114 845.80	51,332.63	91.609.12	38 960.89	53 057.40	78 062 02	128,772.62	100,078,09 64 160 10	01 100 10	50 810 34	1001000	DE'IDO DE	07.901.821 02.095.02	and and and	3,875,118.07	1,544.975.49		73129.65	35,526,36	1,653,629.50			875.24	17 783.92	56,580.76	10000	97,788.52	
2019/2020 Astuni Expenditure	54,972.98	8,986.96	51,332.63	428.84	5,109.93	53,057 40	78,082.02	110,114.91	100'6/0'9CL	01 001 10	AD RHO RA	No L'SEL	100,100,001	CS CSE CP	an and a	3,401,862.04	1,269,509 70		73, 129, 65	5,580.00	1,348,219.35		1.1	878.24	17,755.92	58,590 76		86,127.52	
2019/2020 Commitments		105,879.84		91,180,28	33,850,91		· ·····	15,667.71					(m.)			473,256.03	275,463.79		di e	26,946.36	306,410.15		ſ	•	14. 604 MG	0011000111		11.661.00	
Total Available Budget	•	,			00	0.	2	ł	¢ 0	Q			-En hon on	no moine.		6,117,540.00	2,000,000.00	165,000.00	154,831.00	600,000 00	2,919,831,00		X.		28,030.00	600,000 00		755,030,00	
Third Quarter Budget Adjustments			•	.0	3 -	0-	2	•					150 000 001	00'070'061		420,000.00	2,000,000,00	35,000,00		600,000,000	2,415,000.00		Ŷ	and the second s		100,000,00		83,970.00	
First Quarter Budger Adjustments		4	Ŷ	¢.	1	3	1	8	2			0)			- 1,529,000.00	8	1	0	ь 2 ъ			X	•	* *	Ċ.			
2018/2019 Budget Carryover		r	•	0	x	C		¢					-	1.0		2,200,000.00	•		æ		•		,		244,000,00			244,000.00	
2019/2020 Adapted Budget			ŵ	ĩ	i.)	ï	¢.	1			0	0	1.0		5,026,540.00		200,000,00	154,831.00	iso'non on	504,831.00		i	a .		200,000,000		595,000.00	
Project Description	Farmers Road Gravel Resheeting	Hoggs Road Gravel Resheeting	Lysdale Road Gravel Resheeting	Meehans Road Gravel Reshoeting	Mount Hope Road Grave Resheeting	MP Creek Road Gravel Resheeting	C'Dea Road Grevel Resheeling	Cld Wondal Rd Wattlecamp Gravel Reshe	UID WONDER IND WONDER GRAVELINESTICE	Neu Till Rudu Glavel Nearleanny Deadu Creat Dond Oranal Backschim	Rosery creek russ draver resurgering Severations and Created Dechaltery	oportaground road of aver hear hear age ing	territori rucei territori nes lecurig	Prosion I fansier Station Ko Gravel Keshe Paattu Straat Gravel Rechaelinn	functional basis o topic fu		avenen kenap 005478 Negara Road (Wind Farm)	Stehbens Road (Ken Mills) Upgrade	Niagara Road Bitumen Seal Upgrade	Proston Transfer Station Access Road Alford Street Carpark		ycleway	005274 Gore Street, Murgon - Cycleway	Kingaroy Rail Comdor Cycleway	Focpatra - Renewal	Murgon CBD Footpath Replacement		4	
Project Code	005782 Fam								DUCEND CIGN							A. M. Martine C.	-			006922 Alfor		Footpaths & Cycleway	005274 Gore			005858 Murg			

Z019/2020 Actual Expenditure & Commitments		62 332 15 544 887.51 178 186.34	785,406.03	401 146.22	405,775.42	467.58	575,738,06	30,846.11	751,249.05	2,470,98229	2,470,982.29	166,327,70 25,147,51	191,475,21	58.905.62	58,905.62	12,454,256.22	
2019/2020 Actual Expenditure		62,322.58 448,217,83 87,242.89	595,783,30	234,803 69 4,627 20	239,430,88	487.59	575,738.06	26,941 11	745,405.84	2,445,084 14	2,445,084,14	168,327 70 23,587 51	189,915.21	58,905 62	58,905.62		
2019/2020 Gommitments		9.60 98.609.88 90,945.45	189,624.73	166,344,54	166,344.54		1,938.21	3,905,00	5,843.21	25,899.45	25,898.15	1,560.00	1,560.00	è.		1,758,036.94 10,695,219.28	
Total Available Budget		62,322,58 604,823,94 380,000,00	1,047,146.52	293,461 98 20,000 00	313,451,98	x	532,582.00	66,174,00	738,756.00	2,468,696.00	2,466,698,00	200'000'062	290,000.00	100,000 00 50,000,00	150,000.00	16,375,582.62	
Third Quarter Budget Adjustments		157,629.94 2,084,952.08 210,000.00	2,482,582.00	268,461,96	263,461.98	3	532,582.00	66,174,00	598,756,00	2,466,658.00	2,465,698.00	66,883,00	65,883.00	ъ. ч	•	3,280,785.00	
First Quarter Budger Adjustments		713,047.48	713,047.48 -	χŝ	3	à	2.5		×	4	×.	ù i	1	23	•	2,242,047.48	- 45 a 30 April 2020 -
2018/2018 Budget Cartyover		- 000 000	- 00:000 296	25,000,00	45,000,00	3	8 •		÷	a		223,117,00	223,117.00	- 1 - 1	•	4,690,698,10 -	
2019/2020 Adapted Adapted		2,689,776,00 380,000,00 210,000,00	3,279,776.00	1.4	à	ā	140,000.00		140,000.00	•	×.	3.3	×	100,000.00	150,000,00	10,646,147.00	
Project Description	tessaling	Reseal Program - 18/19 Reseal Program - 19/20 Old Esk Road Brumen Seal Biturnen Sealing Various Roads		Proconstruction 005284 Kingaroy CBD Revitalisation 005288 Blackoutt - Drainage & Kerb & Channel		TIDS - LRRS Projects 005463 SafeSt - Crawford State School	005653 TIDS Reseal Program - 19/20 005656 SafeST Mary St, Codiaburita SS	Peterson Dr Wroen & Seal - TIDS		Roads to Recovery 005892 RTR Reseal Program 19/20		seneral 005459 Town ⊑ntry Signs - 18/19 005910 Burrya Avenue		Jrben Draimage 005860 Various Drainage Replacements 005861 Brisbane Street Namargo Drainage			
Project Code	Bitumen Resealing	005460 005722 005851 005855		Procenstruction 005284 Kingaro 005289 Blacker		TIDS - LR 005463	005823 005856	005689	100	Roads to Recovery 005892 RTR Rest		General 005450 005910	- Common	Urban Drainage 005860 Various 005861 Brisban			

South Burnett Regional Council General Meeting – Agenda – Wednesday 20 May 2020

Z019/2020 Actual Expenditure &	1 6 6	726 803 97		94.627.47	170,674,60		17.406.84		-	18.7	76.36 02.457.30		119,740.77		208,430,00		3,163,824.73	58 839,91	59,839.51	
2019/2020 Astual Expenditure	2,176 19	122 663 42		81,804 68	163,273,38	10,319.09	17,406.84 15A DAA 00	161,569.20	588,30174	13,767 e1	76.36 RR 015 47	19,095.21	115,317,25	9,696.00	208,430,00	00000117	2,241,403.33	59,639 91	59,639,91	
2019/2020 Commitments	103,330,00	103 330 00		2,822.79	7,401.22		0C 090 181		90,112,55	x	6 441 BR	11.788.15	4,423.52	12,363,00		11 J.	922,421.40		1	
Total Available Budget	175,000.00	245 000 00		41,052.63	67,002.11	10,320.00	17,806.00	00.079.181	633,172.94	21,200.00	53 540 KG	645,419.01	64,182.48	81,917.62	211,110.42	37,947.00	3,112,046.62	66,587.40	66,587.40	
Thirt Cuaner Budges Adjustments	20,000,00	20,000.00		BO DON TO		10,320.00	7,808.00	- 12,945,00	4	11,200,00	•			- Anna	1,151,00	587,055,00	193,521.00	30	•	
First Quarter Budget Adjustments	i. Ti€	4 F		1.0			i i			×		0	3	×	a)	(8	X	Ŷ	2	- 45 M 36 April 2020 -
2018/2019 Budget Cartyover		• •		41,052,63 en oron on	87,002,11		10,000,00	174,815,00	208,172,94	10,000,00	59.512.63	545 418 01	64,182,48	91,917,62	206,959,42	6 - x2	2,336,567.62	66,587.40	66,587,40	7
2019/2020 Adapted Budget	175,000.00	20,000.00		x 5	63	0	1	6.3	. 4	9	1	e x		đ	360,000,00	625,000.00	975,000.00	÷	3	
Project Description	ter Sarvices Nater - General Oper 005830 Regional Arc Flash Compliance-Mater 005831 Reservor Pipervork Reneval	Reservoir Inspection/Assessments-Region	lardy	004308 KMS - Burnett St Water Main Replacemen 004308 KMS - Milliom St Hatk/Direct MainPenlac	KWS - West St Water Main Replacement	Mit Woorcolin Supply Main	KWS-William St (Alfred to Markwell) Kinnerou Reservoir - Renjace Orana Pase	Gordonbrock Dam - Spillway	KWS-Youngman Street (Haly to Avoxa)	KWS- Alford St (Youngman to William) VVh	KWS-King St (Mary to Kent) WM/R KWS-Toomev St Mountman to Witiliam) W	KWS-Youndman St (Venmen to Di PSi Wi	KWS-Knight SI (RailwayToe to Hodge) W/k	Gordenbrook WTP - Post Con Contract Wi-	Gordonbrook WTP - Soda Ash Project	MI Woot collin-Reservatir Roof Replacement	1.1	Water - Kumbia 006322 Kumbia Bores - Upgrade Electrical System		
Project Code	Water Services Water - General Oper 005830 Regional Arc 005831 Reservor Pi	005832 Re	Water - Kingaroy	004308 KV			004978 KV				005470 KV				005548 Gp	200		Water - Kum 005322 Ku		

South Burnett Regional Council General Meeting – Agenda – Wednesday 20 May 2020

2019/2020 Actual Expenditure & Commitments		97 383 14	114,317,28	153.815.20	94 583.42	576,620.67	101,413.52	104 443 60	anost from	54,85	504 889 07		504,834.72	80 282 49	88.413.82 15.530.00	10 202 34	10.027,001	4,817,653.78	95 080 00 148 479 00	244,559.00	22221	2,222.21	
2019/2020 Astual Expenditure		97,393 14	14,317.28	153,815,20	94,583.42	576,620.67	101,413,52	404 449 69	monthat	54.55	68 (05 22		67,580.67	80,282.49	89,413 82 4,270 00	123.000 34	10.000.011	3,343,788.33	41,880.00	41,860.00	2,222.21	2,222.21	
2019/2020 Commitments			•	1						•	436 854 05	an Longhest	436,854.05		11,260.00	14 960 00	DD.DOZ, LT	1,473,865,45	96.080.00 107.619.00	202,699.00	¢	×	
Total Available Budget		58,205.00	14,518.00	153,846,00	54,583.00	578,726.00	101,650,49	104 050 10	20000000	100 Million	5,000.00 280.433.79	of the local data	285,433.79	80,286.95	92,000.00 14,796.00	107 001 05	ES.460,101	4,626,739.25	175.000.00 376,530.25	551,530.25	2,222.21	2,222,21	
Third Duarter T Budget Adjustments		33,205.00	GE 318.00	21 184 00	29,583,00	163,726.00	9,000,00	000000	an'anale	•	83 000 00		83,000.00	10,000,00	13,000.00	on and be	מהיכטיוסכ		23,469.75	23,469.75	337,777,41	337,777,41	
First Quarter Budger Adjustments		÷	Ŧ	õ	0-2 					k	0.0		-	4	XX				9) (-)	6 X	0.0	N	- se a 30 April 2020 -
2018/2019 Budget Cartyover		•				×.	110,850,49	110 050 40	at another		5,000,00	101 101 101	202,433.79	90,266,95		00 100 06	CR'227'DD	2,806,739,25	41.10		336,999,62	339,999,62	
2019/2020 Adapted 0202/9/2020		65,000.00	20,000.00	185 000 00	65,000.00	415,000.00					1 1		5	4	105,000.00	136 000 00	NYNNN/201	1,820,000,00	175,000.00 400,000.00	575,000.00	¢	X	
Project Description	ango	19/20-NWS-DraytonSt(Erisbane to Home)/	19/20-NMS-George St (Drayton to Elk) VVI	19/20-MMS-Mired St (Gipps to Fen y) WN	19/20-MMS-Wills Street West - WMR		Rural Water - Prosto 005320 Proston Rural Pump Station Upgrade		dai	000724 Other - Unallocated Budget - Wondai Wate	005157 Wondai-Pump Stations Replace Raw Wa 005318 Wondai Reservoir - Replace Roof Scott St		1	vater - woor poun 006154 Woorpolin - Reservoir - Replacement	005653 19/20-West Wooroolin Rd Rising Main Wiv 005829 Wooroolin Replacement Borewater Lines				stewater Services Vastewater C Beneral 005625: Respional And Fash Compliance Wastewaty 005625: Uptate Scada/C/per Security		Nastewater - Blackbu 004903 Mains & Manholes - Network Renewals		
Project Code	Water - Nanango			ODSRER 12			Rural Water - Prosto 005320 Proston Ru		Water - Wondal	000724 01	005157 W		LEAN LEADER	D06154 Wearbolin	005653 19 005829 W				Wastewater Services Wastewater - General D05625 Regional-Arc D05526 Update Scad		Wastewater - Blackbu 004903 Mains & Mai		

2019/2020 Actual Expenditure &	937.217.77	937.217.77	470.80	470.80	470.60		155 376,25	155,847.05	470.80	496,829.22	1,837,146.05		52.303.42	1 500.00		53,850.52	53,850.52	26,312,123,54	
2019/2020 Astual Expenditure	444,703.65	444.703.65	470.80	470.80	470.80		S1,U28 65	81,499.45	470.80 92,002.58	92,473.38	663,229.49		52,303 42	1,500.00		53,850.52	53,850,52	19,650,238.71	
2019/2020 Committeentle	492,514.12	492.514.12	T.	3			74,347,50	74,347.60	404,355,84	404,355.84	1,173,916.56		a. a	č.a.	a se	÷		6,661,885.23	
Total Available Budget	719,802.78		793,298.65	793,298.65	658,475.89	150,000,00	153,459.75	1,111,945,64	705,200.00 555,403.41	1,260,603.41	4,439,402.94		20, 200,002	175,000.00	51,025,00	1,024,869,58	1,024,869.58	37,405,240.50	
Third Quarter T Budges Adjustments	119,802.78	119.802.78	217,574,63	217,974,63			23,409.75	23,469.75	10		0:00			i ai	32,103,42	32,103.42	32,103.42	3,198,681,54	
First Quarter 1 Budget Adjustments 1	×		1		G	ġ	εī	*		×	9	1	. .	4	1 6-3-	9-40 -	3	2,440,378.48	+ 0201 2020 + se
2018/2019 F Sudget Carryover	300,000,00	600.000.00	576,324.02	575,324.02	858,475,89	150,000,00	4 10	808,475.89	705,200.00 555,403,41	1,260,603.41	3,584,402.94		20,200,00	175,000,00	460,748,00	655,948.00	655,948.00	15,487,881,44 -	
2019/2020 Adopted Budget	, v	o la	4		13		150,000.00	280,000.00	t i	đ.	855,000.00			4	51,025.00 350,000.00	401,025.00	401,025,00	21,159,056,00	
amject: ^H roject Description Code	Mastervater - Kringaro 004604 Mains & Manholes - Network Renewas Kri		Wastewater - Murgon 004905 Mains & Mainholes - Network Renewals		Wastewater - Nanango 004906 Mans and Manholes - Network Renewals	005499 Nanango STP Planning Study	005665 19/20-NWWS LitaytonSI SPS1 Switchboar 005627 WWTP Reconfiguration - Narrango	11	Wastewater - Wondai 004507 Mains & Manholes - Network Renewal Won 005165 Recycled Water-Upgrade Water Plant Wor				004921 Capital - Proston Landtill 005137 Kurrnoia Transfer Station 4 Skid bins		005849 Kingaroy Liquid Waste Facility 005850 Majderrwell Transfer Station		11	.1.1	

3.2.3 Intangible Assets

Council's water allocation and computer software currently make up the intangible asset balance. Council's water allocation licences are set to be revalued in 2021.

3.3 Liabilities

3.3.1 Trade and other Payables

Trade and Other Payables is made-up of creditors, which is recognised upon receipt of invoice at the amount owed. Amounts are generally settled on 30-day terms. Liabilities are also recognised for employee benefits such as wages and salaries, annual leave, RDO and TOIL.

3.3.2 Borrowings

All Council borrowings are with the Queensland Treasury Corporation (QTC). The balance as at 30 April 2020 was \$36,260,626 made-up of borrowings in the following departments:

Department	Barrowings
NRM & Parks	\$ 665,002
Finance	\$ 1,146,719
Property	\$ 1,115,320
Economic Development	\$ 421,991
Environment & Waste	\$ 783,726
Infrastructure	\$ 12,182,182
Water & Wastewater	\$ 19,945,686
Total	\$ 36,260,626

3.3.3 Provisions

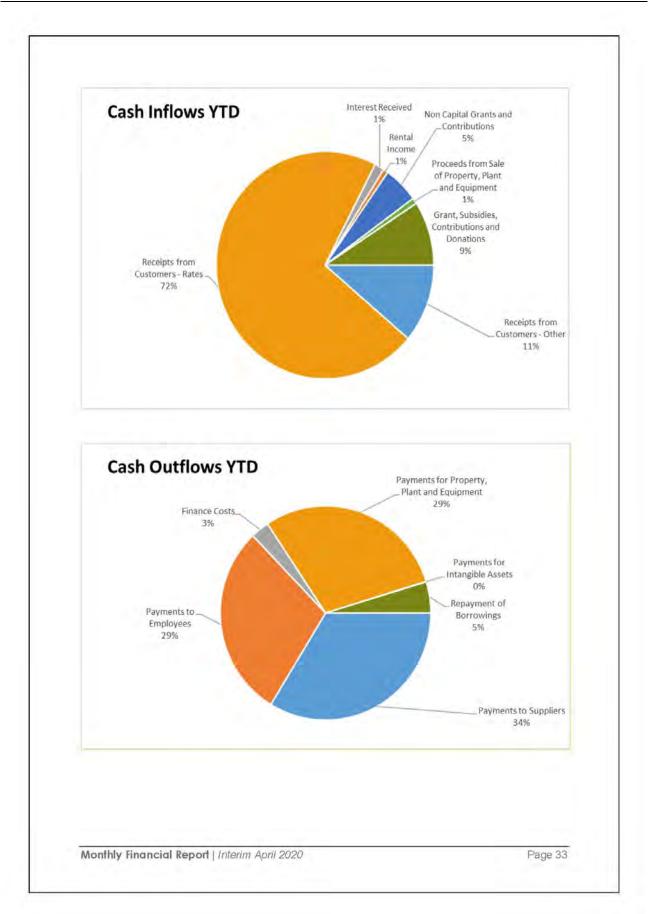
Provisions are made-up of landfill and gravel pit expected restoration costs and employee long service leave. Finance have reviewed these provisions in the third quarter review and have made assumptions on what the expected provision will be for year end. Variances may occur to what has been provisioned for depending on final discount rate percentages, yet to be released, which will be used in the final provision calculations.

3.3.4 Other Liabilities

Other liabilities is made-up of the unearned portion of the Memerambi Estate charges, prepaid rates and the State Waste Levy payment received in advance. These figures will be adjusted at year end as part of the financial statement finalisation.

Monthly Financial Report | Interim April 2020

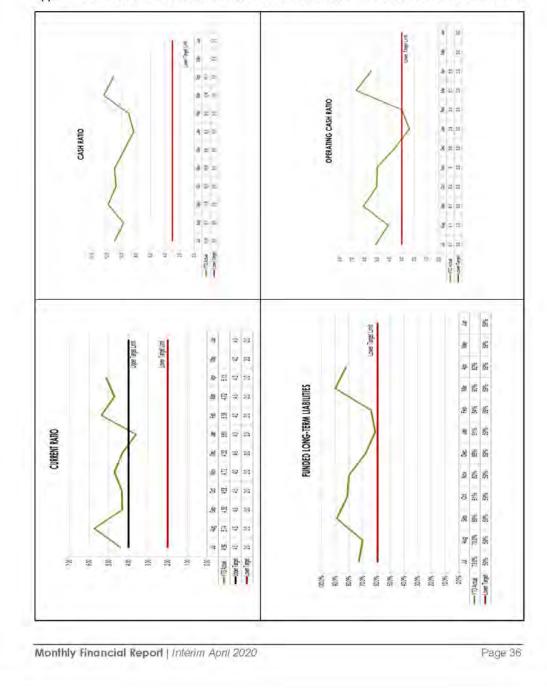
Monthly Cashflow	Oct	Nov	Dec	Jan	feb	Mar	Apr	QLA
Cash Flows from Operating Activities							1	
Receipts from Customers	006'621'25	\$2,209,246	\$1,810,488	\$1,455,534	\$3,811,307	\$16,326,502	\$3,193,530	\$53,676,931
Payments to Suppliers and Employees	(\$5,497,073)	(\$3,401,735)	(\$4,261,039)	(\$3,216,252)	(\$2,879,318)	(\$2,964,500)	(\$6,831,813)	(\$41,728,087)
	(\$3,317,172)	(\$1,192,488)	(\$2,450,551)	(\$1,760,718)	\$931,990	\$13,362,003	(\$3,638,283)	\$11,948,844
Interest Received	\$105,908	\$104,844	\$90,090	\$82,828	\$71,587	\$111,285	\$62,992	\$929,323
Rental Income	\$46,124	\$62,803	\$17,927	\$57,276	\$109,680	\$59,647	OLLIES	\$467,786
Non Capital Grants and Contributions	\$43,217	\$1,084,015	\$52,075	\$74,965	\$1,012,292	\$60,150		\$3,394,944
Finance Costs	(\$183,083)	(\$172,671)	(\$177,240)	(\$293,343)	(\$171,901)	(\$162,693)	(\$179,689)	(\$1,894,649)
Net Cash Inflow (Outflow) from Operating Activities	(\$3,305,007)	(\$113,497)	(\$2,467,699)	(\$1,838,993)	\$1,953,648	\$13,430,391	(53,723,870)	\$14,846,248
Cash Flows from Investing Activities								
Payments for Property, Plant and Equipment	(\$2,219,490)	(\$2,131,311)	(\$4,056,676)	(\$2,054,923)	(\$1,264,632)	(\$1,926,035)	(\$1,340,744)	(\$19,606,464)
Payments for Intangible Assets				(\$27,029)	(\$14,681)			(\$43,775)
Advances/(Repayments) of Loans and Advances		2	ę			e	e	
Proceeds from Sale of Property, Plant and Equipment	\$47,882	3	52,727		\$209,764	\$100,000	\$46,564	\$539,619
Grant, Subsidies, Contributions and Donations	\$558,500	\$1,230,190		4	\$309,081	\$2,809,730		\$5,944,029
Net Cash Inflow (Outflow) from Investing Activities	(\$1,613,108)	(\$501,121)	(\$4,053,949)	(\$2,081,952)	(\$760,468)	\$983,696	(\$1,294,181)	(\$13,166,591)
Cash Flows from Financing Activities								
Proceeds from Borrowings	1	1	ł	1	ŝ	1	ł	\$0
Repayment of Borrowings	\$139,688	\$135,182	\$139,688	\$139,688	\$130,676	\$139,688	\$135,182	(\$3,124,144)
Net Cash Inflow (Outflow) from Financing Activities	\$139,688	\$135,182	\$139,688	\$139,688	\$130,676	\$139,688	\$135,182	(\$3,124,144)
Cash and Cash Equivalents at the Beginning of the Period	\$51,450,916	\$46,672,489	\$45,793,053	\$39,411,093	\$35,629,836	\$36,953,692	\$51,507,467	\$48,069,086
Net Increase (Decrease) in Cash and Cash Equivalents Held	(\$4,778,427)	(5879,436)	(\$6,381,960)	(\$3,781,257)	\$1,323,856	\$14,553,775	(\$4,882,869)	(\$1,444,488)
Cash and Cash Equivalents at the End of the Period	\$46,672,489	\$45,793,053	\$39,411,093	\$35,629,836	\$36,953,692	\$51,507,467	\$46,624,598	\$46,624,598
Restricted Cash	\$24,777,935	\$24,777,935	\$24,777,935	\$24,777,935	\$24,777,935	\$23,602,859	\$23,602,859	\$23,602,859
Cash Available for Use	\$21,894,554	\$21,015,118	\$14,633,158	\$10,851,901	\$12,175,757	\$27,904,608	\$23,021,739	\$28,021,739

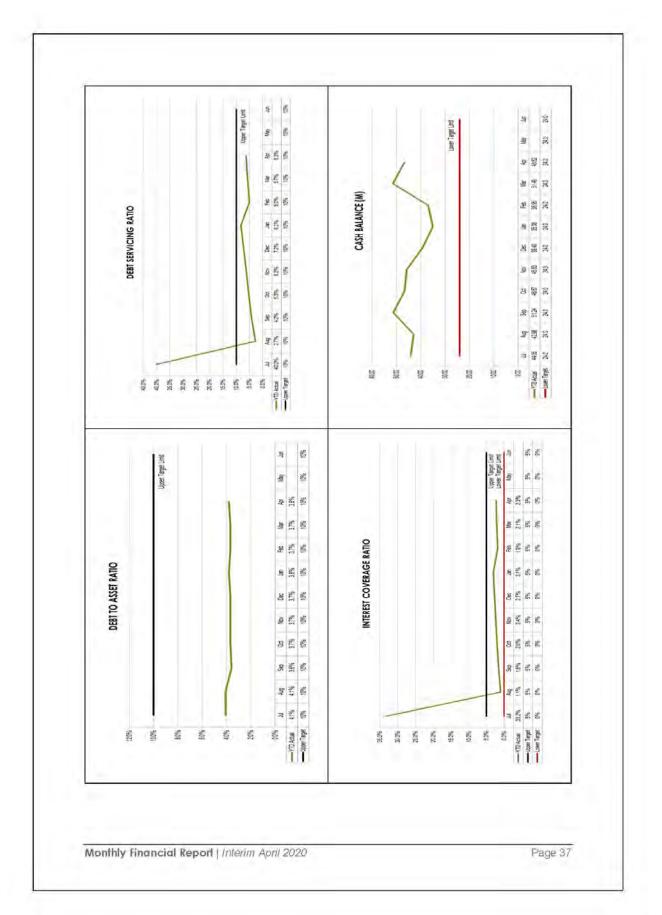


64.923 463.954.923 463.954.923 463.954.923 463.954.923 463.954.923 64.923 463.954.923 463.954.923 463.954.923 463.954.923 64.923 453.954.923 453.954.923 453.954.923 453.954.923 64.923 453.954.923 453.954.923 453.954.923 453.954.923 64.923 453.954.923 453.954.923 453.954.923 453.954.923 84.16 90.854.982 453.954.923 453.954.923 453.954.923 85.46 90.88.438 453.954.923 453.954.923 453.954.923 85.46 90.88.438 453.954.923 453.954.923 453.954.923 85.46 90.88.438 453.954.923 453.954.923 453.954.923 85.46 90.756.789 453.954.923 453.954.923 453.954.923 85.46 90.766.789 453.734.858 453.397.993 453.7391 85.46 90.756.789 90.756.789 90.723.9788 453.352.916 85.95.91 90.7163.789 90.7163.789 453.352.916 884.352.813
483,954,923 483,954,923 483,954,923 443,653,182 443,633,182 443,633,182 443,633,182 443,633,182 443,633,182 443,633,182 443,633,182 443,633,182 443,633,182 443,633,182 443,633,182 443,633,182 443,633,182 443,633,182 443,633,182 443,633,182 443,633,182 443,633,182 443,633,182 443,633,182 443,633,182 443,633,182 443,633,182 443,633,182 443,633,182 443,633,182 443,633,182 443,633,182 443,633,182 443,633,182 443,633,182 443,633,182 443,633,182 443,633,182 443,633,182 443,633,182 443,633,182 443,633,182 443,633,182 443,633,182 443,633,182 443,633,182 443,633,182 443,633,182 443,633,182 443,633,182 443,633,182 443,633,182 443,633,182 443,633,182 443,633,182 443,633,182 443,633,182 443,633,182 443,633,182 443,633,182 443,633,182 443,633,182 443,633,182 443,633,182 443,633,182 443,633,182 443,633,182 443,633,182 443,633,182 443,633,182 443,633,182 443,633,182 443,633,182 443,633,182 443,633,182 443,633,182 443,633,182 443,633,182 443,633,182 443,633,182 443,633,182 443,633,182 443,633,182 443,633,182 443,633,182 443,633,182 443,633,182 443,633,182 443,633,182 443,633,182 443,633,182 443,633,182 443,183,182 443,183,183 443,183,183 443,183,183 443,183,183 443,183,183 443,183,183 443,183,183 443,183,183 443,183,183 443,183,183 443,183,183 443,183,183 443,183,183 443,183,183 443,183,183 443,183,183 443,183,183,183 443,183,183,183,183,183,183,183,183,183,18

Number of months operating Total Operating Expanse Number of months operating (Total Operating Expanse This measures the extent to which (Total Operating Expanse Council has liquid assets available to (Gundi nas liquid assets available to Percentage of Restricted Cash and (Total Operating Expanse Long Term Liabilities backed by Cash (Total Operating Expense This indicates Councils ability to meet (Total Operating Expense Under This indicates Councils ability to meet (Total Operating Expense Total Cash that Council held (Total Operating Expense Total Cash that Council held (Cash I) To what exent our debt will be covered (Total Operating Expense To what exent our debt will be covered (Total Operating Expense Total Cash that Council held (Cash I) Total Sasets (Total Sasets	Description	Formula	SBRC's Target	Status
Number of months operating expenditure covered by working cash appenditure covered by working cash bed Cash Held - Restricted Cash (Total Operating Expense - Depreciation)/Nomber of Pertodas This measures the edent to which council has liquid assets available of need short term financial obligations (Larent Aissets (Larent Aissets) This measures the edent to which council has liquid assets available of term Liabilities backed by Cash (Long Term Liabilities backed by (Long Term Liabilities to covered (Long te	Number of months operating expenditure covered by total cash held	Cash Neta [Total Operating Expense - Depreciation]/Number of Periods	Targel greater than or equal to 3 months	*
Current Assets Current Liasti Current Longhilties Cash Hone - Current Borrowings Interest Expense + Ioom Redemption Total Operating Revence Current and Kon – Current Loons Current Loons Total Operating Revence Ret Interest Expense on Debth Service Total Operating Revence	Number of months operating expenditure covered by working cash held	Cash Held – Restricted Cash (Totel Operating Expense – Depreciation)/Number of Pertods	Targel greater than or equal to 3 months	*
Percentage of Restinited Cash and Long Term Liebtifiles backed by Cash Cash Held This indicates Councils ability to meet urrent debt instatments with recurrent revenue Total Operating Revenue This indicates Councils ability to meet urrent debt instatments with recurrent revenue Total Operating Revenue Total Cash that Council held Total Operating Revenue Total Cash that Council held Cosh Held at Period End Total Cash that Council held Cosh Held at Period End Total Cash that Council held Current and Kon – Current Loons by total assets This ratio demonstrates the extent which operating revenues are being used to meet the financing charges Interest Expense on Bath Service	This measures the extent to which Councel has liquid assets available to meet short term financial obligations	Current Asets Current Landlittes	Target between 2.0 & 4.0	*
Interest Expense + Loun Redemption Total Operating Revenue Cash Held at Period End Unreat and Non – Current Loons Total Assets Ret Interest Expense on Dela Service Total Operating Revenue	Percentage of Restricted Cash and Long Term Liabilities backed by Cash	Cash Held Rectricted Cash + Non - Current Borrownyss	Targel greater than or equal to 59%	÷
Cash Held at Period End Current and Non – Current Loons Total Nov – Current Loons Net Interest Expense on Dela Service Total Operating Revance	This indicates Councifs ability to meet current debt instalments with recurrent revenue	Interest Expense + Loun Redemption Total Operating Revenue	Targel less than or equal to 10%	*
Curreeu and Non – Current Loans Total Assets Net Interest Expense on Delia Service Total Operating Revenue	Total Cash that Council held	Cash Held at Period End	Targel greater than or equal to \$24M	2
Net Interest Expense on Deht Service Total Operating Researce	To what exent our debt will be covered by total assets	Current and Non – Current Loans Point Assets	Target less than or equal to 10%	•
	This ratio demonstrates the extent which operating revenues are being used to meet the financing charges	Net Interest Expense on Beht Service Total Operating Revance	Target between 0% and 5%	
		Idescription Mumber of months operating expenditure covered by total cash held Number of months operating expenditure covered by working cash held This measures the adent to which council has fiquid assets available to meet short term financial obligations Percenage of Restinted Cash and Long Term Liablifities backed by Cash This indicates Councils ability to meet current debt instatments with recurrent revenue Total Cash that Council held by total assets by total assets the revenues are being used to meet the financing charges used to meet the financing charges	Description Family Costs Held Munder of months operating expenditure covered by total cash held Costs Held Munder of months operating expenditure covered by working cash held (Total Operating Expense - Deprectation)/Number of Periols (Total Cash and Long Term Liabilities backed by Cash (Total Cash and Long Term Liabilities backed by Cash (Total Cash had Long Term Liabilities backed by Cash (Total Cash had Long Term Liabilities backed by Cash (Total Cash had Long Term Liabilities backed by Cash (Total Cash had Connect ability to met (Total Cash had (Cash Held (Liabilities backed by Cash (Total Cash had Connect ability to met (Total Cash had (Cash Held (Liabilities backed by Cash (Total Cash had (Cash Held (Cash Held (C	

The current monthly ratios are tracking on target, except for the current ratio. This is over target as Council's Trade and Other Receivables at \$7.68m and Cash and Cash Equivalents of \$46.6m create a relatively high current asset balance. This high balance should slowly decrease over the next two months although we do expect that our Trade Receivables balance will remain higher than average due to the current economic situation. Based on the latest predictions from the third quarter review, we are expecting that this ratio will remain above the upper limit of 4 at the end of June. This will continue to be monitored over the next few months.





7.0 Investments

Council had \$46.6m held in bank accounts at 30 April 2020. Out of this balance 88% was held with QTC with an end of month interest rate of 1.46% and the remaining 12% was with Commonwealth Bank with an interest rate of 0.75%. With low interest rates causing the term deposit market to be uncompetitive, Council has not invested any funds in term deposits with other institutions at this time.

Institution	Rating	Rate at 30/06/2019	Current Rate
QTC	A1+	2.39%	1.46%
CBA General Account (new)	A1+	1.75%	0.75%
CBA General Account	A1+	1.75%	0.75%

Monthly Financial Report | Interim April 2020

Maximum Funds Limit	No Limit	W02\$	
Individual Counter Party Limit	100%	25% to 35%	
Short Term Rating	41+	Alt	
% to Portfolio	0.88	0.12	
Admin Net Interest Investment Charge Income Balance 30 April 2020	41,217,350	5,440,034	46,657,384
Net Interest Income	541,059	64,916	605,974
Admin Charge	48,289	1	48,289
interest Incomé	589,347	64,916	654,263
Balance	40,676,291	5,375,118	46,051,410
Redemptions	22,000,000	113,564,520	135,564,520
Deposits	21,000,000	112,616,554	133,616,554
Interest Rate	1.46%	0.75%	
Opening Investment Balance 1 July 2019	41,676,291	6,323,084	47,999,375
Financial Institution	Queensland Treasury Corporation	Commonwealth Bank Australia General Operating Account	Total

8.0 Road Report

Total expenditure plus committed costs across the region as of reporting date is \$5.404m, up approximately \$677k compared to the previous month.

Task Task Description	YTD Actuals	YTD Commitments	ACTUALS
Works Project: 005453 - Maintenance - Bridges - 2018		ommuments	ACTUALS
Asset: 0026689 - Bridge			
OP.030365 Boughyard Bridge - Iron Pot Rd	1,147.50	-	1,147.50
	1,147.50		1,147.50
Maintenance - Bridges - 2018/19 Total	1,147.50		1,147.50
Works Project: 005467 - Maintenance 2018/19			
Asset: 0032880 - Alford Street			
OP.031190 Alford Street - Drainage (install grate)	1,710.59		1,710.59
	1,710.59		1,710.59
Asset: 0055590 - RD# 100	AE EE		4E 66
OP.031864 Allens rd. Blocked drains & replace head	45.55		45.55
Asset: 0023011 - Blackbutt Crows Nest	40,00		40.00
OP.031083 Bbull Crows Nest Rd - Gravel Supply	2,444.29		2,444.29
	2,444.29		2,444.29
Asset: 0023023 - Formation	Constraint.		1000.000
OP.031082 Bbutt Crows Nest Rd - Shoulder Grading	6,541.04		6,541.04
Asset: 0023026 - Formation	6,541.04		6,541.04
OP.031082 Bbutt Crows Nest Rd - Shoulder Grading	6,541.04		6,541.04
	6,541.04		6,541.04
Asset: 0023029 - Formation	10.000		1 Shares
OP 031082 Bbutt Crows Nest Rd - Shoulder Grading	3,270.52		3,270.52
Asset: 0023138 - Bond Street	3,270.52		3,270.52
OP.031321 Bond St - Pothole Patch various	1,532.77	4.	1,532.77
	1,532.77		1,532.77
Asset: 0023330 - Boonenne Ellesmere R			
OP.031723 Boonenne Ellesmere Road	1,424.88	×	1,424.88
Associa 0000047 - Deschlande Dimeterland	1,424.88	т.	1,424.88
Asset: 0023617 - Brooklands Pimpimbud OP.031111 Brooklands Pimpimbudgee Rd	1,579,40		1,579.40
-	1,579.40	1	1.579.40
Asset: 0023851 - Bushcamp Road	1.001.00		
OP.031112 Bushcamp Rd - Grid modification	175.66	8	175.66
and the second	175.66	-	175.66
Asset: 0022054 - Ellesmere Road OP.031696 Ellesmere Road Shoulder Repairs	3,163.48		3,163,48
OP US 1080 Elleanere Ruad Shoulder Repairs	3,163.48		3,163.48
Asset: 0025200 - Ferris Road			
OP.031708 Ferris Rd - Murgon	715.33	-	715.33
OP.031729 Ferris Rd - Murgon	2,082.57		2,082.57
Access of official standard Band	2,797.90	~	2,797.90
Asset: 0025261 - Findlays Road OP.031730 Findlays Road Drainage	253.50		253.50
Shiwari so Finalaya Noad Draillage	253.50		253.50

Monthly Financial Report | Interim April 2020

Task Task Description	YTD Actuals	YTD Commitments	ACTUALS
Asset: 0034289 - Glendon Street			
OP.031688 Glendon st sign	19,45	-	19.45
	19.45	Ţ	19.45
Asset: 0025705 - Glenmore Road OP.031054 Glenmore Rd - Gravel supply	593.22		593.22
OP.031054 Gleninole Rd - Glaver supply	593.22		593.22
Asset: 0026686 - Ironpot Road	JUJ.LL		555.21
OP.030862 Ironpot Road - Patrol Grade	100.14		100.14
	100.14		100.14
Asset: 0037712 - MacAlister Street			
OP.030406 MacAllister St - pothole on edge	480.33	· · · · · · · · · · · · · · · · · · ·	480.33
	480.33	× .	480.33
Asset: 0027843 - Majors Road DP.031383 Major Rd Pothole patch	440.40		110.11
DP.031383 Major Rd Potnole patch	113.18		113.18
Asset: 0027988 - Manumbar Road	113.10		115.10
OP.031635 Manumbar rd Gravel top up	310.00		310.00
	310.00		310.00
Asset: 0028294 - Memerambi Barkers Cr			
OP.031776 Memerambi Barkers Crek Roadf Medium Grad	355.22		355.23
	355.22		355.23
Asset: 0038958 - Muir Street			
OP.031402 Muir Street Blackbutt - Remove tree	84.25		84.2
Asset: 0028704 - Nanango Brooklands R	84.25		64.25
OP.031739 Nanango Brooklands Rd - Edge Repairs	979.60		979.60
	979.60		979.60
Asset: 0029258 - Old Esk Road			
OP.031129 Old Esk Rd - Heavy Grade	1,488.00		1,488.00
	1,488.00	· · · · · ·	1,488.00
Asset: 0022139 - Peron Road	100 54		100 5
OP.031685 Peron Road - Patrol Grade	433.54		433.54
Asset: 0039008 - Pincott Lane	433.94		433.54
OP.031684 Pincott Lane - Patrol Grade	1,534,74	è	1.534.74
	1,534.74		1,534.74
Asset: 0030141 - Reifs Road			0.000
OP.031732 Reifs rd tree trimming	1,246.77		1,246.7
	1,246.77		1,246.77
Asset: 0030226 - River Road			
OP.031680 River road - Replacing 60k sign on river	53.75	· ·	53.75
Asset: 0030384 - Royles Road	53.75	1	63.70
OP.030289 Royles Road- Clean open drains	140.24		140.24
or course incluse room or one around	140.24		140.24
Asset: 0030441 - Ryan Reagon Road			
OP.030843 Ryan Reagon Road - Patrol Grade	854.34		854.34
has been also that	854.34		854.34
Asset: 0036565 - Shiraz Court			
OP.031774 Shiraz Crt - Moffatdale	125.82		125.82
Assat: 0021222 Taxaan Pallway Boad	125.82		125.83
Asset: 0031232 - Tarong Rallway Road OP.031683 Tarong Railway Road - Patrol Grade	854.34		854.34
a salada Tanong Nanway Nord - Fandi Glade	854.34	-	854.34

Task Task Description	YTD Actuals	YTD Commitments	ACTUALS
Asset: 0031237 - Tarong Yarraman Road	20.00		
OP.030841 Tarong Yarraman Road - Patrol Grade	854.34		854.3
Asset: 0031633 - Walsh Road	001.01		004.0
OP.029656 Walsh Rd - Rural Addressing	66.76		66.7
and the second to define the states	66.76		66.7
Asset: 0037016 - Waterview Drive	75 72		-
OP.031775 Waterview Dr - Moffatdale	25.23	-	25.2
	20.20		20.1
Maintenance 2018/19 Total	42,193.88	· · · ·	42,193.8
Works Project: 005723 - Maintenance - Roads - 2019	20		
Asset: 0055382 - RD# 5			
OP.034177 Durong School - Street Sweep	541.55		541.5
OP.034372 Aberdeen Ave. signs & guideposts	391.24		391.2
	932.79		932.7
Asset: 0056451 - RD# 25	10.602.96		10 000
OP.034364 Aerodrome rd Pavement repair OP.035405 Aerodrome rd. repair signage	532.66		10,602.9 532.6
or uso of Merodiume in repair agriage	11,135.62	- V -	11,135.0
Asset: 0032700 - RD# 40			
OP.032176 Haly sl Tree Trimming	457.41		457.4
March and and the	457.41		457.4
Asset: 0055806 - RD# 40 OP.033567 Albert st trim overhanging branches	237.06		227.0
OP.055507 Albert st thin overhanging branches	237.06		237.0
Asset: 0022486 - Alcocks Road			
OP.032306 Alcocks Rd (Patrol Grade)	621.53		621.6
	621.53	*	621.
Asset: 0029633 - RD# 50			
OP.032310 Duff Boundary Rd (Patrol grade)	6,794.27 6.794.27		6,794.3
Asset: 0032827 - Alexander Street	0,194.27		0,104.0
OP.035042 Call Out - Alexander St	102.72	Q	102.3
	102.72	- * -	102.7
Asset: 0057136 - ROAD #60			
OP.032949 Alexander st, yellow no standing lines	375.26		375.2
Asset: 0056511 - RD# 65	3/5.20		3/5.4
OP 032630 Alford St - Pothole patch	245.05	~	245.0
OP.032778 Alford St. replace streetblade	688.35	-	688.3
OP.032781 Alford St. footpath repairs	827.98		827.9
OP.032889 Alford st. keep left sign	48.27	1	48.2
OP.033565 Alford st. footpath trip hazard	342.41		342.4
OP.033566 Alford st. trim overhanging branches OP.033926 Alford st. cleanout open drain & culvert	175.04 2,936.20		175.0 2,936.2
OP.035400 Alford st. Repair signage	2,956.20		2,930.1
	5,510.86		5,510.8
Asset: 0056510 - RD# 70	No. of Concession		
OP.033641 Alford st east replace gully grate	1,775.47	8	1,775.4
OP.033807 Alford st. East cleanout pipe outlets	115.84		115.8

Task Task Description	YTD Actuals	YTD Commitments	ACTUALS
Asset: 0055730 - RD# 75		Communents	ACTORES
OP.032222 Alfred St. Repair pothole	1,697.03		1,697.03
	1,697.03		1,697.03
Asset: 0027045 - RD# 80			
OP.032560 Alice creek rd	9,136.24		9,136.24
	9,136.24		9,136.24
Asset: 0055807 - RD# 85 OP.033574 Alice st, trim overhanging branches	1.019.32		1.040.00
OP.035190 Alice st. install new streetblade	55.00		1,019.32
OF 000 150 Alice at marall new all boundue	1.074.32		1.074.32
Asset: 0056233 - RD# 95	1,014.01		1,014.01
OP.034811 Allen rd. Streetblade	238.36		238.36
	238.36		238.36
Asset: 0055385 - RD# 120			
OP.034812 Althause rd streetblade	799.84		799.84
and the second	799.84	· · · · · · · · · · · · · · · · · · ·	799.84
Asset: 0025096 - RD# 120			24.25
OP.034109 Althause Rd	2.733.57		2,733.57
Asset: 0056240 - RD# 130	2,733.57		2,733.57
OP.035051 Anderson rd. Trim trees & shrubs	562.00		562.00
or boodor Anneratina, minneea o ambita	562.00		562.00
Asset: 0039430 - RD# 135			
OP.032012 Andersons rd tree removal	2,832.20		2,832.20
OP.032609 Andersons rd	5,294.09		5,294.09
	8,126.29		8,126.29
Asset: 0022005 - Andrew Street			1.1
OP.034439 Andrew SI - Patrol Grade	327.48		327.48
Assel: 0056243 - RD# 150	327.48	-	327.48
OP.033726 Andrew st. replace damaged signpost	228.93		228.93
OF.033726 Andrew st. replace damaged signpost	228.93		228.93
Asset: 0056244 - RD# 165	220.00		220.01
OP.034374 Anita Road - Shoulder resheet	905.77		905.77
	905.77		905.77
Asset: 0039475 - RD# 165			
OP.032664 Anita rd Boom Mowing	169.76		169.76
the starte of the second second	169.76		169.76
Asset: 0056514 - RD# 175			
OP.033465 Annings Id. damaged stop sign	572.65		572.65
Asset: 0045283 - RD# 175	572.60		5/2.55
OP.034074 Annings Rd	619.12		619.12
or addorf Anningaria	619.12		619.12
Asset: 0031279 - RD# 185			
OP.033214 Appin SI West AH Callout	376.50		376.50
	376.50	× .	376.50
Asset: 0045275 - RD# 190			
OP.033504 Archookoora Rd	1,583.56	-	1,583.56
	1,583.56		1,583.56
Asset: 0039493 - RD# 195	0.000.00		
OP.033372 Armsrongs Rd	3,008.62		3,008.62
	3,008.62		3,008.63

and the second second	A REAL PROPERTY OF A READ REAL PROPERTY OF A REAL P	and a strength	YTD	TOTAL YTD
Task	Task Description	YTD Actuals	Commitments	ACTUALS
	6515 - RD# 220			
OP.033426	Arthur st west Cutback dead tree	2,322.89		2,322.8
		2,322.89	Ť	2,322.8
	5100 - RD# 225	-	Subsec	10000000
OP.035064	Arthurs Lane - Patrol Grade	7,837.31	3,636.36	11,473.6
A	5398 - RD# 250	7,837.31	3,636.36	11,473.6
	Avoca st. fix manhole lid	191.77		191.7
	Avoca St - Call out remove dead possum	42.55		42.5
OF .000004	Aroua of - Gail but territive dead possuin	234.32		734 3
Asset: 002	5138 - RD# 285	204.02		204.0
OP.033626	Baker Rd	1,428.86	1	1,428.8
		1,428.86		1,428.8
Asset: 002	5142 - RD# 290			
OP.034728	Ballin Rd - Patrol Grade	2,838.62		2,838.6
		2,838.62	· · ·	2,838.6
	7153 - RD# 330			- A. A. A.
OP.034085	Barlill rd	1,063.41		1.063.4
	and the second se	1,063.41		1,063.4
and the second second	7075 - RD# 345 Barret Rd (Patrol grade)	531.44		531.4
OP.032402	Barrel Rd (Parol glade)	531.44		531.4
Asset: 004	5377 - RD# 350	031.44		001.4
	Barrons rd Patrol Grade	1,823,76	- T.	1.823.7
		1.823.76		1,823.7
Asset: 005	5519 - RD# 350	-1		9.000
OP.034897	Barrons rd. cleanout drains	614.37		614.3
		614.37		614.3
	2676 - Barsbys Road			
OP.032371	Barsbys Rd - Pothole patch	640.18		640.1
		640.18		640.1
	2679 - Basin Road			
OP.032637	Basin Road-Heavy Formation Grade	17,953.39	×	17,953.3
Annati Anti	3257 - RD# 370	17,953.39		17,953.3
	Bassingthwaightes Rd	7,980.09		7,980.0
01.004211	Dessingument inc.	7,980.09		7,980.0
Asset: 004	3266 - RD# 370	1,000.00		1100010
	Bassingthwaightes rd patrol grade	1,121.80	- 14C	1,121.8
		1.121.80		1,121.8
Asset: 0044	8596 - RD# 375			
OP.032134	Bayliss rd Patrol Grade	868.76		868.7
		868.76		868.7
	5014 - RD# 380	A 14 1 14		Prove of
OP.032952	Baynes st. reshape corners & remove exce	4,918.17		4,918.1
A such as a	THE DOWNER	4,918.17		4,918.1
	5435 - RD# 865 Beare rd. install new streetblades	107 00		107.0
OP.035391	beare (d. Install new streetblades	407.32	-	407.3
Asset: 000	2696 - Beers Road	407.32		407.3
	Beers Road Mntce grade	22,869,14	· · · · ·	22,869.1
	and a state of the			

and the second second	2 1 2 1 2 1 2 1 2 1 2 1 2 1 2 1 2 1 2 1	and a state of	YTD	TOTAL YTD
Task	Task Description	YTD Actuals.	Commitments	ACTUALS
	5216 - RD# 400	0.1 Mar. 1		
OP.032318	Behan rd (Patrol grade)	3,510.69		3,510.69
		3,510,69	Ť	3,510.65
Charle Adda	9643 - RD# 405			
OP.033238	Beils rd Patrol Grade	1,991.30		1,991.30
	ALL	1,991.30		1,991.30
	5432 - RD# 410			
OP.032759	Beitzel Rd. replace streetblade	330.69		330.6
	TOL Dates Dates	330.69		330.6
	2734 - Belair Drive Belair Drive Shoulders			
		552.45		552.4
and the second second	Belair Drive Shoulder Repair	548.76		548.7
OP.035194	Belair Drive Shoulder Repair	382.69		382.6
Anest Dee	5232 - RD# 420	1,483.90		1,483.9
	Begrave nd	2,513.58		2,513.5
UP.032004	Beglave Id	2,513,58		2,513.5
Accat: 005	5399 - RD# 435	2,313,30		2,510,5
	Bellbird rd - Shoulder Resheet	59,443.92		59,443.9
	Bellbird rd. Repair floodway sign	332.70		332.7
	Bellbird rd. replace faded streetblades	479.52		479.5
01.000001	benard in replace most street mates	60,256.14		60,256.1
Asset: 002	5240 - RD# 435	00,200.14		00,200.1
	Bellbird Rd Pavement Repair	7,383,74		7,383.7
41 (644445)	and the second second second second	7,383.74		7,383.7
Asset: 002	5304 - RD# 445	A Contract		disease.
OP.034098	Bellottis Rd	6,234.68		6,234.68
		6,234.68		6,234.68
Asset: 002	9647 - RD# 450			
OP.032614	Bells Rd	795.17		795.1
		795.17		795.13
Asset: 002	5318 - RD# 460			
OP.032657	Benair rd Patrol Grade	1,269.01	×	1,269.01
		1,269.01		1,269.0
	8504 - RD# 465			
OP.034270	Benjamins Rd	3,206,54		3,206.5
		3,206.54		3,206.5
	6269 - RD# 480			-
OP.035079	Berlin Rd. install new signs	2,030.03		2,030.0
		2,030.03	0	2,030.03
CARGE TALL FRAME	6521 - RD# 490	1 000 00		* 633 6
OP.033049	Bernard Crescent replace stormwater lid	1,932.92	- ×	1,932.9
Annati Anti	5435 - RD# 505	1,932.92		1,932.9
	Beutels rd patrol grade	1,171.13		1,171.13
01.032020	Dedicis la parior grade	1,171.13		1,171.1
Asset 000	2920 - Bicks Road	1,171.15		1,171.1.
	Bicks Rd - Pothole patch	8,360.08		8,360.0
	and the Policie pater	8,360.08		8,360.0
Asset: 005	8177 - RD# 515	0,000.00		0.000.00
	Bicks rd premix patching	2 053.80		2.053.8
OP 033998		2 03 1 00	-	2.023.00

Task	Task Description	YTD Actuals	YTD	TOTAL YTD
			Commitments	ACTUALS
	5447 - RD# 535	1015.04		
OP.033462	Birchs Rd	1,615,81		1,615.8
	9651 - RD# 545	1,615.81	Ţ	1,615.8
OP.032618		1.074.59		
OP.032618	Birds Rd	1.074.59		1,074.5
Annala BREI	5405 - RD# 550	1,074.09		1,074.0
	Birt Rd. reseal prep tree trimming	865.97		865.9
	Birt rd reinstall street sign	151.32	- C	151.3
	Birt rd. Cleanout drains & culverts	2,614.08		2,614.0
UP.030124	Bitt fu. Cleanout drains & cuiverts	3,631.37		3,631.3
Annat: 000	368 - RD# 550	3,631.37		0,001.0
OP.032717		2,305.20		2.305.2
OP.032/11	Diri Ka	2,305.20		2,305.2
Accot: 0000	5382 - RD# 560	2,305.20		2,305.2
all and the second second	Bishop Rd	2,470,12		2,470.1
	Bishops Rd	1,105.09		1,105.0
OF.034114	bisilops No	3.575.21		3.575.2
Arrah 000	5390 - RD# 580	3,575,21	-	3,575.2
	Blackburns Rd	1,332,39		1,332,3
OP.034102	Diackbuills Ru	1.332.39		1,332.3
Acast: DOEL	3381 - RD# 585	1,002.05	- V -	1,002.0
	Blackbutt Crows Nest - Pothole Patch	2.622.55		2.622.5
	Blackbutt CrowsNest rd. Tree across road	121.38		121.3
	Blackbutt Crows Nest - Pothole patch	3,278.37	- C -	3,278.3
01.034404	Diackoutt Grows Near - Politicie pateit	6,022.30		6.022.3
Ascet: 005	5788 - RD# 590	0,022.00		0,022.0
	Blackbutt st. trim trees obscuring view	373.85		373.8
01.001001	Briston at min note bostoning from	373.85		373.8
Asset: 0026	5400 - RD# 595			
	Blacks crossing Rd	1.005.99	100 A	1,005.9
		1.005.99		1,005.9
Asset: 004	5451 - RD# 570	1,000		0.000
	Blacks Lane	804.37		804.3
AT NOT DUNC		804.37		804.3
Asset: 0025	5421 - RD# 620			
Contraction of the second	Boardman Rd Grade	15,775.00		15,775.0
No Contrast	- Andreas and a starting of the starting of the	15,775.00		15,775.0
Asset: 0055	5411 - RD# 625	1000 1012		10000
	Boat Mountain rd.remove low branches	634.72		634.7
	Boat Mountain rd. Clear drain & culvert	639.44		639.4
	and the second	1,274.16		1,274.1
Asset: 0057	7180 - Boat Ramp Road			
	Boal Ramp Road - Boat ramp repairs	13,174.39		13,174.3
	and the count of the state of the set	13,174.39	× .	13,174.3
Asset: 0048	3508 - RD# 645			1.6
OP.033432	Boisens rd	849.90		849.9
		849.90		849.9
Asset: 005	5413 - RD# 650			
	Boldery Rd. clear blocked drains	1.638.86		1,638.8
		1,638.86		1,638.8
Asset: 002	5473 - RD# 650			
a set a set a set a set	Boldery Rd	3.200.31		3,200,3
OP.033506				

Task	Task Description	YTD Actuals	YTD Commitments	ACTUALS
Asset: 002	9661 - RD# 660	h h the state		
OP.033794	Bonds Rd	4,177,92	-	4,177.9
		4,177.92	1	4,177.9
	3152 - Booie Crawford Road	and the		
OP.033030	Bobie Crawford Rd - Call out	603.56	- ÷-	603.5
		603.56		603.5
	5175 - RD# 670 Boole Crawford rd reinstall sign	445.27		445.2
OP.033704	Boble Crawford to ternstall sign	445.27		445.2
Asset: 005	5638 - RD# 675	440.27		440.2
	Bopie Rd - Pothole Patch various	18,025.00		18,025.0
	Booie rd reinstall floodway sign	280.85		280.8
	Booie rd. clear drains and pipe inlets	2,859.38		2,859.3
	Booie rd. tree across road-callout	117.25	i	117.2
	A THE REAL PROPERTY AND A THE REAL	21,282.48		21,282.4
Asset: 002	5491 - RD# 680	and the second		
OP.032567	Bookless rd	3,704.71		3,704.7
		3,704.71		3,704.7
Asset: 005	5449 - RD# 690			
OP.033093	Boondoom Dam Lookout Rd - B/house entran	14,506.01	×	14,506.0
		14,506.01		14,506.0
	6433 - RD# 700			
	Boonenne Ellesmere rd. clean drains	985.55	a states	985.5
OP.035379	Boonenne Ellesmere rd. pipe extensions	6,666,37	1,246.76	7,913.1
		7,651.92	1,246.76	8,898.6
0101-11 -11 -11 -	3033 - RD# 700	110.00		
OP.032173	Boonenne Ellesmere Rd - Signage	440.28		440.2
Arret 004	3070 - RD# 700	440.20		440.2
	Boonenne Ellesmere Rd - T junction sign	662.73		662.7
01.002110	Domenne Elicamere Ra i junction agri	662.73		662.7
Asset: 002	5504 - RD# 705	502.10		
	Boonenne Rd - Patrol Grade	16,189.52	× .	16,189.5
		16.189.52		16,189.5
Asset: 005	5335 - RD# 725	- all earlies		
OP.033480	Borcharts rd. remove overhanging branch	750.00		750.0
		750.00		750.0
Asset: 004	1174 - RD# 725			
OP.032799	Borcharts Rd	1,091.67		1,091.6
	All a state and	1,091.67		1,091.6
	5416 - RD# 720	2.701.5.1		0.145.5
	Borcherts Hill Rd - Pothole patch	9,169.91	8	9,169.9
OP.034375	Borcherts Hill rd. Guideposts	114.98		114.9
		9,284.89		9,284.8
	5508 - RD# 720 Borcherts hill rd	E 949.94		E 940.0
UP-033448	Burchell's hill ra	5,342.21	X	5,342.2
Appat: 000	5524 - RD# 735	5,342.21		5,342.2
	Bowhunters Rd Patrol Grade	1.073.18		1.073.1
01.035321	Downlanders No. Fallor Grade	1,073.18		1,073.1
Asset: 002	3427 - Bowman Road	1,0/3.10		1,073.1
	Bowman Drive Glass on the road	200.34		200.3
		200104		200.0

	The second se		YTD	TOTAL YTD
Task	Task Description	YTD Actuals	Commitments	ACTUALS
Asset: 005	5371 - RD# 740			
OP.034677	Bowman Rd - Pothole patch	887.68	-	887.6
OP.034722	Bowman rd. missing 50 km sign	509.97	-	509.9
OP.034986	Bowman rd. replace faded 80km sign	592.04		592.0
	and a start of a	1,989.69	÷	1,989.6
Contraction of the second s	8677 - RD# 745	100.00		
OP.034809	Boyne River rd. streetblade	728.12		728.1
		728.12	1	728.1
101 L C C C C C C C C C C C C C C C C C C	8612 - RD# 746	1000 51		1000
OP.033351	Boyne river rd	4,963.51	-	4,963.6
Annal, nan	ACE Budley Band	4,963.51	0.1	4,963.5
	3465 - Bradley Road Bradley Road - Patrol Grade	5.836.66	1.648.48	7.485.1
OP.032125	Bradley Road - Patrol Grade	5,836.66	1,648.48	7,485.1
Accet: 005	5362 - RD# 755	5,050,05	1,040.40	1,405.
	Bradleys rd signage	644.23		644.2
51.401551	predicto la pignago	644,23		644.2
Asset: 003	5862 - RD# 775	9.00-0		
OP.032119	Bramston st Tree trimming	22.10		22.1
CCCC 200 MAS		22.10	-	22.1
Asset: 000	7907 - Bridge			
OP.032633	Call out Ironpot Road	304.19		304.1
		304.19		304.1
Asset: 005	5420 - RD# 800			
OP.034658	Bridget and Carroll Rd - Install pipe	3,185.70		3,185.7
		3,185.70	· · · · · ·	3,185.7
	5556 - RD# 800	- A. S.		
1.1776.005 1.470	Bridget Carroll Rd	1,030.60		1,030.6
OP.033421	River Rd	4,179.27	-	4,179.2
		5,209.87	· · · · ·	5,209.8
CALMAND TO TAK	5421 - RD# 815	101.00		
OP.033253	Brights rd. replace RA. & guideposts	151.95		151.9
Arnali 000	5565 - RD# 815	151.95		151.5
	Brights rd tree prune	474.43		474.4
OF.000120	Brights id tree plane	474.43		474.4
Accet: 002	5566 - RD# 815	4/4/45		+(+,-
	Brights Rd	2,013,45		2,013.4
	- Advised the	2.013.45		2.013.4
Asset: 005	5737 - RD# 820			
OP.033560	Brisbane st. cleanout stornwater pit	219.46		219.4
OP.033596	Brisbane st. edge dropoff on D/way	929.92	8	929.9
OP.035098	Brisbane street - Drainage	5,405.82	3	5,405.8
		6,555.20		6,555.2
	9783 - RD# 830			
OP.032280	Broad creek rd (Patrol grade)	5,067.71		5,067.7
		5,067.71	(C)	5,067.7
1 2 2 4 3 K 1 7 K 1 7	9784 - RD# 830			10000000
	Hodges Dip r	10,060.82	9	10,060.8
OP.034281	Broad Creek Rd	21,882.77		21,882.7
		31,943.59		31,943.0

Task	Task Description	YTD Actuals	YTD Commitments	ACTUALS
	450 - RD# 840			
	Brocklehurst rd. remove fallen free	529.21		529.21
OP.034668	Brocklehurst rd. Drainage scour	1,498.48		1,498.48
	047 Description de Disselanteurd	2,027.69		2,027.65
	617 - Brooklands Pimpimbud	47 447 00		47 447.00
JP.032009	Brooklands Pimpimbudgee Rd - Pothole pat	17,417.38		17,417.38
Accet: 0055	426 - RD# 860	17,417.30	· · · · ·	17,417.50
	Brooklands Pimpimbudgee Rd. trees	309.04		309.04
	Brooklands Pimpimbudgee - Pothole patch	3,556,95		3,556,9
01.004000	broomenda i implimbidgee i omole pater	3.865.99		3,865.9
Asset: 0025	665 - RD# 860			
	Pimpimbudgee Rd (Patrol grade)	2,431.15		2,431.15
	· infantage · · · · · · · · · · · · · · · · · · ·	2,431.15	- "e"-	2,431.1
Asset: 0026	720 - RD# 885			
OP.033507	Buchholz Rd	2,168.60	L	2,168.6
		2,168.60		2,168.6
Asset: 0044	986 - RD# 900			
OP.032749	Bullcamp rd	3,518.73		3,518.73
		3,518.73		3,518.73
Assel: 0025	724 - RD# 905			
OP.033537	Bullcamp Runnymeade	6,154.96		6,154.9
		6,154.96		6,154.96
	277 - RD# 915			
OP.032111	Bunya Ave - Footpath	10,049.82	~ ~	10,049.8
de tracet		10,049.82		10,049.83
	010 - RD# 917	and the second		
OP.033594	Bunya av drainage	238.28		238.28
		238.28		238.23
Contraction of Automation	718 - Burkes Road	500.00		
OP.033237	Burkes Road	520.28		520.2
A	DOG DUST AN OTHER	520.28		520.28
	200 - Burnett Street	2.297.04	1,823,16	4,120,20
OP.033760	Region Linemarking	2,297.04	1	011777170
	382 - RD# 950	2,237.04	1,823.16	4,120.20
the second second	Burnett st cutback trees for visibility	110.92		110.9
	Burnett st. reinstall give way sign	311.00		311.0
	Burnett st cleanout drain	2,686,97		2,686.9
014105	Burnen al Gearlour Grain	3,108,89		3,108,89
Asset: 0042	279 - RD# 950	4,100.00		0,100.04
OP.034040		1,841.95		1,841.95
an offenseries		1,841.95		1.841.9
Asset: 0042	286 - RD# 950	1		
OP.032201	Burnett st - Remove windrows	88.42		88.43
		88.42		88.43
Asset: 0045	459 - RD# 960			
OP.033433	Burns Rd	815.06		815.06
		815.06	*	815.00
Asset: 0045	463 - RD# 965			
OP.034273	Burra Burri Rd	27,026.11	× .	27,026.1
		27.026.11		27.026.11

and the second second	2. A. 200.0000	Come in strain	YTD	TOTAL YTD
Task	Task Description	YTD Actuals	Commitments	ACTUALS
	5464 - RD# 965	- 575 - 2		-
OP.032187	Burra Burri Rd - Patrol Grade	7,343.17		7,343.1
		7,343.17		7,343.17
	8532 - RD# 975			and the second second
OP.032279	9 Burradowan Homestead Rd (Patrol grade	917.04	*	917.04
		917.04		917.04
	6008 - RD# 985	7,003,41		7 002 4
OP.033552	2 Burrows st. reshape drain	7,003.41		7,003.4
Accat: 005	5429 - RD# 995	7,003,41		7,003.4
	5 Burtons Rd. Drains and replace headwall	5,784.30		5,784.30
OT .DOL TOU	Burtons rrd. Dialits and repiede reddyali	5,784.30		5.784.3
Asset: 002	3851 - Bushcamp Road	-11 - 11		-
	Bushcamp Road Drainage	4,491.70		4,491.70
	· Sandy Service 2000 - Service Conservation	4,491,70	-	4,491,70
Asset: 002	5744 - RD# 1005			
and a state of the	Bushnell rd patrol grade	224.99		224.9
		224.99		224.99
Asset: 005	6436 - RD# 1015			
OP.035005	5 Bushnells rd replace T intersection sign	133.07	- ×-	133.0
		133.07		133.0
Asset: 005	6065 - RD# 1020			
OP.034956	6 Butler dr. Pipe separation	2,199.63		2,199.63
		2,199.63	T	2,199.6
	5740 - RD# 1030			
OP.032224	Butts Lane Repair streetblade	166.34		166.3
		166.34	1 T	166.3
	26748 - RD# 1036	C. C. C.		
OP.032577	7 Buttsworth rd	4,195.37	*	4,195.3
		4,195.37		4,195.3
ALC: 172 7 1 1	6007 - RD# 1055	1 007 04		1 007 0
	7 Cadell st Drainage	1,637.01		1,637.0
OP.034/18	3 Cadell st, clean out drain	2,533,11		896.10 2,533.1
Amerite 002	5772 - RD# 1060	2,533.11		2,533.1
	Cafferys Rd - Patrol Grade	1,530.87		1,530.8
01.004721	Canciya nu - r and Grade	1.530.87		1,530.8
Asset: 005	5741 - RD# 1070	1,555.07		1,000.01
	3 Cairns St - Pothole patch	930,56		930,50
	Cairns st. repair damaged sign support	125.10		125.10
		1,055.66		1,055.6
Asset: 002	5782 - RD# 1075			
OP.032753	B Calvert Rd -Patrol Grade	804.38		804.3
OP.032754	East Nanango Rd	8,170.57		8,170.5
		8,974.95		8,974.9
	25786 - RD# 1080			
OP.032438	3 Cambridges rd (Patrol grade)	11,512.25		11,512.2
		11,512.25		11,512.2
	5374 - RD# 1085	and the second		
OP.034999	Cameron rd. Cut fallen tree	83.61		83.6
a line	and a start and a	83.61		83.6
	3955 - Campbells Road			1000
OP.032241	Campbells Rd - Pothole patch	4,172.57	-	4,172.5
		4,172.57	-	4,172.5

Task	Task Description	YTD Actuals	YTD Commitments	ACTUALS
Asset: 005	5437 - RD# 1105			
OP.033869	Campbells rd. replace missing sign	610.60	-	610.60
OP.034176	S Campbells Rd - Pothole patch	100.03		100.03
		710.63		710.63
	15833 - RD# 1120			
OP.032607	7 Cants rd	3,041.90		3,041.90
		3,041.90		3,041.90
	5743 - RD# 1125	192.52		192.5
	 Carbeen Cr. replace crest sign post Carbeen cr. remove overhanging branch 	276.38	5	276.3
OP.033430	Carbeen cr. remove overnanging branch	468.90		468.90
Accent: 002	5854 - RD# 1130	460.50		400.50
	3 Carews Rd Patrol Grade	1,404.32	· · · · · · · · · · · · · · · · · · ·	1,404.33
OF.032700	Galewa Ku Pallor Glade	1,404.32		1,404.3
Asset: 004	5827 - RD# 1135	1,404,02		1,404.0
	3 Carinya st. reinstall no park sign	823.24		823.24
		823.24		823.2
Asset: 003	3085 - RD# 1135			
OP.032192	2 Carinya st liees	1,147.27		1,147.2
		1,147.27		1,147.2
Asset: 002	5871 - RD# 1150			
OP.032882	2 Carters rd cut down high shoulders	1,167.76	· · · ·	1,167.70
OP.034100) Carters Rd	793.14		793.1
		1,960.90		1,960.9
and the second second	3205 - RD# 1165			
OP.032317	Cause Rd (Patrol grade)	2,069.12	- Q	2,069.13
		2,069.12		2,069.1
	6577 - RD# 1176	Sec. 1		
	Centenary Rd	528.41	÷	528.4
OP.033369	Centenary RD	165.40		165.4
Annual more	TOOL DOWNERS	693.81	· · ·	693.8
State of the state	25881 - RD# 1179	177 75		100.00
OP.032791	7 Champheys Rd	423.39		423.3
Accel: 003	3559 - Chaseling Street	423.35	-	423,3
	Chaseling St - Patrol Grade	3,191.39		3,191.3
OF.03444	onasching of - Parol Grade	3,191,39		3,191.3
Accet: 004	5587 - RD# 1190	0,101.00	- T.	5,131.5
	5 Chaseling Street	2,269.82		2,269.8
		2.269.82		2,269.8
Asset: 008	6053 - RD# 1195	C.62.2444		
	5 Chataway st. stormwater pit lid	545.95		545.9
		545.95		545.9
Asset: 005	6445 - RD# 1210			
	Cherbourg rd.Replace Speed signs	371.95		371.9
OP.034562	2 Cherbourg Rd - Pothole patch	1,189.22	~	1,189.2
		1,561.17		1,561.1
	9877 - RD# 1255	Sec. 1		
OP.032316	S Clapperton Rd (Patrol Grade)	790.17	-	790.1
		790.17	· ·	790.1
	5621 - RD# 1260	1443		1.1.2
OP.032766	5 Clark & swendsons Rd. move 60 & 80signs	402.59		402.55
		402.59		402.5

	Party and and all and a second second	- Area de la cale	YTD	TOTAL YTC
Task	Task Description	YTD Actuals	Commitments	ACTUALS
	5625 - RD# 1265	1000		
OP.034280	Clark Cl. replace streetblade post	311,30	-	311.3
		311.30	Ť	311.3
	5895 - RD# 1270	6 000 CG		0.000
OP.032562	Clarkes rd	2,296.56		2,296.
Accet: 002	9556 - RD# 1275	2,230.00		2,230.
the second second	Clovely lane	984.67		984.
	citized inte	984.67		984.
Asset: 002	4092 - Cloyna West Road			
	Cloyna west rd shoulder resheet	6,493.49		6,493.
		6,493.49	×	6,493.
	5444 - RD# 1285			
	Cloyna West repair sinkhole	206.82	+	206.
OP.035376	i Cloyna west drainage	5,220.88		5,220.
		5,427.70	· · · ·	5,427.
	5719 - RD# 1310 Cobb st south bollards	1,408,96		1,408.
OP.033130	Coop si souri bollards	1,408,96		1,408.
Asset 004	4078 - RD# 1315	1,400.00		1,400.
	Cobbs Hill Rd	19,627,99		19,627.
		19,627.99		19,627.5
Asset: 005	5622 - RD# 1325			1000
OP.035188	Cockatoo ct. install new streetblade	305.14	- 14 C	305.
		305.14		305.
	4147 - Coes Boundary Road	100.00		
OP.033756	Coes Boundary Road - Spot gravel works	598.51		598.
Annat: 004	2053 - RD# 1340	598.51		598.
	Collier st Patrol Grade	237.91		237.
01.032042	Solier at Farth Grade	237.91	- 0	237.
Asset: 002	6967 - RD# 1360	207.01		201.
OP.032313	Connolly Rd (Patrol grade)	1,035.08	-	1,035.
		1,035.08	+	1,035.
	5450 - RD# 1370			
	Coolabunia Malar Rd - Heavy Grade	40,542.38	~	40,542.
	Coolabunia Malar Rd - Tree clearing	863.34	÷	863.
OP.034123	Coolabunia Malar Rd - Drainage	2,540.20		2,540.
A	4155 - Coolabunia Road	43,945.92		43,945.
	Tree Removal Coolabunia Road	119.06		119.
(the system of the		119.06		119.
Asset: 005	5451 - RD# 1375	1.0.00	2	
OP.033338	Coolabunia Road - Call out tree over roa	1,187.28		1,187.
OP.035003	Coolabunia rd. repair damaged signs	333.99		333.
		1,521.27		1,521.
	6452 - RD# 1385			
OP.033246	Cooleys rd. no through road sign	353.35		353.
	and the second second	353.35		353.
The seattle seat	6034 - RD# 1385	1 000 07		
OP 032681	Cooleys rd Patrol Grade	1,233.97	×	1,233.
		1,233.97		1,233.

Task	Task Description	YTD Actuals	Contraction	ACTUALS
	152 - RD# 1395	Marine Sal		in some til
DP.034738	Cooper Rd - Patrol Grade	1,385.89	14	1,385.8
enat: 0050	453 - RD# 1400	1,385.89	Ţ	1,385.8
	Cooper st. pothole run	140.52		140.5
el testest		140.52		140.5
Asset: 0024	219 - Copper Creek Road			
OP.032184	Copper creek rd Partol grade	6,289.60		6,289.6
		6,289.60		6,289.6
	9621 - RD# 1410			
JP.032185	Tanduringie School rd Patrol Grade	1,312.10		1,312.1
seat 005	488 - RD# 1416	1,312.10		1,312.1
	Coral st. remove overhanging branch	197.25		197.2
	Coral st. reinstall damaged sign & post	807.76	1	807.7
	Coral st. straighten signposts	365.73	· · · · ·	365.7
		1,370.74	· · · · ·	1,370.7
	5454 - RD# 1430			
OP 035362	Corndale Rd - Pothole patch	6,196.97	1,135.44	7,332.4
	and a second sec	6,196.97	1,135.44	7,332.4
	3637 - Cornish Street	10 500 74		10 500 7
JP.035071	Cornish Street - Drainage	10,520.71		10,520.7
Asset: 0054	5408 - RD# 1440	10,020.71		10,020.7
	Coronation Dr - Call out	39.27		39.2
		39.27		39.2
Asset: 005	5455 - RD# 1450			
	Couchmans Rd, crosspipe blocked	6,130,91		6,130.9
	Couchmans rd. remove fallen branch	188.17	-	188.1
OP.033531	Couchmans rd fallen tree	50.27		50.2
	5096 - RD# 1450	6,369.35		6,369.3
	Couchmans rd Shoulder Grade	7,699.14	1,163.90	8,863.0
DF.033130	Coucimans to Shoulder Grade	7,699.14	1.163.90	8,863,0
Asset: 0020	5102 - RD# 1450	1,000,14	1,190,00	0,000.0
OP.035136	Couchmans rd Shoulder Grade	7,699.14	1,163.90	8,863.0
		7,699.14	1,163.90	8,863.0
and the second	3108 - RD# 1450			
DP.035136	Couchmans rd Shoulder Grade	7,699.14	1,163.90	8,863.0
		7,699,14	1,163.90	8,863.0
	114 - RD# 1450 Couchmans rd Shoulder Grade	7,699.14	1,163.90	8,863.0
JF.035130	Coucimians to shoulder Grade	7,699.14	1,163.90	8.863.0
Asset: 004	605 - RD# 1455	1,000.14	1,100.00	0,000.0
	Coulsens rd patrol grade	1,446.96	- C. L. I	1,446.9
	Coulsens Road	2,154.56		2,154.5
		3,601.52	(T)	3,601.5
	2036 - Coulson Street			- mark
OP.033414	Coulson Street - pothole patching	132.80		132.8
		132.80	· ·	132.8
	348 - RD# 1460 Coulson Street - Shoulder repairs	1.335.72		1 335 7
JT .U33000	Courson alreet - anoulder repairs	1,335.72		1,335.7

Task	Task Description	YTD Actuals	YTD Commitments	ACTUALS
Asset: 002	24325 - Coverty Road			
OP.03375	7 Coverty Road - Drainage repairs	4,247.34	- 2	4,247.34
		4,247.34		4,247.34
	56257 - RD# 1480			
OP.03519	7 Coverty rd. Clean drain & repair scour	2,632.01		2,632.0
	and and the	2,632.01		2,632.0
	39698 - RD# 1480 9 Coverty r - Patrol Grade	19,489.95	5 550 00	26 040 0
OP.034505	S Coverty r - Pariol Grade	19,489,95	6,560.00	26,049.9
Accot: 00F	55457 - RD# 1495	13,403,30	0,000.00	20,043.35
	5 Crav/ford Road 50km/h sign replacement.	253.01		253.0
		253.01		253.0
Asset: 002	24383 - Cridiands Road			
OP.032213	3 Cridlands Rd - Pothole Patch	79.66		79.6
		79.66	÷	79.6
	26130 - RD# 1510			
OP.03279	5 Crittenden Rd	891.89		891.8
		891.89		891.8
	24400 - Crownthorpe Road	Sec. 1		Sec. A.
OP.03326	3 Crownthorpe Road - Call out	930.18	×	930.1
	inter manuality	930.18		930.1
	6609 - RD# 1525 Crownthorpe rd various potholes	336.36		336.3
	4 Crownhorpe rd. replace bent signpost	376.75		330.3
OP.034904	4 Crownhorpe rd. replace bent sighpost	713.11		713.1
Asset: 004	15106 - RD# 1525	115.11		713.1
	7 Crownthorpe rd premix patching	509.66		509.6
S	ore manapere premier parenning	509.66		509.6
Asset: 002	24476 - Crumpton Drive			
	8 Crumpton drive - Drainage	124.04	÷	124.0
		124.04		124.0
Asset: 008	56533 - RD# 1536			
	7 Crumpton Dve. rural adress	88.42		88.4
	3 Crumpton Drive - Shoulder resheet	11,384.39		11,384.3
OP.034550	0 Crumpton Dr - Pothole patch	1,888.59		1,888.5
	and a shales	13,361.40		13,361.4
	15609 - RD# 1535	100.00		100.0
OP.03258.	7 Crumpton drive Boom Maw	466.66		466.6
Accat: 00	27079 - RD# 1540	400.00		466.6
ALC: 1 1 1 1 1 1 1 1 1 1 1 1 1 1 1 1 1 1 1	3 TH Burns rd (Patrol grade)	3,166,34		3,166.3
01.00200	5 TTT Doma io (i altoi grade)	3,166.34		3,166.3
Asset: 002	29960 - RD# 1545	0,100.01		0,100.0
	1 Currawong Rd patrol grade	962.28		962.2
		962.28		962.2
Asset: 008	55624 - RD# 1550			
OP.032806	6 Curtis Rd. replace keep left sign	216.52	1. A.	216.5
	100 A 100	216.52		216.5
	55459 - RD# 1555			
	3 Cushnie Rd - Pothole patch	8,503.59		8,503.5
OP.035264	4 Cushnie rd. repair sign & post	315.73		315.7
		8,819.32		8,819.3

			YTD	TOTAL YTD
Task	Task Description	YTD Actuals	Commitments	ACTUALS
Asset: 005	6534 - RD# 1565	1.00		
OP.032684	Dalby St Drain scours	166.35		166.3
		166.35		166.3
	6182 - RD# 1580			
OP.033463	B Dangore Mountian Rd	5,013.35	*	5,013.3
		5,013.35		5,013.3
	5652 - RD# 1585 Dangore st cleanout drains	642.91		642.9
04.035151	Dangore si cleanout drains	642.91		642.9
Acent: 000	6240 - RD# 1590	042.01	-	042.3
	Daniels rd	3,682.14		3,682.1
01.004000	Danicis la	3,682.14	- U	3.682.1
Asset: 002	6260 - RD# 1590			
	Daniels rd Tree trimming	7,776.86		7,776.8
CL SE S DAR S		7,776.86		7.776.8
Asset: 005	5462 - RD# 1600	a Carrie		
OP.033690	Darcie st realign streetblade	119.94		119.9
		119.94		119.9
Asset: 002	6266 - RD# 1605			
OP.033494	Darley Crossing Rd	6,977.14	8	6,977.1
		6,977.14	· · · · ·	6,977.1
	6288 - RD# 1610			
OP.033495	5 Darley Estate Rd	4,113.18		4,113.1
	and the second se	4,113.18		4,113.1
	4668 - Formation	1 4 95 99		
OP.032563	3 Dascombes rd	1,135.23		1,135.2
A	5656 - RD# 1635	1,135.23		1,135.2
	B David pl install guide posts end of road	285,10		285.1
OF.033700	David pi matali guide posta end or road	285.10		285.1
Asset: 005	5465 - RD# 1640	200.10	- 9 m	100.1
	David Rd - Pothole patch	272.34		272.3
	David rd. trim trees	663.87		663.8
		936.21		936.2
Asset: 005	5519 - RD# 1660			
OP.034906	Deep Creek rd, replace depth marker	480.10		480.1
		480.10		480.1
	7167 - RD# 1660			
OP.033642	2 Deep creek rd prune trees	383.54		383.5
	Colle - Colli Colle	383.54		383.5
	6342 - RD# 1690			
OP.032639	Dicks Rd	365.49	×	365.4
Amonte DAD	7330 - RD# 1710	365.49		365.4
	Dip Raod - Patrol Grade	3,464.58		3,464.5
OP.03444	Dip Raod - Patrol Grade	3,464.58		3,464.5
Accot: 003	6381 - RD# 1730	3,404.90		3,464.0
	2 Donald Rd	689.58		689.5
-1 1430 102		689.58		689.5
Asset: 005	6336 - RD# 1735			
	Doonkuna st. Fill hole in footpath	61.42	· · · · · · · · · · · · · · · · · · ·	61.4
Seconds.	a from the state of the state of the	61.42		61.4

Task	Task Description	YTD Actuals	YTD	TOTAL YTD
	Contraction of the second s	THE MANAGER	Commitments	ACTUALS
	5471 - RD# 1755 Dowers rd. cleanout drain-crosspipe	612.90		612.1
OP.035130	Dowers rd. cleanout drain-crosspipe	612.90	-	612.5
Accet: 0000	3385 - RD# 1755	612.90	1	012.3
4 - 1 - 1 - 1 - 1 - 1 - 1 - 1 - 1 - 1 -	Dowers Rd	2,017,41		2,017.4
01.002010	Dunista Ru	2,017.41		2.017.4
Asset: 0039	3244 - Drake Street	2,017.41		2,011.5
	Drake Street Kerb & Channel	117.64		117.6
CA.4628.545		117.64		117.0
Asset: 005	5361 - RD# 1770			
OP.033051	Drayton st. install no u-turn signs	188.57	-	188.6
		188.57		188.5
Asset: 0026	5393 - RD# 1796			
OP.032320	Dugdell Rd (Patrol Grade)	2,382.06		2,382.0
OP.033719	Dugdell rd tree prune	349.67		349.6
		2,731.73		2,731.7
	5140 - RD# 1800			
OP.033578	Duke st, replace signpost	397.51		397.6
and in street	and a state when a state	397.51		397.5
	5406 - RD# 1815	Lington		and a
OP.033364	Dunfords Rd	2,599.62	-	2,599.6
		2,599.62		2,599.6
	5416 - RD# 1826			
OP.034142	Durrant Rd	113.59		113.5
Annal: 000	5420 - RD# 1865	113.69		113.6
	East Nanango Grindstone Rd	1,876.14		1,876.1
UP.032/50	East Natiango Grindstolle Ru	1.876.14		1.876.1
Asset: 005	5476 - RD# 1860	1,070.14		1,070.1
	East Nanango Rd. install stop sign	356.68	× 1	356.6
	East Nanango rd. reinstall give way sign	620.62		620.6
	o o o o	977.30		977.3
Asset: 005	5477 - RD# 1880			
OP.032673	Eckarts Rd, drainage scours	756.84		756.8
	of a construction of the c	756.84		756.8
Asset: 0026	5464 - RD# 1880			
OP.032104	Eckarts rd signage	446.16		446.1
OP.032106	Eckarts rd tree trimming	1,153.80		1,153.8
OP.033365	Erkarts Rd	588.81		588.8
		2,188.77		2,188.7
	5478 - RD# 1890		277.77	
OP.033897	Edenvale North Rd - pothole patch	2,639.21	222.64	2,861.8
		2,639.21	222.64	2,861.8
	5479 - RD# 1895	10 000 00		de cost -
	Edenvale South Rd - Pothole patch	13,529.59	1	13,529.5
OP.034/84	Edenvale South rd. remove dead tree	2,720.83		2,720.8
Anost, Door	174 DD4 1995	16,250.42		16,250.4
	5474 - RD# 1895 Edenvale South rd	C 045 25		E DAE O
OP.032578	Euchvale odutnitu	6,045.65		6,045.6
Arrat 0020	258 - Edward Street	0,040,05	· · · · ·	0,045.0
	Edward SI - Pothole patch	4,174,68		4,174.6
OP 033604	Edward st drainane	1,279.90		1,279.9
	Edward Si dramage	5.454.58		6,454.5

Task	Task Description	YTD Actuals	YTD Commitments	ACTUALS
Asset: 0056	002 - RD# 1910		Commence	HOLONES
OP.034785	Edward st.& Robinsons L. Tree removal	1,487.42	-	1,487.42
OP.034786	Edward & Hodge st. Tree removal	2,653.88		2,653.88
		4,141.30		4,141.30
	524 - RD# 1915			
	Eisenmengers rd pipe separation	927.80	8	927.80
	Eisenmengers rd driveway scour	1,219.49		1,219.4
OP.034103	Eisenmengers Rd	1,817.39		1,817.3
		3,964.68		3,964.6
	481 - RD# 1920			
	Elbow rd. reinstall damaged road signs	355.62		355.6
OP.034645	Elbow rd. shoulder scours & dropoffs	1,242.72		1,242.7
		1,698.34		1,698.34
	735 - RD# 1930			
OP.033692	Elizabeth st. remove fallen trees	498.28		498.2
-	182 - RD# 1945	498.28	·	498.2
	Ellesmere Rd - Call out tree over road	402.83		402.8
	Ellesmere Rd - Call out free over road Ellesmere rd Signage	990.39		990.3
	Ellesmere rd frim shrubs on intersection	713.34		713.3
OP.030393	Ellesmere to min strubs on mersection	2,106.56		2.105.5
Accet: 0026	576 - RD# 1945	21100.00	- ÷	2,100.5
	Ellesmere north rd (Patrol grade)	5,815.89		5,815.8
01.002000	Electrone north re (r aller grade)	5,815.89		5,815.8
Asset: 0026	598 - RD# 1945	2,010,00		5,515,5,6
	Ellesmere Road Clean open drains	7,721.13		7,721.13
	ensemble i trad alcan de en alcano	7,721.13		7.721.1
Asset: 0055	724 - RD# 1960	Constant.		
OP.033661	Callout Eloura Drive	232.66	4	232.6
OP.033751	Elouera dr remove termite mound in drain	118.42	× .	118.4
		351.08	10 A	351.0
Asset: 0026	546 - RD# 1975			
OP.032640	Enderby rd Patrol Grade	1,864.54		1,864.5
		1,864.54		1,864.5
	550 - RD# 1985			
OP.034451	Etheringtons Road - Patrol Grade	1,010.09	× -	1,010.0
		1,010.09	÷ *	1,010.0
	563 - RD# 1990			4.000.00
OP.032406	Evans Rd (Patrol grade)	3,858.00		3,858.00
		3,858.00		3,858.0
Contraction of the state	584 - RD# 2000			
OP.034131	Fairbrother Rd	938.66		938.6
Amote BACC	488 - RD# 2005	938.66		938.6
	fairdale rd tree removal	1,489.59		1,489.5
	Fairdale Rd - Pothole patch	2,712.11	5	2,712.1
07.034170	Fairdale Ru - Poincie parch	4,201.70		4,201.7
Asset 0055	667 - RD# 2015	4,201.70		4,201.7
	Fairway Dve. sweep debris off road	63.90		63.9
01.000010	I mittel stor arrow devis on road	63.90		63.90
Asset: 0027	037 - RD# 2020	55.50		
	Farmers rd patrol grade	1,826,82		1,826,82
	and a second sec	1,826.82	_	1.826.8

Task Task Description	YTD Actuals	YTD Commitments	ACTUALS
Asset: 0026724 - RD# 2025		Communents	ACTORES
OP.034130 Famow Rd	1,905.47		1,905.47
	1,905,47		1.905.47
Asset: 0044665 - RD# 2040			
OP.033662 Fair Street - Concrete repairs	3,988.75		3,988.75
	3,988.75		3,988.78
Asset: 0026734 - RD# 2045			
OP.034466 Farrers Road - Patrol Grade	5,509.64	2,465.33	7,974.9
the second s	5,509,64	2,465.33	7,974.97
Asset: 0026187 - Faughnans Road	a second second		
OP.032246 Faughmans Rd - Pothole patch	1,044.83	~	1,044.83
	1,044.83		1,044.83
Asset: 0055491 - RD# 2060	100 70		100 7
OP.035099 Faulkner rd. Streetblade	409.72		409.72
Asset: 0055669 - RD# 2070	409.72		409.73
OP.035167 Feme rd. Trim trees	1,128.70	- <u>-</u> -	1,128.70
OF USO TOT Telle Id. Thin lices	1,128.70		1,128.70
Asset: 0055670 - RD# 2075	1,120.10		1,120.75
OP.033235 ferris rd tree removal	409 18	· · ·	409.18
	409.18	·	409.18
Asset: 0030164 - RD# 2076	Carlie		
OP.033758 Ferris Rd	2,427.67		2,427.6
	2,427.67		2,427.67
Asset: 0030168 - RD# 2075			
OP.032107 Ferris Rd - Pothole patch	5,912.48	L	5,912.48
	5,912.48	· ·	5,912.48
Asset: 0045747 - RD# 2080			
OP.032153 Ficks Crossing Rd - signage	139.69		139.69
	139.69		139.65
Assel: 0045759 - RD# 2090			
OP.032789 Findowie Rd Patrol Grade	1,420.89		1,420.89
Asset: 0056540 - RD# 2090	1,420.89	×	1,420.89
OP.033336 Findowie Road - Call out tree over road	120,59		120.5
OF.033336 Findowie Road - Can out free over road	120.59		120.5
Asset: 0055492 - RD# 2105	120.00		120.0.
OP.034223 Finnemores rd. flood damage 20-1-2019/20	1,397,14		1,397.14
	1.397.14		1.397.14
Asset: 0026767 - RD# 2105			
OP.033459 finnemores Rd	7,635.77		7,635.71
	7,635.77		7,635.77
Asset: 0055833 - RD# 2110	0.000		
OP.032741 First Ave. replace floodway sign	740.09		740.09
OP.032779 First Ave. replace streetblade	394.94		394.94
OP.034366 First Ave. install floodway marker	518.05	-	518.0
OP.034971 First Avenue - Call out water over road	28.29		28.29
	1,681.37		1,681.37
Asset: 0033993 - Fisher Street			
OP.032368 Fisher St - Pothole patch	274.21		274.21
	274.21		274.2

Task	Task Description	YTD Actuals	YTD Commitments	ACTUALS
	337 - RD# 2115	1.1		
OP.033071	Fisher st trim trees	470.87	-	470.
OP.033766	Fisher st reinstall guide bollard	268.91	~	268.
OP.033867	Fisher st. reinstall roundabout sign	238.25		238.
OP.033919	Fisher st.straighten sign posts	451.39		451.
	Fisher st, replace faded no stand signs	1.022.94		1.022.
	Fisher st. straighten sign	376.03	1	376.
	Thanker of shranginen orgin	2,828.39		2,828.
Areat DASS	834 - RD# 2125	2,020.00		2,020.
	Fitzroy st. repair concrete footpath	42.71		42.
UP.030400	Plizity st. repair concrete tootpath	42.71		42.
Amark DOOR	5777 - RD# 2140	42.71		42.
		a dan la		
OP.032565	Flagstone creek rd	8,103.43		8,103.
	and the second se	8,103.43		8,103.
	3786 - RD# 2140	Louis A		1.1.1.1
OP.033644	Haly Creek tree prune	447.64		447.
		447.64		447.
Asset: 0025	336 - Flats Road			
OP.032463	Flats Road Patrol Grade	13,268.75		13,268.
Control and a second	are one wrote at the full time that the first	13,268.75	· · · ·	13,268.
Asset: 0055	5494 - RD# 2145	and a state of		. deres
	Flats rd. reinstall give way sign	135.78		135.
	, and the final set of a sign	135.78		135.
Accet: 0026	829 - RD# 2145	100.70		
	Flats Road - Patrol Grade	782.71		782.
OF .034407	Tats Rodu - Patrol Glaue	782.71	- 11	782.
	5835 - RD# 2160	162.71		102.
OP.032705	Florence St. Trim branches	371.99	· · ·	371.
The same large a	Change of the Alline	371.99		371.
the second second	5877 - RD# 2165			
OP.033505	Foleys RD	1,980.22	~ ~	1,980.
		1,980.22		1,980.
Assel: 0055	5836 - RD# 2200			
OP.034596	Francis st signage	268.20		268.
		268.20	× .	268.
Asset: 0037	470 - RD# 2210			
OP 034137	Frank Brown Rd	744.87		744.
at one thet	1,000 H 400 0 10	744.87		744.
Accept: 0055	5499 - RD# 2215	1.1.1.0		140.
	Franklin rd. Cleanout drains	1,877.24		1.877.
01.004000	Tankin tu. Cleandur draina	1.877.24	- 0	1,877.
Annati DOCE	5500 - RD# 2220	1,017.24		1,077.
and all a second		201.10		
OP.033753	Franklins rd. reinstall damaged signpost	284.45		284.
		284.45		284.
	907 - RD# 2220	2 7 1 1 1 1		6.545
OP.032712	Franklins Rd	2,459.07		2,459.
		2,459.07	1 T	2,459.
	5176 - RD# 2225			1.1.1
OP.032786	Franks Rd. Hole in gravel shoulder	1,509.60		1,509.
	Franks rd. Move 70km sign	518.51		518.
	and the second sec	2,028.11	-	2,028.
Asset: 0056	383 - RD# 2230	Contract of		
	Frederick st. 2 x no standing signs	553.22		553.
OP.032946				

Task Task Description	YTD Actuals	YTO	TOTAL YTD
A REAL PROPERTY AND A REAL	A CONTRACTOR OF	Contrnitments	ACTUALS
Asset: 0056399 - RD# 2235			547.0
OP.035189 Freeman ct install new st	3 3 1 3 3 3 5 3 5 1 3 5 1 3 5 1 3 5 1 3 5 1 3 5 1 3 5 1 3 5 1 3 5 1 3 5 1 3 5 1 3 5 1 3 5 1 3 5 1 3 5 1 3 5 1 3 5 1 3 5 1 3 5 1 3 5 1 3 5 1 3 5 1 3 5 1 3 5 1 3 5 1 3 5 1 3 5 1 3 5 1 3 5 1 3 5 1 3 5 1 3 5 1 3 5 1 3 5 1 3 5 1 3 5 1 3 5 1 3 5 1 3 5 1 3 5 1 3 5 1 3 5 1 3 5 1 3 5 1 3 5 1 3 5 1 3 5 1 3 5 1 3 5 1 3 5 1 3 5 1 3 5 1 3 5 1 3 5 1 3 5 1 3 5 1 3 5 1 3 5 1 3 5 1 3 5 1 3 5 1 3 5 1 3 5 1 3 5 1 3 5 1 3 5 1 3 5 1 3 5 1 3 5 1 3 5 1 3 5 1 3 5 1 3 5 1 3 5 1 3 5 1 3 5 1 3 5 1 3 5 1 3 5 1 3 5 1 3 5 1 3 5 1 3 5 1 3 5 1 3 5 1 3 5 1 3 5 1 3 5 1 3 5 1 3 5 1 3 5 1 3 5 1 3 5 1 3 5 1 3 5 1 3 5 1 3 5 1 3 5 1 3 5 1 3 5 1 3 5 1 3 5 1 3 5 1 3 5 1 3 5 1 3 5 1 3 5 1 3 5 1 3 5 1 3 5 1 3 5 1 3 5 1 3 5 1 3 5 1 3 5 1 3 5 1 3 5 1 3 5 1 3 5 1 3 5 1 3 5 1 3 5 1 3 5 1 3 5 1 3 5 1 3 5 1 3 5 1 3 5 1 3 5 1 3 5 1 3 5 1 3 5 1 3 5 1 3 5 1 3 5 1 3 5 1 3 5 1 3 5 1 3 5 1 3 5 1 3 5 1 3 5 1 3 5 1 3 5 1 3 5 1 3 5 1 3 5 1 3 5 1 3 5 1 3 5 1 3 5 1 3 5 1 3 5 1 3 5 1 3 5 1 3 5 1 3 5 1 3 5 1 3 5 1 3 5 1 3 5 1 3 5 1 3 5 1 3 5 1 3 5 1 3 5 1 3 5 1 3 5 1 3 5 1 3 5 1 3 5 1 3 5 1 3 5 1 3 5 1 3 5 1 3 5 1 3 5 1 3 5 1 3 5 1 3 5 1 3 5 1 3 5 1 3 5 1 3 5 1 3 5 1 3 5 1 3 5 1 3 5 1 3 5 1 3 5 1 3 5 1 3 5 1 3 5 1 3 5 1 3 5 1 3 5 1 3 5 1 3 5 1 3 5 1 3 5 1 3 5 1 3 5 1 3 5 1 3 5 1 3 5 1 3 5 1 3 5 1 3 5 1 3 5 1 3 5 1 3 5 1 3 5 1 3 5 1 3 5 1 3 5 1 3 5 1 3 5 1 3 5 1 3 5 1 3 5 1 3 5 1 3 5 1 3 5 1 3 5 1 3 5 1 3 5 1 3 5 1 3 5 1 3 5 1 3 5 1 3 5 1 3 5 1 3 5 1 3 5 1 3 5 1 3 5 1 3 5 1 3 5 1 3 5 1 3 5 1 3 5 1 3 5 1 3 5 1 3 5 1 3 5 1 3 5 1 3 5 1 3 5 1 3 5 1 3 5 1 3 5 1 3 5 1 3 5 1 3 5 1 3 5 1 3 5 1 3 5 1 3 5 1 3 5 1 3 5 1 3 5 1 3 5 1 3 5 1 3 5 1 3 5 1 3 5 1 3 5 1 3 5 1 3 5 1 3 5 1 3 5 1 3 5 1 3 5 1 3 5 1 3 5 1 3 5 1 3 5 1 3 5 1 3 5 1 3 5 1 3 5 1 3 5 1 3 5 1 3 5 1 3 5 1 3 5 1 3 5 1 3 5 1 3 5 1 3 5 1 3 5 1 3 5 1 3 5 1 3 5 1 3 5 1 3 5 1 3 5 1 3 5 1 3 5 1 3 5 1 3 5 1 3 5 1 3 5 1 3 5 1 3 5 1 3 5 1 3 5 1 3 5 1 3 5 1 3 5 1 3 5 1 3 5 1 3 5 1 3 5 1 3 5 1 3 5 1 3 5 1 3 5 1 3 5 1 3 5 1 3 5 1 3 5 1 3 5 1 3 5 1 3 5 1 3 5 1 3 5 1 3 5 1 3 5 1 3 5 1 3 5 1 3 5 1 3 5 1 3 5 1 3 5 1 3 5 1 3 5 1 3 5 1 3 5 1		517.3
Asset: 0026931 - RD# 2245	517.32	Ţ	517.3
OP.034443 Freemans Road - Patrol	Grade 3.036.01		2 020 0
OP.034443 Freemans Road - Pairol	3,036.01 3,036.01		3,036.0
Asset: 0026949 - RD# 2250	5,036.01		3,036.0
OP.032199 Freash Water (Patrol gn	ade) 5.120.78		5.120.7
OF.032199 Fleasi Water (Fattorgh	5,120.78		5,120.7
Asset: 0026963 - RD# 2255	5,120.76	-	0,120.7
OP.034106 Friebergs RD	4,078.51		4,078.5
OP.034100 Phebelgs RD	4,078.51		4,078.5
Asset: 0055674 - RD# 2260	4,018,51		4,070.5
OP.033335 Frehloffs Road - Call out	tree over road 128,82		128.8
er weede Frenois Road - Call Out	128.82	-	128.8
Asset: 0030200 - RD# 2260	126.62		120.0
OP.033450 Frohloffs Rd	236.85	n. — Q	236.8
er teseree i foliolis Ru	236,85	2	236.8
Asset: 0037569 - Fryar Street	250.05		230.0
OP.035075 Fryar Street - Drainage	165.40	1000	165.4
of boosto Tiyar oucce. Dialitage	165.40		165.4
Asset: 0056050 - RD# 2265	103.40		100.4
OP.034231 Fryar Street - Call out	275.66		275.6
OP.034479 Fryar st. Storm Damage		-	4.804.1
er des inte i rijation ending endinge	5.079.78	-	5.079.7
Asset: 0026983 - RD# 2275	0,010.10		
OP.032613 G Andersons Rd	2,880.65		2.880.6
OP.033657 G Andersons rd Iree prui	C. M. P. C.		294.9
- manual and manual and a man pro-	3,175.64		3,175.6
Asset: 0026997 - RD# 2300			
OP.032305 Garden Creek Rd (Patro	l grade) 522.35		522.3
eritzeite Ganden fremitien auf	522.35		522.3
Asset: 0056409 - RD# 2310			
OP.033484 Garrick st. broken kerb	172.83		172.8
	172.83		172.8
Asset: 0027005 - RD# 2330			
OP.032165 Gayndah Abbeywood rd	patrol grade 2,536.83		2,536.8
	2,536.83		2,536.8
Asset: 0025561 - Unsealed Pavemer			C. C. S.
OP.032992 Gayndah Abbeywood Rd	-Spot Maintenance 15,989.50		15,989.5
and the second second	15,989.50		15,989.5
Asset: 0025565 - Gayndah Hivesvill	eR		1946 - 274
OP.034218 Gayndah Hivesville Road	I-HFG 161,121.97		161,121.9
	161,121.97		161,121.9
Asset: 0065840 - RD# 2340			
OP.035196 Geale st. cut & reshape of	drains 5,122.51		5,122.5
	5,122.51	×	5,122.5
Asset: 0045785 - RD# 2345			
OP.033493 Gentry Rd	1,031.08	-	1,031.0
OP.035323 Gentry Rd Patrol Grade	1,690.54		1,690.5
	2,721.62		2,721.6
Asset: 0055522 - RD# 2355			
OP.033428 George Green rd. remov	e fallen trees 1,159.04		1,159.0
and the second	1,159.04		1,159.0

Task Task Description	YTD Actuals	YTD Commitments	ACTUALS
Asset: 0055841 - RD# 2360		Communents	NOTONES
OP.035008 George St - Pothole patch	2,557,67		2,557.63
	2,557.67	Ť	2,557.67
Asset: 0055749 - RD# 2375			
OP.032238 George St. Blocked drain	299.72		299.73
Asset: 0038615 - George Street North	299.72		288.7
OP.033760 Region Linemarking	2.297.04	1.823.16	4,120.20
	2,297.04	1.823.16	4.120.20
Asset: 0055750 - RD# 2380	1997.540		
OP.035272 George st. Reshape drain	845.66		845.66
	845.66	×	845.60
Asset: 0055842 - RD# 2385			
OP.034365 Geritz rd. repair signage	531.33	÷	531.33
OP.034818 Gerilz Rd - Cracking	5,372.95		5,372.9
Asset: 0056543 - RD# 2390	5,904.28	· · · · · ·	5,904.28
Asset: 0056543 - RD# 2390 OP.032896 Gesslers Rd. pavement shove	14.336.99		14.336.99
OP.032259 Gesslers rd. Pavement repair OP.035259 Gesslers rd. Pavement repair	5,319.14		5,319.14
OF JUDZUG OBSIDIE IN FORMINGIN IDPAN	19,656.13		19.655.13
Asset: 0045799 - RD# 2390	10,000.10		10,000.11
OP.034080 Gesslers rd	178.11		178.1
	178.11		178.1
Asset: 0025668 - Giblin Road			
OP.032456 Gibin rd (Patrol grade)	1,173.13		1,173.13
and the state and a lost of the	1,173.13	· · · ·	1,173.1;
Asset: 0025675 - Gilliland Crescent			
OP.033880 Gilliland Cres - Call out trees over rd	134.42	-	134.42
Asset: 0038631 - Gipps Street	134.42		134.4
OP.033760 Region Linemarking	2,297.04	1,823.16	4,120,20
Cherry and a st manager from	2,297.04	1,823.16	4,120.20
Asset: 0055751 - RD# 2420			0.000
OP.033186 Gipps st pavement shove	1,227.54		1,227.5-
OP.034073 Gipps St - Pothole patch	7,206.66		7,206.66
and the second second second	8,434.20		8,434.20
Asset: 0055792 - RD# 2445			
OP.034428 Gladys St - Pothole patch	714.44		714.44
Asset: 0030222 - RD# 2450	/14.44		/14.44
OP.032551 Glencliffe rd	1,569.03		1,569.03
	1,569.03		1,569.03
Asset: 0025702 - Glencoe Road			
OP.035415 Glencoe Rd- Drain	274.39		274.39
	274.39	~	274.3
Asset: 0055523 - RD# 2455	36.85		
OP.035198 Glencoe rd. cut runoff drain	558.23	3	558.23
Asset: 0027386 - RD# 2455	558.23		558.23
Asset: 0027386 - RD# 2466 OP.032295 Glencoe Rd (Patrol grade)	5,725.57		5,725.5
OF 032280 GIGILOUG RU (Fatrol grade)	5,725.57	-	5,725.57
Asset: 0027386 - RD# 2455	0,720.07		5,120.01
OP.034508 Glencoe Rd - Patrol Grade	5.444.05	4	5,444.05
THE PROPERTY AND ADDRESS	5,444.05		5,444.05

Concession in the second	The second se	A 11 1 1 1	YTD	TOTAL YTO
Task	Task Description	YTD Actuals	Commitments	ACTUALS
Asset: 0034	4289 - Glendon Street	2 A -		
OP.033092	Call Out Glendon Street	54.95		54.9
		54.95		54.9
	5363 - RD# 2460	and the second second		
	Glendon st. reinstate parallel park sign	403.76		403.7
	Glendon st. change carpark signage	98.94	-	98.9
OP.035382	Glendon st. Repair footpaths	1,860.01		1,860.0
		2,362.71		2,362.7
	7400 - RD# 2470 Gleneriffe Rd	1 707 67		1.705
OP.033488	Glenerine Ra	4,386.07		4,386.0
Annaly part	6679 - RD# 2480	4,386.07		4,386.0
		608.93		000.0
09.034000	Glenrocks rd. no through road sign	608.93	-	608.9
Accet: 005	5755 - RD# 2510	608,93		608.5
	Goode st. replace missing streetblade	11.17		11.1
	Goode st. callout tree across road	87.25	· · · · 2	87.2
01.000414		98.42		98.4
Asset: 0056	5169 - RD# 2515	- and -		
	Goodger Gully Rd. Cleanout culverts	3,720.33	~ ~	3,720.3
		3.720.33	2.1	3.720.3
Asset: 0037	7770 - RD# 2515			The state of the
OP.033497	Goodger Gully Rd	2,966.77		2,966.7
in other w	and the first set	2,966.77	÷.	2,966.7
Asset: 005	5677 - RD# 2520	1000		
OP.032518	Goodger Kunioon Road Pavement Repair	38,713,53	-	38,713.5
OP.033212	Goodger Kunicon Pipe separation	12,104.71		12,104.7
OP.033333	Goodger Kunioon Road - Call out tree ove	126.32	· ·	126.3
		50,944.56	÷	50,944.5
Asset: 0024	4936 - RD# 2525			
OP.032091	Googa Creek Rd - Patrol Grade	3,320.00		3,320.0
		3,320.00		3,320.0
	5845 - RD# 2530			
OP.033632	Gooyong st. cleanout gully pits	4,734.31		4,734.3
	and a second	4,734.31	× 1	4,734.3
	7591 - Gore Street	1.2.1		
OP 032527	Gore St - Collapsed pit lid	66.14	×	66.1
		66.14	•	66.1
2 A	5482 - RD# 2540			
	Gore St. Footpath repairs	365.17		365.1
	Gore st. install yellow no parking lines	433.18	×	433.1
OP.033991	Gore st. Polhole run	162.62		162.6
A	7429 - BD# 2545	960.97		960.9
	Goschnicks Rd	998,59		998.5
OP.033457	SOSCIENCES RO	998.59		998.5
Accet: 000	7445 - RD# 2580	999'99		998.6
	Green Lane	3,241,33		3.241.3
00-000400	Sight Falls	3,241.33		3,241.3
Asset: 003	8471 - RD# 2695	0,241.00		5,241.3
	Greens Rd	641.62		641.6
	Service 113	641.62		641.6

Task	Task Description	YTD Actuals	YTD Commitments	ACTUALS
Asset: 0055	534 - RD# 2605			
OP 033250	Greenview rd guideposts	1,258.05	-	1,258.05
OP.035258	Greenview rd. pipe separation	3,172.95		3,172,95
		4,431.00		4,431.00
	493 - RD# 2605	10 10 10 10 10 10 10 10 10 10 10 10 10 1		The Table
	Hansens Rd (Patrol grade)	1,966.23	. A	1,966.23
OP.034975	Hansens Rd - Patrol Grade	21,202.27	1,363.64	22,565.9
	67 25 CM	23,168.50	1,363.64	24,532.14
	644 - RD# 2610			
OP.033187	Greenwood ck. rd. overhanging branches	234.26		234.20
Annat: BRAE	845 - RD# 2610	234.26		234.20
	Greenwood Creek Rd	4,403.02		4,403.02
OP.034140	Greenwood Creek Rd	4,403.02		4,403.0
Anast: DALL	545 - RD# 2615	4,403.02		4,403.0.
STATE WEAR	Grey & Normanby st cleanout headwalls	1,715.82		1,715.83
9000099	Grey & Normanoy at cleanout neadwalls	1,715.82	- 0	1,715.8
Asset: 0045	863 - RD# 2615	1,7 19,02		1,113.0
	Grey Street - Patrol Grade	392.42		392.42
or log ring	Didy di dar i di di didid	392.42		392.4
Asset: 0045	907 - RD# 2620			
	Greystonlea rd Patrol grade	11,800,14		11,800.14
	Greystonlea Rd	37,453,78	17.00	37,470.78
		49,253.92	17.00	49,270.93
Asset: 0032	485 - RD# 2630	140.00	11.14	1.1.1.1.1.1.1.1.1
	Griffin rd Boom Mow	141.47		141.43
		141.47		141.47
Asset: 0055	632 - RD# 2636			
OP.033207	Grindstone School Rd. tree across road	23.82	- Q-	23.82
		23.82		23.8
	625 - RD# 2635			
OP.032734	Grindstone School Rd	9,573.69		9,573.69
		9,573.69	×	9,573.69
Asset: 0055	795 - RD# 2640			
OP.034444	Grosvenor Lane - Pothole patch	1,092.77		1,092.77
		1,092.77	· ·	1,092.77
	511 - RD# 2650			
OP.034465	Gueena Lane - Patrol Grade	862.50		862.50
	the state of the state	862.50		862.50
	377 - RD# 2660			
OP.033362	Gustafordsons RD	184.02	×	184.02
	C12 - 12 - C22 - C	184.02	- 17 - 17 - 17 - 17 - 17 - 17 - 17 - 17	184.03
	850 - RD# 2665	100.00		100.00
OP.033257	Gwalie ct, no through road sign	188.39		188.39
Annati BOCC	636 - RD# 2690	188.39		188.39
	Haly Creek Rd. Culvert cleanoul	10,529,65		10,529.6
	Haly Creek Rd - Call out free over road	10,529.65		10,529.6
	Haly Creek Rd - Edge Repair	18,550,83		18,550.83
	Haly Creek Rd - Edge Repair Haly Creek Rd - Pothole patch	6,797,58		6,797.58
UF.U34004	Hay Greek Ru - Pointule patch	36,138.20		36,138.20
Appat: 0077	515 - RD# 2690	30,136.20		30,138.20
	010 104 2030			
	Haly Creek rd	2,462.51	- "A" -	2,462.5

Task	The Residence	Street & Statute	YTD	TOTAL YTD
Task	Task Description	YTD Actuals C	onmitments	ACTUALS
	1433 - Haly Street	the state of the s		
OP.032364	west talls should a sense and the to be to be to be added to be added and the sense to be should be	1,377.76	1. E.	1,377.76
OP.033760	Region Linemarking	2,297.04	1,823.16	4,120.20
		3,874.80	1,823.16	5,497.96
	548 - RD# 2695			
	Haly st. replace parking signs VIC	326.38	-	326.38
	Haly st reinstate 60km sign	11.17	-	11.1
and the second second second	Haly st. Comer signs	146.17		146.1
	Haly st. cleanout box culverts	3,824.23	-	3,824.2
	Haly Street - Shoulder Resheet	59,850.13	-	59,850.13
	Haly Street - Call out water over road	28.29	8	28.29
	Haly st. repair roundabout signs	305.80	-	305.80
OP 035257	Haly st. replace missing signage	437.89	÷	437.8
		64,930.06		64,930.0
1 T T T T T T T T T T T T	3549 - RD# 2700			A 44 1 1 1
	Haly St. Replace culvert headwalls	3,642.60	n	3,642.6
	Haly st. New gully grate	735.57	•	735.5
	Haly st. Grind concrete lip on footpath	1,231.14	· · ·	1,231.1
OP.035285	Haly st repair damaged signs	40.75		40.7
		5,650.06		5,660.00
	5537 - RD# 2705	12 202 12		
	Hamilton Road - Heavy Formation Grade	19,060.47	-	19,060.4
OP.035050	Hamilton rd. Trim overhanging branch	194.41		194.4
	1500 DDU 0705	19,254.88	- A	19,254.88
010000000	7583 - RD# 2705	400.68		400.68
UP.033721	Greenwood ck rd tree prune	400.68	~	400.68
A	7597 - RD# 2715	400.00	-	400.60
	Hancocks rd (Patrol grade)	3,109.20		3,109.20
OF.032232	Hancocks Id (Patiol grade)	3,109.20	- 8-	3,109.20
Accol: 0026	3024 - Harchs Road	3,103,20		3,103.20
	Harchs Rd - Pothole patch	2,617.17		2,617.1
OF USE244	Taricia No Politole pater	2,617.17	-	2,617.1
Acent: 005	639 - RD# 2765	2,017.17		2,017.11
	Harchs rd.replace dip signs	418.94		418.9
01.000101	Traigna ranopidos dip algita	418.94		418.9
Asset: 0027	7615 - RD# 2755	410.04		410.0
	Harchs Rd - Patrol Grade	17,059.55		17,059.55
	Contraction of an international	17.059.55		17.059.5
Asset: 0056	236 - RD# 2760	. Concerne		
OP.035265	Hardgrave rd. Trim trees	1,247,35		1,247.35
		1,247.35		1,247.3
Asset: 0046	110 - RD# 2770	and the second		ALC: NOT
OP.032322	Harland rd (Patrol grade)	2,382.06		2,382.06
and the second sec		2,382.06		2.382.06
Asset: 0022	2074 - Harms Road			414-43181
	Harms Road Patrol Grade	4,970.78	1.4	4,970.78
	and a second constraint and the article of the Party of	4.970.78	-	4.970.78

Task	Task Description	YTD Actuals	YTD	TOTAL YT
	1 Carton and a second sec	TTP Assoc	Commitments	ACTUALS
	5853 - RD# 2795			
	Harris Rd - Pothole patch	4,285.93	-	4,285
	Harris rd. repair give way sign	432.35	~	432
	Harris rd, remove fallen tree	777.98		777
	Harris rd, replace missing guideposts	174.09		174
OP.035410	Harris rd. repair hazard board	407.32		407
		6,077.67	×	6,077
Asset: 003	8723 - Hart Street			
OP.032181	Harl St - Pothole patch	1,775.35		1,775
		1,775.35	· · ·	1,775
Asset: 005	5447 - RD# 2810			
OP.033044	Hart st. footpath repairs	9,473.14	1	9,473
OP.034030	Hart st pothole repair	4,036.29	· · · · · ·	4,036
		13,509.43	· · · · · · · · · · · · · · · · · · ·	13,509
Asset: 004	6149 - RD# 2830			
OP.032747	Hayens Rd	12,858.18		12,858
al reserve		12,858.18		12,858
Asset: 002	8178 - Haynes Kite Millar	19403040		
	Haynes Kite Miller Rd - Patrol Grade	10,419.21	8,018.18	18,437
	Haynes Kite Millar Rd - Pothole patch	724.13		724
Competence of the second second	weathing a decision of weather and the second	11,143.34	8,018.18	19,161
Asset: 005	5379 - RD# 2835	1.07.001		39.94
	Haynes Kite Millar rd. remove fallen tre	2.000.00		2,000
	Haynes Kite Miller Rd - Pothole patch	1,142.41		1,142
	radio e rate miles (to 't emais pater	3,142,41		3,142
Asset: 0020	5194 - Hays Road	Q1146.41		0,141
and the second second	Hays rd (Patrol grade)	1,920,19		1,920
	erate in V inter a cather internation	1,920.19		1.920
Asset: 005	5540 - RD# 2840	1,020.10		1,020
	Hays rd. Corner & advisory speed signs	860,38		860
01.004014	haya lu. Comer o aurisory speed signa	860.38		BGC
Areat: 0050	5388 - RD# 2845	000.00		000
	Hazeldean rd, remove trees	2,519,40		2,519
	Hazeldean rd remove fallen tree	110.92	S	2,518
OP.033005	hazeldean to temove rallen tree.	2,630.32		2,630
A	0291 - RD# 2880	2,030.32		1,000
2 2 2 2 2 2 1 2 2 2 2 2 2 2 2 2 2 2 2 2	Heights Rd - Patrol Grade	1,877.47		4 977
OP.034729	Heights Ru - Patrol Grade	1,877.47		1,877
A	7342 - RD# 2885	1,0/1,4/		1,0//
	Henderson rd patrol grade	1,707.54		1,707
OP.032030	Henderson to partor grade			
Annaki Doci	5349 - RD# 2895	1,707.54		1,707
		705 75		207
	Henry St. 60 min carpark signs	795.75		795
	Henry st. cleanout stormwater pit	374.46	-	374
	Henry st. Pothole in footpath	87.25		87
OP.035052	Henry st. Sandy Ck. footbridge scours	1,080.81		1,080
		2,338.27		2,338
A 200 T 200 T 2 4	5541 - RD# 2900	100000		
	Hetheringtons rd premix patching	838.42		838
	Koy cl. Streetblade & Hazard board	983.28		983
OP.035011	Hetherington rd, clear debris off road	189.42	÷	189
		2.011.12		2,011

Task	Task Description	YTD Actuals	YTD	TOTAL YTO
	Action and a second second	TTD Actuals	Commitments	ACTUALS
	5392 - RD# 2905	2000		
OP.034227	Hibiscus Court - Seal Cul-de-sac	1,591,96	-	1,591.9
	7854 - RD# 2910	1,591.96	Ţ	1,591.9
	Hicken Way - Pothole patch	4,112.41	489.80	4,602.2
Ur.u33307	Hicken way - Poincie parch	4,112.41	489.80	4,602.2
Asset 005	5542 - RD# 2930	-,	405.00	4,002.2
	Hillsdale rd, remove fallen tree	285.63		285.6
CF 1001101		285.63		285.6
Asset: 0027	7737 - RD# 2950			
OP.034105	Hincholiffes Rd	920.94	~	920.9
		920.94		920.9
	5338 - Hivesville Road	1 A 10 Sec.		
OP.034192	Hivesville Road Pavement Repair	22,127.49		22,127.4
		22,127.49		22,127.4
	5681 - RD# 2965	100.00		
	Hivesville Rd. replace Side int. signs	701.30		701.3
CONTRACTOR POLICE	Hivesville Rd Pothole Patch various	3,110.47		3,110.4
	Hivesville rd. signs & guideposts	219.56 3.436.01		219.5 3,436.0
	Hivesville Rd - Pothole patch Hivesville rd. Pipe separation	2,234.77		2,234.7
OP.000120	Hivesville Id. Fibe separation	9,702.11		9,702.1
Asset: 0030	0318 - RD# 2965	2,102.11		2,702.1
	Hivesville rd signage	96.60		96.6
at teastas		96.60		96.6
Asset: 0046	6259 - RD# 2975			
OP.033530	Hoares rd Patrol Grade	720.79		720.7
		720.79		720.7
	0367 - RD# 2980			
OP.032815	Hobdell rd	446.94		446.9
	the second second	446.94		446.9
	5994 - RD# 3000	1 100.04		4 450 0
OP.034832	Hodge St. Nth. cleanout drains	1,158.31		1,158.3
Accest: DOAS	2590 - RD# 3020	1,150.01		1,150.5
Contraction of the second s	Hodges rd patrol Grade	828.76		828.7
	Hodges Rd	2,121.72		2.121.7
	A CONTRACT OF A	2,950.48		2,950.4
Asset: 005	5545 - RD# 3005			
OP.033829	Hodgleigh Nth rd cleanup concrete spill	102.20	÷.	102.2
		102.20		102.2
	7346 - RD# 3030			
OP.034458	Hoffmanns Road - Patrol Grade	58.17		58.1
		58.17		58.1
	6494 - Hoggs Road			
OP.033291	Hoggs Road - Call Out	241.42		241.4
Annahi Dari	5683 - RD# 3035	241.42		241.4
	Transmitter Rd - Pothole patch	7,186.52		7,186.5
GF.032031	Tranamular Ing - Foundie paren	7,186.52		7,186.5
Asset: 005	5546 - RD# 3055	1,108.02		1,100.0
	Holdings rd. speed bump signs	273.98		273.9
CONTRACTOR OF	and a second state of the second	273.98		273.9

and the second second	A March 1997	And Address	YTD	TOTAL YTD
Task	Task Description	YTD Actuals	Commitments	ACTUALS
	7782 - RD# 3055			
OP.034110) Holdings Rd	2,568.18		2,568.1
		2,568.18	Ť	2,568.1
	7786 - RD# 3055			
OP.032294	Holdings Road Drainage	6,390.41		6,390.4
A	Prof. Using Parad	6,390.41		6,390.4
	6565 - Holts Road Holts Rd - Silt	1,155.20		1,155.2
OF.035000	riois Ru - Sil	1,155.20		1,155.2
Asset: 006	5547 - RD# 3065	1,100.20		1,100.2
	Holts rd. missing floodway markers	2,979,71		2,979.7
) Holts rd, remove fallen branch	162.62		162.6
		3,142.33		3,142.3
Asset: 002	7790 - RD# 3065			-
OP.032784	Holls Rd	3,254.64	× ×	3,254.6
		3,254.64		3,254.6
Asset: 002	7827 - RD# 3080			
OP.032606	Home Creek Loop Rd	4,754.63		4,754.6
	and I am Dance	4,754.63	· ·	4,754.6
	9375 - Home Street	0.000 1.0		1.000
OP.032519	Home St - Stripping	1,892.69		1,892.6
		1,892.69		1,892.6
	5686 - RD# 3085	100.15		100 1
	Home st. remove fallen tree Home st. repair edge dropoffs	190.45		190.4
OP.03300,	nome st, repair edge dropons	3,135.13		3,135.1 3.325.5
Assel: 003	9379 - Hood Street	5,525.50		3,325.5
	Hood Street Drainage	1,445.12		1,445.1
	These encorrenances	1,445.12	-	1.445.1
Asset: 002	7844 - RD# 3100			
OP.03266	Hoopers rd Patrol Grade	5,919.87	-	5,919.8
OP.034342	Hoopers Rd	6,482.57		6,482.5
		12,402.44		12,402.4
	7851 - RD# 3100			
OP.032174	Boonenne Ellesmere Rd - Name Blade	90.91	1.1-	90.9
		90.91		90.9
	7864 - RD# 3136	1.000		
OF.03380	Hunsleys Rd	1,777.36		1.777.3
		1,777.36		1,777.3
	7872 - RD# 3150	1 844 08		10440
OP.032445	Hunter rd (Patrol grade)	4,844.08		4,844.0
Accet: 005	5860 - RD# 3165	4,044.00	-	4,044.0
1.1.2.2.2.1.1.4.4.4	Industrial Ave - Pothole patch	854.60		854.6
01.004740	a measure two is onois parent	854.60	- 3	854.6
Asset: 004	6327 - RD# 3170	0.00		004.0
	Inverlaw School rd	760.75		760.7
an research	and the state of t	760.75	-	760.7
Asset: 003	0445 - RD# 3175			
OP.032798	Irene Rd	444.33		444.3
		444.33		444.3

Task	Task Description	YTD Actuals	YTD Commitments	ACTUALS
Asset: 0056	688 - RD# 3190		Communents	NOTONES
OP.033650	Ironpot Road - Pothole Patch various	14,168.42	-	14,168.4
OP.034329	Ironpot Road - Remove silt & clear pipe	4,306.62	~	4,306.6
	Ironpot rd. pipe separation	3,563.37		3,563.3
		22,038.41	-	22,038.4
Contraction of Party	3701 - RD# 3190			
OP.034262	Ironpot Rd- Patrol Grade	36,629,95	-	36,629.9
	Poor Band Baldes	36,629.95		36,629.9
	809 - Road Bridge Ironpot Road - Repair Bridge Decking	3,501,99		3,501,9
01.002020	nonporttoad - ttepan bridge becking	3,501.99	-	3,501.9
Asset: 0040	0778 - RD# 3195	-1		
OP.032894	Invins Rd	366,86		366.8
		366.86		366.8
Asset: 0055	5861 - RD# 3205			
OP.032947	lvins St. 4 x no parking signs	1,522.47	~ ~	1,522.4
144	and and the second	1,522.47		1,522.4
	3610 - RD# 3216 Tessmanns rd tree prune	360.65		260.6
OP 033040	ressmanns to tree prune	360.65		360.6
Asset: 0056	397 - RD# 3220	000.00		500.5
	Izzards rd. trim trees	1,275,99		1,275.9
	Izzards rd. Cleanout drains	827.68		827.6
		2,103.67		2,103.6
Asset: 0027	7097 - RD# 3225			
OP.032411	J Hunter rd (Patrol grade)	14,236.11	~ ~	14,236.1
	CER TENDER	14,236.11	× .	14,236.1
the state of the s	5691 - RD# 3240	455.00		100 0
OP.032140	Jacksons rd premix patching	155.33		155.3
Assel: 0030	453 - RD# 3240	155.00		133.0
	Jacksons Rd	4,224.46		4,224.4
		4,224.46	- ×	4,224.4
Asset: 0037	372 - RD# 3245			
OP.033373	Jacobsons Rd	4,492.09		4,492.0
a vere		4,492.09		4,492.0
	5796 - RD# 3255			
OP.034430	James St - Pothole patch	1,768.75		1,768.7
Appent: 0050	5494 - RD# 3250	1,768.75		1,768.7
	James St. repair broken kerb	1,120.41		1,120.4
01.002001		1,120.41	-	1,120.4
Asset: 0042	2149 - RD# 3260	(Action of		1810000
OP.032643	Janetzki st Patrol Grade	237.91	3	237.9
		237.91	•	237.9
THREE CAS	5797 - RD# 3265	1000		
OP.033855	Janice Ct replace G/posts remove debris	140.52		140.5
A	OFF Intell Panel	140.52		140.5
	955 - Jarail Road Jarail Road	25,024.14	1.540.00	26,564,1
	Jarail Road Call out	470.91	1.040.00	470.9
	Jarail Road Call but	14,765,86		14,765.8
	Value Augu	14,100,00	-	14.100.0

Task Ta	sk Description	YTD Actuals	YTD Commitments	ACTUALS
Asset: 005569	2 - RD# 3270		Communents	ACTORES
	rail Road - Pipe Separation	1,258.95		1,258.95
Card a Landson and	normaneori infinit i	1,258.95		1,258.95
Asset: 003047	7 - RD# 3270			
OP.034265 Ja	rail Rd	4,952.59	1	4,952.59
		4,952.59		4,952.55
Asset: 005599				
OP.034742 Ja	ivis Road - Call out	58.55		58.55
		58.55		58.56
Assel: 003556		240 70		
OP.034473 JE	rvis Road - Patrol Grade	340.76		340.76
Asset: 005606	BD# 2200	540.76		540.76
	llicoe st. Guideposts	113.17		113.17
al maraza de	more or wainshoore	113.17	-	113.17
Asset: 005555	- RD# 3330			
	rrards rd tree removal	275.52		275.52
and there were a set	irards rd. Scours across road	5,072.57		5.072.57
		5,348.09	÷	5,348.05
Asset: 002806	I - RD# 3330			
OP.033288 Je	mards rd	17,991.33		17,991.33
		17,991.33		17,991.33
Asset: 005640				
OP.034969 Jo	hn Street - Call out water over road	366.52	-	366.52
		366.52		366.52
Asset: 002810		0.000 00		
OP.032290 Jo	hnston rd (Patrol grade)	2,931.24		2,931.24
Asset: 002811	PD# 2250	2,931.24		2,931.24
Contraction of the second second	rongs rd (Patrol grade)	5,540,39		5,540,39
01.032101 0	iongs io (ranoi grace)	5,540.39	- 0.	5,640.39
Asset: 004818	2 - RD# 3355	0,040.00		0,040.00
	hnstown rd signage	839.69		839.69
OP.033489 Jo		9,252.44		9,252.44
		10,092.13	· · · · ·	10,092.13
Asset: 005536	5 - RD# 3370			
OP.035253 Jo	nes Rd - Stripping	969.41	×	969.41
		969.41		969.41
Asset: 005604				
	rdan st. open stormwater drain	1,529.69		1,529.69
OP.033992 Jo	rdan st. pothole run	162.62	8	162.62
	DDH 2005	1,692.31		1,692.31
Asset: 003058		760 44		760 44
OP.032022 Jo	rgensens rd Partol Grade	762.14		762.14
Asset: 005586	- PD# 3400	/62.14		182.14
	seph st trim overhanging branches	237.06		237.06
	early of the orest and the presidences	237.06		237.06
Asset: 004813	- RD# 3420			201100
OP.034261 Ju		6,377.53		6,377.53
a success of		6.377.53		6.377.53

Task	Task Description	YTD Actuals	YTD	TOTAL YTD
Accet: 003	9685 - RD# 3425	The statement	Contmitments	ACTUALS
	K Duff rd (Patrol garde)	2.886.76		2.886.76
Contraction and the	K Duff Rd - Patrol Grade	3,227.69		3.227.69
01.004010	R Ban Ra Panor Orado	6,114.45		6,114.45
Asset: 005	5254 - RD# 3430			
	Kahler Rd. install no through road sign	142.97		142.97
		142.97		142.97
Asset: 003	9681 - RD# 3440			
OP.033179	Karingal Rd	725.47		725.47
		725.47		725.47
Asset: 004	8100 - RD# 3460			
OP.034461	Kawl Kawl Road - Patrol Grade	2,416.31	585.52	3,001.83
		2,416.31	685.52	3,001.83
Asset: 005	5557 - RD# 3475			142.51
OP.033379	Kearneys rd. remove fallen trees	990.22		990.22
		990.22		990.23
Asset: 003	5546 - RD# 3477			
OP.032132	Keales rd Patrol Grade	230.27		230.27
		230.27		230.23
Asset: 005	5869 - RD# 3485			
OP.034084	Keith Shaw Dr. install80km sign	310.31	-	310.3
OP.034847	Keith Shaw Dr. cleanout drains	710.27	· · · · ·	710.2
		1,020.58		1,020.58
Asset: 005	5871 - RD# 3510			
OP.033072	Kent st blocked stormwater pit	991.67		991.6
		991.67		991.67
	5982 - RD# 3515			
OP.033259	Kent st pavement repair	6,020.24		6,020.24
OP.034531	Kent st. Install give way sign	237.29		237.2
		6,257.53	· · · · ·	6,257.53
Assel: 005	0476 - RD#775			
OP.032110	Bramston st property access	6,512.99	· · · ·	6,512.9
		6,512.99		6,512.99
	9641 - RD#2010			
OP.032193	Fairview drive	134.01		134.0
		134.01		134.0
Contraction of the	5268 - RD# 3530			
OP.034078	Kerles Lane	486.70	÷	486.70
		486.70		486.70
	1380 - RD# 3545			a.e.
OP.035328	Kiehne Road West Patrol Grade	518.79		518.79
La martine de	the second second second second	618.79		518.79
	1384 - RD# 3550			
OP.032164	Kilgour rd Patrol Grade	641.61		641.61
		641.61	· ·	641.61
1 1 2 2 2 1 2 2 2 2	1094 - RD# 3555			
OP.034450	Kilrush Road - Patrol Grade	8,528.26	×	8,528.26
	and the state of the state of the	8,528.26		8,528.20
	3881 - King Street			
	King St - Pothole patch	3,839.26	1 C	3,839.20
OP.033694	m that is the state that he is the second	222.63		222.6
OP 035279	King Street Drainage	117.47		117.4
		4.179.36		4,179.36

Task	Task Description	YTD Actuals	YTD	ACTUALS
Asset: 0055	872 - RD# 3580		Contraitments	ACTUALS
	King st. blocked stormwater pit	1.003.55		1.003.55
	King st. replace keep left sign	178.78		178.78
	rang an replace here is a sign	1,182.33		1,182.33
Asset: 0055	698 - RD# 3575	dition ()		1000050
OP.033323	King st install koala wildlife signs	900.00	÷	900.00
	and show a manual	900.00		900.00
Asset: 0056	648 - RD# 3570			
OP.033742	King st. potholes in truckstop	248.79		248.79
		248.79		248.79
Asset: 0048	933 - Roundabout			
OP.032808	Kingaroy St.replace directional arrows	105.40		105.40
		105.40		105.40
	787 - RD# 3625	1		a second
OP.032612	Kintyre Rd patrol grade	1,663.59	1	1,663.59
		1,663.59	š	1,663.59
	800 - RD# 3630	1.1.1		
OP.034113	Kitoba Rd	843.32		843.32
		843.32		843.32
	646 - RD# 3635	202.00		
OP.033933	Klass & Townes Id. remove fallen tree	422.35	· · · ·	422.35
		422.35		422.35
	948 - RD# 3635			1 005 01
1	Klass & Townes Rd Klass and Towns Rd	1,835.01		1,835.01
OP.033441	Klass and Towns Rd	2,462.68		2,462.68
	644 - RD# 3655	4,297.69		4,297.69
	Knight st. replace damaged signs	1,004.60		1 004 60
OP.033202	Kinght st. replace damaged signs	1.004.60	-	1,004.60
Accol: 0047	922 - RD# 3660	1,004.00	-	1,004.60
and an an an an an an an	Knopke rd (Patrol grade)	1,361.01		1,361.01
01.032440	raiopke ra (r alloi grade)	1,361.01		1,361.01
Asset: 0055	786 - RD# 3665	1,001.01		1,001.01
	Knowles st Fill scour & compact	490.12		490.12
	The state of the second of compared	490.12		490.12
Asset: 0056	170 - RD# 3690	10-11-		
OP.033870	Kumbia Back Rd. cleanout drains	6,346.82		6,346.82
		6,346.82		6,346.82
Asset: 0037	838 - RD# 3690			0.000
OP.032653	Kumbia Back rd Patrol Grade	3,512.96		3,512.96
OP.032654	Kumbia Back rd Patrol Grade	233.48		233.48
		3,746.44	·	3,746.44
Asset: 0027	328 - RD# 3705			
OP.032647	Kumba Minmore rd Patrol Grade	4,974.40	1	4,974.40
OP.032678	Minmore rd Patrol Grade	3,215.52		3,215.52
		8,189.92	÷	8,189.92
	521 - RD# 3705			
OP.032934	Kumbia Minmore rd. Pipe separation	9,745.51		9,745.51
		9,745.51		9,745.51

Task	Task Description	YTD Actuals	YTD Commitments	ACTUALS
Asset: 0056	542 - RD# 3710		Commentering	ACT ONLO
OP.032839	Kumbia Rd. debris removal off shoulder	2,230.04	-	2,230.0
OP.033924	Kumbia rd replace missing sign	405.40	×	405.4
OP.034779	Kumbia rd. edge drop offs	3,562.51		3,562.5
OP.035222	Kumbia Rd - Jetpatch Seal along road	3,191.05		3,191.0
		9,389.00		9,389.0
	512 - Kumbia Road	121286	-	153684
OP.032944	Kumbia Road Shoulder Grade	37,056.60		37,056.6
A	531 - Kunioon Road	37,056.60		37,056.6
	Kunioon Road Call out	410.43		410.4
	Kunioon Road	3.880.88		3.880.8
OF.000004	Runoon Road	4,291,31		4,291,3
Asset: 0056	343 - RD# 3720			alma i ta
OP.033245	Kunioon Rd. replace damaged signs	632.92		632.9
	Kunioon Road Drainage Scours	6,216.53		6,216.5
OP.033907	Kunioon Road - Clearing	10,204.37		10,204.3
	and the second	17,053.82		17,053.8
	184 - Lamb Street			
OP.034899	Lamb st. Replace faded signage	891.32		891.3
	and a stand of the	891.32	•	891.3
	360 - RD# 3732			100.0
	Lamb St Cont, kerb repairs	186.39		186.3
	lamb st gully gratereplacement	2,016.27		2,016,2
OP.034238	Lamb Street - Call out	313.36		313.3
Assat: 0055	560 - RD# 3735	2,010.02		2,010.0
	Lamperd Road - Call out Iree over road	104.74		104.7
		104.74	-	104.7
Asset: 0028:	222 - RD# 3736			
OP.032790	Lamperds Rd Patrol Grade	921.97	× -	921.9
		921.97		921.9
	641 - RD# 3740			
OP.034683	Lanes rd. clean out open drains	893.35		893.3
and the loss		893.35	· · · ·	893.3
	802 - RD# 3740			0.046
OP.034139	Lanes Rd	1,485.34		1,485.3
Anante ODEE	530 - RD#3745	1,485.34	•	1,485.3
	Langans rd, replace streetblade	304,67		304.6
OF.033242	Langans ru, replace sireculade	304.67		304.6
Asset: 0024	902 - RD# 3750	544.57		004.0
a second second second	Langton road - Heavy formation grade	8,992,11		8,992.1
00.333.364.4	and a second	8,992.11	· · · · · · · · · · · · · · · · · · ·	8,992.1
Assel: 0030	826 - RD# 3755			
OP.032736	Lanigan Rd	69.49		69.4
		69.49		69.4
	576 - Lankowskis Road			
OP.032448	Lankowskis Rd - Street Sweeper	2,339.28		2,339.2
1000		2,339.28		2,339.2
Address of the state of the state	704 - RD# 3760	0.30355		
OP.035255	Lahkowskis rd Repair signage	1,316.90		1,316.9
		1,316.90		1,316.9

Task 1	ask Description	YTD Actuals	YTD Commitments	ACTUALS
	36 - RD# 3760			
	ankowskis rd Patrol Grade	1,462.09	-	1,462.09
OP.033645 L	ankowskis rd tree prune	428.18		428.18
Asset: 00270	89 - RD# 3775	1,030.27		1,050.2
OP.032298 \	Valkers rd (Patrol grade)	2,193.81	- <u>-</u>	2,193.8
		2,193.81		2,193.8
	34 - RD# 3780			
OP.032299 L	avisons broad rd (Patrolgrade)	2,533.27		2,533.2
Accet: 00282	35 - RD# 3780	2,633.27		2,003.2
	awsons Broad Rd - Patrol Grade	3,605.00		3,605.00
20100000000		3,605.00		3,605.00
A REPORT OF CALLS	97 - RD# 3785			
OP.033363 L	earamonts Rd	1,465.64		1,465.64
	and the state of t	1,465.64	· · · · ·	1,465.64
	44 - RD# 3790	10.010.10		10 010 11
OP.034222 L	eddy Ct. Flood damage 20-1-2019/20	13,313,46		13,313.4
Asset: 00477	86 - RD# 3800	15,515,46		13,313,46
OP.034133 L		804.37		804.3
		804.37	· · · ·	804.3
Asset: 00282	71 - RD# 3820			
OP.032309 L	ewis Duff Rd (Patrol grade)	3,835.04		3,835.0
		3,835.04		3,835.0
010	35 - RD# 3840 inds rd Patrol Grade	2,776.20		2,776.20
OP.032000 1	inds rd Patrol Grade	2,776.20		2.776.2
Asset: 00477	22 - RD# 3845	2,110.20		2,170.2
	inville Forestry RD	1,254.61	- × -	1,254.6
		1,254.61	÷.	1,254.6
	33 - RD# 3850			
OP.035187 L	ister ct. install new streetblade	462.32	×	462.3
		462.32		462.3
	65 - RD# 3870 .ogans rd. clear blocked drain& floodway	118.42		118.4
OF.034565 L	ogans ru, clear blocked urania hoodway	118.42		118.4
Asset: 00283	01 - RD# 3870	,10.42		170.4
OP.033367 L	ogans Rd	3,269.83	- 14C	3,269.8
		3,269.83		3,269.8
	31 - RD# 3905			
OP.032726 L	ucas Rd	1,368.58		1,368.5
A	5 DD# 2043	1,368.58		1,368.5
	35 - RD# 3910 .uck rd Patrol Grade	4.059.91	1.1.1	4.059.9
	River rd prune trees	738.59		738.5
OP.034341 L	ALCONT ALCONT ALCONT ALCONT ALCONT	3,610,16		3,610,10
		8,408.66		8,408.6
	70 - RD# 3920	C. C. Wild R.		1.1.1.4.1.L
OP.034076 L	yons Rd	326.47		326.4
	a state and	326.47		326.4
	62 - Lysdale Road			
OP.033321 L	ysdale Road - pavement repair	3,990.00		3,990.00
		3,990.00		3,990.0

Task	Task Description	YTD Actuals	YTD Commitments	ACTUALS
a state of a way water to	7712 - MacAlister Street	A Dames	-	dis dia
OP.032168	MacAlister St - Pothole Patch	2,513.60	÷	2,513.60
A	6628 - RD# 3930	2,513.60	÷.	2,513.60
	MacAlisterSI.Gap in stormwater pit cover	204.61	1	204.6
	MacAlister St - Call out	31.87		31.8
	Macalister st. showgrounds	491,43		491.4
	Macalister st. Repair stormwater lid	931.14		931.1
		1,659.05		1,659.0
Assel: 005	6324 - RD# 3935	a sector		
OP.035221	MaCaley Dr - Polhole Patch	1,671.17		1,671.1
		1,671.17		1,671.1
	2109 - Mackenzie Street			
OP.035040	Call Out - MacKenzie Street	278.37	с. — С.	278.3
	and a standard	278.37		278.3
222	6467 - RD# 3950	(ill as for)		1000
	Mackenzie st. Blocked stormwater pit	473.06	1.1.1	473.0
OP.033559	Mackenzie st clear blocked drains	3,215.13		3,215,1
Annati 004	3771 - RD# 3965	3,655.19	· · · ·	3,666.1
	Hill st Drainage	3,993.67		3,993.6
01.002200	This of Dramage	3,993.67		3,993.6
Asset: 003	0856 - RD# 3975			
OP.032617	Magnussens Rd	1,599.16		1,599.1
	Magnussens Rd	995.06		995.0
		2,594.22		2,594.2
	5570 - RD# 3980			
	Maguire rd. remove fallen trees	1,035.92		1,035.9
	Maguire rd. Replace G.P & fix sign	228.34		228.3
	Maguire rd. reinstall damaged signs	2,443.41		2,443.4
	Maguire rd. cleanout drains	605.39	· · · · ·	605.3
OP.034776	Maguire rd. tree across road	789.59		789.5
Acest: 002	8407 - RD# 3990	5,102.65		5,102.6
	Maidenwell Glencliffe Rd (Patrol Grade)	3,359,39		3,359.3
OI MALALA	Manderweit Giencinke feu (Faiter Gibue)	3,359.39		3,359.3
Asset: 004	3308 - RD# 3995	0,000.00		0,000.0
	Maidenwell pimpimbudgee rd (Patrol grade	6,982,19		6,982.1
		6,982.19		6,982.1
Asset: 002	8438 - RD# 4000			-
OP.032057	Maidenwell Upper Yarraman rd patrol grad	7,259.42		7,259.4
		7,259.42	· · · · · ·	7,259.4
1.1.4.4.4.1.1.4.4.4.4.4.4.4.4.4.4.4.4.4	2171 - RD# 4020	and the second		Venere
OP.032645	Maize Company rd Patrol Grade	1,047.81	÷	1,047.8
		1,047.81	-	1,047.8
	7526 - RD# 4030 Majors Rd	488.79		400 7
OP.034134	Wajors Rd	488.79	-	488.7
Asset: 005	6326 - RD# 4040	400.79		400.7
	Malar Rd, Shoulders and scours	24,540,68		24,540.6
C. C. Z. A. S. F. Z.	Malar Rd - Pothole patch	1.065.92		1.065.9
	Malar rd. cut high shoulder-repair scour	1,643.36	489.80	2,133.1
	the second second second	27,249.96	489.80	27,739.7

Task	Task Description	YTD Actuals	YTD Commitments	ACTUALS
Asset: 0056	130 - RD# 4045		Commentering	MOTONES.
OP.033111	Manar Rd. Blocked culvert & scours	1,682.20	-	1,682.20
OP 033112	Manar Rd. Install pipes	12,980.30		12,980,30
	Manar rd. replace damaged floodway sign	83.18		83.18
	Manar Road - Storm damage 18-22/01/2020	4.656.68		4.656.68
UF.034257	Wanai Road - Storm damage 16-22/01/2020	19,402.36		19,402.36
Asset: 0037	175 - RD# 4045			
OP.033287	Manar rd	51,588,83		51,588,83
		51,588.83		51,588.83
	354 - RD# 4055			
OP.034049	Mannuem rd Reinstall signs and posts	2,190.55	~	2,190.55
OP.034077	Mannuem Rd - Pothole patch	813.55		813.55
	Mannuem rd. pipe separation	1,642.31		1,642.3
	annorm in bha aileanna	4,646.41	· · · · · · · · · · · · · · · · · · ·	4,646.4
Asset: 0041	676 - RD# 4055			
OP.032347	Mannuem Rd - replace giveway signs x2	1,038.36		1,038.36
		1,038.36	· · · ·	1,038.3
	553 - RD# 4070			
	Manumbar moving of signage	1,084.49		1,084.49
OP.033958	Manumbar Rd - Pothole patch	8,452.46		8,452.46
	and have been a second	9,536.95	- 61	9,536.9
	7890 - RD# 4070	A. S. Carter		
OP.033490	Manumbar Rd	20,683.78	· · · ·	20,683.78
and and	and a set to be a	20,683.78		20,683.7
	355 - RD# 4085	1200.52		1000
OP.034435	Margaret St - Pothole Patch	716.00		716.0
		716.00		716.00
Asset: 0030	5574 - Markwell Street Region Linemarking	2,297.04	1,823.16	4,120.20
07.033700	Region Linemarking	2,297.04	1,823.16	4,120.20
Appal: 0050	623 - RD# 4105	2,237.04	1,023.16	4,120.20
Carally and a	Markwell St. replace 2 x no parking sign	246.35		246.3
OP.052010	Markweir 51, replace 2 x no parking sign	246.35		246.3
Asset: 0056	497 - RD# 4135	140.00		240.0.
	Mary St - Pothole patch	268,98		268.9
	and the states beau	268.98	14 A	268.9
Asset: 0056	247 - RD# 4170	action of		
OP.035282	Mcallisters rd. reinstall nameblade	286.12		286.1
		286.12	- 1(•)	286.1
Asset: 0039	509 - RD# 4170			
OP.032023	Mcalisters rd patrol grade	1,404.80		1,404.80
La montante	and the state	1,404.80		1,404.80
	5574 - RD# 4175			
OP.033887	Mcauliffes rd. remove dead trees	1,987.57	(*)	1,987.5
Annati Baar	3504 - RD# 4175	1,987.57		1,987.57
	McAuliffes Rd - Patrol Grade	4,409.91	-	4,409.9
OP.032122	Michanines Ro - Patiol Glade	4,409,91		4,409.9
Asset: 0045	434 - RD# 4185	4,409.91		4,403.9
OP.034116		366.82		366.8
		356.82		366.8
Asset: 0075	3522 - RD# 4195	++-3.02		536.0
	McCauley Weir Rd	1,484.54		1,484.54
		1,484,54		1,484.5

	A MALLING AND	And Address	YTO	TOTAL YTD
Task	Task Description	YTD Actuals	Commitments	ACTUALS
Asset: 005	6248 - RD# 4200	20.00		
OP.034187	McClymont Rd - Pothole Patch various	754.30	-	754.
		754.30		764.
1.6.4.4.1.1.1.1	6249 - RD# 4205			9.964
OP.033201	McConnel Way - Pothole patch	3,507.95		3,507.
A	6250 - RD# 4210	3,507.95		3,507.
	B250 - RD# 4210 McConnell Rd - Pothole patch	2,467.70		2,467.
	Mcconnell rd. Overhanging branch	958.03		958.
OF 1000012	Weddinien it. Overhanging branch	3,425.73		3,425.
Asset: 002	8530 - RD# 4220	0,420.70		0,420.
	McDonalds Rd	2.403.89	1	2.403.
		2,403.89		2,403.1
Asset: 002	8550 - RD# 4245			140.3
OP.032161	McGills rd patrol grade	3,947.98	1.1.1.1.1.1.1.1.1.1.1.1.1.1.1.1.1.1.1.1.	3,947.9
OP.034269	McGills Rd	8,237.70	2,727.27	10,964.9
		12,185.68	2,727.27	14,912.
	5781 - RD# 4250	2 - 2 Mar - 2 Mar		
OP 034998	3 Mcginley rd. Clear drainage inlet	1,362.99		1,362.9
A	8190 - McIllhatton Road	1,352.99		1,362.3
	Mc Illhatton Road - Call Out	296.08		296.0
UF.033300	Wis filliation Road - Call Out	296.08		296.0
Asset: 002	8585 - RD# 4265	200.00		200.
a second second second	Mckenzie Road Heavy Formation Grade	5.042.00		5,042.0
		5,042.00	· .	5,042.0
Asset: 002	8199 - McLaughlan Road			
OP.033879	McLaughlan Road - Call out trees over rd	4,750.76	· · · ·	4,750.1
		4,750.76	÷ .	4,750.3
	6239 - RD# 4270			
OP.034535	5 Mclaughlan rd, trim overhanging branches	373.85		373.
	8583 - RD# 4280	373.85		373.
Contraction of the second	Beas - RD# 4280 Melaughlins Rd (Patrol grade)	141.65		141.6
OP.032201	Miclaughinis Rd (Fattor grade)	141.65		141.0
Asset 005	5582 - RD# 4285	141.00		141.
And a start of the	McLean Rd - Call Out pipe separartion	135,38		135.3
	Mclean rd. Pipe separation	2,473.99		2,473.9
OP.033194	molean rd scours around headwall	4,309.21		4,309.3
		6,918.58	· · ·	6,918.
	8606 - RD# 4285			
OP.035122	McLean Rd Patrol Grade	22,015.18		22,015.
	and a man have	22,015.18		22,015.
	0907 - RD# 4295	0 700 10		0.700
OP.032721	McLennans Rd	3,788.12		3,788.
Accel: 000	5984 - RD# 4300	3,788.12		3,188.
	Molucas Cr. straighten & lighten signs	70.60		70.6
51,000200	The second	70.60		70.
Asset: 004	7410 - RD# 4310			
	McLucas Rd (Patrol grade)	6,269.41		6,269.4
1. 1. 1. 1. 1. 1. 1. 1. 1. 1. 1. 1. 1. 1		6,269,41	-	6,269,4

Task Task Description		YTD Actuals	YTD	TOTAL YTD
and a second second second			Commitments	ACTUALS
Asset: 0036262 - RD# 4315		0.455.00		2 455 0
OP.032101 Macalister st shoulde	rscour	3,455.23		3,455.2
Asset: 0028224 - McMurdys Roa	-	3,400.23		0,400.2
OP.032291 Mcmurdys rd (Patrol		2.783.49		2.783.49
or addrest monutoya to (mita	anney	2.783.49		2.783.45
Asset: 0055584 - RD# 4325		2,700.40		2,700.4
OP.033260 Mcnamara rd, replac	a right turn sign	421.36	-	421.36
OP.034438 Mcnamara rd.culvert	inlets & outlets	102.81		102.8
		524.17		524.17
Asset: 0028635 - RD# 4325				
OP.033499 McNarmara Rd		7,775.03		7,775.03
		7,775.03		7,775.03
Asset: 0047392 - RD# 4335	144			
OP.032304 MCPhee rd Patrol gr	ade)	2,548.99		2,548.99
Asset: 0028667 - RD# 4340		2,548.99	· · · · ·	2,548.99
OP.033454 Meddletons rd		2,585,24		2,585.24
OF:033434 Weddietona Tu		2,585.24		2,585.24
Asset: 0028671 - RD# 4345		2,000.24		2,005.24
OP.032791 Meehans Rd Patrol G	Grade	1,116.64		1,116.64
		1,116.64	· · · · · ·	1,116.64
Asset: 0028698 - RD# 4355				10000
OP.033413 Weens Rd- Patrol Gr	ade	3,656.73	1	3,656.73
		3,656.73		3,656.73
Asset: 0030911 - RD# 4365				
OP.032446 Melrose rd (Patrol gra	ade)	11,565.29		11,565.29
and a company and the second		11,565.29		11,665.29
Asset: 0030605 - RD# 4370				
OP.032094 Memerambi Barkers	Ck Rd - Gravel Supply	5,678.44	- × -	5,678.44
Asset: 0030604 - RD# 4370		5,678.44		5,678.44
OP.032093 Memerambi Barkers	Crock Pd Hoovy Grade	14,127,14		14,127,14
OF 052055 Wenter an Di Barkers	Creek Nu - rieavy Slade	14,127,14		14,127.14
Asset: 0055710 - RD# 4375		14,167.14		19,187.19
OP.033429 Memerambi cemeter	rd, fallen tree	699.86	2 Q	699.86
or set that a part of building a single		699.86	- · · · · · ·	699.86
Asset: 0030980 - RD# 4375				
OP.032793 Memerambi Cemeter	y Rd	900.46		900.46
		900.46		900.46
Asset: 0030986 - RD# 4375		0.344		
OP.033659 Oil Seeds rd tree pru	ne	260.50	8	260.50
		260.50		260.50
Asset: 0056346 - RD# 4380	1 1150	15 110 01		15 440.0
OP.034775 Mercer Springate roa	u - HFG	15,448.64		15,448.64
Asset: 0041506 - RD# 4380		10,446.84		10,440.64
OP.034151 Mercer springate Rd		1,575.89		1,575.89
and a street mercer opringere fu		1,575.89		1,575.89
Asset: 0028336 - Middle Creek C	ooyar	110.0.00		1101010101
OP.032315 Middle Creek Cooyar		2,344.13		2,344.13
C. G. 19. Jan. 19. G. S.		2,344.13		2,344.13

		YTO	TOTAL YTD
Task Task Description	YTD Actuals	Commitments	ACTUALS
Asset: 0028355 - Middle Road	× 43 - 34		
OP.032338 Middle Road Drainage	3,890.22	(H)	3,890.3
	3,890.22	Ť	3,890.3
Asset: 0038911 - Mill Flat Road		- Sugar	
OP.033760 Region Linemarking	2,297.04	1,823.16	4,120.2
Asset: 0032326 - RD# 4405	2,297.04	1,823.16	4,120.3
OP.033114 Wilsons rd signage	720.78		720.3
OP.033114 Wilson's ru signage	720.78		720.7
Asset: 0028366 - Formation	120.10		720.1
OP.032714 Millards Rd	578.77		578.3
	578.77		578.7
Asset: 0056617 - RD# 4420			
OP.033765 Millers rd replace damaged sign post	401.07	· · · · · ·	401.0
	401.07		401.0
Assel: 0047378 - RD# 4420			
OP.032718 Millers Rd	984.33		984.3
A	984.33	-	984.3
Asset: 0055779 - RD# 4425 OP.035004 Millis Way replace T intersection sign	133.07		133 (
OF 055004 White Way replace 1 intersection sign	133.07		133.0
Asset: 0028383 - Minmore Road	133.07		100.0
OP.034433 Minmore Rd - Patrol Grade	1.021.86		1.021.8
OP 034434 Minmore Rd - HFG	2,620.28	- i i i	2,620.2
	3,642.14		3,642.1
Asset: 0047315 - RD# 4450			
OP.034107 Mitchells Rd	2,298.46		2,298.4
and the second	2,298.46		2,298.4
Asset: 0055597 - RD# 4465			
OP.033332 Mondure Crossing Road - Call out tree ov	566.48	~	566.4
OP.034618 Mondure crossing rd. Floodway markers OP.035220 Mondure Crossing rd. depth marker	355.71 368.60		355.7
OP.035220 Mondule Crossing Id. depth marker	1,290.79		1.290.7
Asset: 0028446 - Mondure Road	1,230.75	· · · ·	1,230.7
OP.034644 Mondure Road - pothole patch	281.70		281.7
	281.70		281.7
Asset: 0028463 - Mondure Wheatlands R			
OP.032240 Wheatlands Rd - Pothole patch	8,758.16		8,758.1
The Transmission and American Street and Street	8,758.16	*	8,758.1
Asset: 0056252 - RD# 4475			
OP.032951 Mondure Wheatlands rd. Tree removal	1,010.98		1,010.9
OP.033997 Mondure wheatlands premix patching	375.00		375.0
OP.035256 Mondure Wheatlands rd. Repair signage	177.36		177.3
Asset: 0056682 - RD# 4480	1,563.34		1,563.3
OP.035278 Monteith rd Patrol Grade	817.07	585.51	1,402.6
er wester of montolar for or of order	817.07	585.51	1,402.8
Asset: 0055595 - RD# 4485	017.01	000,01	1144214
OP.034048 Moondooner Rd - Pothole patch	5,076.98		5.076.9
OP.034164 Moondooner rd. sign repairs	736.63		736.6
OP 034237 Moondooner rd Flood damage 20-1-2019/20	381.12		381.1
	6,194.73		6,194.7

Task	Task Description	YTD Actuals	YTD Commitments	ACTUALS
Asset: 00357	47 - Moonya Street			
OP.033760	Region Linemarking	2,297.04	1,823.16	4,120,2
		2,297.04	1,823.16	4,120.2
	87 - RD# 4490			526. A
	Noonya st. trim overhanging branches	252.56		252.5
	Voonya st. reinstall leaning sign post	974.87	-	974.8
OP.035378 1	Voonya St - Pothole patch Stripping	1,620.73	801.50 801.50	2,422.2 3,649.6
Arret: DOECA	98 - RD# 4495	2,040.16	801.50	3,649.6
	Noore st Replace missing Give way sign	57.08		57.0
	Voore st. Easement drain cleanout	1,991.34		1,991.3
01.000110 1		2.048.42		2.048.4
Asset: 00353	65 - RD# 4510	2,010.12		-,
	Edward st drainage	804.77	1.4	804.7
		804.77		804.7
Asset: 00290	18 - RD# 4515			
OP.034117 1	Vorgans Rd	6,803.33		6,803.3
		6,803.33		6,803.3
	36 - RD# 4520			
OP.032608	Norris rd	1,666.60	8	1,666.6
		1,666.60	(*)	1,666.6
	00 - RD# 4525			
OP.034432	Vorris St - Pothole patch	1,160.52	*	1,160.5
La Coloradora	te reaction of the	1,160.52		1,160.5
	13 - RD# 4540			
	Nount Hope Rd. Shoulders and drain scour	9,002.41	- T	9,002.4
	Nount Hope Rd - Call out tree over road	468.19	1.1.1.1.1.1	468.1
OP.034642 1	Nount Hope rd. clean out open drains	3,250.05	-	3,250.0
Anant: 00500	12 - RD# 4550	12,720.05		12,720.6
and the second se	Mt Wooroolin Access Road - Sign	339.37		339,3
01.002/01 1	Wooldonn Access Road - Jigh	339.37		339.3
Asset: 00557	13 - RD# 4555	000.07		000.0
TANK AND ALLAN	Mount Wooroolin Rd - Install Pipes	3,704.41		3,704.4
	inemit trovitesini ita " itemin'i iteos	3,704.41		3,704.4
Asset: 00310	40 - RD# 4555	162.04		
OP.032800 1	Mount Wooroolin Rd	1,342.61	~	1,342.6
		1,342.61		1,342.6
Asset: 00396	41 - RD# 4565			
OP.032024 1	MP creek rd patrol grade	2,812.12	· · · ·	2,812.1
		2,812.12	1. Sec. 1. Sec. 1.	2,812.1
and the second sec	48 - RD# 4575			
	Mt McEuen Rd - Stripping	16,275.26	1.1	16,275.2
OP.034957	Mount Mceuen rd. loose gravel & GP.	103.42		103.4
	and the second se	16,378.68		16,378.6
	40 - RD# 4575	and the second		
OP.034457 1	Mt McEuen Road - Patrol Grade	136,50		136.5
A		136.50	-	136.5
	54 - RD# 4580	C 004 77		E 004 7
UP.032/52 1	VI Stanley Rd -Patrol Grade	5,081.77	×	5,081.7
Accest: 00070	79 - RD# 4580	5,081.77		5,081.7
	Callout Mount Stanley Road	218.88		218.8
01-,033029 (saliou would stanley road	218.88		210.0
		210.00	-	210.0

Task	Task Description	YTD Actuals	YTD Commitments	ACTUALS
	5801 - RD# 4590			
	Muir St - Pothole patch	3,645.05	-	3,645.0
OP.034983	Muir st. Give way sign	432.72	~	432.7
		4,077.77		4,077.7
	2635 - RD# 4590	477.00		
OP.033084	Wur St	177.80	-	177.8
Accel: 005	6283 - RD# 4600	177.80		1/7.8
	Muller st. Reinstate saleyards sign	579.11		579.1
01.000000	Michel St. Hernando Seloyanda alga	579.11		579.1
Asset 005	5778 - RD# 4610	010.11		070.1
	Muller St - Stripping	3,593,15		3,593.1
		3,693,15		3,693.1
Asset: 005	6499 - RD# 4645			A1-11-11-1
OP.033571	Murray Pde. trim overhanging branches	489.44		489.4
		489.44	с — Э.	489.4
Asset: 005	6352 - RD# 4655			
OP.034178	Mustons Rd - Pothole patch	287.19		287.1
OP.034659	Mustons Road Install pipes	3,796.94		3,796.9
		4,084.13		4,084.1
	9010 - RD# 4660			Sec. 1
OP.032730	Myletts Rd	2,121.19		2,121.1
and the second	the of Law of the Contract	2,121.19		2,121.1
	8704 - Nanango Brooklands R			
OP.032092	Nanango Brooklands Rd - Pothole patch	7,208.56	· · · · · ·	7,208.5
		7,208.56		7,208.5
	5776 - RD# 4675	2,075.10		2,075.1
	Nanango Brooklands rd. pipe separation Nanango Brooklands rd.clean out drain	1,310.78		1,310.7
	Brooklands rd remove fallen tree	280.85		280.8
	Nanango Brooklands rd. pavement repair	19.044.76		19.044.7
	Nanango Brooklands rd Tree across road	207.94		207.9
	Nanango Brooklands rd. repair signposts	239.05		239.0
01.001002	Hanango Dioonanda ni. Topan aighpuata	23,158.48		23,158.4
Asset: 002	9186 - RD# 4690	20,100.10		20,100.1
	Nangur Rd	2,400.85		2,400.8
	i tangan i ta	2,400,86		2,400.8
Asset: 002	9200 - RD# 4700			
OP.032572	Neale rd	1,814.74		1.814.7
		1,814.74		1,814.7
Asset: 004	7199 - RD# 4736			
OP.034442	Neilsons Road - Patrol Grade	1,328.24		1,328.2
	and the second se	1,328.24	•	1,328.2
	5892 - RD# 4765			
OP.032813	Nolan Dr. replace no-through road sign	217.52		217.5
	and the second se	217.52	× *	217.5
	9214 - RD# 4760			-
OP.032656	Nollers rd Patrol Grade	2,337.07		2,337.0
and the second	ADD	2,337.07	· ·	2,337.0
	9228 - RD# 4765	0.000.00		0.000
OP.032809	Nords Rd	2,823.59	- ×	2,823.5
		2,823.59		2,823.5

A CONTRACT OF A	and a second second	YTD	TOTAL YTD
Task Task Description	YTD Actuals	Contmitments	ACTUALS
Asset: 0029022 - North Branch Road			
OP.032203 North Branch Rd - Pothole patch	24,089.98	-	24,089.98
	24,089.98	Ť	24,089.98
Asset: 0056403 - RD# 4795			
OP.035191 North st. install new streetblade	55.00		55.00
and a second second second	55.00		55.00
Asset: 0031050 - RD# 4805			
OP.032112 Nukku North Rd patrol grade	9,688.91	5,890.88	15,579.79
Asset: 0056041 - RD# 4815	9,600.91	5,890.88	15,579.75
OP.034501 nutt st premix patching	283.17		283.11
OP.004001 Hull at premix patoring	283.17		283.17
Asset: 0029240 - RD# 4820			
OP.032055 Nystrom Duffey rd patrol grade	2,211,49		2,211.4
and the second	2,211.49	1	2,211.4
Asset: 0055608 - RD# 4825			
OP.035045 Nystrom rd. Cleanout drains	5,397.67		5,397.6
	5,397.67		5,397.67
Asset: 0029252 - RD# 4830			
OP.033361 Oakdean Rd	4,898.90	8	4,898.9
	4,898.90	- * ·	4,898.9
Asset: 0047151 - RD# 4840	in the second		
OP.032543 Oakey creek back rd	696.31		696.3
and a second of the second	696.31		696.3
Asset: 0029300 - RD# 4845	0.044.75		0.044.7
OP.034144 Oaky Creek Rd	2,044.75		2,044.7
Asset: 0029312 - RD# 4860	2,044.75		2,044.75
OP.034453 Oberles Road - Patrol Grade	1,741,88		1,741.8
OF 004400 Obenes fload - Failor Glade	1,741.88		1.741.8
Asset: 0043918 - RD# 4875	1,141,00		1,141.0
OP.034115 Ogdens Rd	1,933.41		1,933.4
	1,933.41	×	1,933.4
Asset: 0031118 - RD# 4885			
OP.033798 Ogilvys Rd	1,702.31		1,702.3
	1,702.31	~	1,702.3
Asset: 0042993 - RD# 4890			
OP.032792 Oil Seeds Rd	863.64		863.6
	863.64	1.0.0	863.6
Asset: 0029192 - Okeden Byanda Road	10 - 10 - 10 - 10 - 10 - 10 - 10 - 10 -		terro o
OP.032177 Okeden Byanda Rd - Pothole patch	14,655.10	×	14,655.10
	14,655.10	÷	14,655.10
Asset: 0056663 - RD# 4895	0.744.07		0.7410
OP.032600 Okeden rd Boom Mow	2,744.87		2,744.8
Asset: 0029216 - Old Chelmsford Road	2,144.8/		2,744.8
OP.032128 Old Chelmsford Road	205.32		205.3
ST TOPE TED STOL CHOMPOINT TURU	205.32		205.3
Asset: 0038675 - RD# 4910	200.02		200.0
OP.032127 Old Chelmsford rd Patrol Grade	1,305.16		1,305.10
A total and a substantian of a substantian and	1,305.16		1,305.10
Asset: 0055615 - RD# 4925			and the second s
OP.033741 Old Esk North rd. pothole run	435.55		435.55
	435,55		435.5

Task	Task Description	YTD Actuals	YTD	TOTAL YTD
Accest: 0000	391 - RD# 4925	- Alexandra	Contmitments	ACTUALS
	Old Esk North Rd	703.77		703.3
01,004140		703.77		703.7
Asset: 0029	258 - Old Esk Road	1.00.11		
1.18.2.1.0.1.0.1.0.1	Old Esk Rd - Pothole patch	2,474.96	1.1.1.1.1.1.1.1.1.1.1.1.1.1.1.1.1.1.1.1.	2.474.5
OP.033076	Old Esk Road- Call out	220.24		220.2
OP.033878	Old Esk Road - Call out tree over road	3,701,54		3,701.5
		6,396.74	(*)	6,396.7
	6171 - RD# 4930			
OP.034483	Old esk Rd - Pothole patch	1,767.98	× .	1,767.9
and the second		1,767.98	1	1,767.9
	7882 - RD# 4930			
OP.034278	Old Esk road - Heavy formation grade	12,737.98		12,737.9
Service Services	and the second second	12,737.98	1.000	12,737.9
	420 - RD# 4945	0.000.00		0.000
OP.033548	Old Rifle Range rd. blocked pipes	3,280.68		3,280.6
Acasti DOAS	2876 - RD# 4946	3,280.68		3,280.6
	Old Rifle Range Rd	3,251.34		3,251.3
07.034100	Old Rille Ralige Ru	3,251.34		3,251.3
Asset: 0047	102 - RD# 4955	0,201.04		5,201.0
and a start of the	Old Taabinga rd	8,931.66		8,931.6
		8.931.66		8.931.6
Asset: 0029	340 - Old Wondai Road	contract of the second		
OP.033292	Old Wondai Road - Call Out	515.82		515.8
The rest county		515.82		515.8
Assel: 0047	7002 - RD# 4960			
OP.032273	Old Wondai rd drainage	900.06	÷	900.0
and the second of the	Old Wondai rd shoulder resheet	950.08		950.0
	Old Wondai Rd	21,865.00	1 million 1	21,865.0
OP.033444	Old Wondai Rd	164.56	×	164.5
		23,879.70		23,879.7
	451 - RD# 4965	A ACE ER		4 465 4
OP.034141	Old Yarraman Rd	4,165.56		4,165.5
Accest: 0055	5773 - RD# 4970	4,165.56		4,165.5
	Oleander Street - Seal Stripped Area	1,714.70		1,714.7
01.001100	Giodinati Gilcor Godi Gilppod 7000	1.714.70		1,714.7
Asset: 0029	9469 - RD# 5005	and the second s		- ALC PRIM
OP.033502	P Jones Rd	890.97		890.9
		890.97		890.9
Asset: 0046	994 - RD# 5015			
OP.034452	Paddys Road - Patrol Grade	4,392.61		4,392.6
		4,392.61	*	4,392.6
	5516 - RD# 5020			
OP.034617	Paige rd. missing floodway markers	239.05		239.0
		239.05		239.0
and the second second second	140 - RD# 5020	244		
OP.034731	Paige Rd - Patrol Grade	742.82		742.8
A	5147 - RD# 5050	742.82		742.8
Standard Second	Pamela Drive - Patrol Grade	2,127,27	4.945.44	7,072.3
GP-032122	Famela office Fairol Grade	2,127.27	4,945.44	7.072.7

Task	Task Description	YTD Actuals	YTD	TOTAL YTD
		and the second	Commitments	ACTUALS
	6598 - RD# 5060	100		Terr III
OP.033219	Parallel rd. reinstall give way sign	178.86	-	178.8
	6982 - RD# 5060	178.86	Ť	178.8
	Barallel Rd	2,237.67		0.007.0
OP.033438	Parallel Rd	2,237.67		2,237.6
Arret DOF	5962 - RD# 5070	2,237.07		2,237.0
	Parker Rd, remove overhanging branch	1,027.27		1.027.2
	Parker rd. remove trees	4,212.23		4,212.2
	Parker rd. Pipe separation	2,592.87		2,592.8
01.00000	r anter a. r po coporation	7,832.37		7.832.3
Asset: 003	5106 - RD# 5075	1,002.07		1,002.0
	Parkers rd	2,084.38		2,084.3
		2,084.38		2,084.3
Asset: 005	5770 - RD# 5085	ales of a		ence i te
OP.03276	Parsons Rd. Install new giveway sign	192.52	-	192.5
OP.034190	Parsons Rd - Pothole /Edge repair	1,198.63		1,198.6
		1,391.15		1,391.1
Asset: 004	9226 - Pathway Pedestrian			
OP.032351	Bunya Hwy. Footpath repairs	53,587.54	8	53,587.5
		53,587.54		53,587.5
	9405 - Pathway Pedestrian			
OP.032372	Kingaroy St. Hole in footpath	124.08		124.0
		124.08		124.0
	7158 - Pathway Shared			
OP.033828	3 Main st replace sunken kerb ramp	2,275.83	×	2,275.8
	THE COLOR	2,275.83		2,275.8
	7157 - RD# 6106			
OP.034082	2 Paul Holznagel Rd	2,418.48	-	2,418.4
	7163 - RD# 5105	2,418.48	- 0 -	2,418.4
		0 100 77		2 422 7
OP.03212	Paul Holznagel Rd tree removal	2,133.77		2,133.7
Arnol: 005	5081 - RD# 5130	2,133.77	•	2,133.7
	Pedersens rd (Patrol grade)	14,194.28		14,194.2
OF.002400	Federsens id (Fallor glade)	14,194.28		14,194.2
Asset: 00F	5958 - RD# 5135	14,134,20		14,134.2
	Pedersons Rd. shoulder dropoff	3,386.18		3,386.1
01.002000	redereene rat ensurer arepen	3.386.18		3.386.1
Asset: 002	9564 - Perrett Road			
OP.033330	Perrett Road - Call out tree over road	411.01		411.0
		411.01	×.	411.0
Asset: 002	9574 - Peterson Drive			
OP.032373	Peterson Drive Shoulders	6,210.00		6,210.0
The restore		6,210.00		6,210.0
Asset: 005	6267 - RD# 5175			
OP.035006	Peterson Dve. reinstall give way sign	408.95	~	408.9
OP.035224	Petersen Drive - After Hours	88.26		88.2
		497.21		497.2
	5768 - RD# 5195			
OP.034094	Phipps st. Replace damaged guideposts	413.86		413.8
		413.86		413.8

Const.	The second se	And a street	YTD	TOTAL YTD
Task	Task Description	YTD Actuals	Commitments	ACTUALS
Asset: 0042	2802 - RD# 5200	1.0.1		
OP.033759	Piggery Rd	890.66		890.6
		890,66	Ť	890.6
	5954 - RD# 5215			
OP.033587	Pincotts rd. Pipe separation	2,820.53	*	2,820.5
		2,820.53		2,820.8
	5009 - RD# 5265 Pointons rd Patrol Grade	4.622.99		4.622.9
UP.032002	Folimons to Patroi Grade	4,622.99		4,622.9
Asset: 0056	501 - RD# 5280	4,022.00	-	4,022.0
	Pound st. replace damaged depth marker	227.07		227.0
	Pound Street - Call out water over road	28.29		28.2
	Tourist entrol . Som for heart startings	265.36	•	265.3
Asset: 002	2146 - Premier Drive			
OP.032624	Premier Drive Drainage	1,425.00		1,425.0
OP.032625	Premier Drive Footpath Repairs	600.72		600.7
		2,025.72	· · ·	2,025.7
	5973 - RD# 5315			
	Pring sl drainage	1,930.80		1,930.8
OP.034368	Pring st Give way sign	641.45		641.4
		2,572.25		2,572.2
	5949 - RD# 5326	100.00		
OP.033193	proston abbeywood drainage	162.62		162.6
Acest: 002	1963 - RD# 5325	162.62		162.6
	Proston Abbeywood rd Boom Mow	17,372.75		17,372.7
	Proston Abbeywood Road- Shoulder Grade	3,790.81		3,790.8
	Tronen and Trone Trane and State	21,163.56		21,163.6
Asset: 0034	1969 - RD# 5325			
OP.032885	Proston Abbeywood Road- Shoulder Grade	8,055.47	- × -	8,055.4
		8,055.47		8,055.4
	1947 - RD# 5330			
OP.035325	Prydes Rd Patrol Grade	1,019.54	× .	1,019.5
		1,019.54		1,019.5
	5852 - RD# 5335			- 1 and
OP.032408	Pryor rd (Patrol grade)	675.26	× .	675.2
	INTO DOU FOIL	675.26	1 . T. T	675.2
	1943 - RD# 5346 Quarry Rd	1.060.93		1,060.9
UP.032010	Quality Ru	1.060.93		1,060.9
Asset: 003	1927 - RD# 5360	1,000,00		1,000.0
OP.032807		572.51		572.8
		572.51		572.5
Asset: 005	5766 - RD# 5370			
OP.032881	Racecourse Rd - various pothole repairs	3,290.47		3,290.4
	and a second second second second	3,290.47		3,290.4
	2758 - RD# 5365	10.00		
OP.032014	Cherbourg rd tree removal	1,824.94		1,824.9
		1,824.94		1,824.9
	1919 - RD# 5375			
OP.033358	Rackemanns Rd	4,501.87	× .	4,501.8
		4,501.87	× .	4,501.8

Task	Task Description	YTD Actuals	YTD Commitments	ACTUALS
Asset: 005	5943 - RD# 5380	A		
DP.034564	Radunzs Rd - Polhole patch	2,381.72	311.69	2,693.41
		2,381.72	311.69	2,693.41
Asset: 003	4893 - RD# 5380			
OP.032713	Radunza Rd	2,458.63	*	2,458.63
		2,458.63		2,458.63
Asset: 002	9791 - Railway Lane			
OP.033178	Railway Lane - Pothole patch	61.02	-	61.02
		61.02	· · · ·	61.02
Asset: 003	4883 - RD# 5395			
OP.032650	Railway rd	12,593.16	~	12,593.16
		12,593,16		12,593.16
	6155 - RD# 5420			
DP.033691	Raintree av. trim overhanging branches	820.50		820.50
		820.50		820.50
	6785 - Ramco Road			
	Ramco rd, new streetblade	396.66		396,66
OP.034165	Ramco Rd	2,347.19		2,347.19
		2,743.85		2,743.85
	5939 - RD# 5435			
	Rankins Road - Tree Removal	235.91	~	235.91
OP.034256	Rankins Road - Storm damage 19/01/2020	2,616.35	R	2,616.35
		2,852.26		2,852.26
Contraction of the second	5937 - RD# 5450			
OP.032879	Reagon Rd. reinstall left turn sign post	340.56		340.56
		340.56	(*)	340.56
	4805 - RD# 5450			
OP.032727	Reagon Rd	6,578.71		6,578.71
		6,578.71		6,578.71
	9862 - Recreation Drive		0.	
OP.034172	Recreation Dr - Pothole patch	835.93		835.93
		835.93		835.93
	5936 - RD# 5455			
OP.032841	Safflower St. replace streetblade	178.32		178.32
		178.32		178.32
	4739 - RD# 5455			
OP.033795	Recreation Drive	11,883.90	×	11,883.90
		11,883.90		11,883.90
	9885 - Red Hill Road			
DP.032995	Red Hill Road - MFG	1,891,35	-	1,891.35
	and the states	1,891.35		1,891.35
	4612 - RD# 5470			
OP.033350	Red Tank Rd	2,472.82		2,472.82
		2,472.82		2,472.82

Task	Task Description	YTD Actuals	YTD Commitments	ACTUALS
	156 - RD# 6475	5.411 L		
OP.032242	Redmans Rd - Tree trimming	2,847.45	-	2,847.4
OP.032955	Redmans rd.reshape drain	7,317.94	~	7,317.94
OP.033032	Redmans rd. shoulder dropoffs	7,816.60		7,816.6
OP.033035	Redmans rd. stop sign damaged	413.54		413.5
OP.033298	Redmans Road - Black out linemarking	70.24		70.2
OP.033334	Redmans Road - Call out tree over road	207.49		207.4
OP.034195	Redmans rd. tim trees	798.46		798.4
OP 035135	Redmans Rd - Pothole patch	860.32		860.3
OP.035408	Redmans rd, clean out drains	1,195.68	178.11	1,373.7
OP.035409	Redmans rd. re-install streetsign	437.90		437.9
	and the second second second	21,965.62	178.11	22.143.7
Asset: 0037	616 - RD# 5476	entranne.	20.0	
	Gore st shoulder defect	4.347.96	· · · · · · · · · · · · · · · · · · ·	4,347.9
	and all an	4,347.96		4,347.9
Assel: 0030	015 - Redvale Road	.,		
	Redvale Road Heavy Formation Grade	11,297,02		11.297.0
01.002/10	Tourist Front Foury Fourier of the	11,297.02		11.297.0
Asset: 0055	933 - RD# 5480	11,207.02		11,207.0
	Redvale rd. cleanout drains	6,960,78		6,960.7
01.000110	riourals for social data and	6.960.78		6,960.7
Asset: 0034	603 - RD# 5480	0,000,10		0,000.11
	Redvale Rd	905.45		905.4
		905.45		905.4
Asset: 0030	039 - Reedy Creek Road			
	Reedy Creck rd (Patrol grade)	3,209,17		3,209,1
	Hered electric (and Steady	3,209.17		3,209.1
Accol: 0055	520 - RD# 5490	0,200.11		0,200.1
5	Reedy Creek rd. concealed driveway signs	750.17		750.1
	Reedy Creek rd. remove dead trees	3.072.20		3.072.2
	Reedy Creek rd. Reinstall give way ahead	86.18		86.1
	Reedy Creek rd replace bent signpost	757.99		757.9
0-1035104	Reedy cheek to replace bein signposi	4.656.54		4.666.5
	241 - RD# 5490	4,000.04		4,000.0
	Reedy Creek Heavy Shoulder grade	39,164,79		39,164.7
	Reedy Creek rd Patrol Grade	266.09	· · · · · · · · · · · · · · · · · · ·	
UP.0320/5	Reedy Cleek to Parlor Glade	39.430.88		266.0
Apresi: 0007	275 - RD# 5490	39,430.00		35,430.0
the second second	Reedy creek free prune	729.27		729.2
UP.033030	Reedy creek thee plune	729.27		729.2
A	408 - Reen Street	128.21	-	123.2
	Reen Street -	4,166.02	S ⁺ -	4,166.0
01.032130	Deeu Olieet -	4,166.02		4,166.0
Accot: 0050	157 - RD# 5495	4,100.02		4,100.0.
ADDRESS BARA	Reen st, remove fallen branches	118.42		118.4
UF-U34200	reen al remove ralien branches	118.42		118.4
Accet: 0024	590 - RD# 5510	110.42		118.4
	reidys rd pipe separation	3,463,29		3.463.2
		1,806.11		
UF.U3444/	Reidys Road - Patrol Grade	1,000.11	-	1,806.1

and the second se	Carl and a second second	times a state site	YTD	TOTAL YTD
Task	Task Description	YTD Actuals	Commitments	ACTUALS
Asset: 0055	5931 - RD# 5515			
OP.033195	reifs rd surface correction on floodway	130.62	-	130.6
OP.034072	Reifs rd. pothole run	504.54	~	504.5
OP.034258	Reifs rd. Debris on road	260.44		260.4
		895.60	· ·	895.6
	1523 - RD# 5520			
OP.032615	Reillys Rd	1,462.47		1,462.4
	cost associate	1,462.47	•	1,462.4
1 1 1 1 1 1 1 1 1 1 1 1 1 1 1 1 1 1 1	1519 - RD# 5530			10000
OP.032715	Reinbotts Rd	3,693.04		3,693.0
		3,693.04		3,693.0
	5928 - RD# 5535	5255		
OP.033118	Reinkes rd signage	291.83		291.8
	TAN BRUCCIA	291.83		291.8
	1509 - RD# 5540 Remingtons Road - Patrol Grade	793.32		793.3
UP.034440	Rennigions Road - Patrol Glade	793.32		793.3
Accet: 009	1505 - RD# 5545	155.52		155.5
	Reservoir rd patrol grade	1,014.66		1.014.6
	Reservoir Road- Heavy formation Grade	7,868.98	1000	7,868.9
07.002000	Reservoir Road- neavy formation Grade	8.883.64	-	8.883.6
Asset: 0056	5169 - RD# 5556			0,000.0
	Reservoir st. replace 2 x give way signs	464.80		464.8
01.0000000		464.80		464.8
Asset: 0034	1501 - RD# 5560	10.011		
	Retschlags Rd	1,945.01	Q	1,945.0
		1,945.01		1,945.0
Asset: 0056	6034 - RD# 6570			
OP.034244	Rewald Street - Call out	459.08	L	459.0
		459.08		459.0
	1497 - RD# 5575			
OP.032021	Rex Schultzs rd Patrol Grade	611.68		611.6
		611.68	× .	611.6
	1493 - RD# 5580	an we		100
OP.034097	Richards Rd	130.80		130.8
		130.80	· ·	130.8
	5127 - RD# 5615			
OP.034168	Moffadale State School - Street Sweep	609.24		609.2
Appet: 002/	0226 - River Road	609.24		609.2
	River Road- call out	256.25		256.2
UP.034916	River Road- Call out	256.25		256.2
Areat DOC	5584 - RD# 5630	208.20		200.2
	River Rd. Reshape drain	7,663.80	1 m l	7.663.8
	River id. Pavement shove	5,378.41		5,378.4
	River id, replace cyclist signs	484.66	1.0	484.6
	River rd. replace faded give way sign	274.30	1.1.2	274.3
		3.630.49		3,630,4
	River rd. edge drap off	a first sea a star		1000
	River rd. replace missing 100km sign	96.58	S	96.5
	River Rd - Pothole patch	5,240.26		5,240.2
	River rd. cleanout open drains	2,953.60		2,953.6
	River Rd, reinstall directional marker	499.04		499.0

Task Task Description	YTD Actuals	YTD Commitments	ACTUALS
Asset: 0046765 - RD# 5630	10000		10000
OP.032096 River Rd - Pothole patch	6,520.81	94)	6,520.81
Asset: 0056582 - RD# 5655	6,520.81	Ţ	6,520.81
OP.034220 Roberts rd pavement repair	15,465.61		15,465.61
OP.034220 Roberts to pavement repair OP.034221 Roberts to, drainage scours & no fines	8,969,44	3	8,969,44
or usereer resonand, drainage sound a no mice	24,435.05		24.435.0
Asset: 0046619 - RD# 5655	- a second		
OP.032728 Roberts Rd	1,175.00	1	1,175.00
	1,175.00	*	1,175.00
Asset: 0042183 - RD# 5660	1000		
OP.032641 Roberts st Patrol Grade	1,350.63		1,350.6
Asset: 0046611 - RD# 5680	1,350.63		1,350.63
OP.032314 Rocky Glen Rd (Potrol grade)	5,580.06		5,580.0
OP.032314 Rocky Gleff Rd (Pourbi glade)	5,580.06		5,580.0
Asset: 0039684 - Rodney Street	5,560.05		0,500.00
OP.032343 Rodney Street Drainage	2,425,33		2,425.3
OP.033239 Rodney St - Call out tree over road	116.68		116.6
OP.033564 Rodney Street Patching	29.60	1	29.6
	2,571.61		2,571.6
Asset: 0056444 - RD# 5710			
OP.035168 Rosedale st Replace floodway signs	660.72		660.7
and a second second	660.72		660.7
Asset: 0055916 - RD# 5735 OP.033576 Runnymede Estate rd.clear culvert outlet	2,300.96		2,300.9
OP.033576 Runnymede Estate rd. clear cuiven outlet OP.034046 Runnymede Estate rd - HFG	6.829.26		6.829.20
OP.034040 Runnymede Latale Id - (In G	9,130.22		9.130.23
Asset: 0034430 - RD# 5735	0,100.22		0,100.2
OP.033108 Runnymeade estate	2,085.00		2,085.00
	2,085.00		2,085.00
Asset: 0034369 - RD# 5740			
OP.032729 Runnymede Rd	2,845.62	- ×	2,845.62
the state of the ball	2,845,62		2,845.6
Asset: 0032028 - RD# 5745			
OP.033627 Rural Rd	2,440.05	~	2,440.05
Asset: 0032033 - RD# 5745	2,440.05	Ť	2,440.0
OP.034749 Rural Rd - Heavy formation grade	2,977.38		2,977.38
or out to material mean formation grade	2.977.38		2.977.3
Asset: 0034341 - RD# 5785			-1-1-1-1-1-1-1-1-1-1-1-1-1-1-1-1-1-1-1-1
OP.034081 Sakrzewski Rd	908.16		908.16
	908.16		908.16
Asset: 0034329 - RD# 5795			
OP.033458 Sanders Rd	1,347.62		1,347.63
	1,347.62	- * -	1,347.62
Asset: 0046548 - RD# 5810	0 700 50		0 700 0
OP.032227 Sarum rd (Patrol grade)	2,789.32		2,789.3
Asset: 0034296 - RD# 5825	2,109.32		2,709.32
OP.034734 Sawtell Rd - Patrol Grade	561.05		561.05
at the line is an interest of the second	551.05		561.0

Task	Task Description	YTD Actuals	YTD	TOTAL YTD
		TTD Actuals	Commitments	ACTUALS
	4276 - RD# 5835	100.000		A
OP.032716	Schellbachs Rd	4,396.53		4,396.5
- 10 au		4,396.53	Ť	4,396.5
	5905 - RD# 5840			
OP.035283	Schloss rd. Repair hazard board	156.57	*	156.5
	and the second se	166.57		156.5
	4262 - RD# 5845	222622		
OP.034446	Schmidhausers Road - Patrol Grade	5,856.82	3,636.36	9,493.1
	LELL BOULERE	5,856.82	3,636.36	9,493.11
	6611 - RD# 5850	0.040.40		2 545 4
OP.032284	Schuberts rd (Patrol grade)	2,019.42		2,019.4
	and a second	2,019.42	5	2,019.43
	6120 - RD# 5885	0.000.05		
	Scott st. removal of tree	3,906,95		3,906.9
	Scott St - Pothole patch	2,956.05		2,956.0
OP.034968	Scott Street - Call out tree over road	597.51		597.5
		7,460.51		7,460.5
	5901 - RD# 5890			
	Scotts Lane - Resheeting	24,254.23		24,254.23
	Scotts Lane - HFG	26,086.37		26,086.3
OP.034255	Scotts Lane - Drainage	7,426.69	· · · · ·	7,426.6
		57,767.29	1	57,767.2
and the second sec	4213 - RD# 5890	derive the		22.000
OP.033107	Scotts Lane	11,890.00		11,890.00
	and the second	11,890.00		11,890.00
	4205 - RD# 5900			
	Seiler rd Patrol grade	3,704.56		3,704.5
OP.034915	Seiler Rd - Patrol Grade	10,656.62		10,656.6
	THE PROPERTY	14,351.18		14,361.1
	5898 - RD# 5915			
	Semgreens Rd - HFG	22,141.09	1,363.64	23,504.7
OP.034610	Semgreens Rd - Clean floodway	1,659.59		1,659.5
	5005 00 U 5000	23,800.68	1,363.64	25,164.3
	5897 - RD# 5920	404.70		1017
OP.034549	Semple rd. no through road sign	164.72	. ×	164.7
	3837 - RD# 5930	164.72	· ·	164.7
	Shailers Rd	278.15		070 4
OP.033/90	Shallers Ru	278.15	-	278.1
Accent: 003	9974 - RD# 5985	2/0.10		270.1
	Siddens Rd	552.27		552.2
OF.032723	Studens Ru	552.27		552.2
Accett DOE	6315 - RD# 5990	002.27	-	002.2
	Siefert St - Pothole patch	1,703.68	1	1,703.6
07.035277	Sielen St - Politole patch	1,703.68		
Artot non	0758 - Silverleaf Road	1,103.68	· · ·	1,703.6
	Silverlef Road, Murgon - Call Out	1,808.73	3	1.808.73
	Silverleaf Rd -Callout	1,808.73		189.5
UP.034903		the second se		
Ananti Dar	6443 - RD# 6005	1,998.24		1,998.24
		70 700 51		
	Silverleaf Rd - Pothole patch	30,763.51	-	30,763.5
	Silverleaf rd signage	749.94	9	749.9
OP.034028	Silverleaf Rd_Pothole patch	21,361.65		21,361.6
		52,875.10		52,875.1

Task Task Description	YTD Actuals	YTD	TOTAL YTO
Asset: 0043399 - RD# 6005		Contritments	ACTUALS
OP.032011 Paul holznagel Rd drainage	9,776,85		9,776.8
GF,052011 Faul holzhagel Ru drainage	9,776.85		9.776.8
Asset: 0043440 - RD# 6005	3,110.00	ī	3,170.0
OP.032845 Silverleaf rd Boom Mow	2,449.33		2,449.3
	2,449.33		2,449.3
Asset: 0056115 - RD# 6015	-1.10.00		-1-1-1-1-
OP.033048 Simpson rd, remove fallen tree	56.04		56.0
and the second second second second second second second	56.04		56.0
Asset: 0056276 - RD# 6025			
OP.034166 Sippels rd. repair narrow bridge sign	586.17		586.1
	586.17		586.1
Asset: 0056277 - RD# 6040			
OP.033352 Slatterys rd. remove fallen trees	202.21		202.2
	202.21		202.2
Asset: 0040023 - RD# 6040			
OP.032787 Slattery Rd	305.82		305.8
	305.82		305.8
Asset: 0030875 - Sloans Road			
OP.033602 Sloans rd signage	371.15	. — X-	371.1
	371.15	1.00	371.1
Asset: 0048297 - RD# 6045			
OP.032724 Sloans Rd	435.60		435.6
and a second of the second	435.60		435.6
Asset: 0030878 - Smith Road			
OP.033883 Call Out - Smith Road	277.48		277.4
and the second second	277.48		277.4
Asset: 0040036 - RD# 6050 OP.034250 Smiths Rd	1 765 05		1 765 0
OF 034230 Similits Ru	1,755.05		1,755.0
Asset: 0042003 - RD# 6065	1,755.05	· · · · ·	1,155.0
OP.032802 Smiths rd Patrol Grade	938.36	· · · · · · ·	938.3
or topeour official and official	938.36		938.3
Asset: 0042025 - RD# 6075			
OP.033415 Snowys Knob Rd	7.862.06		7,862.0
	7.862.06		7,862.0
Asset: 0040078 - RD# 6080	A PERSON A		(is said
OP.032312 Soldier settlement rd (Patrol grade)	4,332.18		4,332.1
Construction and a construction of the set	4,332.18		4,332.1
Asset: 0056163 - RD# 6085			
OP.033304 Somerset st. reinstall floodway sign	443.39		443.3
OP.034328 Somerset St - Pothole patch	1,698.11		1,698.1
OP.034384 Somerset st. footpath repairs	1,390.04		1,390.0
	3,531.54		3,531.5
Asset: 0056113 - RD# 6100			
OP.033254 Sonaree dr. reshape drain-no fines	5,683.65		5,683.6
OP.035271 Sonaree dr. Reshape drain	3,170.84		3,170.8
den la seconda de la seconda de la	8,854.49		8,854.4
Asset: 0056665 - RD# 6130			
OP.032937 South st. pavement shoves	2,488.64		2,488.6
a contract a second second	2,488.64		2,488.6
Asset: 0030922 - Speedwell Abbeywood	10.107.10		10.100
OP.032179 Speedwell Abbeywood Rd - Pothole patch	10,105.40		10,105.4
	10,105.40	· · ·	10,105.4

Task	Task Description	YTD Actuals	YTD Contmitments	ACTUALS
	6284 - RD# 6135			10 A 44
OP.034748	Speedwell Abbeywood rd. pipe separation	3,066.24		3,066.24
		3,066.24	Ť	3,066.24
	0118 - RD# 6135	0.004.74		0.004.74
OP.032583	Speedwell Abbeywood rd Boom Mow	9,964.71		9,964.71
Accet: 003	0941 - Speedwell Road	3,304.71		3,304.71
	Speedwell Rd Pothole patch	11,449,89		11.449.89
	Characterian in the second final from	11,449.89		11,449.89
Asset: 005	6285 - RD# 6140	19.6.12		2.10 1.11
OP.033319	Speedwell rd. remove fallen tree	670.20		670.20
		670.20	· · · · · · · · · · · · · · · · · · ·	670.20
	0148 - RD# 6140			
OP.032582	Speedwell rd Boom Mow	10,461.47	+	10,461.47
		10,461.47	-	10,461.47
	6286 - RD# 6145	a Cabra		÷ 112.14
	Speedwell School rd. cleanout drains	3,413.40		3,413.40
OP.035195	Speedwell School rd. repair scours	1,443.26		1,443.26
Annal: 004	0200 - RD# 6150	4,856.66		4,855.55
and a second second	Spencers Rd	2,787.79		2,787.79
01.000/01	openderation	2.787.79		2.787.79
Asset: 004	0245 - RD# 6165	2,191,19		2,101.10
	Springs rd patrol grade	1,362.93		1,362.93
		1,362.93		1,362.93
Asset: 004	0255 - RD# 6175			
OP.032573	Staiers rd	244.39		244.39
		244.39		244.39
	6570 - RD# 6190	1.000		
OP.034125	5 Staines rd. clear fallen trees	1,626.84		1,626.84
A	6569 - RD# 6185	1,626.84		1,626.84
	Staines rd. replace crossroads sign	83.18		83.18
01.000102	Citanes In. replace in usaroaus aign	83.18		83.18
Asset: 003	1020 - Stalworth Road	00.10		00.15
	Stalworth Road, Stalworth	69.24		69.24
		69.24		69.24
Asset: 004	0259 - RD# 6195			
OP.032581	Stalworth rd Boom Mow	7,961.53	-	7,961.53
	the second second	7,961.53		7,961.53
	6076 - RD# 6200	Tre Su		1000
OP.034544	Starr st. School Children sign	354.55		354.55
A	9843 - RD# 6220	354.55		354.55
	Steinhardts Road - Patrol Grade	261.62		261.62
07.034400	Stennardts Road - Patror Grade	261.62		261.62
Asset: 005	6025 - RD# 6235	201.02		201.02
	Stephens st. west storm damage	5,978.65		5,978.65
	The second and the second manufactures and the second second second second second second second second second s	5,978.65	- <u>1</u>	5.978.65
Asset: 005	6106 - RD# 6245			
OP.034679	Stolzenberg rd. reinstall sign	124.76		124.76
	the state of the state of the state of the	124.76		124.76

Task	Task Description	YTD Actuals	YTD	TOTAL YTD
		TTD Actuals	Commitments	ACTUALS
	5293 - RD# 6250	S		1.12
	Stonelands Rd. pipe separation	1,576.54	-	1,576.54
OP.034553	Stonelands Rd - Pothole patch	334.45		334.45
		1,910.99		1,910.99
	0283 - RD# 6250			
OP.033653	Stonelands Rd Patrol Grade	26,840.68		26,840.68
	295 - RD# 6250	26,840.68		26,840.68
	Paddys rd signage	437.74		497 7/
OP.032103	Paddys to signage	437.74		437.74
Accat: 003	1097 - Stretton Drive	407.74		401.14
ACCOUNTS AND A	Stretton Drive - Patrol Grade	8,923,36	14,876.52	23,799.88
01.002120	ononon prive - 1 and Glado	8,923.36	14,876.52	23,799.88
Asset: 0056	5365 - RD# 6270	0,010.000	14,070.02	20,700.00
1.1.1.1.1.1.1.1.1.1.1.1.1.1.1.1.1.1.1.1.	Stuart valley dr. repair cam post	129.65	14	129.65
	Stuart Valley Drive - Pothole patch	990.99	· · · · · · · · · · · · · · · · · · ·	990.99
	and a second second second second	1,120.64		1,120.64
Asset: 0056	5297 - RD# 6280	- Strange		10.000
OP.034661	Stumckes Road - Tree over road	81.30		81.30
		81.30		81.30
Asset: 005	5802 - RD# 6305			
OP.034437	Sutton St - Stripping - Pothole patch	1,535.33		1,535.33
		1,635.33		1,535.33
Asset: 003	1184 - Swains Road			
	Swains Rd - Reseal Prep Works	273.03		273.03
OP.034323	Call Out-Swains Road	480.84		480.84
		753.87	-	753.87
	0530 - RD# 6316			
OP.032620	Swartzs Rd	1,495.01		1,495.0
	Carl and a second second	1,495.01		1,495.01
	0550 - RD# 6320	Section.		1.1.1.1.1.1.1.1.1.1.1.1.1.1.1.1.1.1.1.1.
OP.033500	Swenson Rd	1,228.73		1,228,73
		1,228.73	×	1,228.73
	3722 - STORMWATER MH			1.00
OP.032194	Nolan Drive	175.60	× -	175.60
A	5101 - RD# 6330	175.60	· · ·	175.60
	Tanduringie dr. Guideposts	228.34		228.34
UP.033000	randuningle dr. Guideposis	228.34	-	228.34
Accet: 005	5301 - RD# 6335	220.04		220.04
	Tanduringie School - Street Sweep	270.77		270.77
	Tanduringie School rd. cleanout drain	1,346.25		1,346.25
01.000211	randanigio concorra: occaroar aram	1,617.02		1,617.03
Asset: 0036	8855 - RD# 6355	1,511.62		.,
	Taromeo Rise Boom Mow	198.05		198.05
		198.05		198.0
Asset: 0040	604 - RD# 6375	156023		10.03
OP.035330	Tarong Railway Rd Patrol Grade	522.73		522.73
		522.73		522.73
Asset: 0040	0671 - RD# 6360			
OP.032034	Ryan Reagon rd patrol grade	1,881.30		1,881.30
C 10 17 70 1		1,881.30		1,881.30

Task	Task Description	YTD Actuals	YTD Commitments	ACTUALS
	0679 - RD# 6380	1000		
OP.033434	Taylors Rd	414,99	94. 	414.
Accest: 0054	5761 - RD# 6385	414.99	Ţ	414.
	Taylor st. trim trees	347.55		347.
		347.55		347.
Asset: 0031	243 - Taylors Road			
OP.032212	Taylors Road - Edge repairs	3,435.72	· · · ·	3,435.
		3,435.72		3,435.
	364 - RD# 6400	0.017.70		0.047
	Taylors Rd - Edge Repairs	3,617.72 301.40		3,617. 301.
	Taylors rd. tree across road Taylors rd. Reinstall 80km sign	124.76		124.
	Taylors rd. Cleanout open drains	1.839.43		1.839.
01.001/11	Taylors Id. Olcanour open channe	5,883,31		5,883.
Asset: 0040	0683 - RD# 6415			
OP.034493	Ten Chain Road - Patrol Grade	1,113.17		1,113.
		1,113.17		1,113.
and the second se	0695 - RD# 6410	a line		1.1.000
OP.032660	Ten Chain rd Patrol Grade	2,551.80		2,551.
	The second	2,551.80		2,551.
	307 - RD# 6420 Tesch's Rd - call out tree removal	77.85		77.
	Teschs rd. Install side junction sign	366.96	1	366.
OF.030204	reacha ru. maian alua junction aign	444,81		444.
Asset: 0036	860 - Tessmanns Road	444.01		
	Region Linemarking	2,297.04	1,823.16	4,120.
	Colorentiate in the for construction and	2,297.04	1,823.16	4,120.
Asset: 0056	5405 - RD# 6425			
	Tessmanns Rd. Replace streetblades	217.32		217.
	Tessmanns rd.replace broken signpost	233.93	8	233.
	Tessmanns rd. repair hazard board	283.95		283.
OP.035411	Tessmanns rd. Install side road signage	271.54		271.
Annati ODEC	329 - RD# 6430	1,006.74		1,006.
	Tessman rd. Tree across road	289.41		289.
01.004245	Tabinan Id. Nee abioas joad	289.41		289.
Asset: 0041	126 - RD# 6430	200.41		
20000222020	Tessmanns Rd	1,406.33		1,406.
		1,406.33		1,406.
	0727 - RD# 6325			
OP.034511	TH Burns rd - Patrol Grade	15,465.50		15,465.
	and the state	15,465.50	•	15,465.
	6031 - RD# 6470			100
OP.032152	Gore st premix patching	163.23		163.
Asset: 0056	567 - RD# 6480	160.20		100.
	Thorn st. pavement repair	2,020,17		2,020.
ALCONTACTOR OF	Construction from a second from the designments	2,020.17		2,020.
Asset: 0040	0770 - RD# 6500			
OP.034149	Tim Dwyer Rd	921.16		921.
		921.16	P	921.

and the second second	No. of Concession, Name	ACC 101010	YTD	TOTAL YTD
Task	Task Description	YTD Actuals	Commitments	ACTUALS
	1857 - RD# 6505			
OP.032326	TIM Shea creek Rd (Patrol Grade)	2,284.07		2,284.0
		2,284.07	Ť	2,284.0
Contraction of the	9300 - RD# 6510	0.5.2		
OP.033435	Tingoora Cemertery rd	810.38		810.3
	5666 - RD# 6515	810.38		810.3
	Tingoora Charlestown rd tree across road	235.47		235.4
01034230	Tingoora Charlestown for tree across road	235.47		235.4
Asset: 004	8333 - RD# 6615	Luoitt		200.4
	Tingoora Charlestown rd	21.07		21.0
		21.07		21.0
Asset: 003	1407 - Tingoora Chelmsford	4014		
	Tingoora Chelmsford - Pothole patch	18,750.49		18,750.4
		18,750.49	*	18,750.4
Asset: 005	5230 - RD# 6520			
OP.033251	Tingoora chelmsford guideposts	834.62		834.6
	Tingoora Chelmsford Rd - Pipe separation	4,216.28		4,216.2
	Tingoora Chelmsford rd Pavement repairs	11,812.45	- 14 I	11,812.4
OP.034903	Tingoora Chelmsford rd. replace signpost	334.55	< ×	334.6
The Market		17,197.90		17,197.9
	6228 - RD# 6636			1000
OP.033317	Tipperary rd. reinstall floodway sign	427.26		427.2
A	DOM STOR	427.26		427.2
	9211 - RD# 6536 Tipperary RD	3,376.46		3,376.4
OF.033470	ripperary RD	3,376.46		3,376.4
Asset: 003	7744 - RD# 6555	0,010,40	7.1	5,570.4
	Toomeys rd	2,225.39		2,225.3
		2,225.39		2.225.3
Asset: 005	6227 - RD# 6565	Contract of		
OP.032740	Transmitter Rd. repair curved road sign	294.24	÷	294.2
		294.24		294.2
	9163 - RD# 6570			
OP.032182	Trapp rd patrol Grade	1,816.65	-	1,816.6
		1,816.65		1,816.6
	5896 - RD# 6590			
41.144.44.17	Trentham Lane - Call out tree over road	532.86	~	532.8
	Trentham Lane - trees over road	265.58		265.5
OP.035132	Trentham L. cleanout drains	4,551.64	140.01	4,691.6
A	4091 - RD# 6590	5,350.08	140.01	5,490.0
	Trentham Lane - Patrol Grade	24,045.81		24.045.8
01,004001	Trendiani Lane - Fanoi Grade	24,045.81		24,045.8
Asset: 004	0774 - RD# 6595	24,040,01		-4,040.0
	Trouts Rd	1,437.20		1,437.2
SCANES.	and the second sec	1.437.20		1.437.2
Asset: 004	0806 - RD# 6605	19 10 19 19		
OP.032529	Tuckers rd (Patrol Grade)	1,532.04		1.532.0
		1,532.04		1,532.0
a second s	6383 - RD# 6626			
OP.032117	Ulampa Creek Rd. patrol grade	8,902.85	1,648.48	10,551.3
		8,902.85	1,648.48	10,651.3

Task Task Description	YTD Actuals	YTD Commitments	ACTUALS
Asset: 0040810 - RD# 6630		communents	ACTORES
OP.032311 Underwooda Rd (Patrol grade)	2,340.59		2,340.59
	2.340.59		2.340.55
Asset: 0039110 - RD# 6635	2,010.00		2,010.00
OP.032327 Upper Barkers creek rd (Patrol Grade)	4,243.31		4,243.3
	4.243.31		4,243,3
Asset: 0031589 - Uptons Road	and the second sec		-4-410
OP.032137 Uptons rd Tree trimming	3,329,92		3.329.92
· · · · · · · · · · · · · · · · · · ·	3,329,92		3,329.9
Asset: 0056224 - RD# 6640	Conserved and		
OP.034954 Uptons Rd. Fallen tree	582.34		582.34
and the second state of the second	582.34		582.34
Asset: 0039090 - RD# 6645			
OP.032725 ushers Rd	2,708.85		2,708.8
	2,708.85		2,708.88
Assel: 0036743 - RD# 6655			
OP.032610 Vanderlugt Rd patrol grade	650.80		650.80
	650.80		650.80
Asset: 0036962 - Verdelho Drive			
OP.032296 Verdohlo Dr - Pothole patch	3,028.76	× -	3,028.76
nerising manager or excerning on the consent	3,028.76		3,028.76
Asset: 0056448 - RD# 6680			1.47.54.01
OP.034224 Verdelho dr.Flood damage 20-1-2019/20	880.51		880.51
	880.51		880.5
Asset: 0039082 - RD# 6720			
OP.035329 Wallisons Rd Patrol Grade	3,663.09	Q	3,663.09
	3,663.09	-	3,663.09
Asset: 0056221 - RD# 6730			
OP.033934 Runnymede Rd Pothole Patch	3,543.91	14	3,543.9
OP.034429 Walsh rd. clean out culverts	2,809.15		2,809.15
	6,353.06	•	6,353.00
Asset: 0039057 - RD# 6730			
OP.033487 Walsh Rd	9,514.65		9,514.65
	9,514.65	÷	9,514.6
Asset: 0055352 - RD# 6740			
OP.032706 Walter Rd, Trim branches	393.06		393.06
OP 032764 Walter Rd reinstall signpost	118.10		118.10
	511.16		511.10
Asset: 0031681 - Wansbeck Manumbar Ro			
OP.033875 Wansbeck Manumbar Road	367.30		367.30
	367,30		367.30
Asset: 0036709 - RD# 6770			
OP.033453 Waterview dr patrol grade	1,615.77		1,615.77
	1,615.77	÷.	1,615.77
Asset: 0056508 - RD# 6775			
OP.033806 Watt st. clean out stormwater pits	3,048.32	× .	3,048.33
OP.033915 Watt st. install stabilised driveway	3,234.94	÷	3,234.94
OP.034979 Watt st. Cleanout drain	817.45	-	817.45
	7,100.71		7,100.71
Asset: 0031702 - Wattle Camp Road			
OP.033603 Wattlecamp rd signage	421.88		421.88
	421.88		421.88

Task Task Description	YTD Actuals	YTD Commitments	ACTUALS
Asset: 0056217 - RD# 6785		Communents	MOTORES
OP.033327 Wattle Camp Rd - Call out tree over road	1,832.08		1,832.0
OP.034252 Wattle Camp Road - Pothole patching	3,406,72	489.80	3,896,5
OP.034724 Wattlecamp rd. tree across road	1,106.93		1,106.9
OP.034964 Wattlecamp rd. cleanout drains	3,094,90		3,094.9
	9,440.63	489.80	9,930.4
Asset: 0031730 - Wattlegrove Road			
OP.033248 Wattlegrove road - HFG	54,317.69		54,317.6
	54,317.69		54,317.6
Asset: 0056220 - RD# 6800			
OP.035120 Webbers Br. rd. Pipe separation	3,386.55		3,386.5
	3,386.55		3,386.5
Asset: 0031840 - Webbers Road			
OP.034449 Webbers Road - Patrol Grade	244.39		244.3
	244.39		244.3
Assel: 0056671 - RD# 6825			
OP.033573 Webster st. trim overhanging branches	309,64		309.6
	309.64		309.6
Asset: 0031854 - Weckers Road			
OP.033197 Weckers rd tree trimming	966.91	8	966.9
OP.033290 Weckers Road - Call Out	193.96	1	193.9
	1,160.87		1,160.8
Asset: 0056215 - RD# 6835			
OP.033196 Weckers rd cut down high shoulders	5,387.49	- 14 L	5,387.4
	5,387.49		5,387.4
Asset: 0038810 - RD# 6835			
OP.033442 Weckers RD	30,702.55		30,702.5
	30,702.55		30,702.5
Asset: 0038792 - RD# 6840			
OP.032575 Weeks rd	510.89	· · · · · ·	510.8
	510.89		510.8
Asset: 0038683 - RD# 6845			
OP.032893 Weens Rd	3,385.43		3,385.4
OP.034229 Weens Rd	7,684.96		7,684.9
	11,070.39		11,070.3
Asset: 0038665 - RD# 6860			
OP.032130 Weirs rd patrol grade	958.45	¥	958.4
	958.45		958.4
Asset: 0048548 - RD# 6865			
OP.033508 Welch Rd	1,062.73	·	1,062.7
	1,062.73	1	1,062.7
Asset: 0056210 - RD# 6870			
OP.035407 Wellers rd repair signage	266.04		266.0
	266.04		266.0
Asset: 0040822 - RD# 6876			
OP.032323 Wengen creek rd (Patrol grade)	1,908.69		1,908.6
	1,908.69	÷	1,908.6
Asset: 0040830 - RD# 6880			
OP.032325 Wengenville Glencliffe Rd (Patrol grade)	5,674.81	-	5,674.8
	5,674.81	· ·	5,674.8
Asset: 0038632 - RD# 6885			
OP.033206 Wenzels rd Patrol Grade	831.17	8	831.1
	8\$1.17		831,1

Task	Task Description	YTD Actuals	YTD Commitments	ACTUALS
Asset: 003	5983 - RD# 6890		Communents	NOTONES
OP.033449	Wesslings Rd	5,814.67		5,814.6
		5,814.67	· ·	5,814.6
Asset: 005	6672 - RD# 6895			
OP.033169	Wesslings rd. Repair scours wingwall	8,026.20	-	8,026.2
OP.033170	Wesslings rd. Trim trees	1,348.79		1,348.7
OP.035254	Wesslings Rd - Stripping	1,799.95		1,799.9
		11,174,94		11,174.9
1120 CASEL OC	6208 - RD# 6900			
OP.033649	West Boondooma signage	85.60		85.6
	and an other a	85.60		85.6
	7064 - West Street	Color.		
OP.032114	West St - Pothole patch	2,685.69	· · · · · ·	2,685.6
	and manufacts	2,685.69		2,685.6
	6360 - RD# 6910	7 000 00		7 000 0
OP.034541	West St - Pothole patch	7,628.09	-	7,628.0
Acast: DOC	6464 - RD# 6920	7,628.09		7,628.0
	West Wooroolin rd. Clean open drain	4,242.75		4,242.7
A	West Wooroolin rd, remove dead tree	2.361.12		2.361.1
100 10 10 10 10 10 10 10 10 10 10 10 10	West Wooroplin rd. remove dead nee West Wooroplin rd. edge dropoffs	14,326.78		14.326.7
	West Wooroolin rd, remove dead trees	4,639,31		4.639.3
01.004100	Typest Wooldonnind, ternove dead nees	25,569.96		25.669.9
Asset: 004	3841 - RD# 6920	10,000.00		20,000.0
	West Woorpolin Rd	2,887.70		2,887.7
		2.887.70		2.887.7
Asset: 005	6321 - RD# 6925			
OP.034179	Wheatlands School - Street Sweep	135.39		135.3
OP.034656	Wheatlands loop rd. pipe separation	1,467.80	4	1,467.8
OP.035162	Wheatlands Loop rd. D/way & drains	645.41		645.4
		2,248.60		2,248.6
	8574 - RD# 6935			
OP.034140	Whitaker Rd	1,040.78	×	1,040.7
		1,040.78		1,040.7
	5205 - RD# 6940			
OP.032945	Whiterock Rd - Pothole Patch	823.63	~	823.6
		823.63	t i t	823.6
1 A A A A A A A A A A A A A A A A A A A	8566 - RD# 6940	0 500 77		0.000.7
OP.032576	Whiterock rd	2,538.77		2,538.7
A	5758 - RD# 6945	2,538.77		2,538.7
	Wickham st replace missing streetblade	238.09		238.0
	Wickham st. remove fallen tree branch	150.42		150.4
00.033003	with the state of the second s	388.51		388.5
Asset: 003	8554 - RD# 6960	500.01		500.5
	Wicks Rd	4,008.56		4.008.5
		4,008.56	-	4,008.5
Asset: 003	2269 - Wild Deer Drive	- Christian		CA-STOR
	Wild Deer Drive - Patrol Grade	9,408.77	1,648.48	11,057.2
		9,408.77	1,648.48	11,057.2
Asset: 003	8528 - RD# 6975	1. B. C. V.	1	
OP.032454	Wilkes rd (Patrol grade)	635.47	8	635.4
	and a set part of a set of a set of a	635.47		635.4

Task	Task Description	YTD Actuals	YTD	TOTALYT
		TTP Assesse	Commitments	ACTUALS
	5359 - RD# 6980	100.15		100
OP.034646	William st. repair signage on roundabout	423.45	14	423
Annahi DACI	5563 - RD# 6990	423.45	1	423
	Cloyna School - Street Sweep	203.08		203
01.0341/4	Goyna Guillor - Gheer Gweep	203.08		203
Asset: 0038	3515 - RD# 6995	200.00		200
	Williams rd	1,755.07		1,755
		1,755.07		1,755
Asset: 005	673 - RD# 7000	the register		
OP.034552	William Rd - Pothole patch	2,122.10		2,122
OP.034816	Williams rd. streetblade	447.62		447
OP.035252	Williams rd cleanout drains	886,99	1. S.	886
		3,456.71	· · · ·	3,456
	3465 - RD# 7000			
OP.032584	Williams rd Boom Mow	339.52	2	339
OP.032702	Williams Road call out	443,67	×	443
		783.19		783
Asset: 0056	5199 - RD# 7035			
OP.035446	Wilsons rd. Repair broken pipes	876.36	- 8	876
		876.36		876
	3478 - RD# 7036	10000		1.1.1
OP.032591	Wilsons rd (Gravel)	6,968.61		6,968
all the later	Constant of a local day	6,968.61		6,968
	3477 - RD# 7035	61.076.10		
	Wilsons rd (Patrol grade)	51,912.42	1.1.1.1.1.1	51,912
OP.034285	Wilsons Rd	22,788.29	3,636.36	26,424
		74,700.71	3,636.36	78,337
	5197 - RD# 7040			203
	Windera School - Street Sweep	203.08 10,585.98	~	10,585
	Wilsons rd. pavement repair			1.000
	Wilsons rd. Edge dropoffs Wilsons rd. Pothole run	23,167.13 956.10		23,167 956
	Wilsons rd. Culvert cleanouts & scours	1,417.09		1,417
OP.030047	wilsons to. Cowert cleanouts & scours	36.329.38		36,329
Annati DOET	7288 - RD# 7040	30,323.30		30,323
Charles and the second second	Wilsons rd: New streetblades	112.27		112
01.000210	Wildona Tu, Huw ancertaldusa	112.27		112
Accet: 0050	5196 - RD# 7045	112.27		112
	Windsor Circle replace streetblade	188.00		188
	Windsor Cr Trim low hanging branches	788.55		788
Gride Idde	Traduction of Transition Indeging Stationics	976.55		976
Asset: 0056	S195 - RD# 7050	0,0.00		
	Wingfields Rd - Potholes / Edges	3,131.58		3,131
	Wingfields Rd - Pothole patch	956.68	Q	956
	A CONTRACTOR OF A CONTRACT	4,088.26		4,088
Asset: 003	3291 - RD# 7055	and the second		artes
OP.032655	Winters rd Patrol Grade	342.44	•	342
		342.44		342
Asset: 0038	3269 - RD# 7065			
OP.033460	Wittons Rd	6,939.25		6,939
		6,939,25	~	6,939

Task	Task Description	YTD Actuals	YTD Commitments	ACTUALS
	6191 - RD# 7070			
OP.034606	Wolf Road - Tree removal	287.38	2	287.3
	8265 - RD# 7070	287.38	Ţ	287.38
	Coverty Rd (Patrol grade)	8,024,16		8,024,16
	Wolff rd (Patrol grade)	2,364.43		2,364.43
	Wolff Rd - Patrol Grade	2,534.93	-0	2,534.9
01.001011	from the -) unclicitude	12.923.52	()	12.923.5
Asset: 004	1077 - RD# 7075			
OP.032288	Wolskis rd (Patrol grade)	1,765.84	4	1,765.84
		1,765.84		1,765.84
	2550 - Wondai Charlestown R			
OP.033222	Wondai charlestown pothole patching	1,076.26	· · · · · ·	1,076.26
		1,076.26		1,076.26
	6189 - RD# 7085			
de la facta de la	Wondai Charleston Rd. Tree removal	2,333.39	~	2,333.39
OP.033555	Wondai charlestown shoulder resheet	2,656.34	· · · ·	2,656.34
Annali 007	2567 - Formation	4,989.73		4,989.73
	Wonga crs (Patrol grade)	950.07		950.0
01.002400	wonga cis (Fatici grade)	950.07		950.07
Asset: 004	8496 - RD# 7105	555.07		550.01
	Woodalls rd	862.09		862.09
		862.09		862.09
Asset: 004	1108 - RD# 7115			
OP.033366	Woods rd	7,057.84		7,057.84
		7,057.84	· · · ·	7,057.84
	1118 - RD# 7115	1000		200 10
OP.033547	Woods Road - Call out	160.93	-	160.93
A	C100 004 7400	160.93	· · · · ·	160.93
	6188 - RD# 7120 Woolletts rd Pipe separation	1,602.64		1,602.64
01.000047	wooneus to ripe separation	1,602.64		1,602.64
Asset: 003	6659 - RD# 7136	1,002.04		1,002.00
	WSF Ramke Road - Patrol Grade	3,914.58		3,914.58
		3,914.58	~	3,914.58
Assel: 003	8177 - RD# 7140			
OP.034112	Wyatts Rd	714.52		714.52
		714.52		714.52
	8173 - RD# 7145			
OP.034286	Wyuna Rd	1,563.28	×	1,563.28
	TOTA Mainman Plaint	1,663.28	1. N.	1,563.28
	7251 - Youngman Street Youngman St - Polhole patch	7,224.39		7.224.39
OF.032377	Toungman of - Pomole parch	7,224.39	-	7,224.39
Asset: 005	5357 - RD# 7155	1,224.55	~	1,224.00
	Youngman St. repair cyclist dismount sig	228.54		228.54
	Youngman St. replace no rightturn post	192.52	10 A.	192.52
	Youngman St. install 4 x no standing sig	869.05	÷.	869.0
	Youngman St.reinstall no standing sign	192.52	- 9 -	192.5
		1,482.63	× .	1,482.63
	8134 - RD# 7160			
OP.032805	Youngmans Rd	2,662,91	- 191-	2,662.91
		2,662.91		2,662.9

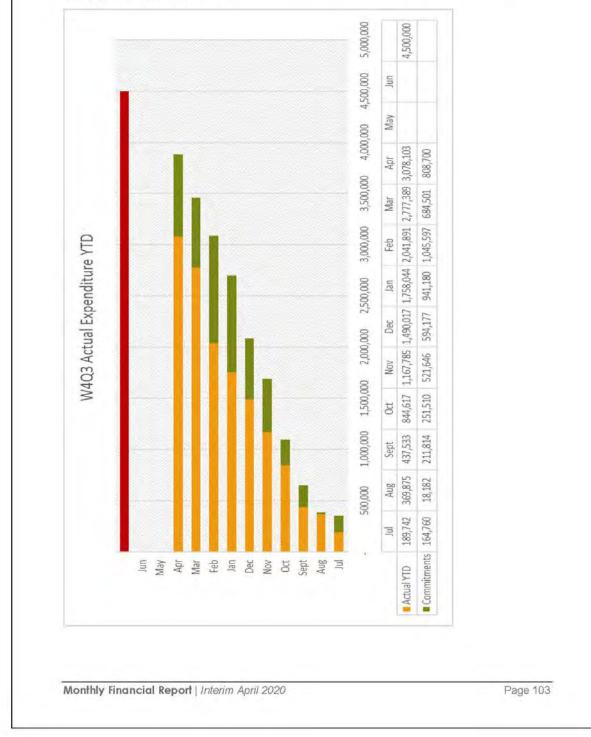
Task Task Description	YTD Actuals	YTD Commitments	ACTUALS
Asset: 0037950 - RD# 7175			
OP 032796 Zolner Rd	720.28		720.28
Maintenance - Roads - 2019/20 Total	4,185,470.33	91,539.90	4,277,010.23
Works Project: 005726 - Maintenance - Stormwater N	etwork 2019/20		
Asset: 0052820 - STORMWATER PIPE			
OP.035288 Gooyong St - Clear Blocked RCP	2,169.14	3,500.00	5,669.14
-	2,169.14	3,500.00	5,669.14
Maintenance - Stormwater Network 2019/20 Total	2,169.14	3,600.00	5,669.14
Works Project: 005735 - Roads Operations - 2019/20			
Asset: 0032550 - Wondai Charlestown R			
OP.032520 Wondai Charlestown Road Call out	423.26 423.26	-	423.26 423.26
			4.6.
Roads Operations - 2019/20 Total	423.26	- T	423.26
Subtotal	4,231,404.11	95,039.90	4,326,444.01
Work Orders Not Linked to Assets			
OP.028479 South Slashing	14,49		14.49
OP 028490 NanangoTownship Street Sweeping	812.32		812.32
OP.028492 Murgon Township Street Sweeping	575.40		575.40
OP.028498 Kingaroy Township Street Sweeping	2,525.46		2,525.46
OP.031212 Sulivan's Pit - Recoveries	11,979.42		11,979.42
OP.031367 Gravel Reheet - Blackbutt Showground	1,240.74		1,240,74
OP 031551 Unamed Road Private Works	5,644.35		5,644.35
OP.031737 Bunya Highway - Hydro Mulching OP.031990 Roads Administration	845.27 176,917.44		845.27 176,917.44
OP.031990 Roads Technical	215,026.33		215,026.33
OP.032000 On Call Allowance	33,861.08		33,861.08
OP.032015 Miscellaneous Activities	18,668,70		18,668,70
OP.032032 North Slashing	81,393,55		81,393.55
OP.032035 Central Slashing	77,773.64		77,773.64
OP.032037 South Slashing	47,824.72		47,824.72
OP.032126 Kingaroy Street Sweeping	55,798.71		55,798.71
OP.032138 Banners	2,910.39		2,910.39
OP.032139 Road Inspections	91,867.51		91,867.51
OP.032141 Wondai Street Sweeping	15,352.04		15,352.04
OP.032142 Murgon Street Sweeping	18,848.41		18,848.41
OP.032143 Wooroolin Street Sweeping OP.032144 Nanango Street Sweeping	1,187.06 16,652.19		1,187.06 16,652.19
OP.032144 Nanango Siteer Sweeping OP.032145 Blackbutt/Benarkin Street Sweeping	8,039,14		8,039.14
OP 032146 Tingoora Street Sweeping	1,489.25		1,489.25
OP.032147 Crawford/Memerambi Street Sweeping	1,025.57		1,025.57
OP.032149 Kumbia/Maidenwelli Street Sweeping	3,249.28		3,249.28
OP.032150 Proston/Hivesville Street Sweeping	5,144.71		5,144.71

Task	Task Description	YTD Actuals	YTO TOTAL YTO
00.000467	Bridges Technical	323.75	ammitments ACTUALS
		232,35	232.35
a contraction of the second	Stormwater Administration	10 C 10 C 1 S 1	the second se
	Chinchilla Wondai Rd - Rural Addressing	133.58	133.58
	Home Lane - Rural Addressing	32,81	32.81
	Bullcamp Road (Myleff), Rural Addressing	123,50	123.50
	Stretton Drive - Rural Addressing	123.42	123.42
	Majors Road - Rural Addressing	66.76	66.70
the second second second	Foggy's Pit Fencing	4,400.00	4,400.00
	Roads Surveillance Audil	2,443.23	2,443.23
	Ellèsmere Rd - Rural Addressing	307.04	307.04
	RACAS - hire and installation	25,000.00	25,000.00
	Boat Mountain Road - Rural Addressing	100.15	100.15
	Rates & Utility Charges	6,159.84	6,159.84
이 집 가슴을 통하였다.	Bus Shelter Repair Markwell St Kingaroy	3,180.00	3,180.00
OP.032711	Software - Maintenance Management	61,180.00	61,180.00
OP.032745	Old Dip Road - Rural Addressing	165.61	165.61
OP.032834	Neighbourhood watch signs x3	551.14	551.14
OP.032844	Pioneer Park Footbridge close access	297.03	297.03
OP.032861	Baconfest VMS Board	587.06	587.00
OP.032971	Kitoba Road - Rural Addressing	99.20	99.20
OP.033007	Bridge Inspections	32,791.49	32,791.49
OP.033050	Burna Burni Road Telstre Damage	13,162.46	13,162.46
OP.033064	Butter Drive, Proston Rural Addressing	99.20	99.20
OP.033065	Old Rille Range Road Rural Addressing	99,20	99.20
OP.033067	Old Esk North Road - Rural Addressing	99.20	99.20
OP.033068	Ryans Road - Rural Addressing	99.20	99.20
OP.033069	Mercer Springater Road Rural Addressing	99.20	99.20
OP.033091	Infra Recovery Manual & DRFA Preparednes	10,780.00	10.780.00
	Ironpot Rd Review Draft Conditions	1,664.00	1.664.00
a grant and a second second second	Contract Law Documents & Training	27,674.59	27,674.5
	Braziers Road RUNNYMEDE Rural Addressing	98.81	98.8
	Nanango Brooklands Road Rural Addressing	99.20	99.20
	Brocklehurst Road WATTLE Rural Address	99.20	99.20
and states are served.	Mercer Springate Road - Rural Addressing	99.20	99.20
NY	L1 SP310021 - Unnamed Road DURONG	71.90	71.90
	Training & Conferences Roads & Drainage	3,212,71	3,212,7
THE WAR APPEND	Carrolls Pit - Recoveries	-55,474,21	- 55,474.2
	Kumbia Road ELLESMERE - Rural Addressing	132.59	132.5
the set of the second second	Mobile Phone Devices	708.18	708.1
	Kassulke Rd - Rural Addressing	98.81	98.8
	Nanango New Office Supplies	7,287.42	7.287.4
	Repair SBRC access to Saleavid and water	491.87	491.8
	Home St/Ham St Tingoora Street Light	413.64	413.6
	Johnstown Road JOHNSTOWN - Rural Addre	158.25	158.2
the second second	Tom Smith Drive - Rural Addressing	99,19	99.19
	Birt Road CORNDALE - Rural Addressing	105.28	105.28
	Brazier Road, Runnymede Rural Addressing	104.88	104.8
	Unproductive Works	8,999,97	8,999.9
OP.033722 OP.033723		327.00	327.00
2 C - 2 C - 2 C - 2 C - 2 C - 2 C - 2 C - 2 C - 2 C - 2 C - 2 C - 2 C - 2 C - 2 C - 2 C - 2 C - 2 C - 2 C - 2 C - 2 C - 2 C - 2 C - 2 C - 2 C - 2 C - 2 C - 2 C - 2 C - 2 C - 2 C - 2 C - 2 C - 2 C - 2 C - 2 C - 2 C - 2 C - 2 C - 2 C - 2 C - 2 C - 2 C - 2 C - 2 C - 2 C - 2 C - 2 C - 2 C - 2 C - 2 C - 2 C - 2 C - 2 C - 2 C - 2 C - 2 C - 2 C - 2 C - 2 C - 2 C - 2 C - 2 C - 2 C - 2 C - 2 C - 2 C - 2 C - 2 C - 2 C - 2 C - 2 C - 2 C - 2 C - 2 C - 2 C - 2 C - 2 C - 2 C - 2 C - 2 C - 2 C - 2 C - 2 C - 2 C - 2 C - 2 C - 2 C - 2 C - 2 C - 2 C - 2 C - 2 C - 2 C - 2 C - 2 C - 2 C - 2 C - 2 C - 2 C - 2 C - 2 C - 2 C - 2 C - 2 C - 2 C - 2 C - 2 C - 2 C - 2 C - 2 C - 2 C - 2 C - 2 C - 2 C - 2 C - 2 C - 2 C - 2 C - 2 C - 2 C - 2 C - 2 C - 2 C - 2 C - 2 C - 2 C - 2 C - 2 C - 2 C - 2 C - 2 C - 2 C - 2 C - 2 C - 2 C - 2 C - 2 C - 2 C - 2 C - 2 C - 2 C - 2 C - 2 C - 2 C - 2 C - 2 C - 2 C - 2 C - 2 C - 2 C - 2 C - 2 C - 2 C - 2 C - 2 C - 2 C - 2 C - 2 C - 2 C - 2 C - 2 C - 2 C - 2 C - 2 C - 2 C - 2 C - 2 C - 2 C - 2 C - 2 C - 2 C - 2 C - 2 C - 2 C - 2 C - 2 C - 2 C - 2 C - 2 C - 2 C - 2 C - 2 C - 2 C - 2 C - 2 C - 2 C - 2 C - 2 C - 2 C - 2 C - 2 C - 2 C - 2 C - 2 C - 2 C - 2 C - 2 C - 2 C - 2 C - 2 C - 2 C - 2 C - 2 C - 2 C - 2 C - 2 C - 2 C - 2 C - 2 C - 2 C - 2 C - 2 C - 2 C - 2 C - 2 C - 2 C - 2 C - 2 C - 2 C - 2 C - 2 C - 2 C - 2 C - 2 C - 2 C - 2 C - 2 C - 2 C - 2 C - 2 C - 2 C - 2 C - 2 C - 2 C - 2 C - 2 C - 2 C - 2 C - 2 C - 2 C - 2 C - 2 C - 2 C - 2 C - 2 C - 2 C - 2 C - 2 C - 2 C - 2 C - 2 C - 2 C - 2 C - 2 C - 2 C - 2 C - 2 C - 2 C - 2 C - 2 C - 2 C - 2 C - 2 C - 2 C - 2 C - 2 C - 2 C - 2 C - 2 C - 2 C - 2 C - 2 C - 2 C - 2 C - 2 C - 2 C - 2 C - 2 C - 2 C - 2 C - 2 C - 2 C - 2 C - 2 C - 2 C - 2 C - 2 C - 2 C - 2 C - 2 C - 2 C - 2 C - 2 C - 2 C - 2 C - 2 C - 2 C - 2 C - 2 C - 2 C - 2 C - 2 C - 2 C - 2 C - 2 C - 2 C - 2 C - 2 C - 2 C - 2 C - 2 C - 2 C - 2 C - 2 C - 2 C - 2 C - 2 C - 2 C - 2 C - 2 C - 2 C - 2 C - 2 C - 2 C - 2 C - 2 C - 2 C - 2 C - 2 C - 2 C - 2 C - 2 C - 2 C - 2 C - 2 C - 2 C - 2 C - 2 C - 2 C - 2 C - 2 C -	Rural Addressing	105.27	327.00
A COMPANY AND A COMPANY	Anita Road BLACKBUTT - Rural Addressing	138.27	138.2
and the second secon	Gore St Murgon Kerb Ramps 19/20 Costs	1,355.72	1,355.72
	SafeSt Crawlord State School 19/20 Costs	774.45	774.45
OP.033822	Murgon Footpath Asphalt from Stage 1	847.93	847.93

OP.033857 OP.033930	Task Description	YTD Actuals	YTO	ACTUALS
	Subscriptions, Memberships, Registration	2,064.25	Commitments	2.064
	Burnett street - Flashing lights	6,540.30		6,540
OP.033932		5,637.47		5.637
	Koy Close MANYUNG - Rural Addressing	104.49		104
	Chinchilla Wondai Rd - Rural Addressing	106.06		106
	Burtons Lane Road Repairs	8,681,19		8,681
	Red Hill Road - Rural Addressing	105.27		0,001
	Greenwood Ck Rd - Rural Addressing			1.25.2
		105.27		105
	Edenvale Sth Rd - Rural Addressing			105
	Software License Subscription & Renewal	3,750.00 86.23		3,750
	D'Aguilar Hwy - Rural Addressing Spraypave Murgon Footpath Stage 1	8,400.00		86
				8,400
	Diggings Road - Rural Addressing	104.89		104
1. I.	Twin Bridges Pit - Recoveries	-29,592.00		29,592
	Old Esk rd - Tree removal	529.76		529
	Kingaroy Depot - Bore Installation	1,201.43		1,201
	Forest View Drive BROOKLANDS	38.11		36
	Susan Crescent PROSTON	38,13		36
1.3 L	Small Plant Replacement	8,550.27		8,550
	Diggings Road - Rural Addressing	104.25		104
	Rural Addressing - 248 Boat Mountain Roa	104.12		104
	Greens Rd - Rural Addressing	358.38		358
	Rural Addressing - Butler Drive PROSTON	104.01		104
OP.035089	Rural Addressing Ellesmere Road ELLESMER	104.15		104
OP.035105	Rural Addressing - Greenhills Drive	104.15		104
	Rural Addressing - Duffs Boundary Road	104.12		104
	Rural Addressing - Malar Crescent BOOIE	104.15		104
	Rural Addressing - Kimlin Street	104.01		104
	Rural Addressing - Tim Dwyer Road	104.26		104
	Beitzel Road-Rural Addressing	104.26		104
	2431 Kingaroy Cooyar Road BROOKLANDS Q	182.82		182
	the second se			106
				490
				75
1.8 - PS # 110 - 51	CONTRACTOR CONTRACTOR AND			39
	Rural Addressing- Wattle Camp Road	39,13		39
	Subtotal	1,077,990.75		1,077,990
	Orond Tabl	E 200 204 00	05 020 00	E 404 42
	Grand Total	5,309,394.86	95,039.90	5,404,434
OP.035375 OP.035389 OP.035413 OP.035435	Rural Addressing - Nanange Brooklands Ro Lanigan Road GLAN DEVON Rural Addressing Rural Addressing-Bunya Highway TINGOORA Rural Addressing- Wattle Camp Road	106,20 490,41 79,10 39,13 39,13	96,039.90	1,077,

9.0 Works for Queensland

The Works for Queensland total budget is \$4.5m. To-date, \$3.078m of actuals has been spent with a further committed cost of \$809k identified. Paperwork has now been submitted for the next payment milestone of \$1.8m.



SOUTH BURNETT REGIONAL COUNCIL GENERAL MEETING – AGENDA – WEDNESDAY 20 MAY 2020

	10055007 0055607 0055605 0055605		100666		1199001		100668		100659		100670 0005661 0005663 0005663 0005664 0005664 0005666 0005705 0005705 0005705 0005705 0005712 0005712 0005712 0005712 0005712 0005712		1/2005		100672		100673		100674 817200 817200		100675		
I Code Project Description	W403 - Murgen Saimting Pool W403 - Words/Lamming Pool Solar Ins W403 - Wonds/Samming Pool Fitat		M 403 - Kopy Soil Lab Duct Excercing		W 403 - Wendar Sporaground Grandets		W 403 - Krby Hertage Museum & VIC		W403 - During Hall Improvements		NALD3 - OR - COPYCIAT HAVANA FC WALCD - OR - COPYCIAT HAVANA FC WALCD - OR - COPYCIAT HAVANA FC WALCD - OR - WALCH FC WALCD - OR - MONTH FC WALCD - OR - MONTH FC WALCD - OR - WALCH FC WALCD - WALCH FC WALCD - OR - WALCH FC WALCD - OR - WALCH FC WALCD - OR - WALCH FC WALCD - WALCH FC WALCD - OR - WALCH FC WA		W403 - FP - Murgon CBD Footpath Repacem		W403 - DW - Brabare Street Drainage imp		W403 - Town Enty Signage		W403 - Memoral Park Soffail W403 - Apex Park Soffail		W 403 - Mademeet Tolet Upgrade		
		Date Total		Due Tess		Cub Total		2/a 746		Sin Total		Due Total		3u0 Total		0.8 Tou		Sun Total		0.0 795		the Tata	Grand Total
A STATE	64.226.00 0.00 0.00	07102719	070	82	000	80	000	88	650.00	100.001	000 000 000 000 000 000 000 000 000 00	12/CBFrds	000	80	000	0.00	de a	000	000	000	000	88	163,741,71
egunt 2015 Se	000	000	0.00	802	0.00	000	000	000	0.00	82	4,4,000,200 000 000 000 000 000 000 000 000	1111111	1,680.00	1,652.00	002	100	000	0:00	000	000	00.0	000	180,133.15
a 2105 molecular	222 272 272	6119	27.22	2.12	22.73	271	22.73	C C C	22.73	2.73	45.45 45.45 45.45 45.45 45.45 45.45 45.45 45.45 45.45 45.45 45.45 45.45 45.45 45.45 45.45 45.45 45.45 45.45 45.45 45.45 45.45 45.45 45.45 45.45 45.45 45.45 45.45 45.45 45.45 45.45 45.45 45.45 45.45 45.45 45.45 45.45 45.45 45.45 45.45 45.45 45.45 45.45 45.45 45.45 45.45 45.45 45.45 45.45 45.45 45.45 45.45 45.45 45.45 45.45 45.45 45.45 45.45 45.45 45.45 45.45 45.45 45.45 45.45 45.45 45.45 45.45 45.45 45.45 45.45 45.45 45.45 45.45 45.45 45.45 45.45 45.45 45.45 45.45 45.45 45.45 45.45 45.45 45.45 45.45 45.45 45.45 45.45 45.45 45.45 45.45 45.45 45.45 45.45 45.45 45.45 45.45 45.45 45.45 45.45 45.45 45.45 45.45 45.45 45.45 45.45 45.45 45.45 45.45 45.45 45.45 45.45 45.45 45.45 45.45 45.45 45.45 45.45 45.45 45.45 45.45 45.45 45.45 45.45 45.45 45.45 45.45 45.45 45.45 45.45 45.45 45.45 45.45 45.45 45.45 45.45 45.45 45.45 45.45 45.45 45.45 45.45 45.45 45.45 45.45 45.45 45.45 45.45 45.45 45.45 45.45 45.45 45.45 45.45 45.45 45.45 45.45 45.45 45.45 45.45 45.45 45.45 45.45 45.45 45.45 45.45 45.45 45.45 45.45 45.45 45.45 45.45 45.45 45.45 45.45 45.45 45.45 45.45 45.45 45.45 45.45 45.45 45.45 45.45 45.45 45.45 45.45 45.45 45.45 45.45 45.45 45.45 45.45 45.45 45.45 45.45 45.45 45.45 45.45 45.45 45.45 45.45 45.45 45.45 45.45 45.45 45.45 45.45 45.45 45.45 45.45 45.45 45.45 45.45 45.45 45.45 45.45 45.45 45.45 45.45 45.45 45.45 45.45 45.45 45.45 45.45 45.45 45.45 45.45 45.45 45.45 45.45 45.45 45.45 45.45 45.45 45.45 45.45 45.45 45.45 45.45 45.45 45.45 45.45 45.45 45.45 45.45 45.45 45.45 45.45 45.45 45.45 45.45 45.45 45.45 45.45 45.4545 45.45 45.45 45.45 45.45 45.45 45.45 45.45 45.45 45.45 45.45 45.45 45.45 45.45 45.45 45.45 45.45 45.45 45.45 45.45 45.45 45.45 45.45 45.45 45.45 45.45 45.45 45.45 45.45 45.45 45.45 45.45 45.45 45.45 45.45 45.45 45.45 45.45 45.45 45.45 45.45 45.45 45.45 45.45 45.45 45.45 45.45 45.45 45.45 45.45 45.45 45.45 45.45 45.45 45.45 45.45 45.45 45.4545 45.45 45.45 45.45 45.45 45.45 45.45 45.4545.45 45.45 45.45 45.4545.45 45.45 45.4545.45 45.45 45.45 45.4545.45 45.45 45.4545.45 45.45 45.4545.45 45.4545.455	30742718	4,722.78	4722.74	45.45	Je in	863.64	19 (9)	85.85 27.25	818	22.73	111	61,657,95
Closer 2013 No	000	117.12	14 075 00	00 540 PC	000	0.0	000	000	000	500	000 000 000 000 000 000 000 000 000 00	時間の公司	5.272.16	812428	2181	21.81	101,07	13,005.04	000	and .	01 775 22	27,244.10	407,084.20
ovmbes 2013 0	000	000	6,804.55	6'BCH 1/2	85	H C	070	68	0.00	68	000 000 000 000 000 000 000 000 000 00	296,691,43	16,010,04	1000%	10261	182.81	3,324.00	0011011	0000	11.95	00'0	800	323,163.39
accentar 2015	000	000	10,308.04	NO 100101	000	800	000	80	000	020	P 1/4/5 P 2/4/5 P 2/4 P	Distant	41,111,74	1010114	11,464.58	11,464.35	000	866	7,991.78	8/11/201	000	80	322,231.64
OTHE AMOUNT	800	000	10.230.00	00'02'09	00.0	000	000	990	648.00	64870	4.151.15 4.251.15 4.251.15 4.2000 0000 0000 0000 9.0000 9.0000 9.0000 9.0000 9.0000 9.0000 9.0000 9.0000 9.0000 9.0000 9.0000 9.0000 9.0000 9.0000 9.0000 9.0000 9.0000 9.0000 9.0000 9.0000 9.0000 9.0000 9.0000 9.0000 9.0000 9.0000 9.0000 9.0000 9.0000 9.0000 9.0000 9.0000 9.0000 9.0000 9.0000 9.0000 9.0000 9.0000 9.0000 9.0000 9.0000 9.0000 9.0000 9.0000 9.0000 9.0000 9.0000 9.0000 9.0000 9.0000 9.0000 9.0000 9.0000 9.0000 9.0000 9.0000 9.0000 9.0000 9.0000 9.0000 9.0000 9.0000 9.0000 9.0000 9.0000 9.0000 9.0000 9.0000 9.0000 9.0000 9.0000 9.0000 9.0000 9.0000 9.0000 9.0000 9.0000 9.0000 9.0000 9.0000 9.0000 9.0000 9.0000 9.0000 9.0000 9.0000 9.0000 9.0000 9.0000 9.0000 9.0000 9.0000 9.0000 9.0000 9.0000 9.0000 9.0000 9.0000 9.0000 9.0000 9.0000 9.0000 9.0000 9.0000 9.0000 9.0000 9.0000 9.0000 9.0000 9.0000 9.00000 9.00000 9.00000 9.00000 9.00000 9.00000000	0814251002	15,571.45	15,179,21	643.10	643.40	156.00	00'951	36,548,25	19,548.29	0.00	000	268,026.67
February 3625	000	000	5,054.76	5,054.75	000	000	000	808	000	000	01 (544,48 010) 000 000 000 000 000 000 000 000 00	10122.20	59'205'14	45.02.15	35,404.61	19.404.51	9,824.00	3,924.00	2,132.76	1.0274	000	000	283,046.94
Munich 2020	0000 0000	000	12,335,32	201021	000	80	5,270.00	1270.00	14,683.03	10 (89) 71	1,1,1,1,1,1,1,1,1,1,1,1,1,1,1,1,1,1,1,	B7155'91	61 102 651	61 MC (81)	189,135,78	109/1021	105,834,13	105,834,13	166,365.00	212,410 00	000	80	735,498.14
Applicates	0000	0.00	000	0.00	290.00	200.00	000	979	000	000	44.451.41 10.00 10.00 10.00 10.00 10.00 10.00 10.00 10.00 10.00 10.00 10.00 10.00 10.00 10.00 10.00 10.00 10.00 10.00 10.00 10.00 10.00 10.00 10.00 10.00 10.00 10.00 10.00 10.00 10.00 10.00 10.00 10.00 10.00 10.00 10.00 10.00 10.00 10.00 10.00 10.00 10.00 10.00 10.00 10.00 10.00 10.00 10.00 10.00 10.00 10.00 10.00 10.00 10.00 10.00 10.00 10.00 10.00 10.00 10.00 10.00 10.00 10.00 10.00 10.00 10.00 10.00 10.00 10.00 10.00 10.00 10.00 10.00 10.00 10.00 10.00 10.00 10.00 10.00 10.00 10.00 10.00 10.00 10.00 10.00 10.00 10.00 10.00 10.00 10.00 10.00 10.00 10.00 10.00 10.00 10.00 10.00 10.00 10.00 10.00 10.00 10.00 10.00 10.00 10.00 10.00 10.00 10.00 10.00 10.00 10.00 10.00 10.00 10.00 10.00 10.00 10.00 10.00 10.00 10.00 10.00 10.00 10.00 10.00 10.00 10.00 10.00 10.00 10.00 10.00 10.00 10.00 10.00 10.00 10.00 10.00 10.00 10.00 10.00 10.00 10.00 10.00 10.00 10.00 10.00 10.00 10.00 10.00 10.00 10.00 10.00 10.00 10.00 10.00 10.00 10.00 10.00 10.00 10.00 10.00 10.00 10.00 10.00 10.00 10.00 10.00 10.00 10.00 10.00 10.00 10.00 10.00 10.00 10.00 10.00 10.00 10.00 10.00 10.00 10.00 10.00 10.00 10.00 10.00 10.00 10.00 10.00 10.00 10.00 10.00 10.00 10.00 10.00 10.00 10.00 10.00 10.00 10.00 10.00 10.00 10.00 10.00 10.00 10.00 10.00 10.00 10.00 10.00 10.00 10.00 10.00 10.00 10.00 10.00 10.00 10.00 10.00 10.00 10.00 10.00 10.00 10.00 10.00 10.00 10.00 10.00 10.00 10.00 10.00 10.00 10.00 10.00 10.00 10.00 10.00 10.00 10.00 10.00 10.00 10.00 10.00 10.00 10.00 10.00 10.00 10.00 10.00 10.00 10.00 10.00 10.00 10.00 10.00 10.00 10.00 10.00 10.00 10.00 10.00 10.00 10.00 10.00 10.00 10.00 10.00 10.00 10.00 10.00 10.00 10.00 10.00 10.00 10.00 10.00 10.00 10.00 10.00 10.00 10.00 10.00 10.00 10.00 10.00 10.00 10.00 10.00 10.00 10.00 10.00 10.00 10.00 10.00	GE 554 DD	127,706.06	10102121	102,158,54	102,158,54	000	000	000	000	1,975,95	10110	300,714.46
Commitments	0.00 28,600 25 115,462.64	144,062,09	000	001	69,016.00	00'510'65	003	800	000	100	314.16 314.16 2000 2000 113,46000 113,46000 113,46000 2,727.27 2,727.27 0,000 0,000 0,000 0,000 0,000 0,000 0,000 0,000 0,000 0,000 0,000 0,000 0,000 0,000 0,000 0,000 0,000 0,000 0,000 0,000 0,000 0,000 0,000 0,000 0,000 0,000 0,000 0,000 0,000 0,000 0,000 0,000 0,000 0,000 0,000 0,000 0,000 0,000 0,000 0,000 0,000 0,000 0,000 0,000 0,000 0,000 0,000 0,000 0,000 0,000 0,000 0,000 0,000 0,000 0,000 0,000 0,000 0,000 0,000 0,000 0,000 0,000 0,000 0,000 0,000 0,000 0,000 0,000 0,000 0,000 0,000 0,000 0,000 0,000 0,000 0,000 0,000 0,000 0,000 0,000 0,000 0,000 0,000 0,000 0,000 0,000 0,000 0,000 0,000 0,000 0,000 0,000 0,000 0,000 0,000 0,000 0,000 0,000 0,000 0,000 0,000 0,000 0,000 0,000 0,000 0,000 0,000 0,000 0,000 0,000 0,000 0,000 0,000 0,000 0,000 0,000 0,000 0,000 0,000 0,000 0,000 0,000 0,000 0,000 0,000 0,000 0,000 0,000 0,000 0,000 0,000 0,000 0,000 0,000 0,000 0,000 0,000 0,000 0,000 0,000 0,000 0,000 0,000 0,000 0,000 0,000 0,000 0,000 0,000 0,000 0,000 0,000 0,000 0,000 0,000 0,000000	22,755.40	523,648.10	01499125	10,847.25	10,407.35	38,400.00	00'00'90	000	100	0010	88	868,700.07
to Data Actualia P	84,367,85 22,73 22,73	10(13)1	58,631.40	Se (1995	31273	212.73	5,292.73	11123	16,003.76	92'100'91	94.090.11 94.090.13 24.55 24.55 24.55 24.57 24.57 24.57 24.57 219.096 16 219.070.03 219.070.03 219.070.03 219.070.03 219.070.03 214.660.07 214.660.07 214.660.07 214.660.07 214.660.07 214.660.07 214.660.07 214.660.07 214.660.07 214.660.07 214.660.07 214.660.07 214.660.07 214.660.07 214.660.07 214.660.07 214.660.07 214.660.07 214.660.07 214.660.07 214.660.07 214.660.07 214.660.07 214.660.07 214.660.07 214.660.07 214.660.07 214.660.07 214.660.07 214.660.07 214.660.07 214.660.07 214.660.07 214.660.07 214.660.07 214.660.07 214.660.07 214.660.07 214.660.07 214.660.07 214.660.07 214.660.07 214.660.07 214.660.07 214.660.07 214.660.07 214.660.07 214.660.07 214.660.07 214.660.07 214.660.07 214.660.07 214.660.07 214.660.07 214.660.07 214.660.07 214.660.07 214.660.07 214.660.07 214.660.07 214.660.07 214.660.07 214.660.07 214.660.07 214.660.07 214.660.07 214.660.07 214.660.07 214.660.07 214.660.07 214.660.07 214.660.07 214.660.07 214.660.07 214.660.07 214.660.07 214.660.07 214.660.07 214.660.07 214.660.07 214.660.07 214.660.07 214.660.07 214.660.07 214.660.07 214.660.07 214.660.07 214.660.07 214.660.07 214.660.07 214.660.07 214.660.07 214.660.07 214.660.07 214.660.07 214.660.07 214.660.07 214.660.07 214.660.07 214.660.07 214.660.07 214.660.07 214.660.07 214.660.07 214.660.07 214.660.07 214.660.07 214.660.07 214.660.07 214.660.07 214.660.07 214.660.07 214.660.07 214.660.07 214.660.07 214.660.07 214.660.07 214.660.07 214.660.07 214.660.07 214.660.07 214.660.07 214.660.07 214.660.07 214.660.07 214.660.07 214.660.07 214.660.07 214.660.07 214.660.07 214.660.07 214.660.07 214.660.07 214.660.07 214.660.07 214.660.07 214.660.07 214.660.07 214.660.07 214.660.07 214.660.07 214.660.07 214.660.07 214.660.07 214.660.07 214.660.07 214.660.07 214.660.07 214.660.07 214.660.07 214.660.07 214.660.07 214.660.07 214.660.07 214.660.07 214.660.07 214.660.07 214.660.07 214.660.07 214.660.07 214.660.07 214.660.07 214.660.07 214.660.07 214.660.07 214.660.07 214.660.07 214.660.07214.660.07 214.660.07 214.660.07214.660.07 214.660.07214.660.07 214.	16102,408.1	12 212 745 24	12 19 17 19	339,065.86	339,246,46	12:501'055	12/301/161	214,096,62 70,730,49	264827.31	29,242,69	8006	3,078,103.25
reject Life to Date	19(19)	S.EIA.MB	58,831.40	58.831.40	312.73	112.12	5, 252, 73	112573	16,003.76	100'31	94,096.11 94,096.12 2,45 2,45 2,45 4,45 4,45 4,45 4,46 1,42,96,45 1,42,96,57 1,42,96,57 1,42,96,57 1,42,96,57 1,42,96,57 1,42,96,57 1,42,96,57 1,42,96,57 1,42,96,57 1,42,96,57 1,42,96,57 1,42,96,57 1,42,96,57 1,42,96,57 1,42,96,57 1,42,96,57 1,42,96,57 1,42,96,57 1,42,96,57 1,42,96,57 1,42,96,57 1,42,96,57 1,42,96,57 1,42,96,57 1,42,96,57 1,42,96,57 1,42,96,57 1,42,96,57 1,42,96,57 1,42,96,57 1,42,96,57 1,42,96,57 1,42,96,57 1,42,96,57 1,42,96,57 1,42,96,57 1,42,96,57 1,42,96,57 1,42,96,57 1,42,96,57 1,42,96,57 1,42,96,57 1,42,96,57 1,42,96,57 1,42,96,57 1,42,96,57 1,42,96,57 1,42,96,57 1,42,96,57 1,42,96,57 1,42,96,57 1,42,96,57 1,42,96,57 1,42,96,57 1,42,96,57 1,42,96,57 1,42,96,57 1,42,96,57 1,42,96,57 1,42,96,57 1,42,96,57 1,42,96,57 1,42,96,57 1,42,96,57 1,42,96,57 1,42,96,57 1,42,96,57 1,42,96,57 1,42,96,57 1,42,96,57 1,42,96,57 1,42,96,57 1,42,96,57 1,42,96,57 1,42,96,57 1,42,96,57 1,42,96,57 1,42,96,57 1,42,96,57 1,42,96,57 1,42,96,57 1,42,96,57 1,42,96,57 1,42,96,57 1,42,96,57 1,42,96,57 1,42,96,57 1,42,96,57 1,42,96,57 1,42,96,57 1,42,96,57 1,42,96,57 1,42,96,57 1,42,96,57 1,42,96,57 1,42,96,57 1,42,96,57 1,42,96,57 1,42,96,57 1,42,96,57 1,42,96,57 1,42,96,57 1,42,96,57 1,42,96,57 1,42,96,57 1,42,96,57 1,42,96,57 1,42,96,57 1,42,96,57 1,42,96,57 1,42,96,57 1,42,96,57 1,42,96,57 1,42,96,57 1,42,96,57 1,42,96,57 1,42,96,57 1,42,96,57 1,42,96,57 1,42,96,57 1,42,96,57 1,42,96,57 1,42,96,57 1,42,96,57 1,42,96,57 1,42,96,57 1,42,96,57 1,42,96,57 1,42,96,57 1,42,96,57 1,42,96,57 1,42,96,57 1,42,96,57 1,42,96,57 1,42,96,57 1,42,96,57 1,42,96,57 1,42,96,57 1,42,96,57 1,42,96,57 1,42,96,57 1,42,96,57 1,42,96,57 1,42,96,57 1,42,96,57 1,42,96,57 1,42,96,57 1,42,96,57 1,42,96,57 1,42,96,57 1,42,96,57 1,42,96,57 1,42,96,57 1,42,96,57 1,42,96,57 1,42,96,57 1,42,96,57 1,42,96,57 1,42,96,57 1,42,96,57 1,42,96,57 1,42,96,57 1,42,96,57 1,42,96,57 1,42,96,57 1,42,96,57 1,42,96,57 1,42,96,57 1,42,96,57 1,42,96,57 1,42,96,57 1,42,96,57 1,42,96,57 1,42,96,57 1,42,96,57 1,42,96,57 1,42,96,571,42,57 1,42,57,57 1,42,57 1,42,5	1919210201	442,746.24	12.746.24	339,065.86	99 590 6CC	193,105.71	121001186	214,056,62 70,730.49	LE CENTRE	69 292 62	92426	3,078,103.25



7.3 Sundry Debtors Write-Off

Document Information

ECM ID	2686054
Author	Manager Finance
Endorsed By	General Manager Finance and Corporate
Date	11 May 2020

Précis

Debtor Accounts that have been outstanding for more than six (6) years or have been assessed as uncollectable after all efforts and avenues to collect have been exhausted.

Summary

Listing of Council's outstanding debtors identified as uncollectable.

Officer's Recommendation

That Council approve the write-off of the outstanding debtor accounts that have been assessed as uncollectable totalling \$158,740.78 as follows:-

Module	Amount
Sundry Debtors	35,423.16
Trade Waste	1,010.00
Property by Law Enforcement	3,407.29
Infringements	118,900.33
	\$158,740.78

Financial and Resource Implications

Bad debts to be written-off against the provision for doubtful debts

Link to Corporate/Operational Plan

EXC1.1 Ensure Council's financial management planning is based on realistic, sustainable, equitable policies and practices.

Communication/Consultation (Internal/External)

The Finance section of Council has undertaken various avenues in conjunction with relevant Directorate Staff to collect the outstanding sundry debtor accounts. Several attempts to reach the identified debtors were made by forwarding collection letters and issuing statements of account, however, these collection efforts were unsuccessful.

The Senior Executive Team was informed regarding the proposed write-off and the corresponding basis for assessment of collectability were discussed.

Legal Implications (Statutory Basis, Legal Risks)

The assessment of collectability is based on Australian Accounting Standards Board AASB 9.

Statute of limitations is 6 years as per Limitations of Actions 1974 (Qld).

Policy/Local Law/Delegation Implications

The proposed write-off adheres to the Sundry Debtors Management Policy.

Asset Management Implications

Not applicable.

Report

Sundry Debtors

A number of historically aged sundry debtors have been assessed as uncollectable after all efforts of collection have been exhausted.

As per the provision in the Sundry Debtors Management Policy, debts that are over twelve (12) months old with no payment plans in place and assessed as uncollectable shall be considered to be bad debts.

Write-Off Recommendation:

The uncollectable sundry debts recommended for immediate write-off amount to **\$35,423.16** related to the following responsibility codes:

Responsibility Code	Details	Amount
Animals	Penalty Infringement Notices May 2015	454.00
Cattle Sales Fees	Dipping Fees from various locations	3,793.35
Economic Development	SB Rewards Registrations 2016	1,870.00
Environment & Waste	Various Waste Disposal charges	11,115.93
Hall Hire	Hall Hire fees	204.00
Hospital	Hospital Room rental fees	5,265.02
NRM	Public Convenience cleaning charges	295.28
Planning Community	Light Token charges	43.20
Property	Shop Rental	335.31
Planning & Land Management	Registration & Inspection fees	788.00
Slashing	Overgrown Property slashing fees	4,430.90
Soil Lab	Soil Lab Private Works	5,508.17
Mayor Community Events	SB Mayoral Charity Ball Tickets 2014	1,320.00
		35,423.16

Trade Waste

The Trade Waste Module captures Councils fees for Septic tank waste and Grease Trap Waste Removal. Council has a current outstanding balance in Trade Waste of \$32,958.04, majority of which sits in 90 days overdue.

Finance are currently working with the Water and Wastewater department to investigate these outstanding balances.

Write-Off Recommendation:

We have identified a number of charges which were raised to businesses which have now changed hands. These charges are valued at **\$1,010** and are recommended for immediate write-off.

Property by Law Enforcement

The Property by Law Enforcement Module covers charges raised by law enforcement. For South Burnett 99% of this module is made up of charges relating to Overgrown Allotment administration and contractor charges.

Council's current process is to notify the property owner if their property becomes overgrown giving them the opportunity to address the issue themselves. If the issue is not addressed within the given timeframe, then Council correct the environmental issue and on-charge the costs to the property owner.

Council's outstanding balance in this module is currently \$27,535.54 which sits in 90 days overdue. Majority of these charges have been sent to R&R however due to the low value of each individual fee R&R have suggested closing the accounts with them as it would cost us more to recover than the debt we would receive if recovered.

At this stage no decision has been made in relation to debts sitting with R&R however the below recommendations have been made by Finance.

Write-Off Recommendation:

We are recommending an immediate write-off of **\$3,407.29**. This includes \$514.50 of fees relating to properties that have been sold and original owners cannot be contacted and \$2,892.79 being unrecoverable as the company has been liquidated and we will not recover any funds.

Infringements

Council's infringement module captures charges that are raised as fines. The current balance is made up of the following aged outstanding amounts, majority of which relates to animal fines:

Days Overdue	Amount
Current	1,465.00
< 30 Days	3,402.00
< 60 Days	2,795.00
< 90 Days	4,541.00
Over 90 Days	108,960.33
	121,163.33

Upon review it has been identified that a large portion of this balance has previously been registered with SPER for debt collection. Amounts that have not been sent to SPER are now outside of the time frame to be registered with SPER.

Write-Off Recommendation:

In accordance with Council's new Infringement Procedure, stating all debts are written-off Council's Income Statement at the time they are submitted to SPER, it is our recommendation that the full amount of outstanding infringements that have previously been registered with SPER be written-off against the provision. This will get Council back to a position where the only debts we have outstanding in our infringements module are those debts that Council are actively chasing.

The full amount of outstanding infringements that have been previously registered with SPER and therefore recommended for immediate write-off is **\$118,900.33**.

Total Write-Off Recommendation:

Module	Amount
Sundry Debtors	35,423.16
Trade Waste	1,010.00
Property by Law Enforcement	3,407.29
Infringements	118,900.33
	\$158,740.78

7.4 Disposal of Assets Policy Review - May 2020

Document Information

ECM ID2686026AuthorStrategic Procurement CoordinatorEndorsed
ByGeneral Manager Finance and CorporateDate11 May 2020

Précis

Section 104 of the *Local Government Act 2009* (Act) requires that Council must have suitable financial management systems, which have regard to the sound contracting principles when entering in to a contract for the disposal of assets. As par to this system, the attached Disposal of Assets Policy has been reviewed and prepared for Council consideration.

Summary

The Disposal of Assets Policy aims to provide the framework for:

- the effective and efficient disposal of Council owned current, non-current and portable and attractive assets;
- to ensure the process is open and transparent; and
- is carried out in compliance with the Local Government Regulation 2012 Chapter 6 Part 3 Default Contracting Procedures and the Local Government Act 2009 Chapter 4, Section 104 (3) Sound Contracting Principles.

Officer's Recommendation

That South Burnett Regional Council adopts the draft Disposal of Assets Policy as outlined in the attachment to this report.

Financial and Resource Implications

Part of ongoing operations and annual budgets for the best use of financial resources and the disposal of assets surplus to requirement or otherwise redundant.

Link to Corporate/Operational Plan

EXC1 Effective financial management: Ensure Council's financial management planning is based on realistic, sustainable, equitable policies and practices.

EXC2 Effective corporate management: Deliver governance that provides sound organisational management and complies with relevant legislation; appropriately resource the organisation to delivery Council's strategic objectives; and deliver corporate business solutions that meet corporate and customer needs.

Communication/Consultation (Internal/External)

The Disposal of Assets Policy was reviewed by the Asset Management Steering Group, which comprises of Asset Owners and relevant financial employees with operational financial influence.

Legal Implications (Statutory Basis, Legal Risks)

Compliance with the Local Government Act 2009 and the Local Government Regulation 2012.

Policy/Local Law/Delegation Implications

Delegations are in place to assist in the implementation of the objectives of the Disposal of Assets Policy.

Asset Management Implications

Council is committed to ensuring that its disposal of asset processes are carried out in accordance with the relevant probity and accountability obligations and in accordance with the prescribed legislative framework to meet all of its statutory obligations. This policy has applied considerations for the processes involved with the disposal of assets including the costs of storage, the type and value of the assets to be disposed of and the appropriate disposal method.

Report

Assets that are no longer needed by Council should be disposed of promptly. The disposal must achieve best value for money so that Council obtains the best possible return for the asset it sells. In addition to price, the disposal must include consideration of Council's social, economic and environmental objectives stated in its Corporate Plan.

The policy establishes appropriate guidelines for the disposal of all Council owned assets considered to be surplus to requirement or otherwise redundant. This policy specifically excludes the sale of land for arrears of rates and charges or sale of services or the sale of any item detailed on Council's register of Fees and charges and any of Council's commercial operations (e.g. Visitor Information Centres, Tourist Parks).



POLICY CATEGORY-NUMBER: Statutory-008 POLICY OWNER: Finance

> ECM ID: MINUTE NUMBER: ADOPTED:

Disposal of Assets Policy

Table of Contents

1.	POLICY STATEMENT1
2.	SCOPE 1
3.	POLICY OBJECTIVES
4.	BACKGROUND AND/OR PRINCIPLES
5.	GENERAL INFORMATION
6.	DEFINITIONS
7.	LEGISLATIVE REFERENCE
8.	RELATED POLICIES/PROCEDURES
9.	NEXT REVIEW
10.	VERSION CONTROL

1. POLICY STATEMENT

Section 104 of the Local Government Act 2009 ('Act') requires that the financial management systems of South Burnett Regional Council ('Council') have regard to the sound contracting principles when entering into a contract for the disposal of assets. Council is committed to the open, transparent and systematic disposal of Council's assets. All Council disposals must be carried out in compliance with the Local Government Regulation 2012 ('Regulation').

2. SCOPE

This policy aims to provide a framework for the effective and efficient disposal of Council owned current, non-current assets and portable and attractive assets, and to ensure the process is open and transparent and complies with Council's responsibilities under legislation and regulations, and complies with Council's policies and procedures. This policy applies to all of Council and its business units.

This policy specifically excludes the sale of land for arrears of rates and charges or sale of services or the sale of any item detailed in Council's Register of Fees and Charges, and any of Council's commercial operations (eg. Visitor Information Centres, Tourist Parks).

This policy applies to Council employees and contractors in the disposal of all current and noncurrent assets and items surplus to council requirements.

3. POLICY OBJECTIVES

The objective of this policy is to establish appropriate guidelines for the disposal of assets owned or controlled by Council that are surplus to requirement or otherwise redundant. The guidelines are to provide unambiguous and transparent direction for the disposal of assets to:

- a) Promote fair and effective competition to the greatest possible extent;
- b) Consider any potential benefit to the community;
- c) Consider any impact on the environment
- d) Achieve best value for money; and
- e) Ensure the same accountability for disposal of assets as that of purchasing assets.

4. BACKGROUND AND/OR PRINCIPLES

Council is committed to ensuring that its disposal of assets is carried out in accordance

Disposal of Assets Policy

Page 1 of 8

with the relevant probity and accountability obligations in accordance with the prescribed legislative framework, and to meet all of its statutory obligations.

All Council disposal of assets must comply with the five (5) Sound Contracting Principles detailed in the *Local Government Act 2009 Chapter 4, Section 104 (3).* These Principles are:

- a) Value for money;
- b) Open and effective competition;
- c) Development of competitive local business and industry;
- d) Environmental protection; and
- e) Ethical behaviour and fair dealing.

5. GENERAL INFORMATION

5.1. Recommendation to Dispose – Non Current Assets

Prior to the disposal of Council assets or materials surplus to requirements or scrap, approval must be sought from the Chief Executive Officer or the Chief Executive Officers' delegate as listed in the delegations register. Common criteria for determining that goods may be suitable for disposal include:

- a) No longer required;
- b) Unserviceable or beyond economic repair;
- c) Technologically obsolete;
- d) Operationally inefficient;
- e) Contains any environmentally sensitive or hazardous materials;
- f) Surplus to current or immediately foreseeable needs; and
- g) Part of an asset replacement program.

In deciding and recommending an asset for disposal, employees and contractors should consider the needs of other departments, sections or units. This could take the form of a notice communicating surplus assets.

5.2. Disposal Method & Asset Value Considerations of Valuable Non-Current Assets

5.2.1. Valuable Non-Current Asset limit

In accordance with Section 224 of the Regulation a valuable non-current asset is land or another non-current asset that has an apparent value that is equal to or more than the following limits:

- a) Land no limit;
- b) Plant & equipment \$5,000;
- c) For another type of non-current asset \$10,000.

5.2.2. Non-Current Asset Disposal Guidelines

As required by Section 227 of the Regulation, Council cannot enter into a contract for the disposal of valuable non-current assets unless it first invites written tenders for the contract in accordance with Section 228 of the Regulation or offers the asset for sale by auction.

The accepted means of disposal as per Section 227 and Section 236 of the Regulation may include, but is not limited to:

- a) Public auction;
- b) Public tenders;
- c) Can be sold in any way as long as the sale price is more than the highest bid received at a previous tender or auction. In this instance, the asset must have been the subject of an earlier tender/auction process;
- d) Trade-in;
 - e) Disposal to another government agency; or
 - f) Disposal to a community organisation.

Disposal of Assets Policy

Page 2 of 8

5.2.3. Exceptions for valuable Non-Current Asset Contracts

Section 236 of the Regulation provides for the following exemptions to Section 227:

- a) The valuable non-current asset:
 - (i) was previously offered for sale by tender or auction but was not sold; and
 - (ii) is sold for more than the highest tender or auction bid that was received.
- b) The valuable non-current asset is disposed of to:
 - (i) a government agency; or
 - (ii) a community organisation.
- c) For the disposal of land or an interest in land:
 - (i) the land will not be rateable land after the disposal; or
 - the land is disposed of to a person whose restored enjoyment of the land is consistent with Aboriginal tradition or Island custom; or
 - (iii) the disposal is for the purpose of renewing the lease of land to the existing tenant of the land; or
 - the land is disposed of to a person who owns adjoining land in accordance with the criteria set out in Section 236 (1)(c)(iv) of the Regulation; or
 - all or some consideration for the disposal is consideration other than money and the criteria set out in Section 236(1)(c)(v) of the Regulation is met; or
 - (vi) the disposal is for the purpose of a lease for a telecommunication tower; or
 - (vii) the disposal is of an interest in land that is used as an airport or for related purposes and the criteria set out in Section 236(1)(c)(vii) of the Regulation is met.
- For the disposal of a valuable non-current asset, other than land, by way of a trade-in for the supply of goods or services:
 - the supply is, or is to be, made under *Part 3* of the Regulation; Default Contracting Procedures; and
 - (ii) the disposal is, or is to be, part of the contract for the supply.
- e) the Minister exempts Council from complying with Section 227 of the Regulation.

Exemptions (a) through (d) require a Council resolution prior to disposal of the asset.

All exemptions relating to the disposal of land or an interest in land except for b), c)ii) and e) require value of the consideration to be equal to, or more than, the market value of the land or the interest in land, including the market value of any improvements on the land.

A written report about the market value of the land or an interest in land from a valuer registered under the *Valuers Registration Act 1992* who is not an employee of Council is evidence of the market value of the land or the interest in land.

Where the disposal is being undertaken in conjunction with the purchase of a replacement asset, the disposal may be treated as a trade-in rather than as a separate contract provided the purchase is undertaken as a properly tendered or quoted purchase contract.

5.2.4. Assets (excluding land) with a carrying value below the carrying asset limit (Ex GST)

The relevant department employee or contractor is responsible for determining the appropriate method for the disposal of assets with a carrying value less than the valuable asset limit. The method used for the disposal will maximise the return to Council

5.2.5. Assets (including land) with a carrying value above the carrying asset limit (Ex GST)

For assets with a carrying value of \$5,000 or greater, the disposal method is determined by the relevant employee or contractor on a case by case basis considering:

Disposal of Assets Policy

Page 3 of 8

- a) Market forces and impact on return from the sale of the asset;
- b) The purchase price, lifecycle maintenance costs and remaining useful life to maximise where possible the return on investment of the asset;
- c) The strategic worth of the asset and its long term benefit to the community;
- d) Community need for the asset and alternative resources; and
- e) How the funds received from the disposal of the asset are to be allocated.

5.2.6. Disposal of Council Real Estate

Before any real estate is disposed of, it is necessary to obtain council approval to proceed with the disposal. The proposed disposal must be by resolution of Council after consideration of a report that covers the reasons for recommending the disposal of real estate.

Any real estate offered for disposal shall be first assessed by a Registered Real Estate Valuer. The valuation provided shall be the reserve price for the property. The only exception shall be where the price for land has been fixed based on development costs and profit margins.

5.3. Other Assets – Current Assets and Portable and Attractive Assets

5.3.1. Costs of Storage

For items other than valuable non-current assets, Council employees and contractors should take into consideration the direct and indirect costs of storing items until disposal occurs prior to making the decision to place items in storage. These costs include:

- a) Storage costs Council aims to minimise items held in storage that are no longer required for business purposes. This contributes to an overall shortage of storage space, which may result in additional paid storage space being sourced.
- b) Obsolescence some items can become out of date very quickly if left in storage resulting in any benefit from eventual disposal being lost.
- c) Deterioration some items will deteriorate if left in storage, particularly if the storage location is not completely secure from weather.
- d) Internal resources items that are stored will require Council staff to manage, move and eventually dispose of them. The value of stored items should be considered in the context of the internal resources required to manage them.

5.3.2. Public Auctions

The preferred method of disposal is by public auction.

If a public auction is held, all disposals that are offered for sale must follow an open and transparent process and be advertised in local media and on Council's website,

5.3.3. Online Auctions and Tenders

Online auctions and tenders may be utilised as disposal methods.

If online auctions or tenders are held, all disposals that are offered for sale must follow an open and transparent process and be advertised on Council's website.

5.3.4. Scrap Items

Items which are deemed no longer useable and unlikely to provide a positive return or be of Interest to a local non-for-profit community organisation may be disposed of as scrap by:

- Selling the scrap items through a Council-controlled recycling outlet located at the kingaroy waste facility;
- b) Sold or offered to an entity that deals in scrap items; or
- Sold to an individual or non-for-profit community organisation based on the most current scrap value

Disposal of Assets Policy

Page 4 of 8

5.3.5. Donations to a Not-for-Profit Community Organisation

Expressions of interest will be invited from local not-for-profit community organisations for the donation of assets. Details of items currently available for donation will be advertised on Council's website and local print newspaper.

Assets can only be donated to a community organisation if that organisation can:

- Affirm in writing that they are an entity that carries on activities for a public purpose or their primary object is not directed at making a profit;
- b) Provide written acknowledgement of receipt of the asset;
- Acknowledge Council will not be responsible for any repair or maintenance of the asset;
 Acknowledge all copyright or licensed content has been removed (eg. Computer software); and
- e) Take responsibility for the timely removal of the asset and any associated costs that arise from the assets removal.

5.4. Disposal of Electrical Equipment

The Chief Executive Officer or delegate must ensure that the disposal of any electrical equipment must comply with all relevant conditions detailed in the *Electrical Safety Regulation* 2013 prior to disposal of the assets.

5.5. Local Preference

Council will give local industry a fair and reasonable opportunity to tender for disposal of assets. Any disposal of assets will be in line with the five (5) Sound Contracting Principles, particularly taking into account the development of competitive local business and industry. This will be assessed on a case by case basis and the weighting will be expressed as a percentage and reflects the relative importance of each criterion.

Council will make a decision to dispose of assets to a business/organisation/person within the region offering a lower price margin, using the following guideline for acceptable price variances:

- 10% for assets under \$50,000
- 5% for assets over \$50,000 up to \$200,000.

Local preference is not solely a price benefit, it is an assessable measurement that can be utilised in recognition of the physical presence of the business/organisation/person within the Council area, as well as demonstrated and/or actual accompanying social and economic benefits that this provides to council, such as:

- · Creation of new and/or maintenance of existing local employment;
- · Opportunities;
- To assist businesses to remain competitive;
- · Support economic growth within the local area;
- Returning value-added benefits to Council and its community from local transactions.

A local business, organisation or person is one that:

- · Is owned and operated by persons who are residents of the council area and pay rates;
- Is a registered business or individual that has a principle place of business within the council area;
- Has a place of business within the council area which solely or primarily employs persons who are residents or ratepayers of the council area;
- Is an organisation within the council area;
- · Is a resident or ratepayer within the council area.

Disposal of Assets Policy

Page 5 of 8

5.6. Lost or stolen Council property

Section 370a of the Regulation contains recording and notification requirements where Council has experienced the loss of an asset.

Where Council becomes aware that property is damaged or missing, it must record details of the loss by completing a Damaged Lost or Stolen Property Report.

If the loss of an asset has a total value of more than \$1,000 or is a reportable loss, Council must notify the Minister and Auditor-General within 6 months of becoming aware of the loss. For money, notification must occur if the loss is more than \$500.

For a loss resulting from the commission of an offence under the Criminal Code or another Act, Council must immediately notify the police.

For a loss resulting in fraud or corruption, Council must also immediately notify the Crime and Corruption Commission.

Where required, the employee or contractor responsible for the items that may have been stolen must notify the police.

The Finance Department must be notified immediately and will notify the Auditor-General and Council's Insurance provider where required.

Where the property has been damaged by a member of the public and the following conditions are satisfied:

- a) The cost of replacement is more than \$1,000;
- b) The damage is considered to be the result of a negligent or deliberate act; and
- c) A person or entity has been identified as responsible.

If determined by the Chief Executive Officer or the Chief Executive Officers' delegate there is considered to be a reasonable chance that recovery actions would result in a positive financial outcome to Council, Council will pursue recovery of costs.

5.7. Documentation and Declarations

All disposals must be documented, whether sold or scrapped, and authorised by the Chief Executive Officer or the Chief Executive Officers delegate.

The relevant department employee or contractor is to ensure:

- a) The disposal methodology is fully documented and all documentation is filed in Council's electronic documentation management system;
- b) Any conflict of interest real, perceived or otherwise, in relation to the chosen means of disposal or with the parties involved in the disposal process should be declared and registered;
- c) If required, a conflict of interest management plan is completed and plan actions are adhered to.
- d) Council asset registers and GIS are updated
- e) Council insurance register are updated

5.8. Caretaker Period

Council must not make a major policy decision during the caretaker period prior to an election unless exceptional circumstances exist. This includes entering into any contract, the value of which is greater than \$200,000.00 (ex GST) or 1% of the Council's net rate and utility charges as stated in the financial statements of its annual report, whichever is the greater.

If Council does enter into a Contract that exceeds these amounts and the transaction does not constitute exceptional circumstances, they may be liable for legal proceedings and /or compensation to the other party of the contract who has acted in good faith. The contract would be considered to be an invalid policy decision.

Disposal of Assets Policy

Page 6 of 8

6. DEFINITIONS

Act means Local Government Act 2009

Carrying Value relates to the carrying financial value of an asset as determined in the policy statement

Assets comprises of property, plant and equipment, stock and scrap

Asset disposal means a process where Council divests itself of an asset in a systematic and authorised manner as directed by this policy

Best Value means Obtaining the best possible return for the goods it sells in financial, social, economic and environmental terms

Employee or Contractor means an employee or contractor of South Burnett Regional Council

Ex GST means Excluding goods and services tax

Not for Profit Organisation means is an organisation that uses its surplus of the revenue to further achieve the organisations objectives rather than income

Obsolescence means the process of becoming obsolete or outdated and no longer used

Redundant means no longer needed

Regulation means Local Government Regulation 2012

7. LEGISLATIVE REFERENCE

Local Government Act 2009 Local Government Regulation 2012

8. RELATED POLICIES/PROCEDURES

Asset Management Policy 2019 Procurement Policy Employee Conflict of Interest Policy Employee Conflict of Interest Procedure Employee Code of Conduct Councillor Code of Conduct

9. NEXT REVIEW

December 2021

Disposal of Assets Policy

Page 7 of 8

10. VERSION CONTROL

Version	Revision Description	Approval Date
1	Disposal of Assets Policy	23 February 2011
2	Review of Policy	February 2020

Mark Pitt PSM CHIEF EXECUTIVE OFFICER

Date:

Disposal of Assets Policy

Page 8 of 8

7.5 Minutes of the Audit Advisory Committee Meeting held on Thursday 27 February 2020

Document Information

ECM ID 2686085

Author Manager Social & Corporate Performance

Endorsed

By General Manager Finance & Corporate

Date 7 May 2020

Précis

Minutes of the Audit Advisory Committee Meeting held on Thursday, 27 February 2020.

Summary

Providing a copy of the Minutes of the Audit Advisory Committee Meeting held at the South Burnett Regional Council Chambers on Thursday, 27 February 2020.

Officer's Recommendation

That Council receive the attached minutes of the Audit Advisory Committee Meeting held on Thursday, 27 February 2020.

Financial and Resource Implications

Section 210 Audit Committee Composition

In accordance with the requirements of *Section 210* of the *Local Government Regulation 2012*, South Burnett Regional Council has established an Audit Advisory Committee (the Committee) comprising of three (3) voting members.

As stated in the Audit Advisory Committee Terms of Reference Policy, Council has appointed two (2) Councillors as members, one (1) of whom has been appointed as the Audit Advisory Committee Chairperson.

The other member of the Committee is external and independent to Council. The independent member has been appointed based on personal qualities and skills, and is expected to possess significant financial experience and expertise.

There is financial implication of engaging an independent member. Council currently pays the independent member a remuneration of \$400 for each meeting attended by the member.

Link to Corporate/Operational Plan

EXC1.1 - Ensure Council's financial management planning is based on realistic, sustainable, equitable policies and practices

EXC2.1 - Deliver governance that provides sound organisational management and complies with relevant legislation

EXC2.2 - Appropriately resource the organisation to deliver Council's strategic objectives

Communication/Consultation (Internal/External)

The Committee liaises on a regular basis with the Senior Management and Executive leadership, Council's external auditor, Queensland Audit Office and the fraud/corruption/risk management coordinator in carrying out its responsibilities.

Legal Implications (Statutory Basis, Legal Risks)

Local Government Regulation 2012

section 211 Audit Committee meetings

The audit committee of a local government must -

- (a) meet at least twice each financial year; and
- (b) review each of the following matters
 - (i) the internal audit plan for the internal audit for the current financial year;
 - (ii) the internal audit progress report for the internal audit for the preceding financial year including the recommendations in the report and the actions to which the recommendations relate;
 - (iii) a draft of the local government's financial statements for the preceding financial year before the statements are certified and given to the auditor-general under section 212;
 - (iv) the auditor-general's audit report and auditor-general's observation report about the local government's financial statements for the preceding financial year; and

(c) as soon as practicable after a meeting of the committee, give the local government a written report about the matters reviewed at the meeting and the committee's recommendations about the matters.

To meet the requirements of *Section 105* of the *Local Government Act 2009* regarding the establishment of an Audit Advisory Committee ('Committee'), Council has formulated a Committee and a Committee Terms of Reference policies. The Audit Advisory Committee Policy provides a framework in which the Committee would operate.

The Audit Advisory Committee Terms of Reference Policy specifies the role, responsibilities and authority of the Committee, sets out the specific responsibilities delegated by Council to the Committee and details the manner in which the Committee will operate.

The main purpose of the Committee is to provide advisory services to Council in the effective performance of its responsibilities related to internal audit and risk management as prescribed under the *Local Government Act 2009*, the *Local Government Regulation 2012* and other relevant legislation, standards and requirements.

The Committee has an oversight function and therefore exercises a monitoring and assessment role.

Policy/Local Law/Delegation Implications

Audit Advisory Committee Policy Audit Advisory Committee Terms of Reference Internal Audit Policy Internal Audit Terms of Reference Risk Management Policy Risk Management Committee Terms of Reference

Asset Management Implications

It is the responsibility of the Committee to review and endorse the scoping document prior to the commencement of the annual valuation process of Council's assets.

It is also the Committee's responsibility to review and endorse the results of asset valuation reports prior to approval by Council, after considering the assumptions that was used in preparing the valuation reports.

Report

The South Burnett Regional Council's Audit Advisory Committee met on Thursday 27 February 2020 and considered a number of items. The minutes of the meeting are provided for Council consideration.



Minutes (Unconfirmed)

Of the

Audit Advisory Committee

Held in Committee Meeting Room South Burnett Regional Council Office, Kingaroy

Thursday 27 February 2020

Commenced at 9.34am

South Burnett Regional Council Audit Advisory Committee Minutes ORDER OF BUSINESS:

Minutes of the meeting of the South Burnett Regional Council Audit Advisory Committee, held in the South Burnett Regional Council Chambers, Glendon Street, Kingaroy on Thursday 27 February 2020 at 9.30am.

1.0 Attendance

Committee Voting Members:

Mayor Keith Campbell, Chairperson Cr Ros Heit, Portfolio Councillor Finance, ICT & Human Resources

Via Teleconference Melissa Schroffel – Independent Voting Member

Committee Non-voting Members:

Mark Pitt PSM (Chief Executive Officer) Susan Jarvis (General Manager, Finance & Corporate) Peter O'May (General Manager, Community) Carolyn Knudsen (Manager, Social & Corporate Performance) Celina Branch (Manager, Finance)

Permanent Invited Attendees:

Jillian Richards (Audit Partner, KPMG)

Via Teleconference: Michael Claydon (Senior Manager, Queensland Audit Office)

Invited Attendees:

Maxine Evans (Coordinator, Finance)

2.0 Welcome

Mayor Keith Campbell declared the meeting open and welcomed all attendees.

3.0 Apologies

Aaron Meehan (General Manager Infrastructure)

Permanent Invited Attendees:

John Crook (Senior Manager, Queensland Audit Office) Lachlan Malcolm (Assistant Manager, KPMG)

4.0 Declaration of Interest

Nil

5.0 Deputation/Petitions

Nil

- 6.0 Confirmation of Minutes
 - 6.1. Minutes of the Audit Advisory Committee Meeting held on Tuesday 3 October 2019 Committee Resolution 2020/01

Moved:	Keith Campbell
Seconded:	Cr Ros Heit

That the unconfirmed minutes of the Audit Advisory Committee meeting held on Thursday 3 October 2020 as recorded be confirmed.

Carried 3/0

FOR VOTE - Committee Voting Members voted unanimously

7.0 Governance Reports

- 7.1. Internal Audit
 - 7.1.1. Summary and Status on Implementation of IA Recommendations for 27 February 2020

Committee Resolution 2020/02

Moved: Melissa Schroffel Seconded: Cr Ros Heit

That the Audit Advisory Committee 'receives' the Internal Audit Summary and Status on Implementation of Internal Audit Recommendations for 27 February 2020.

Carried 3/0 FOR VOTE – Committee Voting Members voted unanimously

7.2. Internal Audit Reports

Nil

7.3. Quarterly Leave Liability Report & EB Agreement

CEO provided a verbal update on Council's EB Agreement

Committee Resolution 2020/03

Moved: Cr Ros Heit Seconded: Melissa Schroffel

That the Audit Advisory Committee 'receives' the Quarterly Leave Liability Report as at 31 January 2020.

Carried 3/0 FOR VOTE – Committee Voting Members voted unanimously

7.4. Corporate Risk

7.4.1. Registers & Treatment Plans 2019/2020

Committee Resolution 2020/04

Moved: Cr Ros Heit Seconded: Melissa Schroffel

That the Audit Advisory Committee 'receives' the Corporate Risk Registers & Treatment Plans 2019/2020 – 6-monthly Update.

Carried 3/0

FOR VOTE – Committee Voting Members voted unanimously

7.5. Finance

7.5.1. December 2019 Quarterly Investment Portfolio Report

Committee Resolution 2020/05

Moved: Cr Ros Heit Melissa Schroffel Seconded:

That the Audit Advisory Committee 'receives' the December 2019 Quarterly Investment Portfolio Report and notes the amendments to the report:

- "Ending investment balance" is as at 31 December 2019.
- "Percentage to Portfolio", for Queensland Treasury/CBA General Operating Account, to remove the decimal.

Carried 3/0

FOR VOTE - Committee Voting Members voted unanimously

7.6. KPMG and Queensland Audit Office Update

Audit Advisory Committee Briefing Paper 7.6.1.

Committee Resolution 2020/06

Moved: Melissa Schroffel Seconded: Cr Ros Heit

That the Audit Advisory Committee 'receives' the KPMG and Queensland Audit Office -- South Burnett Regional Council Audit Advisory Committee Briefing Paper.

Carried 3/0

FOR VOTE - Committee Voting Members voted unanimously

2020 External Audit Plan 7.6.2.

Committee Resolution 2020/07

Moved: Cr Ros Heit Seconded: Melissa Schroffel

That the Audit Advisory Committee 'receives' the Queensland Audit Office --South Burnett Regional Council 2020 External Audit Plan. The committee notes an amendment to the 2020 External Audit Plan to amend the date for the commencement of Caretaker Period being 22 February 2020.

Carried 3/0

FOR VOTE - Committee Voting Members voted unanimously

General Business\Issues of Significance 8.0

8.1. Proposed Meeting Dates for 2020/2021

Committee Resolution 2020/08

Melissa Schroffel Moved: Seconded: Cr Ros Heit

That the Audit Advisory Committee 'accepts' the dates as listed for the Audit Advisory Committee meetings for 2019/2020:

- Thursday 3 September 2020 at 9.30am
- October 2020 at 9.30am date to be confirmed

- Thursday 25 February 2021 at 9.30am
- Thursday 27 May 2021 at 9.30am

Carried 3/0 FOR VOTE – Committee Voting Members voted unanimously

9.0 Meeting Closure

Meeting closed at 10.20am

7.6 Recommending the Date, Time and Location for the Special Budget Meeting Of Council

Document Information

IR No 2684519 Author Coordinator Executive Services Endorsed

By Chief Executive Officer

Date 20 May 2020

Précis

This report is to recommend the date, time and location for the Special Budget Meeting of Council.

Summary

Council's Annual Budget is required to be adopted in accordance with the *Local Government Act* 2009 and the *Local Government Regulation 2012*, therefore it is necessary for Council to confirm the date, time and location of the Special Budget Meeting to ensure compliance.

Officer's Recommendation

That the Special Budget Meeting of Council be held on Wednesday 1 July 2020 in the Warren Truss Chamber, Glendon Street Kingaroy, commencing at 9.00am.

Financial and Resource Implications

Advertising costs for meeting notification.

Link to Corporate/Operational Plan

EC1 An informed and engaged community

Communication/Consultation (Internal/External)

Council advertises the dates, times and location of Council Meetings to enable the community to attend.

Legal Implications (Statutory Basis, Legal Risks)

Pursuant to Section 170 of the Local Government Regulation 2012 - Adoption and amendment of budget

- (1) A local government must adopt its budget for a financial year-
 - (a) after 31 May in the year before the financial year; but
 - (b) before—

- (i) 1 August in the financial year; or
- (ii) a later day decided by the Minister.
- (2) If the budget does not comply with section 169 when it is adopted, the adoption of the budget is of no effect.
- (3) The local government may, by resolution, amend the budget for a financial year at any time before the end of the financial year.
- (4) If the budget does not comply with the following when it is amended, the amendment of the budget is of no effect—
 - (a) section 169;
 - (b) the local government's decision about the rates and charges to be levied for the financial year made at the budget meeting for the financial year.

Note - A local government may only decide the rates and charges to be levied for a financial year at the budget meeting for the financial year. See the Act, section 94(2).

Policy/Local Law/Delegation Implications

No direct policy/local law/delegation implications arise from this report.

Asset Management Implications

No direct asset management implications arise from this report.

7.7 Media Relations Policy

Document Information

ECM ID2686132AuthorCoordinator Executive ServicesEndorsed
ByChief Executive OfficerDate29 April 2020

Précis

Adoption of the Media Relations Policy.

Summary

The *Local Government Act 2009* provides a regulatory framework for the adoption and enforcement of a Media Relations Policy.

Council's policies are regularly reviewed to deliver transparent, effective processes and good governance of, and by, local government.

Officer's Recommendation

That South Burnett Regional Council adopt the draft Media Relations Policy as outlined in the attachment to this report.

Financial and Resource Implications

No change to financial or resource implications arise from this report.

Link to Corporate/Operational Plan

EXC2.1 - Deliver governance that provides sound organisational management and complies with relevant legislation.

Communication/Consultation (Internal/External)

Internal consultation was undertaken with the Senior Management Team. The revised policies were circulated providing a reasonable time for review and feedback. Nil feedback provided. The final revised policy has been attached to the agenda.

Legal Implications (Statutory Basis, Legal Risks)

The *Local Government Act 2009* provides a regulatory framework for the adoption and enforcement of the Media Relations Policy.

Policy/Local Law/Delegation Implications

Policy implications in general have been considered and addressed. No local law/delegation implications arise from this report.

Asset Management Implications

No direct asset management implications arise from this report.

Report

The *Local Government Act 2009* provides a regulatory framework for the adoption and enforcement of a Media Relations Policy.

Council's policies are regularly reviewed to deliver transparent, effective processes and good governance of, and by, local government.

The policies demonstrate Council's commitment to the local government principles contained in the *Local Government Act 2009*:

- transparent and effective processes, and decision-making in the public interest; and
- sustainable development and management of assets and infrastructure, and delivery of effective services; and
- democratic representation, social inclusion and meaningful community engagement; and
- good governance of, and by, local government; and
- ethical and legal behaviour of Councillors and local government employees.



POLICY CATEGORY-NUMBER: Strategic-001 POLICY OWNER: Executive Services

> ECM ID: 2681182 MINUTE NUMBER: ADOPTED:

Media Relations Policy

Table of Contents

1.	POLICY STATEMENT	
2.	SCOPE	
3.	POLICY OBJECTIVES	
4.	BACKGROUND AND/OR PRINCIPLES	
5.	GENERAL INFORMATION	
6.	DEFINITIONS	
7.	LEGISLATIVE REFERENCE	5
8.	RELATED POLICIES/PROCEDURES	1
9.	NEXT REVIEW	1
10.	VERSION CONTROL	ĺ.

1. POLICY STATEMENT

This policy outlines the principles, protocols and methods for managing communication to ensure consistent, factual information is provided to the community through the media.

2. SCOPE

The policy applies to all areas of Council: Councillors, employees, consultants and contractors engaged by the Council and all media outlets.

3. POLICY OBJECTIVES

To ensure Council's stakeholders – ratepayers, residents, business and industry, community organisations and visitors – are properly informed through the media of Council activities, decisions and the delivery of services and facilities. This policy also ensures that Council maintains its corporate integrity by delivering clear messages that are consistent with Council's strategic direction and operational intent.

4. BACKGROUND AND/OR PRINCIPLES

Media relations is an important tool for effective communication and promotion of Council's activities, decisions, initiatives, services and facilities. It is critical to ensure residents are accurately and factually informed about these matters. To achieve this and facilitate organisational transparency and accountability, it is essential that Council has a media relations policy that ensures an effective flow of information to the community with unified and considered messages.

5. GENERAL INFORMATION

5.1. Organisational Media Relations

5.1.1. Preparing and Releasing Media Statements

Organisational media relations are coordinated by Council's Executive Services (through the Communications Officer). Executive Services (through the Communications Officer) are responsible for overseeing information provided to the media on Council decisions, activities, services and facilities. Council media relations are proactive and aim to inform and foster public confidence in the organisation. Activities include the production of media releases and the management of media enquiries.

Media Relations Policy

Page 1 of 3

5.1.1.1. Official Council Spokesperson

The Mayor is the official spokesperson for all Council responses or media interviews of organisational or regional significance. On a case by case basis, the Mayor may delegate to a Councillor to speak on behalf of Council.

Executive Services (through the Communications Officer) will field all enquiries. The Chief Executive Officer may authorise other Council officers to engage with the media on operational matters.

5.1.1.2. Media Release Preparation

All media releases will be managed and distributed through Executive Services (through the Communications Officer) with content provided by the relevant Branch.

The Mayor and Councillors (through the Mayor) may request a media release be prepared by Executive Services (through the Communications Officer).

5.1.1.3. Approval Process

The Chief Executive Officer or delegated officer must approve all Council media releases.

5.2. Responding to Media Enquiries

All media enquiries are to be directed to Executive Services (through the Communications Officer) in the first instance. Executive Services (through the Communications Officer), in consultation with the relevant General Manager or delegated officer, will co-ordinate a response in accordance with Council's Media Relations Flowchart, consulting with the relevant Councillor, where appropriate.

The Mayor is Council's official spokesperson however on occasions where the Mayor is unavailable the following general guidelines will be used by the Chief Executive Officer in allocating responsibility:

- Where the matter relates to a portfolio, the Chief Executive Officer may ask the Portfolio Councillor to respond; or
- If the matter has a specialised or technical component, the Chief Executive Officer may respond or delegate the responsibility to a senior officer.

It is preferred Council provide a written response to specific questions. All written responses shall be co-ordinated by Executive Services (through the Communications Officer) and must be approved by the relevant General Manager or the Chief Executive Officer as appropriate.

In all cases, where comment is made to the media, the spokesperson is required to notify the Chief Executive Officer and Executive Services (through the Communications Officer) of the nature of their comments.

5.3. Councillors and the Media

For awareness, Councillors prior to initiating contact with or responding to the media on their own behalf are required to notify the Mayor of their undertaking. Through the Mayor, with the approval of the Chief Executive Officer, background information or assistance may be requested by a Councillor from Executive Services (through the Communications Officer).

6. DEFINITIONS

Media relations: refer to the use of the media to communicate corporate messages about Council. This includes preparation and distribution of media releases, media statements, media interviews and conferences or briefings, media launches and features.

Media: refers to television, radio, print and social media journalists, photographers and camera operators, including representatives from trade and specialist publications and internet news services.

Media Relations Policy

Page 2 of 3

Media releases: are designed to be sent to the media in order to encourage them to develop articles on a topic. A media release is written in order to highlight an important event, program, or piece of information by Council that succinctly describes *who, what, where, when, why and how* of the story. Media releases are intended to promote the interests of Council and assist Council to meet the principles of Local Government.

7. LEGISLATIVE REFERENCE

Local Government Act 2009

8. RELATED POLICIES/PROCEDURES

Media Relations Flowchart Social Media Procedure Community Engagement Policy Community Engagement Procedure

9. NEXT REVIEW

June 2022

10. VERSION CONTROL

Version	Revision Description	Approval Date
1	Adoption of Policy	9 December 2009
2	Policy Revision	21 November 2012
3	Policy Revision	16 November 2016
4	Policy Revision	13 June 2018
5	Policy Revision	Anticipated 29 April 2020

Mark Pitt PSM CHIEF EXECUTIVE OFFICER

Date:

Media Relations Policy

Page 3 of 3

7.8 Corporate and Community Plan Review

Document Information

ECM ID 2686134

Author Chief Executive Officer

Date 12 May 2020

Précis

Corporate and Community Plan Review

Summary

On 14 December 2011 Council adopted the South Burnett Community Plan 2032 – "Working together - for our future".

The plan was developed in line with legislative requirements at the time however Councils are no longer legislatively required to develop or maintain a Community Plan as part of Operational and Strategic Planning.

Whilst the plan does not specifically link to Council's current strategic planning suite, Council still uses the plan as a reference.

On 21 March 2018 Council adopted the Corporate Plan 2018/19 to 2022/23. The Corporate Plan outlines Council's goals and strategies providing Council with the direction for the next five (5) financial years.

It is now timely to review both plans.

Officer's Recommendation

That a review of Council's Corporate and Community Plans be undertaken in the 2021/2022 financial year.

Financial and Resource Implications

Any review of these two corporate documents will need to be considered in both the operational plan and budget for the 2021/2022 financial year.

Link to Corporate/Operational Plan

Corporate Plan 2018/19 to 2022/23 review.

Communication/Consultation (Internal/External)

A public engagement and communications strategy will be developed.

Legal Implications (Statutory Basis, Legal Risks)

A Corporate Plan is a legislative requirement under the *Local Government Act 2009* and the Local *Government Regulation 2012*, and details the strategic direction for the Council over a five year period.

Policy/Local Law/Delegation Implications

The Corporate Plan will be implemented annually through the Council's Operational Plans and Budgets, with detail specific, necessary actions and their associated costs, to meet the current and future needs of the community.

Asset Management Implications

Not applicable

Report

Council will report on the implementation and performance of short and long term objectives through quarterly reporting. Furthermore, Council will conduct statutory annual reviews of the Corporate Plan's performance and report the results in the South Burnett Regional Council Annual Report. Outcomes of the strategic reviews will assist with ongoing development of South Burnett Regional Council's Annual Budgets and Operational Plans.

South Burnett Regional Council will look to take the opportunity to review the Community plan and the through the plan deliver on a commitment to securing a prosperous, sustainable and resilient future for the region.

Achieving on a community vision will require a united effort and Council wishes to invite the whole community to work with us towards bringing our vision to life. The plan will inform all Council's strategic planning documents, including the Corporate Plan, the Annual Operational Plan and the Budget. The plan will be seen to be a living document, designed to change to reflect community changes throughout the life of the plan.

7.9 Appointment of Directors to the Board of Directors of South Burnett Community Hospital Foundation Limited (SBCHF)

Document Information

IR No	2686133	
		_

Author Chief Executive Officer

Date 12 May 2020

Précis

Appointment of Directors to the Board of Directors of South Burnett Community Hospital Foundation Limited

Summary

Council the sole member of the company resolved at a Meeting on 17 April 2019 to

"The Company modify its Constitution by deleting clause 4.1 (2) and inserting:

The Council shall appoint 9 directors, 1 of whom must be an employee of the Council."

Nominations were called for the Director Positions.

Officer's Recommendation

That Council appoint the following people to the Board of the South Burnett Community Hospital Foundation:

- Mr Wayne Kratzmann
- Mrs Danita Potter
- Ms Sheena Lindholm
- Ms Helen Roth
- Mrs Karyn Bjelke-Petersen
- Mrs Kirstie Schumacher

Financial and Resource Implications

Board members act in a voluntary capacity

Link to Corporate/Operational Plan

EC3: An active, safe and healthy community

Communication/Consultation (Internal/External)

The call for nominations were advertised extensively commencing on 10 January 2020.

Legal Implications (Statutory Basis, Legal Risks)

Board members to act in accordance with the Company constitution

Policy/Local Law/Delegation Implications

Board members to act in accordance with the Company constitution

Asset Management Implications

Council will retain ownership and maintenance responsibility for the Hospital Building and Grounds.

Report

Nominations were called for the Director positions on the Board of Directors of South Burnett Community Hospital Foundation Limited in accordance with the company's Constitution.

The Foundation is renewing its board to continue to concentrate on its charitable activities and through these the support for the Lady Bjelke-Petersen Community Hospital

Prospective nominees completed the "Call for Nominations Document" which detailed Director Qualifications, responsibilities and the general skill matrix sought.

Nominees also complete the Nomination Form and the ACNC Responsible Entity Declaration form as well as suppling a covering letter addressing the skills matrix and a comprehensive CV detailing their suitability, qualifications and experience relevant to the role of Director.

8. Portfolio - Roads & Drainage

8.1 Roads & Drainage Portfolio Report

Document Information

Author Cr Gavin Jones

Date 15 May 2020

Précis

Roads & Drainage Portfolio Report

Summary

Cr Jones presented his Roads & Drainage Portfolio Report to Council.

Officer's Recommendation

That Cr Jones's Roads & Drainage Portfolio Report to Council be received.

8.2 Alford Street Carpark

Document Information

ECM ID2685915AuthorManager Infrastructure PlanningEndorsed
ByGeneral Manager InfrastructureDate11 May 2020

Précis

Council to endorse the layout of the Alford Street Carpark in Kingaroy, based on community feedback received.

Summary

This project will include car parking, disabled parking, caravan or trailer parking, provision for electric vehicle charge stations, dump point and associated landscaping. The project need was identified during community consultation sessions undertaken as part of the Kingaroy Town Revitalisation project.

Officer's Recommendation

That Council adopts the design for Alford Street carpark as below;



Financial and Resource Implications

There are no additional implications as the funding for the project has been provided as part of the second quarter budget revision for this financial year. Due to the timing of this project, it is likely that the works will need to be carried over into the 2020/2021 financial year for delivery.

Link to Corporate/Operational Plan

INF1 – Infrastructure that meets our communities needs

GO3.1 – Promote and support the development of the South Burnett as a premier tourist destination

EC3.2 – Enhance community culture through the support of initiatives and the provision of community facilities

Communication/Consultation (Internal/External)

Community consultation of the proposed layout was undertaken over a period from 14th to the 28th of February 2020. Council received eight (8) written responses across 14 topics including;

- Accessibility issues;
- Caravan parking;
- Cost;
- Design improvement suggestions;
- Exit point on Haly Street;
- Fence to rail trail;
- Side entry Commonwealth Bank; and
- Tre Planting.

Further development and design changes have been made based on the feedback received.

In March 2018, community consultation sessions with staff, public, business owners and business traders regarding the Kingaroy Town Revitalisation Project identified the desire for caravan access and trailer parking facilities around the CBD as well as a desire to upgrade of existing carpark. This was workshopped and communicated with the Council in May 2018.

Legal Implications (Statutory Basis, Legal Risks)

N/A

Policy/Local Law/Delegation Implications

N/A

Asset Management Implications

The rehabilitation of the carpark and the provision of associated infrastructure will form part of the programmed maintenance cycle for Council in maintaining a level of service to the wider community. This asset will be utilised by tourists, local business owners and staff as well as the general community.

Report

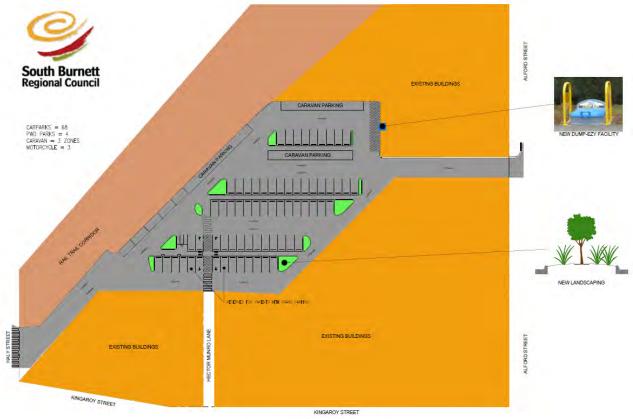
The Alford Street carpark is currently in a poor condition with the pavement and seal failing. The proposed project will include a new traffic configuration, designated people with disability and pram bays, rehabilitation of the pavement, provision for electric vehicle charge stations, recreational

vehicle and trailer parking bays, caravan dumping point and associated landscaping of the carpark to enable a visually pleasing, practical and convenient facility.

It is envisaged that there will be greater use of the facility by the community and tourists along with future sustainability in design with the installation of caravan bays as well as electric vehicle charge stations, making it more attractive to both the travelling public and the future development of this emerging industry.

An alternate layout that incorporated angle parking at 45 degrees was drafted for consideration. This layout provided greater base of manoeuvring vehicles entering and exiting bays, however due to their alignment, they occupy additional area resulting in the loss of 25 bays, due to the impact of this loss of bays, the original layout has been advanced for recommendation and project delivery.

Attachments



1. Updated design for Alford Street Carpark

SOUTH BURNETT REGIONAL COUNCIL BANK CARPARK UPGRADE

8.3 Bridge Renewal Program

Document Information

ECM ID	2685923
Author	Manager Infrastructure Planning
Endorsed By	General Manager Infrastructure
Date	8 May 2020

Précis

Council to submit K.T. Peters Bridge and Home Creek Loop Road Bridge into Round Five of the Bridge Renewal Program.

Summary

Recently completed Level Two (2) and Level Three (3) bridge reports have identified that K.T Peters Bridge (located on River Road, Kingaroy) and Home Creek Loop Road Bridge have sustained significant decay and require remediation. Round Five of the Bridge Renewal Program is an opportune time to submit application, as it is a 50/50 federally funded scheme.

Officer's Recommendation

That Council submit K.T. Peters Bridge and Home Creek Loop Road Bridge for Round Five of the Bridge Renewal Program.

Financial and Resource Implications

If funding application is successful, Council will only be required to contribute 50% of the total cost of works, under the funding agreement criteria. Council would need to undertake a budget review if the application was successful.

Link to Corporate/Operational Plan

INF1 – Infrastructure that meets our communities needs

Communication/Consultation (Internal/External)

Communication with the community was undertaken in August of 2019 regarding the closure of Home Creek Loop Road Bridge to ensure the continued safety of the public. Consultation was also carried out during a Council briefing in late 2019.

Legal Implications (Statutory Basis, Legal Risks)

N/A

Policy/Local Law/Delegation Implications

N/A

Asset Management Implications

The new guard rail at K.T. Peters Bridge and the new Floodway located at Home Creek Loop Road will form part of Councils asset register and their conditions assessments will be reclassified.

Report

Recently completed Level Two (2) and Level Three (3) bridge reports have identified that K.T Peters Bridge (located on River Road, Kingaroy) and Home Creek Loop Road Bridge have sustained significant decay and require remediation. Round Five of the Bridge Renewal Program is an opportune time to submit application, as it is a 50/50 federally funded scheme.

K.T. Peters Bridge:

Level 2 reports on the structure indicate that the existing guard rail requires repair, as well as other minor maintenance repairs in the structure. These works have been valued at approximately \$80,000.

Home Creek Loop Road Bridge:

Level 2 reports on the structure indicate that the existing bridge is in disrepair and at present, is currently closed to the public. Due to low traffic volumes along this road, it is recommended by Council officers to demolish this bridge and replace with a low level floodway. These works have been valued at approximately \$100,000.

It is noted, that to replace this existing timber bridge with a modern equivalent would be in excess of \$150,000 providing a level of service in excess of the remainder of the road. Council Officers see the construction of a floodway to be low risk to the public.

Council Officers seek endorsement from the Council to submit these two bridges into the Bridge Renewals Program, noting that applications for this round of funding close May 29, 2020.

Attachments

- 1. Map of Home Creek Loop Bridge
- 2. Map of KT Peters Bridge





9. Portfolio - Community, Arts, Heritage and Sport & Recreation

9.1 Community, Arts, Heritage, Sport and Recreation Portfolio Report

Document Information

ECM ID	2685687
Author	Cr Danita Potter

Date 15 May 2020

Précis

Community, Arts, Heritage, Sport and Recreation Portfolio Report

Summary

Cr Potter presented her Community, Arts, Heritage, Sport and Recreation Portfolio Report to Council.

Officer's Recommendation

That Cr Potter's Community, Arts, Heritage, Sport and Recreation Portfolio Report to Council be received.

- 10. Portfolio Rural Services, Natural Resource Management, Planning, Compliance Services
- 10.1 Rural Services, Natural Resource Management, Planning and Compliance Services Portfolio Report

Document Information

- ECM ID 2685680
- Author Cr Scott Henschen

Date 15 May 2020

Précis

Rural Services, Natural Resource Management, Planning and Compliance Services Portfolio Report

Summary

Cr Henschen presented his Rural Services, Natural Resource Management, Planning and Compliance Services Portfolio Report to Council.

Officer's Recommendation

That Cr Henschen's Rural Services, Natural Resource Management, Planning and Compliance Services Portfolio Report to Council be received.

11. Portfolio – Local Disaster Management, Water & Wastewater, Waste

11.1 Local Disaster Management, Water, Waste Water and Waste Management Portfolio Report

Document Information

- ECM ID 2685670
- Author Cr Roz Frohloff

Date 15 May 2020

Précis

Local Disaster Management, Water, Waste Water and Waste Management Portfolio Report

Summary

Cr Frohloff presented her Local Disaster Management, Water, Waste Water and Waste Management Portfolio Report

Officer's Recommendation

That Cr Frohloff's Local Disaster Management, Water, Waste Water and Waste Management Portfolio Report to Council be received.

- 12. Portfolio Rural Resilience, Parks & Gardens, Property & Facility Management, Indigenous Affairs
- 12.1 Rural Resilience, Parks & Gardens, Property & Facility Management and Indigenous Affairs Portfolio Report

Document Information

- ECM ID 2685684
- Author Cr Kathy Duff
- Date 15 May 2020

Précis

Rural Resilience, Parks & Gardens, Property & Facility Management and Indigenous Affairs Portfolio Report

Summary

Cr Duff presented her Rural Resilience, Parks & Gardens, Property & Facility Management and Indigenous Affairs Portfolio Report to Council.

Officer's Recommendation

That Cr Duff's Rural Resilience, Parks & Gardens, Property & Facility Management and Indigenous Affairs Portfolio Report to Council be received.

13. Portfolio – Economic Development – (Industry, Agriculture, Water Security, Tourism)

13.1 Economic Development Portfolio Report

Document Information

- ECM ID 2685685
- Author Cr Kirstie Schumacher

Date 15 May 2020

Précis

Economic Development Portfolio Report

Summary

Cr Schumacher presented her Economic Development Portfolio Report to Council.

Officer's Recommendation

That Cr Schumacher's Economic Development Portfolio Report to Council be received.

13.2 South Burnett Tourism Advisory Committee February 2020 Minutes

Document Information

IR No	2686190
Author	Senior Economic Development Officer
Endorsed By	Chief Executive Officer

Date 12 May 2020

Précis

Minutes from the South Burnett Tourism Advisory Committee meeting held on 10 February 2020.

Summary

Providing a copy of the minutes from the South Burnett Tourism Advisory Committee meeting held on 10 February 2020.

Officer's Recommendation

That Council receive the minutes of the South Burnett Tourism Advisory Committee's meeting held on 10 February 2020.

Financial and Resource Implications

Advisory Committee supported by Economic Development staff through secretarial support to Committee.

Link to Corporate/Operational Plan

GO3 The South Burnett is a recognised tourism destination

Communication/Consultation (Internal/External)

Action outcome from meeting of South Burnett Tourism Advisory Committee.

Legal Implications (Statutory Basis, Legal Risks)

Nil

Policy/Local Law/Delegation Implications

South Burnett Tourism Advisory Committee Terms of Reference.

Asset Management Implications

Nil

Report

A meeting of the South Burnett Tourism Advisory Committee was held on 10 February, 2020.

It is recommended that South Burnett Regional Council receive minutes for information.

								Minutes
					South	Burnett Touris	South Burnett Tourism Advisory Committee	nmitte
Date:	10 February 2020	2020 Time:	ē.	2.30 pm				
Venue:	South Burnet	South Burnett Regional Council Co	orporate	ncil Corporate Room - Glendon Street, Kingaroy				
Present:	Cr Danita Pot	tter (Chair), Damien M	Martoo (Cr Danita Potter (Chair), Damien Martoo (KCCI), Allan Walters (MBDA) and Gloria Kirkness (NaTDA), Mayor Keith Campbell (SBRC)	Gloria Kirkness ((NaTDA), Mayor K	(eith Campbell (SBR	()
Observers:	Mark Pitt (CEO)	0)						
Apologies:	Cr Gavin Jon	es (Deputy Chair) Cra	aig Tun	Cr Gavin Jones (Deputy Chair) Craig Tunley (SBRC), Julie Foley (SBRC)				
Meeting Opened:	2.43 pm							
Welcome:	Chair, Cr Dar for their time.	iita Potter welcomed Cr Potter acknowled	all Com Iged Firs	Chair, Cr Danita Potter welcomed all Committee members to the South Burnett Tourism Advisory Committee meeting, thanking members for their time. Cr Potter acknowledged First Nations people, the Wakka Wakka.	ett Tourism Advi .a.	sory Committee n	reeting, thanking me	mbers
Conflict of Interest:	я							
Agenda Item	ltem			Summary		Action	Responsibility	Due Date
Minutes of Previous and Special Meetings		Minutes from the previous m the Committee by the Chair. Moved Cr Danita Potter Seco without change	meeting ir.	Minutes from the previous meeting held on 25 November 2019 were presented to the Committee by the Chair. Moved Cr Danita Potter Seconded Allan Walters that the minutes be accepted without change	presented to accepted			
	The C Indust Presid	The Chair welcomed new S Industry (KCCI) President D President Rob Fitz-Herbert.	SBTAC Damien	The Chair welcomed new SBTAC member, Kingaroy Chamber of Commerce and Industry (KCCI) President Damien Martoo, who has replaced former KCCI President Rob Fitz-Herbert.	mmerce and (CCI			

	Sou	South Burnett Tourism Advisory Committee	SIT Advisory Cor	nmittee
	Gloria queried whether Damien's public relations company is a conflict of interest for him on this committee?			
	Arrangements for Damien to undertake relevant governance training, including declaration of potential conflicts of interest with Council's Manager Social and Corporate Performance will be scheduled for a time prior to the next meeting.	Arrange Training	Economic Development	
	The CEO updated the committee about the Partnership Agreement between South Burnett Regional Council and Visit South Burnett which has been finalised and signed following Council's December meeting.			
	There are five 'meet & greets' throughout the region for Visit South Burnett to update the region's tourism industry on opportunities, marketing potential and membership opportunities of VSB Inc.			
	There are three more events yet to be held in Nanango, Murgon and Wondai.			
	The official launch of Visit South Burnett will be held at the Nanango RSL in Tara's Hall from 6.00pm on Tuesday 25 th February 2020. Bookings are required.			
General Business	1. Summer Campaign Update			
	The Chair acknowledged the Let's Go summer campaign interim report provided by Council's Senior Economic Development Officer, Craig Tunley for the period December 2019 – January 2020 which was attached to the meeting agenda for the Committee's information.			
Attendance	Jason Kinsella (VSB) entered the meeting			

2

There was discussion around Discover South Burnett statistics, reaches and followers. Mark advised that the Economic Development team develop a quarterly report with all of this information available. The September 2019 quarter was accepted by Council at its January 2020 meeting and would be distributed to the public.	
Damien recommended that the longer length videos be uploaded to Facebook as viewers are more likely to get hooked, which gains more traction with advertisers.	
Allan provided feedback from the Yellowbelly Fishing Competition held at Boondooma Dam on the 7-9 February, advising there were over 800 competitors, a large participation from western Queensland.	
2. Branding and Logos	
The CEO included branding and logos on the agenda to have discussion around branding going forward. Visit South Burnett have used 'older' logos during their promotion of meet and greet activity.	
The CEO confirmed that Council quietly launched their new website last month, which has a great new search function.	
Jason advised committee members that the swirl branding was an initiative of the South Burnett Wine Industry Association and South Burnett Tourism prior to Council amalgamations. A combined grant application to seek funding to get a logo, branding and a style guide created was successful and the three components, Taste, Discover and Uncork the Magic were created.	
Following amalgamation. Jason met with incoming Mayor David Carter regarding	

use of the swirl in branding their new SBRC logo. South Burnett Wine and Tourism industries were keen for the swirl to be used wherever Council liked, the more it is used the more value it gets.		
It was discussed that there are multiple brands being used. To action this, we bring all of the groups together for consistent branding.		
<u>Action:</u>		
The CEO will get all stakeholders together first, discussing branding moving forward, to get a consistent theme going forward.		
Gloria commented that the approval process for logo use was slow following recent grant funding approval they received from Council for Australia Day activity, which made promoting timelines for their event too short.		
Draft 2020 Marketing Plan		
The CEO advised that there was no other feedback on the draft 2020 Marketing A Plan, so the amended 2020 Marketing Plan will go to Council.	Amended 2020 Marketing Plan report to SBRC March meeting	Economic Development

4

Schedule of Meetings	The CEO proposed to the group that there be no April meeting because of Council elections on 28 March, 2020.
	Cr Potter proposed that the next meeting be scheduled for 3pm on Monday 27 April, 2020.
	Meetings to continue being held in the South Burnett Regional Council Committee Meeting Room, Kingaroy
Close and Thanks	Close and Thanks The Chair thanked everyone for their time and closed the meeting at 3.47pm

Future meetings: Schedule of 2020 Meetings to be discussed.

S

14. Consideration of Notices of Motion

No Report.

- 15. Information Section
- 15.1 List of Correspondence Pending Completion of Assessment Report

Document Information

ECM ID 2682938

Author Executive Assistant

Endorsed

By Chief Executive Officer

Date 27 April 2020

Précis

List of Correspondence Pending Completion of Assessment Report

Summary

Reports pending completion of assessment

Officer's Recommendation

That the List of Correspondence Pending Completion of Assessment Report be received.

Report

2682783 - Request for Extension of Approval - Material Change pf Use (Retirement Village) at 95 Markwell Street Kingaroy - Lot 4 RP178596 - MCU20/0004

2682784 - Request for Extension of Approval - Reconfiguration of a Lot (1 Lot into 4 Lots) at 45-53 Logan Street Kingaroy - Lot 5 RP909634 - RAL17/0006.01

2684468 - Request to Change Approval - Food and Drink Outlet & Function Centre - Lot 12 RP28694 - 88 Brooklands Pimpimbudgee South Road Maidenwell - MCU18/0015

2684876 - Material change of use application for Bird Processing Plant (Intensive Animal Industry High Impact Industry) at 72 Mylett Lane Bullcamp - Lot 277 FY567 - MCU20/0006

2684877 - Material change of use application for Caretaker's Accommodation at Silverleaf Road Silverleaf - Lot 1 RP28464 - MCU20/0005

15.2 Delegated Authority Report

Document Information

Author Executive Services

Date 12 May 2020

Précis

Reports signed by the Chief Executive Officer under Delegated Authority

Summary

This report comprises a listing of any reports that have been approved by Delegated Authority.

Officer's Recommendation

That the Delegated Authority Report be received.

Report

ECM ID	DESCRIPTION AND LOCATION	APPROVAL DATE
	Application for a Negotiated decision notice for Material Change of Use at Cornish Street Kingaroy - Lot 7 CP864840 - MCU19/0016	

16. Confidential Section

16.1 Technology One

Document Information

- ECM ID 2686470
- Author Chief Executive Officer

Date 12 May 2020

Reason for Confidentiality

This report is **CONFIDENTIAL** in accordance with Section 275(1)(h) of the Local Government Regulation 2012, which permits the meeting to be closed to the public for business relating to the following:

 (h) other business for which a public discussion would be likely to prejudice the interests of the local government or someone else, or enable a person to gain a financial advantage

16.2 Insurance Claim

Document Information

ECM ID 2687116

Author General Manager Finance and Corporate

Endorsed By Chief Executive Officer

Date 15 May 2020

Reason for Confidentiality

This report is **CONFIDENTIAL** in accordance with Section 275(1)(f) of the Local Government Regulation 2012, which permits the meeting to be closed to the public for business relating to the following:

(f) starting or defending legal proceedings involving it