

## **Agenda**

## of the

# **General Meeting**

## Held in the Warren Truss Chamber 45 Glendon Street Kingaroy

on Wednesday, 15 February 2017

Commencing at 9.00 am

**Chief Executive Officer: Gary Wall** 

#### **Our Vision**

"Individual communities building a strong and vibrant region."

#### Our Values

A Accountability: We accept responsibility for our actions and decisions in managing the regions resources.

C Community: Building partnerships and delivering quality customer service.

H Harmony: Our people working cooperatively to achieve common goals in a supportive and safe

environment.

Innovation: Encouraging an innovative and resourceful workplace.

E Ethical Behaviour: We behave fairly with open, honest and accountable behaviour and consistent decision-

making.

V Vision: This is the driving force behind our actions and responsibilities.

**E** Excellence: Striving to deliver excellent environmental, social and economic outcomes.

## SOUTH BURNETT REGIONAL COUNCIL AGENDA

Wednesday, 15 February 2017

## **ORDER OF BUSINESS:**

1.	LEAVE OF ABSENCE	1
2.	Prayers	1
3.	CONFIRMATION OF MINUTES OF PREVIOUS MEETING	1
	3.1 South Burnett Regional Council Minutes	1
4.	PORTFOLIO - ECONOMIC DEVELOPMENT, GOVERNANCE AND COMMUNICATIONS	2
	4.1 Economic Development, Governance and Communications Portfolio Report	2
4.2	.2 GOVERNANCE (G)	3
	4.2.1 G - 2028975 - Adoption of Administrative Action and Councillor Conduct Complain Management Policy	nts 3
	4.2.2 G - 2319489 - Freedom of Entry to the Kingaroy Township	9
5.	PORTFOLIO - ROADS & DRAINAGE	11
	5.1 Roads & Drainage Portfolio Report	11
6.	PORTFOLIO - COMMUNITY & HEALTH SERVICES & THE ARTS	12
	6.1 Community and Health Services and the Arts Portfolio Report	12
6.2	.2 COMMUNITY SERVICES (CS)	13
	6.2.1 C - 1858436 - Minutes of the Mayor's Community Benefit Fund Management Advisory Committee meeting held on Tuesday 31 January 2017	13
7.	PORTFOLIO - PLANNING & PROPERTY	20
	7.1 Planning and Property Portfolio Report	20
7.2	.2 PLANNING (P&LM)	21
	7.2.1 P&LM - 1677124 - Forwarding application for Reconfiguration of a Lot (1 lot into 2 lots) & Material Change of Use (Storage premises) - 16 Kingaroy Street Kingaroy - Lot 1 RP838473 Application: A J Freeman C/- O'Reilly Nunn Favier MCUC2016/0012	21
	7.2.2 P&LM - 1652548 - Material Change of Use (Home based business) 168 Brookland Pimpimbudgee Road, Brooklands - Lot 1 RP190711 Applicant: Protheroe Haulage Pty Ltd MCUC2016/0008	
	7.2.3 P&LM - 2319404 - South Burnett Regional Council - Resolution to adopt Tempora Local Planning Instrument (TLPI) for residential development within historic subdivisions	ry 35
7.3	.3 PROPERTY (P)	63
	7.3.1 P - 2319088 - Proposed disposal of L 13 RP40835 3 Main Street Hivesville and building asset	63
	7.3.2 P - 2319028 - Proposed sale/disposal of Lot 206 H7152 - 12 William Street Hivesv 65	/ille
8.	,	
	8.1 Water, Waste Water, Waste Management, Sport & Recreation Portfolio Report	67
9.	PORTFOLIO - NATURAL RESOURCE MANAGEMENT, PARKS AND INDIGENOUS AFFAIRS	68
	9.1 Natural Resource Management, Parks and Indigenous Affairs Portfolio Report	68
10	0. Portfolio - Finance, ICT & Human Resources	69
	10.1 Finance, ICT and Human Resources Portfolio Report	69
10	0.2 FINANCE (F)	70
	10.2.1 F - 2319061 - Monthly Financial Statements	70

10.2.2	F - 2230332 - Adoption of the Sundry Debtors Management Policy	75
10.2.3	F - 2230402 - Adoption of the Asset Management Strategy	81
11. (	CONSIDERATION OF NOTICES OF MOTION	91
12. l	NFORMATION SECTION (IS)	91
12.1	IS - 2318877 - Reports for the Information of Council	91
13. C	CONFIDENTIAL SECTION	92
13.1 Facili	CONF - 2318617 - Supervision of the Timber Towns (Blackbutt/Benarkin) Waste	92
13.2	CONF - 2230400 - Aged Sundry Debtor Accounts	93
13.3	CONF - 2319534 - Contract to purchase the Ergon Energy Building and Freehold L 94	and.

## 1. Leave Of Absence

Nil.

## 2. Prayers

A representative of the Kingaroy District Ministers Association, Pastor Steve Nixon offered prayers for Council and for the conduct of the Council meeting.

## 3. Confirmation of Minutes of Previous Meeting

## 3.1 South Burnett Regional Council Minutes

#### **Précis**

Confirmation of Minutes of meeting of the South Burnett Regional Council held in the Warren Truss Chamber, 45 Glendon Street Kingaroy.

## Officer's Recommendation

That the minutes of the previous meeting held on Wednesday 18 January 2017 as recorded be confirmed.

# **C**ONSIDERATION OF BUSINESS SECTIONS INCLUDING BUSINESS ARISING OUT OF MINUTES OF PREVIOUS MEETINGS

See Business Function Headings

- 4. Portfolio Economic Development, Governance and Communications
- 4.1 Economic Development, Governance and Communications Portfolio Report

## **Document Information**

IR No 2230594

Author Mayor, South Burnett Regional Council

Date 13 February 2017

#### **Précis**

Economic Development, Governance and Communications Portfolio Report

## **Summary**

Mayor Campbell presented his Economic Development, Governance and Communications Portfolio Report to Council.

## Officer's Recommendation

That Mayor Campbell's Economic Development, Governance and Communications Portfolio Report to Council be received.

## 4.2 Governance (G)

Officer's Report

4.2.1 G - 2028975 - Adoption of Administrative Action and Councillor Conduct Complaints Management Policy

## **Document Information**

IR No 2028975

**Author** Senior Governance Officer

**Endorsed** 

By Manager Social & Corporate Performance

Date 6 February 2017

#### **Précis**

Adoption of Council's Administrative Action and Councillor Conduct Complaint Management Policy

## **Summary**

Pursuant to section 306 of the *Local Government Regulation 2012* Council must adopt a complaints management process that effectively manages Administrative Action complaints from receipt to resolution; and implement written policies and procedures supporting the complaints management process. This Policy also supports the process for processing Councillor Complaints pursuant to division 6 of the *Local Government Act 2009*.

Council has reviewed its current General Complaints Policy and integrated associated processes for dealing with Administrative Action and Councillor Conduct Complaints in to one policy.

#### Officer's Recommendation

That the Administrative Action and Councillor Conduct Complaints Management Policy be adopted.



MINUTE NUMBER: [Minute Number]

ADOPTED ON: [Date]

Administrative Action & Councillor Conduct Complaint Management Policy

#### **Table of Contents**

1.	POLICY STATEMENT	1
2.	SCOPE	1
3.	POLICY OBJECTIVES	1
4.	BACKGROUND AND/OR PRINCIPLES	2
5.	GENERAL INFORMATION	
6.	DEFINITIONS	3
7.	LEGISLATIVE REFERENCE	4
8.	RELATED POLICIES/PROCEDURES	4
9.	NEXT REVIEW	4

#### 1. POLICY STATEMENT

This policy has been developed in accordance with the obligations of local government as provided for in the *Local Government Act 2009* (*LGA2009*) and *Local Government Regulation 2012* (*LGR2012*) and should be viewed in line with the Administrative Action & Councillor Conduct Complaint Procedure.

#### 2. SCOPE

This policy applies to all complaints relating to an Administrative Action of Council and Councillor Conduct, made to South Burnett Regional Council.

This policy does not apply to a complaint:

- which is a request for service, or information;
- in relation to Fraud and Corruption allegations. Complaints made about alleged Fraud and Corruption matters will be investigated in accordance with Council's Fraud and Corruption Framework;
- regarding a decision made under a Local Law which is reviewable under a local law process;
- about Council employee conduct. Complaints about Council employee conduct will be investigated by the Chief Executive Officer in accordance with Council's Employee Code of Conduct;
- regarding any matter already covered by a separate statutory review process, for example, planning complaints covered under the Sustainable Planning Act 2009 or competitive neutrality complaints covered under the LGA2009.
- regarding Public Interest Disclosures made under the Public Interest Disclosure Act 2010; or
- about a court decision.

#### 3. POLICY OBJECTIVES

Complaints are an essential part of any accountability process and South Burnett Regional Council (Council) has developed an Administrative Action & Councillor Conduct Complaint Management Process (CMP) intended to:

enable poor decisions to be rectified quickly and efficiently;

Administrative Action & Councillor Conduct Complaint Management Policy

Page 1 of 4

- · identify and rectify defective business processes;
- promote customer satisfaction;
- · develop good administrative practice; and
- ensure that breaches of Council's Councillor Code of Conduct Policy or any other inappropriate Councillor conduct; are handled in accordance with legislative and regulatory requirements.

#### 4. BACKGROUND AND/OR PRINCIPLES

Council believes that good complaints management is an integral part of quality customer service, as it provides tangible benefits for Council, its employees and in particular the public.

Council encourages discussion as a first step in resolving issues, failing which a Preliminary Assessment of the complaint is carried out, and if necessary, an investigation follows.

By implementing its CMP, Council seeks to:-

- ensure that, to the greatest practical extent, all complaints are dealt with fairly, promptly, professionally, in confidence (subject to any legal requirements) and in a manner respectful to the Complainant;
- encourage feedback along with a culture that respects people's right to complain about any aspect of Council's operations;
- · identify appropriate remedies for complaint issues;
- adopt internal accountability for the effective operation of the CMP;
- use complaint data captured on the Complaints Management Database to identify and rectify systematic and recurring problems; and
- promote and support the handling of complaints as well as acknowledging their value by
  ensuring that complainants are provided with information on this policy and ensuring the policy
  is available on Council's website.

#### 5. GENERAL INFORMATION

Feedback and complaints are valued so that Council can continually improve its processes and service delivery. Complainants can be assured that their complaint will be readily received, they will be treated with respect, their issues will be taken seriously and they will receive a meaningful response. Complainants will not suffer any reprisal from Council or its officers for making a complaint. Council equips employees with the necessary skills to appropriately receive and record the complaint, consider the issues, adopt appropriate investigation methods, refer the complaint to an external agency (where necessary and legislatively required), make decisions, communicate progress and convey the decision - all within reasonable timeframes.

The process adopted:-

- recommends discussion as a first step in attempting to resolve issues;
- ensures employees make themselves available to provide reasonable assistance to Complainants in submitting Complaints; and advising on any additional information or material which may be required;
- provides a structured process to receive, record, understand, investigate, manage and make a
  decision on a complaint;
- provides a mechanism for an Internal Review of a complaint Decision; and
- advises a Complainant of the decision and any appeal options available, should they remain
  unsatisfied with the complaint Decision and/or Review Decision.

Administrative Action & Councillor Complaint Management Policy

#### Types of complaints which can be made:

#### **Administrative Action Complaint**

This type of complaint is about an administrative action, inaction, decision, failure to make a decision or the formulation or a proposal or intention of a local government. This type of complainant can be made by a person directly affected by that action or by another person on behalf of a complainant, provided written authority to do so is provided with the Complaint Form.

An Administrative Action Complaint must be made no later than six (6) months after the Complainant was notified or made aware of the decision or action in question.

#### Councillor Conduct Complaint

This type of complaint is about the conduct of a Councillor (including the Mayor or Deputy Mayor) and could relate to inappropriate conduct, misconduct, corrupt conduct or another matter. Such as a breach of Council's Councillor Code of Conduct Policy.

#### Petition

Petitions are dealt with pursuant to the Council's Conduct of Council & Committee Meetings Policy and is not part of Council's CMP.

#### **Employee Conduct Complaints**

Employee Conduct Complaints are dealt with pursuant to the Council's Employee Conduct of Conduct and is not part of Council's CMP.

Notwithstanding the above, it is the right of an individual to lodge a complaint at any time, with an external agency relative to the nature of the complaint.

#### Administrative Action & Councillor Complaint Management Process (CMP)

Council's CMP consists of the following four (4) stage process:-

## Stage 1 - Assessment of Complaint

Determines the type of Complaint, severity, complexity and urgency

## Stage 2 - Investigation and Decision

Consists of gathering of information, investigation processes and issue of a Complaint Decision

#### Stage 3 - Internal Review

Conducted by the Chief Executive Officer and requested by the Complainant where they are not satisfied with the investigative process and Complaint Decision

#### Stage 4 - External Review

Complainants are provided with the options available to them to contact External Agencies, should they still not be satisfied with either the Complaint Decision or the Internal Review Decision.

#### 6. DEFINITIONS

Terms used in this document have the following meanings:

Complainant means the person or party making a Complaint.

Administrative Action & Councillor Complaint Management Policy

Page 3 of 4

**Complaint** is an expression of dissatisfaction made in person, by telephone, email, online form, mail, fax anonymously or by representative for person affected by:

- a decision, or a failure to make a decision, including a failure to provide a written statement of reasons for a decision;
- · an act, or a failure to do an act;
- the formulation of a proposal or intention by Council;
- · the making of a recommendation by Council; or
- the conduct of the Mayor, Deputy Mayor or a Councillor

Complaint Decision means the decision by the Investigating Officer in relation to the complaint.

**Complaints Management Database** means a Database adopted by Council for recording complaint details and outcomes as well as details required for statutory and Council reporting.

Council means the South Burnett Regional Council.

**Councillor** means an elected representative of a local government, including the Mayor and Deputy Mayor.

Employee means a person employed by or contracted to Council - whether a permanent, part-time, temporary or casual.

**External Agency** means an organisation or company external to Council that interact with Council and may influence Council decision but are not under its direct control.

*Internal Review* means a review by the CEO (or delegated person) of the complaint, investigation process/methods and Complaint Decision.

Request for Service means a requirement for Council to carry out action on an operational issue.

**Review Decision** means the decision by the Internal Reviewer in relation to the Complaint Decision and investigation processes/methods.

**Social Media** is a term used to describe the type of media that is based on conversation and interaction between people on-line.

#### 7. LEGISLATIVE REFERENCE

Local Government Act 2009 Local Government Regulation 2012

#### 8. RELATED POLICIES/PROCEDURES

Administrative Action & Councillor Conduct Complaint Procedure Councillor Code of Conduct Policy Conduct of Council & Committee Meetings

#### NEXT REVIEW

June 2019

Gary Wall CHIEF EXECUTIVE OFFICER		
Date		

Administrative Action & Councillor Complaint Management Policy

## **Financial and Resource Implications**

No additional implications

## **Link to Corporate/Operational Plan**

EXC2.2 - Ensure document management systems and practices cover the full range of Council's activities and are compliant with statutory requirements

## Communication/Consultation (Internal/External)

Policy was circulated to Councillors and Senior Management Team providing suitable time for review and response. Submissions were received, considered and included where possible. Council has consulted the Office of the Queensland Ombudsman during the review process.

## Legal Implications (Statutory Basis, Legal Risks)

No additional implications

## Policy/Local Law/Delegation Implications

No additional implications

## **Asset Management Implications**

Not applicable

## 4.2.2 G - 2319489 - Freedom of Entry to the Kingaroy Township

#### **Document Information**

IR No 2319489

**Author Coordinator Executive Services** 

**Endorsed** 

By Chief Executive Officer

Date 7 February 2017

#### **Précis**

Seeking a Council resolution to invite the Defence Force School of Signals Electronic Warfare Wing to exercise the Freedom of Entry to the Kingaroy Township on Saturday 8 July 2017.

## Summary

Council has been approached by a community group to support the Freedom of Entry ceremonial exercise in Kingaroy.

It is anticipated that the event will be conducted on Saturday 8 July 2017, with a contingent from the Defence Force School of Signals Electronic Warfare Wing, Borneo Barracks, Cabarlah of approximately 100 servicemen and women. Participation from the Council will be required throughout the exercise.

This will be a 'first' for the Kingaroy Township, as other towns in the South Burnett have, in the past, experienced the Freedom of Entry i.e. Nanango and Wondai.

Formal protocol to enact such an exercise, requires a resolution from Council inviting the appropriate defence department i.e. Defence Force School of Signals Electronic Warfare Wing to enter the town. Therefore support from the Council is required to proceed with the exercise.

#### Officer's Recommendation

That the Council delegate to the Chief Executive Officer to write to the Defence Force School of Signals Electronic Warfare Wing, Borneo Barracks, Cabarlah inviting them to exercise the right of Freedom of Entry to the Kingaroy Township.

#### **Financial and Resource Implications**

Budget allocation has been allowed in the 2017/18 Budget

## **Link to Corporate/Operational Plan**

EC1 An informed and engaged community

## **Communication/Consultation (Internal/External)**

The Community Group has consulted with the community, relevant Army officers and the Kingaroy Police.

## **Legal Implications (Statutory Basis, Legal Risks)**

N/A

## **Policy/Local Law/Delegation Implications**

N/A

## **Asset Management Implications**

N/A

## 5. Portfolio - Roads & Drainage

## 5.1 Roads & Drainage Portfolio Report

## **Document Information**

IR No 2320099

**Author Cr Gavin Jones** 

Date 13 February 2017

## **Précis**

Roads & Drainage Portfolio Report

## **Summary**

Cr Jones presented his Roads & Drainage Portfolio Report to Council.

## Officer's Recommendation

That Cr Jones's Roads & Drainage Portfolio Report to Council be received.

## 6. Portfolio - Community & Health Services & The Arts

## 6.1 Community and Health Services and the Arts Portfolio Report

## **Document Information**

IR No 2230589

**Author** Cr Danita Potter

Date 13/02/2017

## **Précis**

Community and Health Services and the Arts Portfolio Report

## Summary

Cr Potter presented her Community and Health Services and the Arts Portfolio Report to Council.

## Officer's Recommendation

That Cr Potter's Community and Health Services and the Arts Portfolio Report to Council be received.

## 6.2 Community Services (CS)

## Officer's Reports

# 6.2.1 C - 1858436 - Minutes of the Mayor's Community Benefit Fund Management Advisory Committee meeting held on Tuesday 31 January 2017

## **Document Information**

IR No 1858436

**Author Community Development/ Grants Officer** 

**Endorsed** 

By General Manager Corporate Services

Date 01 February 2017

## **Précis**

Minutes of the Mayor's Community Benefit Fund Management Advisory Committee meeting held on Tuesday 31 January 2017.

## **Summary**

Providing a copy of the Minutes of the Mayor's Community Benefit Fund Management Advisory Committee meeting held in the South Burnett Regional Council Corporate Room on Tuesday 31 January 2017.

#### Officer's Recommendation

That Council endorse the attached minutes and recommendations of the Mayor's Community Benefit Fund Management Advisory Committee meeting held on Tuesday 31 January 2017.



## **Minutes**

## Of the

# **Mayor's Community Benefit Fund Management Advisory Committee**

Held in the Committee Room, 45 Glendon Street Kingaroy

31 January 2017

Commencing at 5.41pm

Manager - Social & Corporate Performance:

Carolyn Knudsen

Mayor's Community Benefit Fund Management Advisory Committee Agenda – Minutes – Thursday 4 August 2016

# Mayor's Community Benefit Fund Management Advisory Committee Minutes ORDER OF BUSINESS:

1.	AGENE	DA ITEMS	2
		Welcome	
		Apologies	
		Confirmation of Minutes of Previous Meeting	
		Business Arising Out of Minutes	
		Correspondence	
2.		RAL SECTION	
	21	2017-2018 MCBF	4

MAYOR'S COMMUNITY BENEFIT FUND MANAGEMENT ADVISORY COMMITTEE - MINUTES - TUESDAY 31 JANUARY 2017

Minutes of the meeting of the Mayor's Community Benefit Fund Management Advisory Committee, held in the South Burnett Regional Council Committee Meeting Room, Glendon Street, Kingaroy on Tuesday 31 January 2017 at 5.41pm.

#### Present

Cr Ros Heit (Chair), Cr Danita Potter, Carolyn Knudsen (Manager Social & Corporate Performance / Minutes), Lesley Dennien, Rod Morgan, Marie Shaw, Scott McLennan.

#### 1. AGENDA ITEMS

#### 1.1 Welcome

#### 1.2 Apologies

Apologies were received from the following Committee members:

- Mark Huston
- Cheryl Dalton
- Jim Young

#### Resolution:

Moved Marie Shaw, seconded Scott McLennan

That the apologies be received.

Carried 6/0

#### 1.3 Confirmation of Minutes of Previous Meeting

#### Resolution:

Moved Marie Shaw, seconded Scott McLennan

That the minutes of the previous meeting held on Tuesday 4 August 2016 as recorded be confirmed.

Carried 6/0

#### 1.4 Business Arising Out of Minutes

Thank you to the Past Chair Cheryl Dalton – Cr Heit thanked the past chair and Cheryl has been presented with a thank you gift. The Committee agreed that the past Chair worked consciously to ensure that the funds were best allocated to serve community needs.

Moved Cr Ros Heit, seconded Lesley Dennien

That the thanks be acknowledged

Carried 6/0

Page 2

MAYOR'S COMMUNITY BENEFIT FUND MANAGEMENT ADVISORY COMMITTEE - MINUTES - TUESDAY 31 JANUARY 2017

#### MCBF Acquittal Summary Report

#### Resolution:

Moved Cr Danita Potter, seconded Rod Morgan

That the report be received and follow-up administrative action on outstanding acquittal reports be undertaken with an updated report provided to the Committee at the next meeting.

Carried 6/0

#### 1.5 Correspondence

Apology unable to attend meeting - Mark Huston Apology unable to attend meeting - Cheryl Dalton Preference assessment of applications - Mark Huston

#### Resolution:

Moved Marie Shaw, seconded Rod Morgan

That the inward correspondence be received.

#### 1.6 Review of Round Two Applications

Council has received three (3) applications for Round Two (2) with a total amount requested of \$74,300.

Organisation: Graham House Community Centre Inc

Description of Project: Homing of Homeless and/or Displaced Persons

Cost: \$10,000 Resolution:

Moved Rod Morgan seconded Cr Danita Potter

That \$3,000 be granted to support the Homing of Homeless and/or Displaced Persons project with the condition that the recipient attend the next MCBF Management Advisory Committee meeting to provide feedback on the project.

Carried 6/0

Organisation: South Burnett CTC Inc.

**Description of Project:** Homeless Essential Packs

Cost: \$14,800 Resolution:

Moved Marie Shaw seconded Scott McLennan

That \$7,000 be granted to support the Homeless Essential Packs project with the condition that the recipient attend the next MCBF Management Advisory Committee meeting to provide feedback on the project.

Carried 6/0

Organisation: Murgon Lions Club

Description of Project: Feed the Homeless – Purchase of BBQ Trailer

Cost: \$49,500 Resolution:

Page 3

MAYOR'S COMMUNITY BENEFIT FUND MANAGEMENT ADVISORY COMMITTEE - MINUTES - TUESDAY 31 JANUARY 2017

Moved Lesley Dennien seconded Marie Shaw

That the application is unsuccessful as exceeds the available funding for Round Two (2).

Carried 6/0

#### 2. GENERAL SECTION

#### 2.1 2017-2018 MCBF

The round/s for 2017-2018 will be set administratively relevant to the budget allocation as determined by Council and dependant on fundraising as undertaken by Council to support MCBF.

The Committee discussed the focus for the next round of MCBF and agreed in principle the round should target projects which assist persons in need and as yet have not been a focus in previous rounds.

#### Resolution:

Moved Rod Morgan, seconded Marie Shaw

That an invitation be extended to organisations who have been funded \$15,000 to attend the next MCBF Management Advisory Committee meeting to discuss the outcomes of their projects with the Committee.

Carried 6/0

The meeting closed at 7.01pm

Page 4

## **Financial and Resource Implications**

Allocation as per 2016-2017 Budget

## **Link to Corporate/Operational Plan**

EXC1.2 Optimise Council's revenue, based on realistic and equitable policies and practices

EXC2.2 Ensure document management systems and practices cover the full range of Council's activities and are compliant with statutory requirements

## Communication/Consultation (Internal/External)

Mayors Community Benefit Fund Management Advisory Committee is comprised of Cr Ros Heit (Chair), Cr Danita Potter and members of the community with strong associations with Community Service Providers in the South Burnett.

## **Legal Implications (Statutory Basis, Legal Risks)**

N/A

## Policy/Local Law/Delegation Implications

Mayors Community Benefit Fund Guidelines and associated Council policies.

## **Asset Management Implications**

N/A

## 7. Portfolio - Planning & Property

## 7.1 Planning and Property Portfolio Report

## **Document Information**

IR No 2230572

Author Cr Terry Fleischfresser

Date 13 February 2017

## **Précis**

Planning and Property Portfolio Report

## **Summary**

Cr Fleischfresser presented his Planning and Property Portfolio Report to Council.

## Officer's Recommendation

That Cr Fleischfresser's Planning and Property Portfolio Report to Council be received.

## 7.2 Planning (P&LM)

## Officer's Reports

7.2.1 P&LM - 1677124 - Forwarding application for Reconfiguration of a Lot (1 lot into 2 lots) & Material Change of Use (Storage premises) - 16 Kingaroy Street Kingaroy - Lot 1 RP838473 Application: A J Freeman C/- O'Reilly Nunn Favier MCUC2016/0012

#### **Document Information**

IR No 1677124

**Author** Technical Officer Planning and Manager Planning & Land Management

**Endorsed** 

By General Manager Corporate Services

Date 1 February 2017

#### **Précis**

Forwarding application for Reconfiguration of a Lot (1 lot into 2 lots) & Material Change of Use (Storage premises) - 16 Kingaroy Street Kingaroy - Lot 1 RP838473 Application: A J Freeman C/O'Reilly Nunn Favier MCUC2016/0012, ROLC2016/0014

## Summary

## **Key Point Summary**

- Application for a Development Permit for the Reconfiguration of a Lot (1 Lot into 2 Lots) and a Material Chance of Use (Storage Premises)
- Subject site is included within the Residential Zone (Residential B Preferred Land Use Area) under the Kingaroy Shire IPA Planning Scheme
- The Reconfiguration involves vacant land and the proposal will result in the following: Current lot size: Lot 1 on RP838473 - 4054m<sup>2</sup> Proposed lot sizes: Lot 1 – 1200m<sup>2</sup> and Lot 2 – 2846m<sup>2</sup>
- The Material Change of Use component is for a Storage Premises on proposed Lot 2. The facility will contain 45 storage units for hire. In the future, proposed Lot 2 is intended for an electrical contractor's business and will require a Material Change of Use application.
- The proposed Storage Premises are inconsistent development in the Residential Zone, however it is considered to be generally consistent with the relevant provisions of the planning scheme in terms of design parameters and surrounding land uses.
- Application recommended for approval subject to reasonable and relevant conditions.

## Officer's Recommendation

A. That Council approve the applicants request for a Development Permit for the **Reconfiguration of a Lot (1 Lot into 2 Lots)** at 16 Kingaroy Street, Kingaroy (Lot 1 RP RP838473) subject to the following conditions:

#### General

- GEN1. The subject site is to be developed generally in accordance with the plans and information submitted with the application unless otherwise amended by the following conditions:
  - Sheet Name: Site Plan, Project Number: 16-2326-SPY, Sheet: 1, Drawn by: Blueprint Drafting Services, Dated 1 November 2016
- GEN2. All works, including the repair or relocation of services (Telstra, lighting) is to be completed at no cost to Council.

#### **Compliance Assessment**

GEN3. All conditions of this approval are to be satisfied prior to Council issuing a Compliance Certificate for the sealing of the Survey Plan, and it is the applicant's responsibility to notify Council to inspect compliance with conditions.

A Compliance Certificate fee will be charged, with payment required prior to Council approval of the associated documentation requiring compliance assessment.

## **Survey Marks**

RAL1. Prior to the submission of the Survey Plan to Council, the applicant is to reinstate survey marks and install new survey marks in their correct position in accordance with the Survey Plan, and the work is to be certified in writing by a Licensed Surveyor.

#### **Natural Resources Valuation Fees**

RAL2. Payment of Department of Natural Resources and Mines valuation fees that will result from the issue of split valuations prior to Council sealing the Plan of Survey. The contribution is currently assessed at \$94.00 (2 x \$47.00); however, the actual amount payable will be based on Council's Register of Regulatory & Cost-Recovery Fees and the rate applicable at the time of payment.

#### **Electricity**

- RAL3. Reticulated electricity is to be provided to the development in accordance with relevant Australian Standards.
- RAL5. Written confirmation from the electricity authority, that all matters relating to the reticulation of electricity including electrical civil works have been completed, is to be provided to Council prior to sealing the Survey Plan.

#### **Telecommunications**

RAL6. Evidence of an agreement to provide a telephone service is to be provided to Council prior to sealing the Survey Plan.

#### **Property Access**

- ENG 1. Property access shall be provided in accordance with the details in Table S2.7 *Design and Construction Standards* of the Kingaroy Shire IPA Planning Scheme; and IPWEA standard Drawing No. RS-051 *Driveways Heavy Duty Vehicle Crossing.* Type A, with dimension W1 being the greater of:
  - (a) 6.0m; and
  - (b) the minimum value necessary to meet the swept path requirements of the (Heavy Rigid Vehicle (HRV) as defined in AS 2890.2.
- ENG 2. Only one access to each of the proposed Lots 1 and 2 will be permitted, which shall be from Kingaroy Street.
  - (a) For proposed Lot 2, the access shall be in the location shown on Drawing No. 16-2326-SPY Sheet 1 entitled "Site Plan" and dated 1 November 2016, by Blueprint Drafting Services.

- (b) For proposed Lot 1, the access must be located such that it does not conflict with the prohibited locations shown on Council's standard drawing No. SBRC 00048 for a collector road.
- ENG 3. All disused vehicle entrances must be removed and kerbing reinstated consistent with the adjacent kerb profile.
- ENG 4. The entrance shall be constructed so as to:
  - (a) permit vehicles to enter and leave the site in a forward gear;
  - (b) avoid a trip hazard to pedestrians;
  - (c) ensure that low-clearance vehicles can clear the cross-over pavement upon entering and leaving the property; and
  - (d) ensure that fencing, landscaping and letterboxes do not to impede sight lines for vehicles entering or leaving the site.

#### Water Supply

ENG 5. The proposed lots shall connect to Council's reticulated water supply system in accordance with Schedule 2, Division 3.2 – Design and Construction Standards, Table S2.10 of the Kingaroy Shire IPA Planning Scheme at no cost to Council.

#### Sewerage

ENG 6. The proposed lots shall connect to Council's sewerage system in accordance with Schedule 2, Division 3.2 – Design and Construction Standards, Table S2.10 of the Kingaroy Shire IPA Planning Scheme at no cost to Council.

#### **Earthworks**

ENG 7. Any proposed earthworks shall be undertaken in accordance with the Urban Locality Code, Element (g) within the Kingaroy Shire IPA Planning Scheme unless approved separately under a Development Permit for Operational Works.

#### Advice

- ADV1. Section 341(2)(a) of the Sustainable Planning Act 2009 provides that, if this approval is not acted upon within the period of four (4) years the approval will lapse. Note that in accordance with section 341(7) a related approval may extend the relevant (currency) period.
- ADV 2. The Applicant is encouraged to discuss the development with Ergon Energy upon receipt of this approval to facilitate the timely supply of electricity to the development. Connection of electricity may take up to eight (8) months from the date of application to Ergon Energy.
- ADV 3. Telecommunication connections can be arranged by emailing *F1103721* @team.telstra.com providing the following information:
  - Full name;
  - Address of property including state & postcode;
  - Lot No's and Plan No's: and
  - What the development is (units, subdivision, shop, etc)
- ADV 4. This development approval does not authorise any activity that may harm Aboriginal Cultural Heritage. Under the *Aboriginal Cultural Heritage Act 2003* you have a duty of care in relation to such heritage. Section 23(1) provides that "A person who carries out an activity must take all reasonable and practicable measures to ensure the activity does not harm Aboriginal Cultural Heritage." Council does not warrant that the approved development avoids affecting Aboriginal Cultural Heritage. It may therefore, be prudent for you to carry out searches, consultation, or a Cultural Heritage assessment to ascertain the presence or otherwise of Aboriginal Cultural Heritage. The Act and the associated duty of care guidelines explain your obligations in more detail and should be consulted before proceeding.

- ADV 5. Attached for your information is a copy of Division 8 of the *Sustainable Planning Act* 2009 as regards Rights of Appeal. With respect to Appeal Rights of Applicants, the following is drawn to your attention
  - a) the applicant's Appeal Period commences upon receipt of this advice and expires twenty (20) business days thereafter.
  - b) should the applicant notify the Assessment Manager (Council) in writing of acceptance of the conditions of approval and that it is not intended to make an appeal, the Applicant's Appeal Period is at an end.
- ADV 6. All engineering designs submitted to Council for engineering approval must be certified by an appropriate Registered Professional Engineer of Queensland.
- ADV 7. Any work over or adjacent to Council's sewerage infrastructure, including the construction/rebuilding/alteration of buildings, pavements, or other structures; and filling or excavation of material; is required to comply with the requirements of the Queensland Development Code MP1.4 Building over or near relevant infrastructure.
- ADV 8. All live works including new connections and capping off of any connection no longer required will be carried out by Council at the applicant's cost.
- B. That Council approve the applicants request for a Development Permit for the a Material Change of Use (Storage premises) located at 16 Kingaroy Street, Kingaroy (Lot 1 RP RP838473) subject to the following conditions:

#### General

- GEN1. The subject site is to be developed generally in accordance with the plans and information submitted with the application unless otherwise amended by the following conditions:
  - Sheet Name: Site Plan, Project Number: 16-2326-SPY, Sheet: 1, Drawn by: Blueprint Drafting Services, Dated 1 November 2016
  - Sheet Name: Floor Plan Shed A, Project Number: 16-2326-SPY, Sheet: 2, Drawn by: Blueprint Drafting Services, Dated 1 November 2016
  - Sheet Name: Floor Plan Shed B, Project Number: 16-2326-SPY, Sheet: 3, Drawn by: Blueprint Drafting Services, Dated 1 November 2016
  - Sheet Name: Floor Plan Shed C, Project Number: 16-2326-SPY, Sheet: 4, Drawn by: Blueprint Drafting Services, Dated 1 November 2016
  - Sheet Name: Elevations, Project Number: 16-2326-SPY, Sheet: 5, Drawn by: Blueprint Drafting Services, Dated 1 November 2016
  - Sheet Name: 3D Views 1, Project Number: 16-2326-SPY, Sheet: 6, Drawn by: Blueprint Drafting Services, Dated 1 November 2016
  - Sheet Name: 3D Views 2, Project Number: 16-2326-SPY, Sheet: 7, Drawn by: Blueprint Drafting Services, Dated 1 November 2016
  - Sheet Name: B99 Turning Movement Plan, Project Number: 16-2326-SPY, Sheet:
     8, Drawn by: Blueprint Drafting Services, Dated 1 November 2016
  - Sheet Name: HRV Turning Movement Plan, Project Number: 16-2326-SPY, Sheet:
     9, Drawn by: Blueprint Drafting Services, Dated 1 November 2016
- GEN2. The development herein approved may not start until the following development permits have been issued and complied with as required:
  - Development Permit for Building Works; and
  - Development Permit for Plumbing and Drainage Work.
- GEN3. All works, including the repair or relocation of services (Telstra, lighting) is to be completed at no cost to Council.

- GEN4. Dust prevention measures must be undertaken to ensure that dust does not cause a nuisance to occupiers of adjacent properties.
- GEN5. Maintain the site in a clean and orderly state at all times.
- GEN6. Any new earthworks or structures are not to concentrate or impede the natural flow of water across property boundaries and onto any other lots.
- GEN7. All conditions of this approval are to be satisfied prior to Council issuing a Compliance Certificate for the commencement of the use, and it is the applicant's responsibility to notify Council to inspect compliance with conditions.
  - A Compliance Certificate fee will be charged, with payment required prior to Council approval of the associated documentation requiring compliance assessment.
- GEN8. A survey plan must be submitted for Council sealing with the proposed two lots as indicated on the submitted site plan as part of this development prior to the use of proposed Lot 2 for storage premises.

#### **Landscaped Vegetated Buffer**

MCU1. A minimum 1m wide strip of landscaping is to be provided along the northern property boundary of proposed Lot 2 and for the full length of the access driveway into proposed Lot 2. The landscaped area is to be established using native drought tolerant species in accordance with "Recommendations for Landscape Buffer Plantings in Kingaroy Shire".

#### **Fencing**

- MCU2. Fence construction along the northern, eastern and southern property boundary of proposed Lot 2 is to be solid screen fencing to a height not exceeding 1.8m.
- MCU3. Fence construction along property boundaries connecting to a road frontage over 1.2m in height are tapered to 1.2m in height over a length of 4m toward the road frontage.

#### **Advertising Signage**

MCU4. Any advertising devices are designed and located in accordance with the standards in Schedule 4.

#### Lighting

MCU5. The applicant is to ensure that all lighting is to be designed so that it does not adversely impact on any approaching aircraft safety.

#### Noise

MCU6. Noise associated with the use of the premises must achieve no more than 5dB(A) above the background level from 7am to 10pm and no more than 3dB(A) above the background level from 10pm to 7am when measured at an affected building.

#### **Hours of Operation**

MCU7. The hours of operation of the premises shall be from 7am to 10pm, seven days a week.

## Car Parking & Manoeuvrability

ENG 1. Provide at least five (5) car parking spaces for B99 vehicles including one (1) disabled bay (either "Park 3" or "Park 4" shown on Drawing No. 16-2326-SPY Sheet 1 entitled "Site Plan" and dated 1 November 2016, by Blueprint Drafting Services), in compliance with the requirements of the current version of AS/NZS 2890.1 and AS/NZS 2890.6 respectively, in accordance with the requirements of Schedule 1 and Table S1.1 of the Kingaroy Shire IPA Planning Scheme.

- ENG 2. Provide for Compliance Assessment by Council's General Manager of Infrastructure .DWG format drawings demonstrating the turning templates required to both enter and leave the property at the Kingaroy Street cross-over for proposed Lot 2 in a forward direction and to enter and leave all proposed parking bays and each storage unit using a B99 class vehicle and using a HRV for the proposed HRV parking bay, meeting the requirements of Australian Standard AS/NZS 2890.1 and AS 2890.2 respectively, including a clearance of 300mm to both sides of the turning path as required by clause B3.2 of AS/NZS 2890.1.
- ENG 3. Kerbing associated with the car parking bays shall be low enough to provide for clearance under vehicles as the B99 swept vehicle path intrudes over them.
- ENG 4. The car parking areas and internal driveways shall be constructed, drained and surfaced with reinforced concrete. The construction and design shall be in accordance with the current version of AS/NZS 2890.1 and AS 2890.2 as appropriate and the requirements of Table S2.7 Design and Construction Standards of the Kingaroy Shire IPA Planning Scheme. The standard of construction shall be consistent with the details on IPWEAQ standard Drawing No. RS-051 Driveways Heavy Duty Vehicle Crossing
- ENG 5. Provide a Signage and Linemarking Plan for the approval of Council's General Manager of Infrastructure and install the traffic management devices required in accordance with the Manual of Uniform Traffic Control Devices (MUTCD); ensuring that the plan provides for the use of vehicles, pedestrians and mobility aids for disabled access. Driveways and car parking areas shall be adequately sign-posted indicating combined usage by pedestrians and vehicles.
- ENG 6. The construction and design shall be in accordance with the current version of AS/NZS 2890.1 and AS 2890.2 as appropriate and the requirements of Table S2.7 Design and Construction Standards of the Kingaroy Shire IPA Planning Scheme. The standard of construction shall otherwise be consistent with the details on IPWEAQ standard Drawing No. RS-051 Driveways Heavy Duty Vehicle Crossing.
- ENG 7. Both driveways including the entrance cross-overs, vehicle manoeuvring areas and turning radii shall be designed and constructed in accordance with the requirements of the current version of AS 2890.2 for a HRV, except that in areas where a HRV vehicle is excluded from entering, they shall be designed and constructed in accordance with the requirements of the current version of AS/NZS 2890.1 for a B99 vehicle.

#### **Kerb and Channel**

ENG 8. Damage to existing kerb & channel shall be repaired or replaced to a profile matching the existing profile in Kingaroy Street, if required by Council's General Manager of Infrastructure along the full road frontage of the property.

#### **Stormwater**

- ENG 9. The Applicant must submit an on-site Stormwater Management Plan (SMP) for Compliance Assessment by Council's General Manager of Infrastructure, indicating drainage paths for all roofed and impervious areas. The on-site SMP shall also detail the following:
  - (a) Hydraulic design for stormwater including sizing, levels and location of all proposed pipes and channels, on-site detention/retention storage tanks and pumps and electronic data files:
  - (b) Location of gully pits, field inlets, etc.;
  - (c) Details of all pre and post development flows;
  - (d) Details of any cut or fill required to direct stormwater to a lawful point of discharge;
  - (e) Details of the system(s) or strategy proposed where the roof water discharge from any future buildings cannot be satisfactorily drained to the street frontage.

- ENG 10. A stormwater drainage system, including all surface, underground and roof water components, shall be installed to serve the site and:
  - (a) effectively drain all stormwater falling onto the proposed development to the street, Council's stormwater system, rain water tanks or other lawful point of discharge; and
  - (b) be designed in accordance with the provisions of the Queensland Urban Drainage Manual (QUDM), so that the post-development flows at the point of discharge to all downstream properties including road reserves remains consistent with the predeveloped case.
- ENG 11. Stormwater drainage shall be designed such that no restriction to existing or developed stormwater flow from upstream properties or ponding of stormwater within upstream properties occurs as a result of the development.
- ENG 12. Heavy duty galvanized steel roof water kerb adaptors (Kacey or similar), shall be installed in the kerb and channelling during construction in all locations where interallotment drainage systems are not required, in accordance with South Burnett Regional Council requirements and to the satisfaction of Council. Stormwater socket reducers may be required to accommodate these, depending on the pipe diameters proposed.
- ENG 13. Any new earthworks, landscaping, pavements or structures shall not concentrate or impede the natural flow of water across property boundaries and onto any other lots.

#### **Earthworks**

ENG 14. Any proposed earthworks shall be undertaken in accordance with the Urban Locality Code, Element (g) within the Kingaroy Shire IPA Planning Scheme unless approved separately under a Development Permit for Operational Works.

#### **Advice**

- ADV1. Section 341(1)(a) of the *Sustainable Planning Act 2009* provides that, if this approval is not acted upon within the period of four (4) years the approval will lapse. Note that in accordance with section 341(7) a related approval may extend the relevant (currency) period.
- ADV 2. This development approval does not authorise any activity that may harm Aboriginal Cultural Heritage. Under the *Aboriginal Cultural Heritage Act 2003* you have a duty of care in relation to such heritage. Section 23(1) provides that "A person who carries out an activity must take all reasonable and practicable measures to ensure the activity does not harm Aboriginal Cultural Heritage." Council does not warrant that the approved development avoids affecting Aboriginal Cultural Heritage. It may therefore, be prudent for you to carry out searches, consultation, or a Cultural Heritage assessment to ascertain the presence or otherwise of Aboriginal Cultural Heritage. The Act and the associated duty of care guidelines explain your obligations in more detail and should be consulted before proceeding.
- ADV 3. Attached for your information is a copy of Division 8 of the *Sustainable Planning Act* 2009 as regards Rights of Appeal. With respect to Appeal Rights of Applicants, the following is drawn to your attention
  - c) the applicant's Appeal Period commences upon receipt of this advice and expires twenty (20) business days thereafter.
  - d) should the applicant notify the Assessment Manager (Council) in writing of acceptance of the conditions of approval and that it is not intended to make an appeal, the Applicant's Appeal Period is at an end.

- ADV 4. All engineering designs submitted to Council for engineering approval must be certified by an appropriate Registered Professional Engineer of Queensland.
- ADV 5. Any work over or adjacent to Council's sewerage infrastructure, including the construction/rebuilding/alteration of buildings, pavements, or other structures; and filling or excavation of material; is required to comply with the requirements of the Queensland Development Code MP1.4 Building over or near relevant infrastructure.

## **Adopted Infrastructure Charges Notice**

To: AJ Freeman

C/- ONF Surveyors

PO Box 896

**KINGAROY QLD 4610** 

Date of Issue: 29 November 2016

Reference Number: ROLC2016/0014

Amount of the Charge: \$8,896.00

Land to which the charge applies: 16 Kingaroy Street, Kingaroy (and described as

Lot 1 on RP838473)

The person to whom the charge must be paid: South Burnett Regional Council

When the charge is payable: Reconfiguring a Lot: Prior to Council approval of the

plan of subdivision for the reconfiguration (in

accordance with Section 648H (a) of the Sustainable

Planning Act 2009).

**Material Change of Use:** Before the change happens (in accordance with Section 648H (c) of the *Sustainable* 

Planning Act 2009).

## **Advisory Notes:**

- The abovementioned charge may in the future be indexed;
- Enquiries regarding this adopted infrastructure charges notice can be made by contacting Council's Coordinator, Infrastructure and Planning on 4189 9100;
- The apportionment of infrastructure charges to the relevant networks is proposed as follows:

## **ADOPTED INFRASTRUCTURE CHARGES**

Date: 29/11/2016

## **Adopted Infrastructure Charges Notice**

To: AJ Freeman

C/- ONF Surveyors

PO Box 896

**KINGAROY QLD 4610** 

Date of Issue: 29 November 2016

Reference Number: MCUC2016/0012

Amount of the Charge: \$14,031.00

Land to which the charge applies: 16 Kingaroy Street, Kingaroy (and described as

Lot 1 on RP838473)

The person to whom the charge must be paid: South Burnett Regional Council

When the charge is payable: Reconfiguring a Lot: Prior to Council approval of the

plan of subdivision for the reconfiguration (in

accordance with Section 648H (a) of the Sustainable

Planning Act 2009).

**Material Change of Use:** Before the change happens (in accordance with Section 648H (c) of the *Sustainable* 

Planning Act 2009).

## **Advisory Notes:**

- The abovementioned charge may in the future be indexed;
- Enquiries regarding this adopted infrastructure charges notice can be made by contacting Council's Coordinator, Infrastructure and Planning on 4189 9100;
- The apportionment of infrastructure charges to the relevant networks is proposed as follows:

ADO	ADOPTED INFRASTRUCTURE CHARGES						
Date:	Date: 29/11/2016						
Item	Description	Development Class	Unit	Quantity	Rate	Amount	
			Per m <sup>2</sup> of				
1	Storage premises	Industry	GFA	849.15	27	\$22,927.00	
2	Credit for Vacant lot	RAL	Lot	1	8896	\$8,896.00	
	TOTAL					\$14,031.00	

7.2.2 P&LM - 1652548 - Material Change of Use (Home based business) 168
Brooklands Pimpimbudgee Road, Brooklands - Lot 1 RP190711 Applicant:
Protheroe Haulage Pty Ltd MCUC2016/0008

#### **Document Information**

IR No 1652548 MCUC2016/0008

Author Manager Planning & Land Management

**Endorsed** 

By General Manager Corporate Services

Date 1 February 2017

#### **Précis**

Forwarding Material Change of Use (Home based business) 168 Brooklands Pimpimbudgee Road, Brooklands - Lot 1 RP190711 Applicant: Protheroe Haulage Pty Ltd MCUC2016/0008

## Summary

- Application is for a Material Change of Use for a Home-based Business;
- A Show Cause Notice dated 12 January 2016 was issued to the applicant as Council reasonably believed that a Transport Station was operating from the site without the relevant development permit;
- The property is zoned Rural pursuant to the Nanango Shire IPA Planning Scheme. A Homebased Business is considered Self Assessable development, however as a result of a number of complaints, it has become apparent that the proposed use does not fully comply with the relevant codes, therefore, a Code Assessable application has been submitted;
- The applicant operates Protheroe Haulage Pty Ltd from the site and this application seeks to formalise the existing arrangement which has been operating from the premises for a period of approximately 8 years;
- The existing operation on the site involves the parking of two (2) trucks, associated trailers and ancillary repair and maintenance like general maintenance and washing;
- Due to the nature of the operation one (1) truck exits the site during the early hours of the morning at the start of the week and returns late at night at the end of the week;
- Council has continually received noise complaints mainly from two adjacent property owners claiming that the early and late truck movements results in sleep disturbance;
- The application is Code Assessable, however it must be mentioned that seven (7) interested parties have submitted letters of support for the application, and three (3) interested parties have submitted letters of objection to the proposal;
- It is recommended that a Development Permit for Material Change of Use for a Home Based Business be *approved*, subject to reasonable and relevant conditions.

#### Officer's Recommendation

That a *Development Permit* for a **Material Change of Use** (*Home-based Business*) at 168 Brooklands Pimpimbudgee Road, Brooklands on land described as Lot 1 RP190711, is *approved* subject to the following conditions –

#### General

GEN1.

The subject site is to be developed generally in accordance with the plans and information submitted with the application unless otherwise amended by the following conditions.

The approval is restricted to the use of the existing shed on site for the parking, and associated repair and maintenance of no more than two (2) trucks and trailers.

GEN2. The applicant is required to maintain the site in a clean and orderly state at all times.

#### Landscaping

MCU1. Visual screening in the form of landscape planting must be provided and maintained along the road frontage from the southern edge of the existing driveway to the southernmost boundary of the subject site.

#### Hours of operation

- MCU2. With the exception of truck movements, the repair and maintenance of the two (2) heavy vehicles is restricted to the following hours:
  - Monday to Friday, 7:00am to 8.00pm
  - Saturday, Sunday and public holidays, 8.00 am to 4.00 pm
- MCU3. Truck movements are restricted to no more than four (4) truck movements in a 24hour period. A truck movement is considered to be one truck either exiting or entering the subject site.

## Lighting

MCU4.

Lighting used to illuminate any areas of the premises are to be designed and constructed to ensure that lighting does not directly illuminate any nearby premises or roadways;

## **Property Access**

- ENG 1. Provide property access in accordance with the details in Table S2.7 *Design and Construction Standards* of the Nanango Shire IPA Planning Scheme; and Council's standard Drawing No. SBRC00049, except that both the turn-out radii for the driveway must be 12.5m, in accordance with the minimum radius turning template in Figure 5.4 of AS2890.2.
- ENG 2. Only one access to the site will be permitted.
- ENG 3. Remove all other and disused vehicle entrances and reinstate the verge and table drain consistent with the adjacent verge profile.
- ENG 4. Road works and the property entrance shall be constructed so as to:
  - a. permit all vehicles to enter and leave the property in a forward gear;
  - b. avoid a trip hazard to pedestrians;
  - ensure that low-clearance vehicles can clear the cross-over pavement upon entering and leaving the property; and
  - d. ensure that fencing, landscaping and letterboxes do not to impede sight lines for vehicles entering or leaving the site.

#### **Stormwater**

ENG 5. Any new earthworks, landscaping, pavements or structures shall not concentrate or impede the natural flow of water across property boundaries and onto any other properties.

#### Advice

- ADV1. Section 341(2)(a) of the Sustainable Planning Act 2009 provides that, if this approval is not acted upon within the period of four (4) years the approval will lapse. Note that in accordance with section 341(7) a related approval may extend the relevant (currency) period.
- ADV2. Telecommunication connections can be arranged by emailing *F1103721* @*team.telstra.com* providing the following information:
  - Full name:
  - Address of property including state & postcode;
  - Lot No's and Plan No's: and
  - What the development is (units, subdivision, shop, etc)
- ADV3. This development approval does not authorise any activity that may harm Aboriginal Cultural Heritage. Under the *Aboriginal Cultural Heritage Act 2003* you have a duty of care in relation to such heritage. Section 23(1) provides that "A person who carries out an activity must take all reasonable and practicable measures to ensure the activity does not harm Aboriginal Cultural Heritage." Council does not warrant that the approved development avoids affecting Aboriginal Cultural Heritage. It may therefore, be prudent for you to carry out searches, consultation, or a Cultural Heritage assessment to ascertain the presence or otherwise of Aboriginal Cultural Heritage. The Act and the associated duty of care guidelines explain your obligations in more detail and should be consulted before proceeding.
- ADV4. Works on Council roads may require an application for a Permit to Work, available on Council's website at: Permit to Work on Council Roads Application

This Application Form is the first step in obtaining a Permit to Work on Council Roads for the purpose of closing a road to perform works. The next step is to complete the Permit to Work on Council Rods/Footpaths Conditions Form once approval has been given.

- ADV5. Attached for your information is a copy of Division 8 of the *Sustainable Planning Act* 2009 as regards Rights of Appeal. With respect to Appeal Rights of Applicants, the following is drawn to your attention
  - a) the applicant's Appeal Period commences upon receipt of this advice and expires twenty (20) business days thereafter.
  - b) should the applicant notify the Assessment Manager (Council) in writing of acceptance of the conditions of approval and that it is not intended to make an appeal, the Applicant's Appeal Period is at an end.

#### **Financial and Resource Implications**

No implication can be identified.

## **Link to Corporate/Operational Plan**

- GO3. Balanced development that preserves and enhances our region.
- GO3.3 Implement policies and plans that support appropriate planning and development for business, industry and community needs.

## Communication/Consultation (Internal/External)

Refer to Section 4.0 of this report.

## **Legal Implications (Statutory Basis, Legal Risks)**

No implication can be identified.

## **Policy/Local Law/Delegation Implications**

No implication can be identified.

## **Asset Management Implications**

No implication can be identified.

# 7.2.3 P&LM - 2319404 - South Burnett Regional Council - Resolution to adopt Temporary Local Planning Instrument (TLPI) for residential development within historic subdivisions

#### **Document Information**

IR No 2319404

Author Technical Officer - Planning

**Endorsed** 

By Manager – Planning and Land Management

**General Manager – Corporate Services** 

Date 3 February 2017

#### **Précis**

Resolution to adopt Temporary Local Planning Instrument (TLPI) for residential development within historic subdivisions

## Summary

- On 14 December 2016 Council resolved to remake a Temporary Local Planning Instrument (TLPI) dealing with the development of historic subdivisions within the South Burnett Region;
- A copy of the TLPI was forwarded to the Minister for Infrastructure, Local Government and Planning on 14 November 2016 for approval to adopt the TLPI;
- The Minister advised on 3 February 2017 that the TLPI meets the requirements of the Sustainable Planning Act, 2009 and that Council may adopt the TLPI (See Appendix One);
- Recommendation that Council adopt the Temporary Local Planning Instrument, publish a
  notice in the local paper and Government Gazette and provide a copy of the notice and an
  electronic copy of the TLPI to the Chief Executive.

#### Officer's Recommendation

That Council:

1. Adopt the Temporary Local Planning Instrument 01/14 Residential Development within Historical Subdivisions as described below:

#### SOUTH BURNETT REGIONAL COUNCIL TEMPORARY LOCAL PLANNING INSTRUMENT 01/14 RESIDENTIAL DEVELOPMENT WITHIN HISTORIC SUBDIVISIONS

#### 1. Citation

This Temporary Local Planning Instrument may be cited as TLPI 01/14 (Residential Development within Historic Subdivisions).

#### 2. Application

This Temporary Local Planning Instrument applies to development on land shown as "properties subject to TLPI 01/14" listed within Appendix A and to infrastructure associated with the development of the land.

#### 3. Purpose of this Temporary Local Planning Instrument

The purpose of this Temporary Local Planning Instrument is to ensure that the construction of dwellings on land within historic subdivisions occurs after road and other infrastructure is constructed to minimise the potential for adverse social and economic impacts within the land and the surrounding area and to ensure that the level of infrastructure provided to development is consistent with Council's current subdivision engineering standards.

This instrument is to provide controls for the development of land within historic subdivisions for up to 1 year or until such time as the South Burnett SPA Planning Scheme is adopted by Council which provides specific levels of assessment and assessment criteria for the development of land within mapped historic subdivisions.

#### 4. Effect of this Temporary Local Planning Instrument

This Temporary Local Planning Instrument affects the operation of the Kingaroy, Murgon, Nanango and Wondai Shire Councils IPA Planning Schemes by:

- a) replacing level of assessment Table 10A of the Kingaroy Shire Council IPA Planning Scheme so far as it relates to a Material Change of Use for a Dwelling House or Relatives Unit on land within the Village Locality (Village B preferred land use area) listed within Appendix A with a new table;
- replacing level of assessment Table 3A of the Murgon Shire Council IPA Planning Scheme so far as it relates to a Material Change of Use for a Dwelling House or Annexed Unit on Land within the Rural Locality listed within Appendix A with a new table;
- c) replacing level of assessment Tables 3A, 5A and 10A of the Nanango Shire Council IPA Planning Scheme so far as they relate to a Material Change of Use for a Dwelling House or Annexed Unit on land within the Rural Locality, Village Locality and Urban Locality (Community Expansion Zone, Residential Zone) listed within Appendix A with a new Table 1;
- d) replacing level of assessment Table 3A of the Wondai Shire Council IPA Planning Scheme so far as it relates to a Material Change of Use for a Dwelling House or Annexed Unit on land within the Rural Locality listed within Appendix A with a new table;
- providing an additional trigger in each of the Kingaroy, Murgon, Nanango and Wondai Shire Councils IPA Planning Schemes for Operational Works;

f) providing a new Historic Subdivision Code for each of the planning schemes.

#### 5. Duration

TLPI 01/14 (Residential Development within Historic Subdivisions) has effect in accordance with the Sustainable Planning Act 2009 for a period not exceeding one (1) year from the date that it came into effect.

#### 6. Definitions

Each term used in this instrument that is defined within the *Sustainable Planning Act 2009* has the meaning given for that term in that Act, and other terms used in this instrument that are defined within the Kingaroy, Murgon, Nanango and Wondai Shire Council's IPA Planning Schemes have the meaning given for that term in the Kingaroy, Murgon, Nanango and Wondai Shire Council's IPA Planning Schemes.

#### 7. Relationship to the Sustainable Planning Act 2009

To the extent of any inconsistency between the Sustainable Planning Act 2009 and this Temporary Local Planning Instrument, the Sustainable Planning Act 2009 prevails.

## Tables of Assessment Categories and Assessment Criteria

#### Kingaroy Shire Council IPA Planning Scheme

This table applies to land within the Village Locality (Village B preferred land use area) listed within Appendix A

Replacing level of assessment Table 10A of the Kingaroy Shire Council IPA Planning Scheme so far as it relates to a Material Change of Use for a Dwelling House or Relatives Unit on land within the Village Locality (Village B preferred land use area) listed within Appendix A

tand deb area/ nated within Append	TABLE 10A Material Chang	ge of Use
Column 1 Defined Use	Column 2 Assessment Category	Column 3 Assessment Criteria
(b) Residential Use Classes	Assessment category	Assessment Official
Dwelling House and Relatives	Self-Assessable:	Applicable Codes:
Unit,	If complying with the relevant self-	For self-assessable development:
Note:	assessable criteria.	(i) For a Dwelling House:
In the Village B preferred land use area, uses for:     more than 1 Dwelling house on a lot	Code-Assessable:  If not able to comply with the criteria for self-assessable development.	Historic Subdivision Code     Dwelling House, Relatives Unit and Caretakers Residence Code – Elements (a), (e), (g) and (h).
Is an inconsistent use (refer SO2 in 3.5.2).		(ii) For a Relatives Unit:
502 III 5.5.2).	_	Historic Subdivision Code     Dwelling House, Relatives Unit and Caretakers Residence Code – Elements (a), (d), (e) and (g).
		For assessable development:
		Village Locality Code;
		Historic Subdivision Code;
		AND
		(i) For a Dwelling House:
		Dwelling House, Relatives Unit and Caretakers Residence Code – Elements (a), (e), (g) and (h);
		(ii) For a Relatives Unit:
		Dwelling House, Relatives Unit and Caretakers Residence Code – Elements (a), (d), (e) and (g);
		AND
		(i) If in a SMOA on SMOA map 2B to 2D(i):
		Natural Features and Resources Overlay Code – Elements (b) to (e) and (g);
		(ii) If in the ATOS footprint SMOA on SMOA map 2E(i) or in a SMOA on SMOA map 2E:
		Community Facility Overlay Code;
		(iii) If in a SMOA on SMOA map 2F:
		Cultural Features Overlay Code.

# This table applies to land within the Village Locality (Village B preferred land use area) listed within Appendix A

Providing an additional trigger to the Kingaroy IPA Planning Scheme for Operational Works

TABLE 10B	<ul> <li>Development other than mate</li> </ul>	rial change of use
Column 1 Defined Use	Column 2 Assessment Category	Column 3 Assessment Criteria
I(5)(OPERATIONAL\WORKS) Works associated with the construction of stormwater infrastructure associated with a lot listed within Appendix A.	Code Assessable: All circumstances.	Applicable Codes:  For assessable development:  Village Locality Code – Elements (e) and (f).

## Murgon Shire Council IPA Planning Scheme

## This table applies to land within the Rural Locality listed within Appendix A

Replacing level of assessment Table 3A of the Murgon Shire Council IPA Planning Scheme so far as it relates to a Material Change of Use for a Dwelling House or Annexed Unit on Land within the Rural Locality listed within Appendix A with a new table

ent:
exed Unit and ice Code – and (g).
exed Unit and ice Code – (e) and (g).
Elements (a),
ode; and
OA maps 2A to
nd Resources
A map 2E:
verlay Code
A map 2F:
erlay Code.

## This table applies to land within the Rural Locality listed within Appendix A

Providing an additional trigger to the Murgon IPA Planning Scheme for Operational Works

TABLE 3B	<ul> <li>Development other than Materia</li> </ul>	l Change of Use
Column 1 Defined Use	Column 2 Assessment Category	Column 3 Assessment Criteria
(5)Operational Works  Works associated with the	Code Assessable:	Applicable Codes:
construction of stormwater infrastructure associated with a lot listed within Appendix A.	All circumstances.	For assessable development:  Rural Locality Code – Elements (f) and (g).

## Nanango Shire Council IPA Planning Scheme

This table applies to land within the Rural Locality, Village Locality and Urban Locality (Community Expansion Zone, Residential Zone) listed within Appendix A

Replacing level of assessment Tables 3A, 5A and 10A of the Nanango Shire Council IPA Planning Scheme so far as they relate to a Material Change of Use for a Dwelling House or Annexed Unit on land within the Rural Locality, Village Locality and Urban Locality (Community Expansion Zone, Residential Zone) listed within Appendix A with a new Table 1

	TABLE 1 – Material Change of	Üse
Defined Use A	column 2 ssessment Category	Column 3 Assessment Criteria
(a) Residential Use Classes  Annexed Unit:	Code Assessable:	Applicable Codes:
Dwelling house:	All circumstances.	For assessable development:
NOTE:		Rural Locality Code – Elements (a), (c)(iii) to (vi) and (g):
	,	Historic Subdivision Code
Uses for:		AND
Annexed unit and Dwelling house in the Open Space preferred land use area; or		(i) For a Dwelling House:
If on a lot created under section 3.2.2 (2)(b) \$3.2(2) or (3) of the planning scheme;		Dwelling House, Annexed Unit and Caretakers Residence Code – Elements (a), (c), (e), (g) and (h).
		(ii) For an Annexed Unit:
are inconsistent uses (refer SO2 in 3.2.2)		Dwelling House, Annexed Unit and Caretakers Residence Code – Elements (a), (c), (d), (e), and (g).
		AND
		(i) If in a SMOA on SMOA maps 2A to 2D(i) inclusive:
		Natural Features and Resources     Overlay Code
		(ii) If in a SMOA on SMOA maps 2E:
		Community Facility Overlay Code
		(iii) If in a SMOA on SMOA maps 2F:
		Cultural Features Overlay Code

# This table applies to land within the Rural Locality, Village Locality and Urban Locality (Community Expansion Zone, Residential Zone) listed within Appendix A

Providing an additional trigger to the Nanango IPA Planning Scheme for Operational Works

TABLE 2 -	Development other than ma	aterial change of use
Column 1 Defined Use [(ā):OPERATIONALSWORKS	Column 2 Assessment Category	Column 3 Assessment Criteria
Works associated with the construction of stormwater infrastructure associated with a lot listed within Appendix A.	Code Assessable: All circumstances.	Applicable Codes:  For assessable development:  Rural Locality Code – Elements (f) and (g)

## Wondai Shire Council IPA Planning Scheme

## This table applies to land within the Rural listed within Appendix A

Replacing level of assessment Table 3A of the Wondai Shire Council IPA Planning Scheme so far as it relates to a Material Change of Use for a Dwelling House or Annexed Unit on land within the Rural Locality listed within Appendix A with a new table

	TABLE 3A – Material Change of	f Use
Column 1 Defined Use	Column 2 Assessment Category	Column 3 Assessment Criteria
(b) Residential Use Classes  Annexed Unit:	Self-Assessable:	Applicable Codes:
Dwelling House:	If able to demonstrate compliance	For self-assessable development:  (i) For a Dwelling House:
NOTE: Uses for:  Annexed unit and Dwelling house in the Open Space preferred land use area; or  If on a lot created under section 3.2.2 (2)(b) \$3.2(2) or (3) of the planning scheme; are inconsistent uses (refer SO2 in 3.2.2)	with the self-assessable criteria.  Code-Assessable:  If unable to comply with the criteria for self-assessable development	<ul> <li>(i) For a Dwelling House:</li> <li>Historic Subdivision Code</li> <li>Dwelling House, Annexed Unit and Caretakers Residence Code – Elements (a), (c), (e), and (g).</li> <li>(ii) For an Annexed Unit:</li> <li>Historic Subdivision Code</li> <li>Dwelling House, Annexed Unit and Caretakers Residence Code – Elements (a), (c), (d), (e), and (g).</li> <li>For assessable development:</li> <li>Use Codes nominated above; and</li> <li>Rural Locality Code – Elements (a), (c)(iii) to (vi) and (g);</li> <li>Historic Subdivision Code;</li> <li>AND</li> <li>(i) If in a SMOA on SMOA maps 2A to 2D(i) inclusive:</li> <li>Natural Features and Resource Overlay Code</li> <li>(ii) If in a SMOA on SMOA map 2E:</li> <li>Community Facility Overlay Code</li> <li>(iii) If in a SMOA on SMOA map 2F:</li> <li>Cultural Features Overlay Code</li> </ul>

## This table applies to land within the Rural Locality listed within Appendix A

Providing an additional trigger to the Wondai IPA Planning Scheme for Operational Works

TABLE 3B -	- Development other than Mater	ial Change of Use
Column 1 Defined Use	Column 2 Assessment Category	Column 3 Assessment Criteria
(5):Operational Works  Works associated with the construction of stormwater infrastructure associated with a lot listed within Appendix A.	Code Assessable: All circumstances.	Applicable Codes:  For assessable development:  Rural Locality Code – Elements (f) and (g).

#### Historic Subdivision Code

#### (1) PURPOSE OF THE CODE - Overall Outcomes

- a) The Purpose of the Historic Subdivision Code is the achievement of the overall outcomes sought for the establishment and use of Dwelling houses, Relatives Units or Annexed units on land listed within Appendix A.
- The overall outcomes sought for a new Dwelling House, Relatives Unit or Annexed Unit are that the uses and works are sited and designed so:
  - (i) the wellbeing, safety and lifestyle of the community is maintained,
  - (ii) off-site impacts are minimised to an acceptable level, and
  - (iii) adequate access to physical and social services is provided.

(2) ELEMENTS	
111gg 2019(2)   12   12   13   14   15   15   15   15   15   15   15	
(a) Servicing	
(a) cervicing	

#### Specific Outcomes Acceptable Solutions (if self-assessable) Probable Solutions (if code assessable Historic subdivisions are only developed in The site is within 5km distance by road of a school 01 if not on a current school bus route. locations where there is adequate access to physical and social services. Editor's Note: This does not apply to outbuildings and extensions to an existing house. A site identified on the maps included in Appendix The site has frontage to a gazetted and A is not developed where: constructed road. the site characteristics, including impacts Editor's Note: The construction standard for from natural hazards, make it unsuitable for unmade roads is defined in the 'Construction of Unmade Roads' policy resolved by South Burnett development; and infrastructure, including water, sewerage, Regional Council and adopted on 19 August 2009 stormwater and roads are not adequate or result in environmental harm. The site has sufficient area to provide for on-site effluent disposal in accordance with the requirements of the Queensland Plumbing and Wastewater Code. \$2.3 The site is: (a) within a reticulated town water area, and reticulated water supply is provided, or;

- outside a reticulated town water area, and a rainwater tank or other supplementary water supply system is installed with a minimum capacity of 45,000 litres.
- Habitable rooms within new buildings are 300mm above the highest known flood level, located on the highest part of the site and elevated to enhance flood immunity.

Editor's Note: Where historical flood data exists, it may be possible to use this information to determine the highest known flood level. Historical data may include:

- formally recorded gauge heights records for a number of floods;
- formally surveyed peak flood levels;
- photographs of a historical flood;
- 'high-water' marks recorded on public or private property; and
- interviews with long-term residents.

Specific Outcomes		Acceptable Solutions (if self-assessable) Probable Solutions (if code assessable
	\$2.5	New buildings are provided with a service line connection to the electricity supply and telecommunications networks.
	\$2.6	Stormwater drainage is discharged from the boundary of a development site:  (a) without nuisance and annoyance to adjoining or downstream properties,  (b) into natural systems, and  (c) with conveyance to a lawful point of discharge including by way of easement where drainage systems traverse private property into natural systems.
	\$2.7	New buildings are confined to areas outside of overland flow paths and natural drainage features

APPENDIX A - PROPERTIES SUBJECT TO TLPI 01/14

LOCALITY	LOT NUMBER	PLAN NUMBER	ADDRESS	Zone	Planning Scheme
Coolabunia	12	RP15193	8 Barsbys Street	Village	Kingaroy Shire IPA Planning Scheme
Coolabunia	13	RP15193	10 Barsbys Street	Village	Kingaroy Shire IPA Planning Scheme
Coolabunia	14	RP15193	22 Chaseling Street	Village	Kingaroy Shire IPA Planning Scheme
Coolabunia	15	RP15193	20 Chaseling Street	Village	Kingaroy Shire IPA Planning Scheme
Coolabunia	16	RP15193	18 Chaseling Street	Village	Kingaroy Shire IPA Planning Scheme
Coolabunia	19	RP15193	5 Hope Street	Village	Kingaroy Shire IPA Planning Scheme
Coolabunia	20	RP15193	3 Hope Street	Village	Kingaroy Shire IPA Planning Scheme
Coolabunia	23	RP15193	4 George Street	Village	Kingaroy Shire IPA Planning Scheme
Coolabunia	24	RP15193	6 George Street	Village	Kingaroy Shire IPA Planning Scheme
Coolabunia	25	RP15193	12 Chaseling Street	Village	Kingaroy Shire IPA Planning Scheme
Coolabunia	29	RP15193	5 Andrew Street	Village	Kingaroy Shire IPA Planning Scheme
Coolabunia	195	FY1656	2 George Street	Village	Kingaroy Shire IPA Planning Scheme
Coolabunia	195	FY1656	14-16 Chaseling Street	Village	Kingaroy Shire IPA Planning Scheme
Coolabunia	198	FY1665	4 Andrew Street	Village	Kingaroy Shire IPA Planning Scheme
Wooroolin	2	RP6097	Bunya Highway	Village	Kingaroy Shire IPA Planning Scheme
Wooroolin	3	RP6097	Bunya Highway	Village	Kingaroy Shire IPA Planning Scheme
Wooroolin	4	RP6097	Bunya Highway	Village	Kingaroy Shire IPA Planning Scheme
Wooroolin	5	RP6097	Bunya Highway	Village	Kingaroy Shire IPA Planning Scheme
Wooroolin	9	RP6097	Bunya Highway	Village	Kingaroy Shire IPA Planning Scheme
Wooroolin	7	RP6097	Bunya Highway	Village	Kingaroy Shire IPA Planning Scheme
Wooroofin	00	RP6097	Bunya Highway	Village	Kingaroy Shire IPA Planning Scheme
Wooroolin	13	RP6097	Bunya Highway	Village	Kingaroy Shire IPA Planning Scheme
Wooroolin	14	RP6097	Bunya Highway	Village	Kingaroy Shire IPA Planning Scheme
Wooroolin	15	RP6097	Bunya Highway	Village	Kingaroy Shire IPA Planning Scheme
Wooroolin	16	RP6097	Bunya Highway	Village	Kingaroy Shire IPA Planning Scheme
Wooroolin	102	W6021	Bunya Highway	Village	Kingaroy Shire IPA Planning Scheme
Wooroolin	103	W6021	Bunya Highway	Village	Kingaroy Shire IPA Planning Scheme
Wooroolin	201	W6021	Bunya Highway	Village	Kingaroy Shire IPA Planning Scheme
Wooroolin	202	W6021	Bunya Highway	Village	Kingaroy Shire IPA Planning Scheme

LOCALITY	LOT NUMBER	PLAN NUMBER	ADDRESS	Zone	Planning Scheme
Wooroolin	203	W6021	Bunya Highway	Village	Kingaroy Shire IPA Planning Scheme
Wooroolin	204	W6021	Bunya Highway	Village	Kingaroy Shire IPA Planning Scheme
Wooroolin	205	W6021	Bunya Highway	Village	Kingaroy Shire IPA Planning Scheme
Wooroolin	206	W6021	Bunya Highway	Village	Kingaroy Shire IPA Planning Scheme
Crawford	410	FY866	Liesegangs Road	Rural	Kingaroy Shire IPA Planning Scheme
Crawford	411	FY866	229-237 Siefert Street	Rural	Kingaroy Shire IPA Planning Scheme
Crawford	412	FY866	239 Siefert Street	Rural	Kingaroy Shire IPA Planning Scheme
Crawford	413	FY866	Liesegangs Road	Rural	Kingaroy Shire IPA Planning Scheme
Crawford	414	FY866	Siefert Street	Rural	Kingaroy Shire IPA Planning Scheme
Crawford	415	FY866	Liesegangs Road	Rural	Kingaroy Shire IPA Planning Scheme
Crawford	416	FY866	Liesegangs Road	Rural	Kingaroy Shire IPA Planning Scheme
Crawford	417	FY866	Liesegangs Road	Rural	Kingaroy Shire IPA Planning Scheme
Crawford	383	FY704	Siefert Street	Rural	Kingaroy Shire IPA Planning Scheme
Crawford	386	FY737	Liesegangs Road	Rural	Kingaroy Shire IPA Planning Scheme
Crawford	501	C5923	165-169 Siefert Street	Rural	Kingaroy Shire IPA Planning Scheme
Crawford	502	C5923	159-163 Siefert Street	Rural	Kingaroy Shire IPA Planning Scheme
Crawford	503	C5923	153-157 Siefert Street	Rural	Kingaroy Shire IPA Planning Scheme
Crawford	504	C5923	147-151 Siefet Street	Rural	Kingaroy Shire IPA Planning Scheme
Crawford	505	C5923	141-145 Siefert Street	Rural	Kingaroy Shire IPA Planning Scheme
Crawford	109	C5923	Siefert Street	Rural	Kingaroy Shire IPA Planning Scheme
Crawford	602	C5923	Siefert Street	Rural	Kingaroy Shire IPA Planning Scheme
Crawford	603	C5923	Siefert Street	Rural	Kingaroy Shire IPA Planning Scheme
Crawford	604	C5923	Siefert Street	Rural	Kingaroy Shire IPA Planning Scheme
Crawford	909	C5923	Siefert Street	Rural	Kingaroy Shire IPA Planning Scheme
Crawford	701	C5923	Siefert Street	Rural	Kingaroy Shire IPA Planning Scheme
Crawford	702	C5923	Siefert Street	Rural	Kingaroy Shire IPA Planning Scheme
Crawford	703	C5923	Siefert Street	Rural	Kingaroy Shire IPA Planning Scheme
Crawford	704	C5923	Siefert Street	Rural	Kingaroy Shire IPA Planning Scheme
Crawford	705	C5973	Siefert Street	Rural	Viscos Chire IDA Disseine Crhemo

CALL	LOI NUMBER	PLAN NUMBER	ADDRESS	7one	Planning Scheme
Crawford	803	C5923	Siefert Street	Rural	Kingaroy Shire IPA Planning Scheme
Crawford	804	C5923	Siefert Street	Rural	Kingaroy Shire IPA Planning Scheme
Crawford	805	C5923	Siefert Street	Rural	Kingaroy Shire IPA Planning Scheme
Crawford	903	C5923	Siefert Street	Rural	Kingaroy Shire IPA Planning Scheme
Crawford	904	C5923	Siefert Street	Rural	Kingaroy Shire IPA Planning Scheme
Crawford	905	C5923	Siefert Street	Rural	Kingaroy Shire IPA Planning Scheme
Crawford	80	FY2833	Liesegangs Road	Village	Kingaroy Shire IPA Planning Scheme
Crawford	116	C5921	Liesegangs Road	Village	Kingaroy Shire IPA Planning Scheme
Crawford	117	C5921	Liesegangs Road	Village	Kingaroy Shire IPA Planning Scheme
Crawford	118	C5921	Liesegangs Road	Village	Kingaroy Shire IPA Planning Scheme
Crawford	203	C5921	15 Liesegangs Road	Village	Kingaroy Shire IPA Planning Scheme
Crawford	204	C5921	Liesegangs Road	Village	Kingaroy Shire IPA Planning Scheme
Crawford	205	C5921	Liesegangs Road	Village	Kingaroy Shire IPA Planning Scheme
Crawford	206	C5921	Liesegangs Road	Village	Kingaroy Shire IPA Planning Scheme
Crawford	207	C5921	Liesegangs Road	Village	Kingaroy Shire IPA Planning Scheme
Crawford	208	C5921	Liesegangs Road	Village	Kingaroy Shire IPA Planning Scheme
Crawford	402	C5921	Siefert Street	Village	Kingaroy Shire IPA Planning Scheme
Crawford	403	C5921	Siefert Street	Village	Kingaroy Shire IPA Planning Scheme
Crawford	404	C5921	Siefert Street	Village	Kingaroy Shire IPA Planning Scheme
Crawford	405	C5921	Siefert Street	Village	Kingaroy Shire IPA Planning Scheme
Crawford	406	C5921	Siefert Street	Village	Kingaroy Shire IPA Planning Scheme
Crawford	407	C5921	Siefert Street	Village	Kingaroy Shire IPA Planning Scheme
Crawford	414	C5921	Siefert Street	Village	Kingaroy Shire IPA Planning Scheme
Crawford	415	C5921	Siefert Street	Village	Kingaroy Shire IPA Planning Scheme
Crawford	416	C5921	Siefert Street	Village	Kingaroy Shire IPA Planning Scheme
Crawford	417	C5921	Siefert Street	Village	Kingaroy Shire IPA Planning Scheme
Crawford	418	C5921	Siefert Street	Village	Kingaroy Shire IPA Planning Scheme
Crawford	419	C5921	Siefert Street	Village	Kingaroy Shire IPA Planning Scheme
Memerambi	298	FY175	Memerambi Cemetery Road	Village	Kingaroy Shire IPA Planning Scheme

LOCALITY	LOT NUMBER	PLAN NUMBER	ADDRESS	Zone	Planning Scheme
Memerambi	301	FY175	Postles Road	Village	Kingaroy Shire IPA Planning Scheme
Memerambi	302	FY175	Postles Road	Village	Kingaroy Shire IPA Planning Scheme
Memerambi	303	FY175	Navy Bean Road	Village	Kingaroy Shire IPA Planning Scheme
Memerambi	304	FY175	Navy Bean Road	Village	Kingaroy Shire IPA Planning Scheme
Memerambi	305	FY175	Memerambi Cemetery Road	Village	Kingaroy Shire IPA Planning Scheme
Memerambi	306	FY175	Memerambi Cemetery Road	Village	Kingaroy Shire IPA Planning Scheme
Memerambi	307	FY175	27 Navy Bean Road	Village	Kingaroy Shire IPA Planning Scheme
Memerambi	309	FY175	33 Postles Road	Village	Kingaroy Shire IPA Planning Scheme
Memerambi	311	FY175	85 Memerambi Cemetery Road	Village	Kingaroy Shire IPA Planning Scheme
Memerambi	312	FY175	Memerambi Cemetery Road	Village	Kingaroy Shire IPA Planning Scheme
Memerambi	3	M5421	19 Oil Seeds road	Village	Kingaroy Shire IPA Planning Scheme
Memerambi	4	M5421	21 Oil Seeds Road	Village	Kingaroy Shire IPA Planning Scheme
Memerambi	5	M5421	23 Oil Seeds Road	Village	Kingaroy Shire IPA Planning Scheme
Memerambi	9	M5421	25 Oil Seeds Road	Village	Kingaroy Shire IPA Planning Scheme
Memerambi	7	M5421	27 Oil Seeds Road	Village	Kingaroy Shire IPA Planning Scheme
Memerambi	8	M5421	29 Oil Seeds Road	Village	Kingaroy Shire IPA Planning Scheme
Memerambi	6	M5421	31 Oil Seeds Road	Village	Kingaroy Shire IPA Planning Scheme
Memerambi	107	M5421	13 Oil Seeds Road	Village	Kingaroy Shire IPA Planning Scheme
Memerambi	201	M5421	15 Oil Seeds Road	Village	Kingaroy Shire IPA Planning Scheme
Memerambi	202	M5421	17 Oil Seeds Road	Village	Kingaroy Shire IPA Planning Scheme
Memerambi	5	M5423	35 Count Street	Village	Kingaroy Shire IPA Planning Scheme
Memerambi	10	RP36980	18 Oil Seeds Road	Village	Kingaroy Shire IPA Planning Scheme
Memerambi	11	RP36980	20 Safflower Street	Village	Kingaroy Shire IPA Planning Scheme
Memerambi	12	RP36980	22 Safflower Street	Village	Kingaroy Shire IPA Planning Scheme
Memerambi	15	RP36980	28 Safflower Street	Village	Kingaroy Shire IPA Planning Scheme
Memerambi	16	RP36980	30 Safflower Street	Village	Kingaroy Shire IPA Planning Scheme
Memerambi	17	RP36980	32 Safflower Street	Village	Kingaroy Shire IPA Planning Scheme
Memerambi	18	RP36980	34 Safflower Street	Village	Kingaroy Shire IPA Planning Scheme
Memerambi	19	RP36980	36 Safflower Street	Village	Kingaroy Shire IPA Planning Scheme

LOCALITY	LOT NUMBER	PLAN NUMBER	ADDRESS	Zone	Planning Scheme
Memerambi	20	RP36980	38 Safflower Street	Village	Kingaroy Shire IPA Planning Scheme
Memerambi	21	RP36980	40 Safflower Street	Village	Kingaroy Shire IPA Planning Scheme
Memerambi	22	RP36980	42 Safflower Street	Village	Kingaroy Shire IPA Planning Scheme
Memerambi	23	RP36980	44 Safflower Street	Village	Kingaroy Shire IPA Planning Scheme
Memerambi	24	RP36980	46 Safflower Street	Village	Kingaroy Shire IPA Planning Scheme
Memerambi	25	RP36980	48 Safflower Street	Village	Kingaroy Shire IPA Planning Scheme
Memerambi	26	RP36980	50 Safflower Street	Village	Kingaroy Shire IPA Planning Scheme
Memerambi	27	RP36980	52 Safflower Street	Village	Kingaroy Shire IPA Planning Scheme
Memerambi	28	RP36980	54 Safflower Street	Village	Kingaroy Shire IPA Planning Scheme
Memerambi	29	RP36980	5 Recreation Drive	Village	Kingaroy Shire IPA Planning Scheme
Memerambi	30	RP36980	7 Recreation Drive	Village	Kingaroy Shire IPA Planning Scheme
Memerambi	31	RP36980	56 Safflour Street	Village	Kingaroy Shire IPA Planning Scheme
Memerambi	32	RP36980	43-49 Safflower Street	Village	Kingaroy Shire IPA Planning Scheme
Memerambi	33	RP36980	Safflower Street	Village	Kingaroy Shire IPA Planning Scheme
Memerambi	34	RP36980	51 Safflower Street	Village	Kingaroy Shire IPA Planning Scheme
Memerambi	35	RP36980	53 Safflower Street	Village	Kingaroy Shire IPA Planning Scheme
Memerambi	44	RP36980	25 Safflower Street	Village	Kingaroy Shire IPA Planning Scheme
Memerambi	45	RP36980	27-29 Safflower Street	Village	Kingaroy Shire IPA Planning Scheme
Memerambi	46	RP36980	31-33 Safflower Street	Village	Kingaroy Shire IPA Planning Scheme
Memerambi	47	RP36980	35-37 Safflower Street	Village	Kingaroy Shire IPA Planning Scheme
Memerambi	48	RP36980	39-41 Safflower Street	Village	Kingaroy Shire IPA Planning Scheme
Memerambi	1	RP36981	23 Safflower Street	Village	Kingaroy Shire IPA Planning Scheme
Memerambi	2	RP36981	21 Safflower Street	Village	Kingaroy Shire IPA Planning Scheme
Memerambi	10	M5421	3 Recreation Drive	Village	Kingaroy Shire IPA Planning Scheme
Memerambi	11	M5426	24-26 Safflower Street	Village	Kingaroy Shire IPA Planning Scheme
Memerambi	402	M5422	45-47 Earl Street	Village	Kingaroy Shire IPA Planning Scheme
Memerambi	404	M5422	53-55 Earl Street	Village	Kingaroy Shire IPA Planning Scheme
Memerambi	405	M5422	57 Earl Street	Village	Kingaroy Shire IPA Planning Scheme
Memerambi	406	M5422	17 Crush Street	Village	Kingaroy Shire IPA Planning Scheme

LOCALITY	LOT NUMBER	PLAN NUMBER	ADDRESS	Zone	Planning Scheme
Memerambi	407	M5422	19 Crush Street	Village	Kingaroy Shire IPA Planning Scheme
Memerambi	409	MS422	12200 Bunya Highway	Village	Kingaroy Shire IPA Planning Scheme
Memerambi	410	MS422	12196 Bunya Highway	Village	Kingaroy Shire IPA Planning Scheme
Memerambi	411	MS422	12192 Bunya Highway	Village	Kingaroy Shire IPA Planning Scheme
Memerambi	412	M5422	12188 Bunya Highway	Village	Kingaroy Shire IPA Planning Scheme
Memerambi	205	MS422	27-29 Duke Street	Village	Kingaroy Shire IPA Planning Scheme
Memerambi	503	M5422	31-33 Duke Street	Village	Kingaroy Shire IPA Planning Scheme
Memerambi	504	M5422	35-37 Duke Street	Village	Kingaroy Shire IPA Planning Scheme
Coolabunia	196	FY1656	14-16 Chaseling Street	Village	Kingaroy Shire IPA Planning Scheme
Cloyna	1	RP63749	Main Street	Rural	Murgon Shire IPA Planning Scheme
Cloyna	9	RP152502	51 Cloyna West Road	Rural	Murgon Shire IPA Planning Scheme
Cloyna	7	RP152502	53 Cloyna West Road	Rural	Murgon Shire IPA Planning Scheme
Cloyna	5	FY2446	49 Cloyna west Road	Rural	Murgon Shire IPA Planning Scheme
Cloyna	1	RP55606	43 Cloyna West Road	Rural	Murgon Shire IPA Planning Scheme
Cloyna	8	RP56382	Main Street	Rural	Murgon Shire IPA Planning Scheme
Cloyna	6	RP56382	Main Street	Rural	Murgon Shire IPA Planning Scheme
Cloyna	1	RP45581	69 Cloyna West Road	Ruraí	Murgon Shire IPA Planning Scheme
Cloyna	9	RP45581	10 Main Street	Rural	Murgon Shire IPA Planning Scheme
Cloyna	7	RP45581	12 Main Street	Rural	Murgon Shire IPA Planning Scheme
Cloyna	8	RP45581	14 Main Street	Rural	Murgon Shire IPA Planning Scheme
Cloyna	75	USL42655		Rural	Murgon Shire IPA Planning Scheme
Benarkin	176	CSH2185	Steven Street	Village	Nanango Shire IPA Planning Scheme
Blackbutt	41	RP32398	0 Hart Street	Residential	Nanango Shire IPA Planning Scheme
Blackbutt	42	RP32398	0 Hart Street	Rural	Nanango Shire IPA Planning Scheme
Blackbutt	43	RP32398	0 Hart Street	Community Expansion	Nanango Shire IPA Planning Scheme
Blackbutt	44	RP32398	O Hart Street	Community Expansion	Nanango Shire IPA Planning Scheme
Blackbutt	45	RP32398	0 Hart Street	Community Expansion	Nanango Shire IPA Planning Scheme
Blackbutt	46	RP32398	0 Hart Street	Community Expansion	Nanango Shire IPA Planning Scheme
Blackbutt	47	RP32398	O Hart Street	Community Expansion	Nanango Shire IPA Planning Scheme

LOCALITY	LOT NUMBER	PLAN NUMBER	ADDRESS	Zone	Planning Scheme
Blackbutt	48	RP32398	0 Hart Street	Community Expansion	Nanango Shire IPA Planning Scheme
Blackbutt	49	RP32398	0 Hart Street	Rural	Nanango Shire IPA Planning Scheme
Blackbutt	50	RP32398	0 Hart Street	Community Expansion	Nanango Shire IPA Planning Scheme
Blackbutt	51	RP32398	0 Hart Street	Community Expansion	Nanango Shire IPA Planning Scheme
Blackbutt	52	RP32398	0 Hart Street	Community Expansion	Nanango Shire IPA Planning Scheme
Blackbutt	53	RP32398	0 Hart Street	Community Expansion	Nanango Shire IPA Planning Scheme
Blackbutt	54	RP32398	0 Hart Street	Community Expansion	Nanango Shire IPA Planning Scheme
Blackbutt	55	RP32398	0 Hart Street	Community Expansion	Nanango Shire IPA Planning Scheme
Blackbutt	56	RP32398	0 Hart Street	Community Expansion	Nanango Shire IPA Planning Scheme
Blackbutt	57	RP32398	0 Hart Street	Community Expansion	Nanango Shire IPA Planning Scheme
Blackbutt	58	RP32398	0 Hart Street	Community Expansion	Nanango Shire IPA Planning Scheme
Blackbutt	59	RP32398	0 Hart Street	Community Expansion	Nanango Shire IPA Planning Scheme
Blackbutt	90	RP32398	0 Hart Street	Community Expansion	Nanango Shire IPA Planning Scheme
Blackbutt	61	RP32398	0 Hart Street	Community Expansion	Nanango Shire IPA Planning Scheme
Blackbutt	62	RP32398	0 Hart Street	Community Expansion	Nanango Shire IPA Planning Scheme
Blackbutt	63	RP32398	0 Hart Street	Community Expansion	Nanango Shire IPA Planning Scheme
Blackbutt	64	RP32398	0 Hart Street	Community Expansion	Nanango Shire IPA Planning Scheme
Blackbutt	65	RP32398	0 Hart Street	Community Expansion	Nanango Shire IPA Planning Scheme
Blackbutt	99	RP32398	0 Hart Street	Community Expansion	Nanango Shire IPA Planning Scheme
Blackbutt	29	RP32398	0 Hart Street	Rural	Nanango Shire IPA Planning Scheme
Blackbutt	89	RP32398	0 Hart Street	Rural	Nanango Shire IPA Planning Scheme
Blackbutt	69	RP32398	0 Hart Street	Rural	Nanango Shire IPA Planning Scheme
Blackbutt	70	RP32398	0 Hart Street	Rural	Nanango Shire IPA Planning Scheme
Blackbutt	71	RP32398	0 Hart Street	Rural	Nanango Shire IPA Planning Scheme
Blackbutt	72	RP32398	0 Hart Street	Rural	Nanango Shire IPA Planning Scheme
Blackbutt	33	RP32396	0 Hart Street	Residential	Nanango Shire IPA Planning Scheme
Blackbutt	34	RP32396	0 Hart Street	Residential	Nanango Shire IPA Planning Scheme
Blackbutt	2	RP96717	0 Hart Street	Community Expansion	Nanango Shire IPA Planning Scheme
Blackbutt	173	CSH 979	Millars Road	Rural	Nanango Shire IPA Planning Scheme

	LOI NUMBER	PLAN NUMBER	ADDRESS	Zone	Planning Scheme
Tarong	1	RP49035	Railway Road	Village	Nanango Shire IPA Planning Scheme
Tarong	2	RP49035	Railway Road	Village	Nanango Shire IPA Planning Scheme
Tarong	3	RP49035	Railway Road	Village	Nanango Shire IPA Planning Scheme
Tarong	4	RP49035	Railway Road	Village	Nanango Shire IPA Planning Scheme
Tarong	5	RP49035	Railway Road	Village	Nanango Shire IPA Planning Scheme
Tarong	9	RP49035	Railway Road	Village	Nanango Shire IPA Planning Scheme
Tarong	7	RP49035	Railway Road	Village	Nanango Shire IPA Planning Scheme
Tarong	8	RP49035	Railway Road	Village	Nanango Shire IPA Planning Scheme
Tarong	6	RP49035	Railway Road	Village	Nanango Shire IPA Planning Scheme
Tarong	10	RP49035	Railway Road	Village	Nanango Shire IPA Planning Scheme
Tarong	11	RP49035	Railway Road	Village	Nanango Shire IPA Planning Scheme
Tarong	12	RP49035	Railway Road	Village	Nanango Shire IPA Planning Scheme
Tarong	13	RP49035	Railway Road	Village	Nanango Shire IPA Planning Scheme
Tarong	14	RP49035	Railway Road	Village	Nanango Shire IPA Planning Scheme
Tarong	15	RP49035	Railway Road	Village	Nanango Shire IPA Planning Scheme
Tarong	16	RP49035	Railway Road	Village	Nanango Shire IPA Planning Scheme
Tarong	17	RP49035	Railway Road	Village	Nanango Shire IPA Planning Scheme
Tarong	18	RP49035	Railway Road	Village	Nanango Shire IPA Planning Scheme
Tarong	19	RP49035	Railway Road	Village	Nanango Shire IPA Planning Scheme
Tarong	20	RP49035	Railway Road	Village	Nanango Shire IPA Planning Scheme
Tarong	21	RP49035	Railway Road	Village	Nanango Shire IPA Planning Scheme
Tarong	22	RP49035	Railway Road	Village	Nanango Shire IPA Planning Scheme
Tarong	23	RP49035	Railway Road	Village	Nanango Shire IPA Planning Scheme
Tarong	24	RP49035	Railway Road	Village	Nanango Shire IPA Planning Scheme
Tarong	25	RP49035	Railway Road	Village	Nanango Shire IPA Planning Scheme
Tarong	26	RP49035	Railway Road	Village	Nanango Shire IPA Planning Scheme
Tarong	27	RP49035	Railway Road	Village	Nanango Shire IPA Planning Scheme
Tarong	28	RP49035	Railway Road	Village	Nanango Shire IPA Planning Scheme
Tarong	29	RP49035	Railway Road	Village	Nanango Shire IPA Planning Scheme

LOCALITY	LOT NUMBER	PLAN NUMBER	ADDRESS	Zone	Planning Scheme
Tarong	30	RP49035	Railway Road	Village	Nanango Shire IPA Planning Scheme
Tarong	31	RP49035	Railway Road	Village	Nanango Shire IPA Planning Scheme
Tarong	32	RP49035	Railway Road	Village	Nanango Shire IPA Planning Scheme
Тагопд	33	RP49035	Railway Road	Village	Nanango Shire IPA Planning Scheme
Tarong	34	RP49035	Railway Road	Village	Nanango Shire IPA Planning Scheme
Tarong	35	RP49035	Railway Road	Village	Nanango Shire IPA Planning Scheme
Tarong	36	RP49035	Railway Road	Village	Nanango Shire IPA Planning Scheme
Tarong	37	RP49035	Railway Road	Village	Nanango Shire IPA Planning Scheme
Tarong	38	RP49035	Railway Road	Village	Nanango Shire IPA Planning Scheme
Tarong	39	RP49035	Railway Road	Village	Nanango Shire IPA Planning Scheme
Tarong	40	RP49035	Railway Road	Village	Nanango Shire IPA Planning Scheme
Tarong	41	RP49035	Railway Road	Village	Nanango Shire IPA Planning Scheme
Tarong	42	RP49035	Railway Road	Village	Nanango Shire IPA Planning Scheme
Tarong	43	RP49035	Railway Road	Village	Nanango Shire IPA Planning Scheme
Tarong	44	RP49035	Railway Road	Village	Nanango Shire IPA Planning Scheme
Tarong	45	RP49035	Railway Road	Village	Nanango Shire IPA Planning Scheme
Tarong	46	RP49035	Railway Road	Village	Nanango Shire IPA Planning Scheme
Tarong	47	RP49035	Railway Road	Village	Nanango Shire IPA Planning Scheme
Tarong	. 48	RP49035	Railway Road	Village	Nanango Shire IPA Planning Scheme
Tarong	49	RP49035	Railway Road	Village	Nanango Shire IPA Planning Scheme
Tarong	20	RP49035	Railway Road	Village	Nanango Shire IPA Planning Scheme
Tarong	51	RP49035	Railway Road	Village	Nanango Shire IPA Planning Scheme
Tarong	52	RP49035	Railway Road	Village	Nanango Shire IPA Planning Scheme
Tarong	53	RP49035	Railway Road	Village	Nanango Shire IPA Planning Scheme
Tarong	54	RP49035	Railway Road	Village	Nanango Shire IPA Planning Scheme
Tarong	55	RP49035	Railway Road	Village	Nanango Shire IPA Planning Scheme
Tarong	56	RP49035	Railway Road	Village	Nanango Shire IPA Planning Scheme
Tarong	57	RP49035	Railway Road	Village	Nanango Shire IPA Planning Scheme
Tarong	58	RP49035	Railway Road	Village	Nanango Shire IPA Planning Scheme

	LOI NUMBER	PLAN NOMBER	COURT	au07	riaming scheme
Farong	59	RP49035	Railway Road	Village	Nanango Shire IPA Planning Scheme
Tarong	09	RP49035	Railway Road	Village	Nanango Shire IPA Planning Scheme
Tarong	61	RP49035	Railway Road	Village	Nanango Shire IPA Planning Scheme
Tarong	62	RP49035	Railway Road	Village	Nanango Shire IPA Planning Scheme
Tarong	34	RP49036	Tarong Railway Road	Village	Nanango Shire IPA Planning Scheme
Tarong	84	FY2540	Tarong Railway Road	Village	Nanango Shire IPA Planning Scheme
Hodgleigh	1	RP15181	Matthew Street	Rural	Nanango Shire IPA Planning Scheme
Hodgleigh	2	RP15181	Matthew Street	Rural	Nanango Shire IPA Planning Scheme
Hodgleigh	3	RP15181	Matthew Street	Rural	Nanango Shire IPA Planning Scheme
Hodgleigh	4	RP15181	Matthew Street	Rural	Nanango Shire IPA Planning Scheme
Hodgleigh	5	RP15181	Matthew Street	Rural	Nanango Shire IPA Planning Scheme
Hodgleigh	9	RP15181	Matthew Street	Rural	Nanango Shire IPA Planning Scheme
Hodgleigh	7	RP15181	Matthew Street	Rural	Nanango Shire IPA Planning Scheme
Hodgleigh	8	RP15181	Matthew Street	Rural	Nanango Shire IPA Planning Scheme
Hodgleigh	6	RP15181	Acacia Street	Rural	Nanango Shire IPA Planning Scheme
Hodgleigh	10	RP15181	Acacia Street	Rural	Nanango Shire IPA Planning Scheme
Hodgleigh	11	RP15181	Acacia Street	Rural	Nanango Shire IPA Planning Scheme
Hodgleigh	12	RP15181	Acacia Street	Rural	Nanango Shire IPA Planning Scheme
Hodgleigh	13	RP15181	Acacia Street	Rural	Nanango Shire IPA Planning Scheme
Hodgleigh	14	RP15181	Acacia Street	Rural	Nanango Shire IPA Planning Scheme
Hodgleigh	15	RP15181	Acacia Street	Rural	Nanango Shire IPA Planning Scheme
Hodgleigh	16	RP15181	Acacia Street	Rural	Nanango Shire IPA Planning Scheme
Hodgleigh	17	RP15181	Matthew Street	Rural	Nanango Shire IPA Planning Scheme
Hodgleigh	18	RP15181	Matthew Street	Rural	Nanango Shire IPA Planning Scheme
Hodgleigh	19	RP15181	Matthew Street	Rural	Nanango Shire IPA Planning Scheme
Hodgleigh	20	RP15181	Matthew Street	Rural	Nanango Shire IPA Planning Scheme
Hodgleigh	21	RP15181	Acacia Street	Rural	Nanango Shire IPA Planning Scheme
Hodgleigh	22	RP15181	Laurel Street	Rural	Nanango Shire IPA Planning Scheme
Hodgleigh	23	RP15181	Laurel Street	Rural	Nanango Shire IPA Planning Scheme

	LOT NUMBER	PLAN NUMBER	ADDRESS	Zone	Planning Scheme
Hodgleigh	24	RP15181	Laurel Street	Rural	Nanango Shire IPA Planning Scheme
Hodgleigh	25	RP15181	Matthew Street	Rural	Nanango Shire IPA Planning Scheme
Hodgleigh	26	RP15181	Matthew Street	Rural	Nanango Shire IPA Planning Scheme
Hodgleigh	27	RP15181	Laurel Street	Rural	Nanango Shire IPA Planning Scheme
Hodgleigh	29	RP15181	D'Aguilar Highway	Rural	Nanango Shire IPA Planning Scheme
Hodgleigh	30	RP15181	D'Aguilar Highway	Rural	Nanango Shire IPA Planning Scheme
Hodgleigh	31	RP15181	D'Aguilar Highway	Rural	Nanango Shire IPA Planning Scheme
Hodgleigh	28	AP15796		Rural	Nanango Shire IPA Planning Scheme
Mondure	2	RP66781	Unnamed Road	Rural	Wondai Shire IPA Planning Scheme
Mondure	7	FY1710	Russell Lane	Rural	Wondai Shire IPA Planning Scheme
Mondure	17	FY1710	Russell Lane	Rural	Wondai Shire IPA Planning Scheme
Mondure	21	FY1710	Russell Lane	Rural	Wondai Shire IPA Planning Scheme
Mondure	24	FY1710	Russell Lane	Rural	Wondai Shire IPA Planning Scheme
Mondure	25	FY1710	Russell Lane	Rural	Wondai Shire IPA Planning Scheme
Mondure	56	FY1710	Russell Lane	Rural	Wondai Shire IPA Planning Scheme
Mondure	27	FY1710	off Campbells Road	Rural	Wondai Shire IPA Planning Scheme
Mondure	28	FY1710	off Campbells Road	Rural	Wondai Shire IPA Planning Scheme
Mondure	4	RP27668	Russell Lane	Rural	Wondai Shire IPA Planning Scheme
Mondure	9	RP27668	Russell Lane	Rural	Wondai Shire IPA Planning Scheme
Mondure	7	RP27668	Russell Lane	Rural	Wondai Shire IPA Planning Scheme
Mondure	23	RP27668	Russell Lane	Rural	Wondai Shire IPA Planning Scheme
Mondure	24	RP27668	Russell Lane	Rural	Wondai Shire IPA Planning Scheme
Mondure	25	RP27668	Russell Lane	Rural	Wondai Shire IPA Planning Scheme
Mondure	26	RP27668	Russell Lane	Rural	Wondai Shire IPA Planning Scheme
Mondure	27	RP27668	Russell Lane	Rural	Wondai Shire IPA Planning Scheme
Mondure	28	RP27668	Russell Lane	Rural	Wondai Shire IPA Planning Scheme
Mondure	36	RP27668	Russell Lane	Rural	Wondai Shire IPA Planning Scheme
Mondure	37	RP27668	Russell Lane	Rural	Wondai Shire IPA Planning Scheme
Mondure	38	RP27668	Russell Lane	Rural	Wondai Shire IPA Planning Scheme

LOCALITY	LOT NUMBER	PLAN NUMBER	ADDRESS	Zone	Planning Scheme
Mondure	39	RP27668	Russell Lane	Rural	Wondai Shire IPA Planning Scheme
Mondure	40	RP27668	Russell Lane	Rural	Wondai Shire IPA Planning Scheme
Mondure	48	RP27668	Russell Lane	Rural	Wondai Shire IPA Planning Scheme
Mondure	49	RP27668	Russell Lane	Rural	Wondai Shire IPA Planning Scheme
Mondure	14	RP27668	Russell Lane	Rural	Wondai Shire IPA Planning Scheme
Mondure	15	RP27668	Russell Lane	Rural	Wondai Shire IPA Planning Scheme
Mondure	16	RP27668	Russell Lane	Rural	Wondai Shire IPA Planning Scheme
Mondure	75	RP27668	Unnamed Road	Rural	Wondai Shire IPA Planning Scheme
Mondure	92	RP27668	Unnamed Road	Rural	Wondai Shire IPA Planning Scheme
Mondure	77	RP27668	Unnamed Road	Rural	Wondai Shire IPA Planning Scheme
Mondure	78	RP27668	Unnamed Road	Rural	Wondai Shire IPA Planning Scheme
Mondure	62	RP27668	Unnamed Road	Rural	Wondai Shire IPA Planning Scheme
Mondure	80	RP27668	Unnamed Road	Rural	Wondai Shire IPA Planning Scheme
Mondure	87	RP27668	Unnamed Road	Rural	Wondai Shire IPA Planning Scheme
Mondure	88	RP27668	Unnamed Road	Rural	Wondai Shire IPA Planning Scheme
Mondure	89	RP27668	Unnamed Road	Rural	Wondai Shire IPA Planning Scheme
Mondure	06	RP27668	Unnamed Road	Rural	Wondai Shire IPA Planning Scheme
Mondure	91	RP27668	Unnamed Road	Rural	Wondai Shire IPA Planning Scheme
Mondure	92	RP27668	Unnamed Road	Rural	Wondai Shire IPA Planning Scheme
Mondure	9	RP27706	WSF Ramke Road	Rural	Wondai Shire IPA Planning Scheme
Mondure	7	RP27706	WSF Ramke Road	Rural	Wondai Shire IPA Planning Scheme
Mondure	8	RP27706	WSF Ramke Road	Rural	Wondai Shire IPA Planning Scheme
Mondure	13	RP27706	WSF Ramke Road	Rural	Wondai Shire IPA Planning Scheme
Mondure	14	RP27706	WSF Ramke Road	Rural	Wondai Shire IPA Planning Scheme
Mondure	19	RP27655	Unnamed Road	Rural	Wondai Shire IPA Planning Scheme
Mondure	20	RP27655	Unnamed Road	Rural	Wondai Shire IPA Planning Scheme
Mondure	21	RP27655	Unnamed Road	Rural	Wondai Shire IPA Planning Scheme
Mondure	22	RP27655	Unnamed Road	Rural	Wondai Shire IPA Planning Scheme
Mondure	23	RP27655	Unnamed Road	Rural	Wondai Shire IPA Planning Scheme

LOCALITY	LOT NUMBER	PLAN NUMBER	ADDRESS	Zone	Planning Scheme
Mondure	24	RP27655	WSF Ramke Road	Rural	Wondai Shire IPA Planning Scheme
Proston	1	RP66780	Two Twelve Street	Rural	Wondai Shire IPA Planning Scheme
Proston	2	RP66780	Two Twelve Street	Rural	Wondai Shire IPA Planning Scheme
Proston	3	RP66780	Two Twelve Street	Rural	Wondai Shire IPA Planning Scheme
Proston	4	RP66780	Two Twelve Street	Ruraí	Wondai Shire IPA Planning Scheme
Proston	5	RP66780	Two Twelve Street	Rura	Wondai Shire IPA Planning Scheme
Proston	9	RP66780	Two Twelve Street	Rura	Wondai Shire IPA Planning Scheme
Proston	7	RP66780	Two Twelve Street	Rural	Wondai Shire IPA Planning Scheme
Proston	80	RP66780	Two Twelve Street	Rural	Wondai Shire IPA Planning Scheme
Proston	б	RP66780	Two Twelve Street	Rural	Wondai Shire IPA Planning Scheme
Proston	10	RP66780	Two Twelve Street	Rural	Wondai Shire IPA Planning Scheme
Proston	11	RP66780	Two Twelve Street	Rural	Wondai Shire IPA Planning Scheme
Proston	12	RP66780	Two Twelve Street	Rural	Wondai Shire IPA Planning Scheme
Proston	13	RP66780	Two Twelve Street	Rural	Wondai Shire IPA Planning Scheme
Proston	14	RP66780	Two Twelve Street	Rural	Wondai Shire IPA Planning Scheme
Mondure	28	RP44772	Marjorie Lane	Rural	Wondai Shire IPA Planning Scheme
Mondure	25	RP44772	Unnamed Road	Rural	Wondai Shire IPA Planning Scheme
Mondure	26	RP44772	Unnamed Road	Rural	Wondal Shire IPA Planning Scheme
Mondure	27	RP44772	Unnamed Road	Rural	Wondai Shire IPA Planning Scheme

- 2. Publish a notice in the local paper, Government Gazette and Council's website; and
- 3. Provide the Chief Executive as soon after adoption a copy of the notice and one electronic copy of the TLPI.

## **Financial and Resource Implications**

No implications can be identified.

## **Link to Corporate/Operational Plan**

## Strategic Priority 2. Growth and Opportunity

Balanced development that preserves and enhances our region. Implement policies and plans that support appropriate planning and development for business, industry and community needs.

## Communication/Consultation (Internal/External)

Discussions held with the Department of Infrastructure, Local Government and Planning (DILGP).

## **Legal Implications (Statutory Basis, Legal Risks)**

No implication can be identified.

## Policy/Local Law/Delegation Implications

No implication can be identified.

## **Asset Management Implications**

No implication can be identified.

## 7.3 Property (P)

## Officer's Reports

# 7.3.1 P - 2319088 - Proposed disposal of L 13 RP40835 3 Main Street Hivesville and building asset

#### **Document Information**

IR No 2319088

Author Manager Property

**Endorsed** 

By General Manager

Finance, Property & Information Technology

Date 6 February 2017

#### **Précis**

Proposed disposal of L 13 RP40835, 3 Main Street Hivesville and building asset.

## Summary

Council to invite tenders for the purchase of L 13 RP40835 and building asset at market value as per Section s228(1)(b) and 228(4) of the *Local Government Regulation 2012*.

## Officer's Recommendation

That Council

1. invite tenders for the purchase of the following block as per Section s228(1)(b) and 228(4) of the *Local Government Regulation 2012*;

Lot 13 RP40835 - 3 Main Street, Hivesville.

Purchase Options:

- Lot 13 RP40835 Purchase Land and Hall Package
- Lot 13 RP40835 Purchase Land only
- Lot 13 RP40835 Purchase of and removal of Hall only
- 2. delegate authority to the Chief Executive Officer to negotiate the sale of the block.

## **Financial and Resource Implications**

Revenue from the sale of Council owned building and land is to be utilised for future capital expenditure programs.

## **Link to Corporate/Operational Plan**

EXC1.1 Develop and implement long term financial plans

## **Communication/Consultation (Internal/External)**

Council staff and Councillor Duff have discussed the asset condition of Hivesville Hall with adjoining landowners, community members and the wider community.

## **Legal Implications (Statutory Basis, Legal Risks)**

Land sales will be in accordance with requirements under the *Local Government Regulation 2012* Section s236.

## Policy/Local Law/Delegation Implications

Not Applicable

## **Asset Management Implications**

Sale of this block will result in a reduction of vacant land and building asset held by Council.

# 7.3.2 P - 2319028 - Proposed sale/disposal of Lot 206 H7152 - 12 William Street Hivesville

#### **Document Information**

IR No 2319028

**Author Manager Property** 

**Endorsed** 

By General Manager

Finance, Property & Information Technology

Date 6 February 2017

#### **Précis**

Proposed sale/disposal of L 206 H7152 - 12 William Street Hivesville

## Summary

Council to offer the sale of L 206 H7152 to the adjoining landholder located at L207 H7152 at market value as per Section s228(1)(b) of the *Local Government Regulation 2012*.

#### Officer's Recommendation

That Council

- 1. offer the sale of Lot 206 H7152, 12 William Street, Hivesville to the adjoining landholder located at Lot 207 H7152 at market value.
- 2. delegate authority to the Chief Executive Officer to negotiate the sale of the block.

## **Financial and Resource Implications**

Revenue from the sale of Council owned land is to be utilised for future capital expenditure programs.

## **Link to Corporate/Operational Plan**

EXC1.1 Develop and implement long term financial plans

## Communication/Consultation (Internal/External)

Discussions have been held between Council staff and the adjoining landholder on the requirements under the *Local Government Regulation 2012* 

## **Legal Implications (Statutory Basis, Legal Risks)**

Land sales will be in accordance with requirements under the *Local Government Regulation 2012* Section s236.

## **Policy/Local Law/Delegation Implications**

Not Applicable

## **Asset Management Implications**

Sale of this block will result in a reduction of vacant land held by Council

- 8. Portfolio Water, Waste Water, Waste Management, Sport & Recreation
- 8.1 Water, Waste Water, Waste Management, Sport & Recreation Portfolio Report

## **Document Information**

IR No 2230597

Author Cr Roz Frohloff

Date 13 February 2017

## **Précis**

Water, Waste Water, Waste Management, Sport & Recreation Portfolio Report

## Summary

Cr Frohloff presented her Water, Waste Water, Waste Management, Sport & Recreation Portfolio Report

## Officer's Recommendation

That Cr Frohloff's Water, Waste Water, Waste Management, Sport & Recreation Portfolio Report to Council be received.

## 9. Portfolio - Natural Resource Management, Parks and Indigenous Affairs

## 9.1 Natural Resource Management, Parks and Indigenous Affairs Portfolio Report

## **Document Information**

IR No 2230598

Author Cr Kathy Duff

Date 13 February 2017

## **Précis**

Natural Resource Management, Parks and Indigenous Affairs Portfolio Report

## Summary

Cr Duff presented her Natural Resource Management, Parks and Indigenous Affairs Portfolio Report to Council.

#### Officer's Recommendation

That Cr Duff's Natural Resource Management, Parks and Indigenous Affairs Portfolio Report to Council be received.

## 10. Portfolio - Finance, ICT & Human Resources

## 10.1 Finance, ICT and Human Resources Portfolio Report

## **Document Information**

IR No 2230599

Author Cr Ros Heit

Date 13 February 2017

## **Précis**

Finance, ICT and Human Resources Portfolio Report

## **Summary**

Cr Heit presented her Finance, ICT and Human Resources Portfolio Report to Council.

## Officer's Recommendation

That Cr Heit's Finance, ICT and Human Resources Portfolio Report to Council be received.

10.2 Finance (F)

Officer's Reports

10.2.1 F - 2319061 - Monthly Financial Statements

# **Document Information**

IR No 2319061

**Author** Finance Officer (Financial Reporting)

**Endorsed** 

By General Manager Finance

Date 7 February 2017

# **Précis**

Report on the Financial Position of South Burnett Regional Council as at 31 January 2017.

# **Summary**

The following information provides a snapshot of Council's Financial Position as at 31 January 2017.

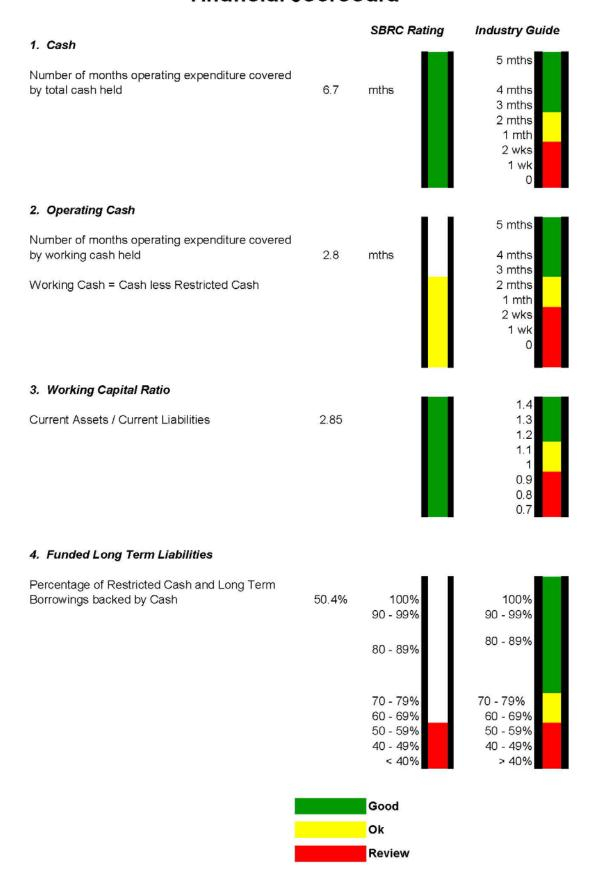
# Officer's Recommendation

That the Monthly Financial Report as at 31 January 2017 be received and noted.

# **Key Financial Ratios**

# South Burnett Regional Council

# **Financial Scorecard**



# **Statement of Comprehensive Income**

# Statement of Comprehensive Income as at 31 January 2017 58% of Year Complete

\$ 2,223,722 2,552,544 275,745	the second second second	\$ 44,058,446	%
2,552,544 275,745	the second second second	44 058 446	
2,552,544 275,745	the second second second	44 058 446	
2,552,544 275,745	the second second second	44 058 446	
2,552,544 275,745	the second second second	44 058 446	
275,745	1 335 179	77,000,770	50%
	4,000,470	4,411,490	58%
	521,645	508,035	54%
616,204	1,720,166	1,032,713	60%
2,634,304	3,255,150	3,255,150	81%
332,770	461,176	599,357	56%
3,802,250	7,530,996	7,462,231	51%
2,437,539	61,988,057	61,327,422	
5,920,737	10,544,224	9,563,890	62%
8,358,276	72,532,281	70,891,312	
8,358,276	72,532,281	70,891,312	
3,484,705	22,475,373	22,582,961	60%
3,270,541	22,217,186	21,713,484	61%
1,240,864	2,042,350	2,042,350	61%
8,440,613	14,463,457	14,463,457	58%
6,436,724	61,198,366	60,802,252	
(99,679)	(461,250)	(506,705)	20%
6,337,045	60,737,116	60,295,547	
10 10 10 10	2,437,539 5,920,737 8,358,276 8,358,276 3,484,705 3,270,541 1,240,864 8,440,613 6,436,724 (99,679)	2,437,539 61,988,057 5,920,737 10,544,224 8,358,276 72,532,281 8,358,276 72,532,281 3,484,705 22,475,373 3,270,541 22,217,186 1,240,864 2,042,350 8,440,613 14,463,457 6,436,724 61,198,366 (99,679) (461,250)	2,437,539     61,988,057     61,327,422       5,920,737     10,544,224     9,563,890       8,358,276     72,532,281     70,891,312       8,358,276     72,532,281     70,891,312       3,484,705     22,475,373     22,582,961       3,270,541     22,217,186     21,713,484       1,240,864     2,042,350     2,042,350       8,440,613     14,463,457     14,463,457       6,436,724     61,198,366     60,802,252       (99,679)     (461,250)     (506,705)

# **Statement of Financial Position**

# **Statement of Financial Position**

as at 31 January 2017

	2017 \$	Original Budget \$
Current Assets	***	
Cash and Cash Equivalents	26,874,588	
Trade and Other Receivables	5,913,556	6,023,740
Inventories	1,223,775	1,194,663
Investments		-
Total Current Assets	34,011,919	40,298,914
Non-Current Assets		
Trade and Other Receivables	2,316,555	
Property, Plant and Equipment	891,162,026	
Intangible Assets	8,837,571	8,044,429
Total Non-Current Assets	902,316,152	887,506,014
TOTAL ASSETS	936,328,071	927,804,928
Current Liabilities		
Trade and other payables	4,518,240	
Borrowings	3,889,377	2,436,953
Provisions	3,541,538	
Unearned Revenue	127,440	
Total Current Liabilities	11,949,154	10,414,831
Non-Current Liabilities		
Borrowings	37,724,094	
Provisions	11,910,078	
Unearned Revenue	2,316,555	
Total Non-Current Liabilities	49,634,172	51,690,548
TOTAL LIABILITIES	64,027,320	62,105,379
	070.000.750	005 000 540
NET COMMUNITY ASSETS	872,300,750	865,699,549
Community Equity		Ī
Asset Revaluation Surplus	447,831,130	
Retained Surplus/(Deficiency)	424,469,621	443,453,116
TOTAL COMMUNITY EQUITY	872,300,750	865,699,549

# **Financial and Resource Implications**

Tracking actual revenue and expenditure compared to budget as adopted at the Council meeting held on 27 June 2016.

# **Link to Corporate/Operational Plan**

EXC1 Effective financial management: Develop and implement long term financial plans; and Optimise Council's revenue, based on realistic and equitable policies and practices.

# Communication/Consultation (Internal/External)

Monitored by budget managers.

# Legal Implications (Statutory Basis, Legal Risks)

Monthly financial report prepared in accordance with Section 204 of the *Local Government Regulation 2012*.

# Policy/Local Law/Delegation Implications

Budget prepared taking into account the Revenue Policy, Debt Policy and Investment Policy actual result is compared to budget.

# **Asset Management Implications**

Depreciation levels adopted with budget with assets in all asset classes maintained to appropriate standards and service levels.

# 10.2.2 F - 2230332 - Adoption of the Sundry Debtors Management Policy

#### **Document Information**

IR No 2230332

Author Manager Finance

Date 3 February 2017

#### **Précis**

The Sundry Debtors Management Policy aims to ensure that the collection of sundry debts is undertaken in an equitable, consistent, efficient and effective manner in accordance with good governance.

# **Summary**

Council generates significant income from sundry debtors. The purpose of this policy is to ensure that there is an unbiased approach to managing the associated debt and that outstanding receivable balances are accurate, properly aged and assessed on a regular basis as to collectability.

The policy stipulates the collection terms, criteria for the assessment of collectability, threshold limits for the approval of bad debts write off, refund, reduction and/or waiver of sundry fees and charges.

# Officer's Recommendation

That the Sundry Debtors Management Policy as attached be adopted.



IR NUMBER: 2230332 MINUTE NUMBER: [Minute Number] ADOPTED ON/SIGN OFF DATE: [Date]

# Sundry Debtors Management Policy

#### **Table of Contents**

	SCOPE	
2.	POLICY OBJECTIVES	.1
3.	BACKGROUND AND/OR PRINCIPLES	.1
4.	GENERAL INFORMATION	.1
5.	DEFINITIONS	.3
6.	LEGISLATIVE REFERENCE	.3
7.	RELATED POLICIES/PROCEDURES	.3
8	NEXT REVIEW	3

#### 1. SCOPE

This policy covers all sundry debtors where an invoice or charge is raised.

#### 2. POLICY OBJECTIVES

The policy objectives are:

- •Ensure that the collection of sundry debts is undertaken equitably (that is, fairly and impartially), consistently, efficiently, effectively and in accordance with good governance.
- •To ensure that the collection of debt is consistent with the Local Government Act 2009 and Local Government Regulations 2012, Australian Accounting Standards and recognised financial practices.

#### 3. BACKGROUND AND/OR PRINCIPLES

Council generates significant income from sundry debtors. The purpose of this document is to ensure that there is an unbiased approach to managing the associated debt with the intent of ensuring that the receivables showing as outstanding on the debtors aged trial balance are accurate, reliable, and collectable.

#### 4. GENERAL INFORMATION

# 4.1 General Principles Applicable to Sundry Debtors

# 4.1.1 Collection Terms

Council's collection terms are 30 days from invoice date unless specific arrangements apply.

#### 4.1.2 Bad Debts

If debts are over twelve (12) months old with no payment plans in place and the receivable has been assessed as uncollectable, they shall be considered to be bad debts.

Policy Sundry Debtors Management

Page 1 of 4

After all avenues to collect the debt have been exhausted approval may be sought to write off a bad debt.

#### 4.1.3 Approval to Write off Bad Debts

The approval limits for the write off of individual arrears are as follow:

- . The write off of individual arrears up to \$200 requires the approval of Manager Finance
- The write off of individual arrears greater than \$200 up to \$500 requires the approval of the General Manager of Finance.
- The write off of individual arrears greater than \$500 up to \$1,000 requires the approval
  of the Chief Executive Officer.
- Any write off of individual arrears greater than \$1,000 requires Council approval.

The approval limits for the write off of aggregate arrears are as follow:

- The write off of aggregate arrears up to \$ 500 requires the approval of the General Manager of Finance
- The write off of aggregate arrears greater than \$500 up to \$1,000 requires the approval
  of the Chief Executive Officer
- The write off of aggregate arrears greater than \$1,000 requires Council approval.

A list of all written off individual and aggregate arrears shall be reported quarterly to the Senior Executive Team and the Audit Committee.

#### 4.1.5 Approval to waive or reduce Sundry Debtor Fees and Charges

Any waiver or reduction of sundry debtor fees and charges requires Council approval.

The eligibility criteria stipulated in the Policy - Council's Fees & Charges for Building & Development Applications and the Hall Hire Procedure shall be referred to when considering applications for waiver or reduction of fees.

A list of all waived fees and charges shall be reported quarterly to the Senior Executive Team and the Audit Committee.

#### 4.1.6 Refund of Sundry Debtor Fees and Charges

The nature of sundry debtor fees and charges refund include but are not limited to the following transactions:

- Incorrect fee was charged and paid
- Pro-rata refund of licence fees due to closure of business
- Overpayment of fees (e.g. search fees)
- Withdrawal of application

#### 4.1.7 Approval to refund Sundry Debtor Fees and Charges

The approval limits for the refund of sundry debtor fees and charges are as follow:

Policy Sundry Debtors Management

Page 2 of 4

- · A refund of up to \$500 requires the approval of the respective Manager
- A refund greater than \$500 requires the approval of the respective General Manager

#### 4.2.0 Roles & Responsibilities

#### 4.2.1 Debt Owner

The Department or Branch with responsibility for the income is known as the Debt Owner.

The Debt Owner is responsible for:

- Ensuring that invoiced amounts are correct
- Liaising with Finance in terms of the status of debts (eg whether it is likely to be recovered)
- Documenting any discussions with Debtors in relation to outstanding monies and providing the documentation to Finance
- . Gaining approval from the relevant General Manager for any request for debt write offs
- Gaining approval from the relevant Manager/General Manager for any request for refunds
- Gaining approval from Council for any request for waiver of sundry debtor fees and charges

#### 4.2.2 Finance Department

In relation to debt collection, Finance is responsible for:

- Sending out invoices
- · Recording debts in the financial system
- · Recording collections in the financial system
- · Sending reminder letters on overdue debt
- Follow up on overdue debt
- Advising Debt Owner on the status of outstanding debts and making recommendations on debt recovery/write off.
- · Determining the level of debt impairment in coordination with the Debt Owner
- Referring debts to a debt collection agency after advice from the Debt Owner and upon approval from the Senior Executive Team
- · Writing off debts in the financial systems after written approvals have been received

#### 4.3.0 Provision for Impairment of Sundry Debtors

#### 4.3.1 Basis for Impairment Calculations

Accounting standards AASB 139 (Para 58) requires an entity to assess at the end of each reporting period whether there is any objective evidence that a financial asset or group of financial assets is impaired.

A provision for impairment of sundry debtors is established when there is objective evidence that South Burnett Regional Council will not be able to collect all amounts due according to the original terms of the receivable.

Significant financial difficulties of the debtor, the probability that the debtor will enter bankruptcy or other financial reorganisation and default and or are delinquent in making payments are considered indicators that the receivable is impaired. An indicator of possible impairment is the ageing schedule of the debtor balances.

#### 5. DEFINITIONS

Bad Debts Bad debts are debts that have been assessed as being uncollectable. When

this assessment has been made, approval is sought to write off the debt which

results in the debt being taken out of the Council's balance sheet.

Debt Owner The department or unit with responsibility for the income is known as the Debt

Owner

Provision for Impairment of Debts An accounting term used to describe debts that have been assessed as likely to become a bad debt. Under accounting standards an assessment must be made as to the collectability of debts and a provision for impairment of debts

must be created for debts that are unlikely to be collectible.

Refund The return of payment made by a sundry debtor due to incorrect fees charged

and paid, return of bond payment, pro-rata return of licence fees due to

business closure, overpayment of fees, withdrawal of application etc.

Waiver The intentional or voluntary relinquishment of Council's right to charge sundry

debtors fees and charges.

Write Off of Individual Arrears Refers to the write off of bad debts of a singular debtor (e.g. bad debts for a

specific debtor transaction)

Write Off of Aggregate Arrears Refers to the collective write off of bad debts of more than one debtor or a group of debtors related to a common debtor transaction (e.g. bad debts for

animals debtor transaction)

#### 6. LEGISLATIVE REFERENCE

All impairment of sundry debtors is made in accordance with the accounting standards – AASB139.

The Local Government Act 2009 Section 4 (1) (a) (b) (d) form the overarching principles of this procedure in ensuring transparency, good governance and sustainable development and management of Council assets.

## 7. RELATED POLICIES/PROCEDURES

Sundry Debtors Management Procedure Consideration of Applications for reduction in Council's Fees and Charges Hall Hire Donation Procedure Fraud and Corruption Prevention Management Policy

#### 8. NEXT REVIEW

30 April 2018

Gary Wall

CHIEF EXECUTIVE OFFICER

Date

# **Financial and Resource Implications**

Effective and efficient sundry debtor collection will assist in continuously improving and supporting Council's operating cash position.

# **Link to Corporate/Operational Plan**

EXC1 Effective financial management: Develop and implement long term financial plans; and Optimise Council's revenue, based on realistic and equitable policies and practices.

# Communication/Consultation (Internal/External)

The Sundry Debtors Management Policy was circulated to the Councillors and Senior Management Team for their review. It was also discussed in the January Senior Management Team Meeting and in the February Portfolio Briefing to Councillors.

# **Legal Implications (Statutory Basis, Legal Risks)**

Local Government Act 2009; Local Government Regulation 2012 and Australian Accounting Standards Board (AASB) 139.

# Policy/Local Law/Delegation Implications

The Sundry Debtors Management Policy is supported by a documented procedure that stipulates the administrative process for the management of sundry debtors relating to invoicing, payment arrangements and recovery of overdue debtors accounts.

# **Asset Management Implications**

Not applicable.

# 10.2.3 F - 2230402 - Adoption of the Asset Management Strategy

#### **Document Information**

IR No 2230402

Author Manager Finance

Date 3 February 2017

#### **Précis**

The Asset Management Strategy specifies the implementation and documentation of asset management practices, plans, processes and procedures within Council. The attached strategy has been prepared for Council consideration.

# **Summary**

Effective and efficient asset management is fundamental in ensuring community access to safe, reliable and well managed services. As assets continue to age, there is a need to develop and establish an appropriate level of skill and expertise in sustainable asset management. The Asset Management Strategy provides guidance in the overall asset management activities within Council. It is linked to the Asset Management Policy and Asset Management Plans and will be integrated into Council's Long Term Financial Forecast and annual budgeting.

The strategy defines the asset management roles and responsibilities within Council which is crucial in establishing accountabilities throughout the various stages of the asset lifecycle. The development and implementation of service levels that will provide adequate guidance in decision making required for effective asset management are also part of the strategy.

The Asset Management Strategy also supports integrated information systems and knowledge management processes that will reinforce productivity and enhance decision making. The provision for appropriate training on asset management for Council, senior management and key staff is also specified in the strategy.

The strategy covers the period 2017 to 2020 and will be reviewed annually.

# Officer's Recommendation

That the Asset Management Strategy as attached be adopted.



# Asset Management Strategy 2017 to 2020

#### INTRODUCTION

Council is responsible for overseeing a large portfolio of assets that were constructed and/or acquired to serve the community needs of the South Burnett Regional Council. Effective and efficient asset management is fundamental in ensuring community access to safe, reliable and well managed services. A constantly changing environment in which Council operates requires a focussed approach in the management of its assets. As assets continue to age, there is a need to develop and establish an appropriate level of skill and expertise in sustainable asset management and maintenance practices. Asset sustainability requires adequate planning and funding for maintenance and renewal to ensure that Council's asset portfolios are able to address community needs in the long term.

The total value of the South Burnett Regional Council assets measured by replacement cost as of 1 July 2016 is:

Asset Category	Replacement Cost
Road, Drainage and Bridge	\$ 536,544,154
Water	\$ 157,849,995
Waste Water	\$ 96,225,978
Buildings and Other Structures	\$ 140,462,336
Buildings and Other Structures	\$ 140,402,336
Other Plant and Equipment	\$ 30,500,290
	, sajanajas
Land	\$ 43,324,200
Total Asset Replacement Cost	\$1,004,906,953

This Asset Management Strategy has been identified in the Asset Management Policy as part of Council's asset management framework. The Asset Management Strategy provides a better understanding of how to align the asset portfolio so that it best meets the current and future service delivery needs of community, to enable the Council's Asset Management Policy to be achieved.

The primary focus of this strategy will be the following asset categories:

Asset Category	Replacement Cost
Road, Drainage and Bridge	\$ 536,544,154
Water	\$ 157,849,995
Waste Water	\$ 96,225,978
Buildings and Other Structures	\$ 140,462,336
Total Asset Replacement Cost	\$ 931.082.463

The above asset categories represent the asset portfolios with the highest replacement cost and also pose possible high risk to Council in the event of asset failure. Asset Management Plans will be developed and reviewed for these categories over the period that this Asset Management Strategy is implemented.

#### LINKAGE to the CORPORATE PLAN 2014-2018

Council's Corporate Plan stipulates the strategic priorities that provide direction for the region over a five year period.

Vision

Individual communities building a strong and vibrant region

Strategic Priority 5 - Infrastructure

The provision of quality services and infrastructure for our growing community that is planned, provided and managed on sound asset management principles.

#### Goals & Strategies

INF1 Infrastructure that meets our communities needs

INF1.1 Provide & maintain appropriate infrastructure to meet community needs

INF1.2 Further develop Asset Management Plans

#### ASSET MANAGEMENT STRATEGY ACTIONS

The Asset Management Policy provides the overall framework to guide the management of Council's assets. The primary objectives of the Asset Management Policy are linked to the following focus areas:

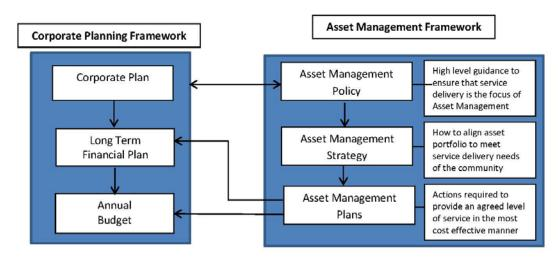
- 1. Governance and Performance
- 2. Levels of Service
- 3. Finance (funding sources, cost of funding and whole of life costing)
- 4. Data and Systems
- 5. Skills and Processes
- 6. Evaluation and Review

#### 1. GOVERNANCE AND PERFORMANCE

This Asset Management Strategy (AMS) aims to identify recommendations to enhance Council's asset management practices. The development and review of Asset Management Plans to ensure a current approach to service planning, condition assessment and lifecycle monitoring will be a main focus of the AMS.

## Asset Management Framework

Asset management is linked to the broader corporate planning scheme of Council. The figure below illustrates the interaction between the corporate planning scheme and the asset management practices at South Burnett Regional Council



Action	Timeframe	Responsibility
1.1 Integrate Asset Management with the Corporate Planning Framework to enable and ensure that the		Asset Management Working Group
long term financial forecast refer to and is consistent	l .	(AMWG)
with the Asset Management Plans		

# **Asset Management Plans**

AMPs define the levels of service required for an asset category, the corresponding financial data and risk assessment, asset maintenance programs and management responsibilities. The level of detail specified in an AMP will differ depending on the degree of complexity in managing an asset category and the level of risk associated with asset failure.

The AMPs to be developed over the term of this AMS will focus on the following asset categories:

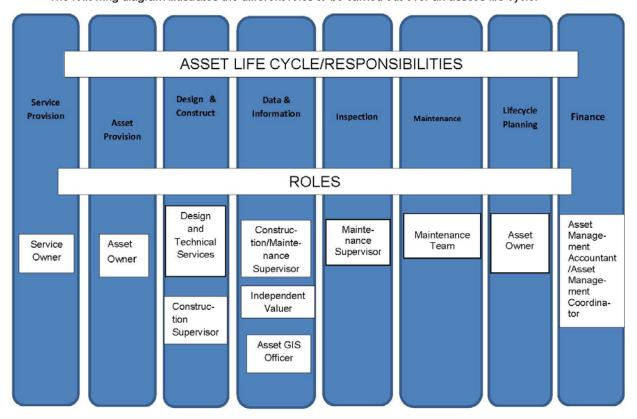
_	Timetable		Project Cost
Asset Management Plans	Commencement	Completion	2017-2020
Roads	01 03 17	31 12 18	
Drainage	01 03 17	31 12 18	
Bridges	01 03 17	31 12 18	
Water	01 09 19	31 12 20	
Waste Water	01 09 19	31 12 20	
Buildings	01 09 19	31 12 20	
Total			\$200,000

Action	Timeframe	Responsibility
1.2 Allocate additional funding of \$ 200,000 to	2017-2020	Senior Executive
complete AMPs for Roads, Drainage, Bridges,		Team (CEO and
Water, Waste Water and Buildings		GMs)
1.3 Complete and implement the AMPs for Roads,	2017-2020	AMWG;
Drainage, Bridges, Water, Waste Water and		Respective
Buildings		Managers/Asset
		Owners;
		Asset Management
		Team
1.4 Collect relevant Roads, Drainage, Bridges,	2017-2020	Asset Owners; Senior
Water, Waste Water and Buildings data for GIS		Executive Team;
representation		Asset Mgmt Team

#### **Asset Management Roles and Responsibilities**

The definition of asset management and service roles and responsibilities within Council is crucial to establish a clear understanding of who is responsible for what throughout the various stages of the asset lifecycle.

The following diagram illustrates the different roles to be carried out over an asset's life cycle:



	ction	Timeframe	Responsibility
1.5 Asset and servi	e management roles are	2017-2020	GMs and Managers;
defined in the AMP.			AMWG

## Lifecycle Management and Costing

Lifecycle management defines the operational plans and corresponding financial resources required over the lifecycle of an asset. This involves the planning and monitoring of assets from the needs analysis and whole of life considerations to initial planning through the design stage, construction, maintenance, renewal until final decommissioning and disposal of the asset.

Action	Timeframe	Responsibility
1.6 Lifecycle management is considered in asset management processes specifically the consideration of asset need, finance, asset operation, maintenance, renewal, upgrade and new costs for all capital works.	2017-2020	GMs and Managers; AMWG

4

#### **Asset Maintenance**

Asset maintenance is crucial to the sustainable operation of an asset to ensure its capability to deliver the agreed level of service.

Best practice advocates that asset maintenance activities are properly documented, planned, conducted as scheduled, monitored and recorded.

Action	Timeframe	Responsibility
1.7 Documentation of asset maintenance processes	2017-2020	Infrastructure
in the AMP		Department; Property
		Unit, NRM,
		Environmental
		Services

#### **Asset Rationalisation and Disposal**

The rationalisation of asset utilisation is necessary to establish the asset's long term strategic benefit and as a basis for asset disposal. To adhere to asset management best practice, assets will be assessed based on the following:

- a. Fit for purpose: Does the asset meet the needs of the service?
- b. Fit for use: Is the asset in an acceptable condition?
- c. Fit for the future: Will the asset meet future needs of the service?

Asset utilisation should be measured and analysed. As AMPs are developed and life cycle management is implemented, rationalisation and disposal recommendations will be made.

Action	Timeframe	Responsibility
1.10 Develop and implement an asset assessment process based on the concept fit for purpose; fit for use and fit for the future;	2017-2020	AMWG
1.11 Review the current asset condition rating and update as necessary	2017-2020	AMWG

#### 2. LEVELS OF SERVICE

Service delivery involves the actual provision and maintenance of services in line with the strategic plans and operational management. The delivery of services to the community is largely dependent upon Council's physical assets. Service delivery is indicated by the Level of Service provided by an asset.

Strategic service levels provide adequate guidance for the strategic decisions required for effective asset management. Operational service levels provide performance outcomes, measures and targets for day-to-day asset management activities and decision making.

Service delivery planning is fundamental in defining each aspect of the services to be provided, the limits and the required strategies to deliver the outcomes.

Action	Timeframe	Responsibility
Develop and implement a service delivery strategy that will identify:     2.1.1 The strategic levels of service for each asset     2.1.2 The operational levels of service each	2017-2020	AMWG; GMs and Managers; Relevant Staff; Asset Management Team
asset class		

5

#### 3. FINANCE

#### Integration of the Asset Management Plans and the Long Term Financial Plan

Asset management constitutes the integration of the AMPs and the Long Term Financial Plan. Funding requirements to ensure sustainability in each asset category should be incorporated into the AMPs. The AMPs need to include medium to long term management actions to achieve appropriate sustainability in services valued by the community.

Action	Timeframe	Responsibility
3.1 Utilise SAM to develop asset prediction	2017-2020	AMWG; Asset
modelling to forecast funding needs and ensure that		Management Team;
this is incorporated in the respective Asset		Respective Asset
Management Plans		Owners
3.2 Recommend projected annual funding as	Annually	AMWG; Asset
specified in the AMPs to be included in the Long		Management Team;
Term Financial Plan subject to funding		Asset Owners
considerations.		

#### **Asset Maintenance Costs**

In the design stage of an asset, the maintenance costs over its useful life should be considered. Being able to identify these costs will assist in making decisions about the ability of Council to sustain new and upgraded assets. This will reduce the risk of Council continuously expanding an asset base that does not have adequate maintenance funding.

A balance between breakdown, reactive and programmed maintenance expenditure has to be determined so that safety standards, acceptable risk and the agreed level of service can be attained without over-maintaining an asset.

Action	Timeframe	Responsibility
3.3 Develop and implement processes to ensure that lifecycle costs are considered and maintenance funding is allocated when new or upgraded assets are designed.	2017-2020	Asset Owners
3.4 Measure and analyse trends in reactive versus programmed maintenance costs.	2017-2020	Asset Owners; Asset Management Team
3.5 Maintain appropriate asset records that document the relevant acquisition, operation maintenance, renewal and disposal information	2017-2020	AMWG; Asset owners

#### **Asset Accounting**

Reliable financial reporting is highly dependent upon the accuracy of data and data structures that support the asset management system. Assurance on the adequacy and correctness of asset information is essential to be able to provide relevant financial reports to Council and to all the departments within Council.

The actual maintenance, renewal, upgrade and new expenditures on assets have to be monitored and compared with the projections incorporated in the Long Term Financial Plan. Forward asset planning that impact on long term funding decisions should be based on a sound knowledge of the current state of Council's assets.

6

Organisation-wide compliance with the Asset Accounting Policy is also crucial to the correctness of financial data recorded into the asset register.

Action	Timeframe	Responsibility
3.4 Develop and implement an Asset Accounting	FY 2017	Asset Management
Policy		Team
3.5 Review and validate the relevance and accuracy of	2016-2020	Asset Management
information recorded in the asset register		Team
3.6 Review and confirm asset valuation reports	Annually	Asset Management
		Team; Respective
		Managers
3.7 Ensure that all asset related expenditure is	2017-2020	Asset Management
captured and classified in Techone as either		Team
operational, maintenance, renewal, upgrade or new		

#### 4. DATA AND SYSTEMS

Integrated information systems and effective knowledge management processes reinforce the capability to establish new methods to enhance decision making and increase productivity.

Assets exist to support service delivery and must be accounted for correctly. Asset Registers, integrated into information systems, are integral components of a functional knowledge management process. Asset data and information includes details on asset characteristics, categorisations and asset valuations.

Action	Timeframe	Responsibility
4.1 Continue to improve Techone and GIS	2016-2017	Asset Owners &
, and the second	2017-2018	Asset Management
		Team
4.2 Implement Strategic Asset Management (SAM)	2016-2017	GMs and Managers;
System.		AMWG

#### 5. SKILLS AND PROCESSES

#### **Training**

Training and awareness of asset management for Council, senior management and key staff is necessary to ensure an appropriate level of skill and understanding required in making important decisions about assets.

# Risk

The objective of Council is to serve the community and it is expected that Council will ensure that assets do not pose a risk to public safety and to the continuation of services. The AMPs will consider asset failure and associated risks will be identified in Council's risk register.

Action	Timeframe	Responsibility
5.1 Build capacity within the organisation to better	2017-2020	Asset Management
understand asset risk management		Team
5.2 Identify, assess and treat risks associated with	2017-2020	GMs; Managers;
physical assets and document the process through		Asset Management
Council's Risk Register		Team; Social and
		Corporate
		Performance - Risk
		Management

#### 6. EVALUATION AND REVIEW

Evaluation is the measuring, reporting and reviewing of asset performance against asset management and organisational objectives. By measuring asset performance, Council can determine how effectively assets support services.

Council needs to regularly review the performance of its assets and their management to ensure these align with asset management service delivery objectives and that outputs meet service delivery requirements.

Action	Timeframe	Responsibility
<b>6.1</b> Annually report to the Senior Executive Team (SET) the progress of the Asset Management Strategy		Asset Management Team

#### CONCLUSION

This strategy was established to guide Council's asset management implementation. The strategy actions have been developed to assist those responsible for the delivery of services and management of assets. These actions are also in line with the Asset Management Policy objectives.

Continuous monitoring and review of the strategy actions will be conducted over the period covered by this Asset Management Strategy.

#### REFERENCES:

South Burnett Regional Council Corporate Plan 2014-2018

Total Asset Management Plan Framework - Queensland Government

Non-Current Asset Policies for the Queensland Public Sector

Asset Management Policy, Strategy and Plan – Guidelines for Developing an Asset Management Policy, Strategy and Plan; Department for Victorian Communities – State Government Victoria

Guide to Integrated Strategic Asset Management; Australian Asset Management Collaborative Group

National Assessment Frameworks For Local Government Asset Management and Financial Planning, Australian Centre of Excellence for Local Government

#### **NEXT REVIEW DATE**

30 June 2018

#### **GARY WALL**

Chief Executive Officer

# **Financial and Resource Implications**

Asset sustainability requires adequate planning and funding for maintenance and renewal to ensure Council's assets are able to address community needs in the long term.

# **Link to Corporate/Operational Plan**

EXC1 Effective financial management: Develop and implement long term financial plans; and Optimise Council's revenue, based on realistic and equitable policies and practices.

INF1 *Infrastructure that meets our communities needs:* Provide and Maintain appropriate infrastructure to meet community needs; and Further develop Asset Management Plans.

# Communication/Consultation (Internal/External)

The Asset Management Strategy was circulated and reviewed by the Senior Executive Team and discussed with Council in the February 2017 Portfolio Meeting.

# **Legal Implications (Statutory Basis, Legal Risks)**

Local Government Act 2009 Section 104 (2) and (5) (a).

# **Policy/Local Law/Delegation Implications**

The Asset Management Strategy is linked to the Asset Management Policy and Asset Management Plans.

# **Asset Management Implications**

The Asset Management Strategy is essential to the development and implementation of sustainable asset management and maintenance practices.

# 11. Consideration of Notices of Motion

No Report.

# 12. Information Section (IS)

# 12.1 IS - 2318877 - Reports for the Information of Council

#### **Document Information**

IR No 2318877

**Author Executive Assistant** 

Date 6 February 2017

# **Précis**

Reports received for the Information of Council.

# **Summary**

List of Correspondence pending completion of assessment report Delegated Authority Report Monthly Capital Works Report Road Maintenance Expenditure Report

# Officer's Recommendation

That the reports be received.

# 13. Confidential Section

# 13.1 CONF - 2318617 - Supervision of the Timber Towns (Blackbutt/Benarkin) Waste Facility

#### **Document Information**

IR No 2318617

Author Manager Environment and Waste Services

**Endorsed** 

By General Manager Corporate Services

Date 3 February 2017

# **Reason for Confidentiality**

This report is **CONFIDENTIAL** in accordance with Section 275(1)(e) of the Local Government Regulation 2012, which permits the meeting to be closed to the public for business relating to the following:

(e) contracts proposed to be made by it

# 13.2 CONF - 2230400 - Aged Sundry Debtor Accounts

#### **Document Information**

IR No 2230400

Author Manager Finance

**Authorised** 

By Chief Executive Officer

Date 3 February 2017

# **Reason for Confidentiality**

This report is **CONFIDENTIAL** in accordance with Section 275(1)(c) & Section 275(h) of the *Local Government Regulation 2012*, which permits the meeting to be closed to the public for business relating to the following:

- (c) the local government's budget
- (h) other business for which a public discussion would be likely to prejudice the interests of the local government or someone else, or enable a person to gain a financial advantage

# 13.3 CONF - 2319534 - Contract to purchase the Ergon Energy Building and Freehold Land

# **Document Information**

IR No 2319534

**Author Manager Property** 

**Endorsed** 

By General Manager

Finance, Property & Information Technology

Date 6 February 2017

# **Reason for Confidentiality**

This report is **CONFIDENTIAL** in accordance with Section 275(1)(e) of the Local Government Regulation 2012, which permits the meeting to be closed to the public for business relating to the following:

(e) contracts proposed to be made by it