

Agenda

of the

General Meeting

Held in the Warren Truss Chamber 45 Glendon Street Kingaroy

on Wednesday, 12 December 2018

Commencing at 9.00 am

Chief Executive Officer: Mark Pitt

	ur Vision South Burnett Region, working together building a strong, vibrant and safe community"				
Our	Values				
A C	Accountability: Community:	We accept responsibility for our actions and decisions in managing the regions resources. Building partnerships and delivering quality customer service.			
Ĥ	Harmony:	Our people working cooperatively to achieve common goals in a supportive and safe environment.			
L	Innovation:	Encouraging an innovative and resourceful workplace.			
Е	Ethical Behaviour:	We behave fairly with open, honest and accountable behaviour and consistent decision- making.			
V E	Vision: Excellence:	This is the driving force behind our actions and responsibilities. Striving to deliver excellent environmental, social and economic outcomes.			

SOUTH BURNETT REGIONAL COUNCIL AGENDA

Wednesday, 12 December 2018

ORDER OF BUSINESS:

1.		LEAVE OF ABSENCE1
2.		PRAYERS1
2.	1	PETITIONS1
	2.1.1 mornir	PET - 2553047 - Petition to keep Murgon Swimming Pool open to the public every ng 1
		PET - 2555752 - Petition urging Council to seriously consider their requests to work with the Carew family and other community organisations to provide the necessary vements and care to Carew Park
	2.1.3 playgr	PET - 2551500 - Forwarding a Petition requesting Council construct a multi-aged ound at Bjelke-Peterson Dam Day Use area4
3.		CONFIRMATION OF MINUTES OF PREVIOUS MEETING
	3.1	South Burnett Regional Council Minutes5
4.		DECLARATION OF INTEREST60
5.		PORTFOLIO - ECONOMIC DEVELOPMENT AND CORPORATE PERFORMANCE
	5.1	Economic Development and Corporate Performance Portfolio Report
5.	2	ECONOMIC DEVELOPMENT (ED)61
5.	3	CORPORATE PERFORMANCE (CP)61
	5.3.1 Droug	CP - 2557089 - Council to apply for the proposed projects for submission to the ht Communities Programme61
		CP - 2551367 - Delegations to the Chief Executive Officer under the Heavy Vehicle nal Law (Queensland), Heavy Vehicle (Mass, Dimension and Loading) National ation, Environmental Protection Regulation 2008 - Dated 12 December 201864
	5.3.3	CP - 2556403 - Adoption of the Councillor Conduct Complaints Investigation Policy 82
	5.3.4	CP - 2556511 - Adoption of the Councillor Code of Conduct Policy
	5.3.5	CP - 2556569 - Adoption of the Administrative Action Complaints Management Policy
	5.3.6 Policy	CP - 2556588 - Adoption of Council's Conduct of Council & Committee Meetings
	5.3.7	CP - 2556632 - Adoption of the Acceptable Request Guidelines
	5.3.8	CP - 2556641 - Adoption of the Expenses Reimbursement Policy for Councillors . 142
6.		PORTFOLIO - ROADS & DRAINAGE
	6.1	Roads & Drainage Portfolio Report
7.		PORTFOLIO - COMMUNITY, ARTS, TOURISM AND HEALTH SERVICES
	7.1	Community, Arts, Tourism and Health Services Portfolio Report
8.		PORTFOLIO - PLANNING & PROPERTY
•••	8.1	Planning and Property Portfolio Report
8.		PLANNING (P&LM)
	8.2.1	P&LM - 2345073 - IDAS Material Change of Use Development Permit to Increase nt Extraction Rates for Existing Quarry from <5000t/yr to 100,000t/yr - 1304 Wattlegrove

Road & Half Mile Creek Road, Wattlegrove - L459 FY1925 & L425 FY2482 - MCUI2017/0003 8.2.2 P&LM - 2529551 - Requesting a Negotiated Decision - Material Change of Use for Extractive Industry & Environmentally Relevant Activities at 1551 Manar Road Boondooma -8.3 P - 2555714 - Proposed lease to Motors in Motion Inc over freehold, Council-owned 8.3.1 land, being part of Lot 19 on SP156297, Bunya Avenue, Wondai, to store equipment and hold 8.3.2 P - 2557227 - Proposed lease to Burnett Inland Economic Development Organisation Inc (BIEDO) for commercial space at Council-owned building, 80 Gore Street, Murgon to 9. PORTFOLIO - WATER, WASTE WATER, WASTE MANAGEMENT, SPORT & RECREATION .. 208 9.1 Water, Waste Water, Waste Management, Sport & Recreation Portfolio Report 208 9.2 9.3 9.4 9.4.1 S&R - 2557027 - Adoption of the South Burnett Sport and Recreation Infrastructure PORTFOLIO - NATURAL RESOURCE MANAGEMENT, RURAL SERVICES, PARKS AND 10. Natural Resource Management, Rural Services, Parks and Indigenous Affairs Portfolio 10.1 10.2 NRM&P - 2556723 - Requesting consideration for naming the new Columbarium 10.2.1 NRM&P - 2557036 - Endorsement of a project to provide a signed cycling route 10.2.2 between Yarraman and Kingaroy to link the Brisbane Valley Rail trail (BVRT) to the Kilkivan to 11. 11.1 11.2 11.2.1 12. 13. IS - 2552115 - List of Correspondence Pending Completion of Assessment Report.. 383 13.1 13.2 13.3 13.4 IS - 2556662 - Monthly Works for Queensland (W4Q) Grant Projects Report - Round 13.5 Two 14. 14.1 14.2 CONF - 2556657 - Finalisation of Tenders for Pest Management Services in the South

1. Leave Of Absence

Nil.

2. Prayers

A representative of the Kingaroy District Ministers Association, Reverend David Ferguson, offered prayers for Council and for the conduct of the Council meeting.

2.1 Petitions

2.1.1 PET - 2553047 - Petition to keep Murgon Swimming Pool open to the public every morning

Document Information

- ECM ID 2553047
- Author Executive Assistant

Endorsed By Chief Executive Officer

Date 30 November 2018

Précis

Petition to keep Murgon Swimming Pool open to the public every morning

Summary

A petition has been received requesting Council keep the Murgon Swimming Pool open to the public every morning

Officer's Recommendation

That the petition be received and referred to General Manager Finance for consideration and relevant action.

Financial and Resource Implications

N/A

Link to Corporate/Operational Plan

N/A

Communication/Consultation (Internal/External)

Legal Implications (Statutory Basis, Legal Risks)

N/A

Policy/Local Law/Delegation Implications

N/A

Asset Management Implications

2.1.2 PET - 2555752 - Petition urging Council to seriously consider their requests to work along with the Carew family and other community organisations to provide the necessary improvements and care to Carew Park

Document Information

ECM ID2555752AuthorExecutive AssistantEndorsed
ByChief Executive OfficerDate4 December 2018

Précis

Petition urging Council to seriously consider their requests to work along with the Carew family and other community organisations to provide the necessary improvements and care to Carew Park

Summary

A petition has been received urging Council to seriously consider their requests to work along with the Carew family and other community organisations to provide the necessary improvements and care to Carew Park.

Officer's Recommendation

That the petition be received and referred to General Manager Corporate Services for consideration and relevant action.

Financial and Resource Implications

N/A

Link to Corporate/Operational Plan

N/A

Communication/Consultation (Internal/External)

N/A

Legal Implications (Statutory Basis, Legal Risks)

N/A

Policy/Local Law/Delegation Implications

N/A

Asset Management Implications

2.1.3 PET - 2551500 - Forwarding a Petition requesting Council construct a multi-aged playground at Bjelke-Peterson Dam Day Use area

Document Information

ECM ID	2551500
Author	Executive Assistant
Endorsed By	Chief Executive Officer
Date	9 November 2018

Précis

Forwarding a Petition requesting Council construct a multi-aged playground at Bjelke-Peterson Dam Day Use area.

Summary

A petition has been received requesting Council construct a multi-aged playground at Bjelke-Peterson Dam Day Use area.

Officer's Recommendation

That the petition be received and referred to General Manager Corporate Services for consideration relevant action.

Financial and Resource Implications

N/A

Link to Corporate/Operational Plan

N/A

Communication/Consultation (Internal/External)

N/A

Legal Implications (Statutory Basis, Legal Risks)

N/A

Policy/Local Law/Delegation Implications

N/A

Asset Management Implications

3. Confirmation of Minutes of Previous Meeting

3.1 South Burnett Regional Council Minutes

Précis

Confirmation of Minutes of meeting of the South Burnett Regional Council held in the Warren Truss Chamber, 45 Glendon Street Kingaroy.

Officer's Recommendation

That the minutes of the previous meeting held on Wednesday 21 November 2018 as recorded be confirmed.



Minutes

Of The

General Council Meeting

Held in the Warren Truss Chamber, 45 Glendon Street Kingaroy

On Wednesday 21 November 2018

Chief Executive Officer: Mark Pitt

Ou	Values	
A	Accountability:	We accept responsibility for our actions and decisions in managing the regions resources.
С	Community:	Building partnerships and delivering quality customer service.
H	Harmony:	Our people working cooperatively to achieve common goals in a supportive and safe environment.
l>	Innovation:	Encouraging an innovative and resourceful workplace.
E	Ethical Behaviour:	We behave fairly with open, honest and accountable behaviour and consistent decision- making.
V	Vision:	This is the driving force behind our actions and responsibilities.
E	Excellence:	Striving to deliver excellent environmental, social and economic outcomes.

SOUTH BURNETT REGIONAL COUNCIL MINUTES

Wednesday 21 November 2018

ORDER OF BUSINESS:

1.	LEAVE OF ABSENCE
2. (A)	PRAYERS
2. (B)	PETITIONS
2. (b). reque	1 PET - 2550195 - Forwarding Petition by Residents and Business people of Wondai sting Council to relocate the Christmas tree to Coronation Park
3.	CONFIRMATION OF MINUTES OF PREVIOUS MEETING
3.1	South Burnett Regional Council Minutes
3.2	South Burnett Regional Council Special Meeting Minutes
4.	DECLARATION OF INTEREST
5.	PORTFOLIO - ECONOMIC DEVELOPMENT AND CORPORATE PERFORMANCE
5.1	Economic Development and Corporate Performance Portfolio Report
5.2	ECONOMIC DEVELOPMENT (ED)
5.2.1	ED - 2550680 - Economic Development September 2018 Quarterly Report
5.2.2	ED - 2550678 - Boondooma Homestead Management Advisory Committee Report . 5
5.2.3 Mana	ED - 2551394 - Presentation of the Minutes of the South Burnett Rail Trail gement Advisory Committee (SBRT MAC)
5.3	CORPORATE PERFORMANCE (CP)
	CP - 2539266 - Advising details regarding the Local Government Change nission; the process for submitting Local Government change proposals to the Minister ouncil's key contacts during the LGCC process
5.3.2 Reduc 2011a	CP- 2543168 - Council Delegations from Council to the CEO under the Waste ction and Recycling Act 2011, Integrity Act 2009, Workplace Health and Safety Act and Public Health Regulation 2018
5.3.3 2018.	at the test manage of the risk sector and the sector and the sector at
5.3.4	CP - 2550585 - Meeting Dates for the Ordinary Meetings of Council
5.3.5 Comm	CP - 2551497 - Adoption of proposed projects for submission to the Drought nunities Programme 9
6.	PORTFOLIO - ROADS & DRAINAGE
6.1	Roads & Drainage Portfolio Report9
6.2	ROADS & DRAINAGE (R&D)
6.2.1	R&D - 2550600 - 2019/20 Budget Allocation Murgon CBD Footpath 11
6.3 6.3.1 Monda	DESIGN & TECHNICAL SERVICES (D&TS)
7.	PORTFOLIO - COMMUNITY, ARTS, TOURISM AND HEALTH SERVICES
7.1	Community, Arts, Tourism and Health Services Portfolio Report
8.	PORTFOLIO - PLANNING & PROPERTY
	The second

8.2	PLANNING (P&LM)
8.2.1 Buildi	P&LM - 2543877 - Adoption of Council Policy - Demolish, Remove or Relocation of ng 15
const	P&LM - 2539399 - Request to Change an Existing Approval - remove/ amend opment conditions and update the approved plans and drawings to reflect the ucted outcomes of the Centre approval at 48-50 Coulson St Blackbutt - C2016/0004 - MCU18/0019
8.2.3 RAL(
	P&LM - 2549991 - Request for fee waiver Peace Lutheran Church Hall at 8965 Highway, Benair on Lot 187 FY872
8.3	PROPERTY (P)
8.3.1 for 20	P - 2549645 - Kingaroy State Primary School proposed Pool Entry Fees and Charges 18/2019
8.3.2 Maide	P - 2549775 - Proposed lease to the Maidenwell Community Committee Inc over nwell Sportsground, being part of Lot 16 on SP187861, on Kingaroy-Cooyar Road 28
8.3.3 (KRE Lot 5	P - 2549967 - Approving Kingaroy Regional Enterprise Centre Association Inc CA) request to enter into a sublease with South Burnett Antique Car Club over a part of on SP106946, at 6 Cornish Street Kingaroy
buildi	P - 2550047 - Proposed realignment of boundary between the Nanango office ng and adjoining Nanango Court House to formalise the encroachment of the office ng and carpark onto the adjoining property
8.3.5	P - 2551170 - Proposed lease of land - Proston Boondooma Road - Part of Lot 60 on 4 - Reserve for Recreation to Proston Golf Club
8.3.6 M551	P - 2551172 - Proposed lease of land - 42 Macalister Street, Murgon - Lot 618 on 3 to the Creche and Kindergarten Association of Queensland Ltd
9. 9.1	PORTFOLIO - WATER, WASTE WATER, WASTE MANAGEMENT, SPORT & RECREATION 31 Water, Waste Water, Waste Management, Sport & Recreation Portfolio Report
9.2	WATER & WASTE WATER (W&WW)
9.2.1 for the	W&WW - 2550520 - Requesting Council consider waiving the water connection fees Murgon Sports Association
10. INDIGENO	PORTFOLIO - NATURAL RESOURCE MANAGEMENT, RURAL SERVICES, PARKS AND US AFFAIRS
10.1	Natural Resource Management, Rural Services, Parks and Indigenous Affairs Portfolio t
11.	PORTFOLIO - FINANCE, ICT & HUMAN RESOURCES
11.1	Finance, ICT and Human Resources Portfolio Report
11.2	FINANCE (F)
11.2.1	F -2550439 - Monthly Financial Statements
11.2.2 or Co	F - 2546655 - Isabelle Johnson-Lear Requesting that Council Provide an Exemption ncession on Rates for Property Situated at 4 Mary Street, Kingaroy (Kingaroy Christian /ship) [11549-00000-000]
a Re	F - 2551282 - Cam Barrie on Behalf of Patricia M Barrie Requesting Council Provide duction in Water Consumption Charges for Property at 99 Moore Street, Kingaroy 24-00000-000]
Black	F - 2551171 - Rate Exemptions and Remissions - Additions to Approved List - butt and District Tourism and Heritage Association - 2 Bowman Road, Blackbutt [20101- 0-001]

Cr KM Campbell (Mayor)

12.	CONSIDERATION OF NOTICES OF MOTION
13.	INFORMATION SECTION (IS)
13.1	IS - 2540308 - List of Correspondence Pending Completion of Assessment Report 44
13.2	IS - 2547088 - Delegated Authority Report
13.3	IS - 2550462 - Monthly Road Maintenance Expenditure Report
13.4	IS - 2550454 - Monthly Capital Works Report
13.5 Two	IS - 2550466 - Monthly Works for Queensland (W4Q) Grant Projects Report - Round 45
14.	CONFIDENTIAL SECTION
	CONF - 2550523 - Tenders (SBRC-17/18-18, SBRC-17/18-19 and SBRC-17/18-23) for ad Wet Hire of Plant and Equipment, and Quarry and Road Making Materials
14.2	CONF - 2550611 - Wondai/Murgon Recycled Water Options Assessment
14.3 Reser	CONF - 2550503 - Tender SBRC 17/18-25 Mount Wooroolin, Orana and Scott Street voir Roof Replacements
	CONF - 2550177 - Council to call for tenders for the construction of Nanango Library dministration Building Refurbishment and Modifications
	CONF - 2550044 - Appointment of Successful Tenderer for the Building Asset tion Assessments
	CONF - 2548003 - Consideration of additional budget for hiring Swimming Pool gers for additional hours of operation

Cr KM Campbell (Mayor)

Minutes of the meeting of the South Burnett Regional Council, held in the Warren Truss Chamber, 45 Glendon Street Kingaroy on 21 November 2018 at 9.01am

PRESENT:

Councillors:

Cr KM Campbell (Mayor), Cr RJ Frohloff, Cr GA Jones, Cr DA Potter, Cr TW Fleischfresser, Cr KA Duff, Cr RLA Heil

Council Officers:

Mark Pitt (Chief Executive Officer), Lester Schumacher (General Manager Finance), Peter O'May (General Manager Corporate Services), Aaron Meehan (General Manager Infrastructure)

1. Leave Of Absence

Nil.

2. (a) Prayers

Nil

2. (b) Petitions

2. (b).1 PET - 2550195 - Forwarding Petition by Residents and Business people of Wondai requesting Council to relocate the Christmas tree to Coronation Park

Officer's Recommendation

That the petition be received and referred to staff for consideration and report to Council.

Resolution:

Moved Cr RLA Heit, seconded Cr DA Potter.

That the Officer's Recommendation be adopted.

Carried 7/0 FOR VOTE - Councillors voted unanimously

ATTENDANCE:

Mike Bishop addressed the Council in relation to the proposed Solar Farm.

- 3. Confirmation of Minutes of Previous Meeting
- 3.1 South Burnett Regional Council Minutes

Officer's Recommendation

That the minutes of the previous meeting held on Wednesday 10 October 2018 as recorded be confirmed.

Cr KM Campbell (Mayor) Page 1

Resolution:

Moved Cr RJ Frohloff, seconded Cr TW Fleischfresser.

That the Officer's Recommendation be adopted.

Carried 7/0 FOR VOTE - Councillors voted unanimously

3.2 South Burnett Regional Council Special Meeting Minutes

Officer's Recommendation

That the minutes of the Special meeting held on Wednesday 7 November 2018 as recorded be confirmed.

Resolution:

Moved Cr GA Jones, seconded Cr KA Duff.

That the Officer's Recommendation be adopted

Carried 7/0 FOR VOTE - Councillors voted unanimously

4. Declaration of Interest

The Chief Executive Officer advised that there were three (3) perceived or real conflicts of interest were received prior to the meeting in relation to Items 8.2.3 – 'P&LM – 2409773 - Development Permit – MCU Major Utility (Solar Farm) & RAL(Proposed Access Easement & Subdivision by Lease) Lots 4&5 SP219361 & Lot 228 FTZ37463 - Applicant: Terrain Solar P/L - MCU17/0008 & RAL17/0005', 8.2.4 – 'P&LM – 2549991 - Request for fee waiver Peace Lutheran Church Hall at 8965 Bunya Highway, Benair on Lot 187 FY872' and 9.2.1 – 'W&WW - 2550520 - Requesting Council consider waiving the water connection fees for the Murgon Sports Association' being Cr Frohloff, Cr Campbell and Cr Duff.

One (1) perceived or real conflict of interest was received during the meeting from Cr GA Jones in relation to Item 8.3.2 - 'P - 2549775 - Proposed lease to the Maidenwell Community Committee Inc over Maidenwell Sportsground, being part of Lot 16 on SP187861, on Kingaroy-Cooyar Road'.

CONSIDERATION OF BUSINESS SECTIONS INCLUDING BUSINESS ARISING OUT OF MINUTES OF PREVIOUS MEETINGS

See Business Function Headings

5. Portfolio - Economic Development and Corporate Performance

5.1 Economic Development and Corporate Performance Portfolio Report

Cr KM Campbell (Mayor)

Officer's Recommendation

That Mayor Campbell's Economic Development and Corporate Performance Portfolio Report to Council be received.

Resolution:

Moved Cr KM Campbell, seconded Cr TW Fleischfresser.

That Mayor Campbell's Economic Development and Corporate Performance Portfolio Report to Council be received.

Economic Development

Wide Bay Burnett Regional Growth Forum (Bundaberg)

The Wide Bay Burnett Regional Growth Forum was held in Bundaberg this year and attracted a record crowd of over 200. The event featured a range of presentations with highlights being the Swickers rebuild story and the launch of 'Building the future trade potential of the Wide Bay Burnett' report and summary document.

The importance of insurance and having a comprehensive understanding of insurance coverage was a key takeaway from the Swickers rebuild story. Since the 2016 fires, the business has placed a higher level of importance on items such as insurance and incorporates these activities in to the strategic and operational actions of the business.

The launch of the 'Building the future trade potential of the Wide Bay Burnett' report could be viewed as a game changer in the region, calling for the extension of the Inland Rail to the Port of Bundaberg and investment of over \$2.5 billion in trade generating infrastructure. Analysis shows that this spend would generate over 24,000 jobs and \$6 billion in additional economic activity. The 'Building the future trade potential of the Wide Bay Burnett' report is being discussed with Queensland and Australian Government to develop support for implementation.

BIEDO, with the assistance of DSDMIP, once again hosted the bus trip. The bus was a great networking opportunity and these trips never fail to disappoint. Everything from cosmetics sales to forward strategy and a little Pork Jerky thrown in, the opportunity to discuss regional activity and debrief on the day's events was once again appreciated by all. Great job BIEDO.

South Burnett Storm & Economic Recovery

Three intense storm cells crossed the region on 11 October, causing major damage to public infrastructure, crops and property. Council's Disaster Management Group was activated and shortly after the Disaster Recovery Group was activated. The Economic Recovery Working Group immediately sent communication to Working Group members and held a Working Group meeting in Kumbia on 22 October. The South Burnett storm triggered Category B support under Natural Disaster Relief Recovery Arrangement (NDRRA) enabling agricultural producers affected between 11-14 October 2018, access to concessional loans and subsidies.

Economic Development Australia National Economic Development Conference (Rockhampton)

Council's Economic Development Officer attended the National Economic Development Conference held in Rockhampton. The event attracts Economic Development practitioners from across Australia annually, integrating industry relevant products/services, key learnings and sharing of stories from other parts of Australia and the National Economic Development Awards.

Food Horizon

The event where artisan food producers came together to share development stories and hurdles and be inspired by those from outside the region who have done it before was well received. The local produce grazing table served for lunch will be remembered for a long time and the calibre of

Cr KM Campbell (Mayor)

speakers at the Brisbane marketing supported event meant that attendees were able to generate new ideas and identify potential collaboration partners for new opportunities and markets. Attendees have also had the opportunity to follow up with key speakers for individual consultation on business growth. Actions are currently being delivered post event with measurement of activity and subsequent impact expected to be reported to the Food Horizon event to be held in October 2019.

Community Recovery Workshops (Brisbane)

The Queensland Government hosted two major Economic, Social and Human Recovery Workshops in Brisbane in October, attended by Economic Development staff as part of the continued learning for Disaster Recovery roles. The first day's workshop reviewed communications and community relationships in a Masterclass facilitated by a Community Development professional from Western Australia. The second day was the Queensland Community Recovery Forum with attendance from across Queensland. This event had multiple speakers and provided great insight to some of the activities being undertaken in other areas and the actions of Government in supporting communities, especially post disaster.

DSDMIP Economic Development Practitioners Network & TiQ Trade & Investment Group (Maryborough)

Council's Economic Development staff supported the second regional practitioners network meeting hosted by Queensland Government Department of State Development, Manufacturing, Infrastructure & Planning (DSDMIP). This event was a great opportunity to get some more detail on the 'Building the future trade potential of the Wide Bay Burnett' report directly from Bundaberg Regional Council representatives and hear of the activity that is occurring across the Wide Bay Burnett region.

Corporate Performance:

Council's Annual Report for 2017/18

At the Special Meeting of Council earlier this month, the Annual report 2017/18 was adopted pursuant to section 182 of the Local Government Regulation 2012. This document is Council's report card to our community and stakeholders on our performance, achievements and planned activities. I would like to take this opportunity to highlight some information within the report.

During 2017/18 Council:

- developed the Corporate Plan 2018/19 to 2022/23;
- reviewed and adopted the South Burnett Disaster Management Plan;
- developed and commenced the 2020 South Burnett Economic Development Strategy;
- developed and implemented the Fraud and Corruption Prevention Management Framework;
- actioned 1,478 animal management requests;
- emptied 13,839 wheelie bins every week;
- generated 17,400m3 of mulch from green waste disposal at our tips;
- gravel re-sheeted 65km of unsealed roads;
- spent \$5.750 million on road maintenance and \$12.557 million on construction including roads, drainage, footpaths and bridges.

Hard copies of the report are available for viewing and purchase at Council's customer service centres with an electronic version available on Council's website. I encourage the community peruse the report.

Customer Contact Statistics

Customer Contact staff work across the six (6) customer service centres in the region handling telephone, email and over the counter enquiries. Over the past three (3) months, staff have answered telephone enquiries in the following categories:

Cr KM Campbell (Mayor)

Branch	Number
Corporate Services – Corporate / Social Performance, Environment, Waste, NRM Parks and Planning Land Management	4825
Finance – Finance, Procurement, Rates, Property Management, Information Technology	2441
Infrastructure – Roads, Drainage, Water / Waste Water, Design	1077
Executive Services – Economic Development, Office of the Mayor and Chief Executive Officer	450
Non Council related enquiry	548

Mayor's Community Christmas Luncheon

I would like to extend an invitation to our community to come along to the Mayor's Community Christmas Luncheon on Friday 7 December at 12noon in the Kingaroy Town Hall. This year's guest speaker will be Matt Golinski who is a highly regarded professional chef, accomplished food writer and popular motivational speaker. Tickets are on sale now for \$25 per person and can be purchased at any Council customer service centre. All proceeds from this event will be used to purchase food vouchers which will be donated to local service providers to pass onto South Burnett families in need this Christmas. This is a popular event so I encourage everyone who is wanting to come along to purchase tickets early to avoid being disappointed if sold out.

> Carried 7/0 FOR VOTE - Councillors voted unanimously

5.2 Economic Development (ED)

Officer's Report

5.2.1 ED - 2550680 - Economic Development September 2018 Quarterly Report

Officer's Recommendation

That Council accept the South Burnett Economic Development Quarterly Report - September 2018 and allow public distribution.

Resolution:

Moved Cr KA Duff, seconded Cr RJ Frohloff.

That the Officer's Recommendation be adopted.

Carried 7/0 FOR VOTE - Councillors voted unanimously

5.2.2 ED - 2550678 - Boondooma Homestead Management Advisory Committee Report

Officer's Recommendation

That Council receive the minutes of the Boondooma Homestead Management Advisory Committee (MAC) meetings held on 7 August and 9 October, 2018.

Cr KM Campbell (Mayor)

Resolution:

Moved Cr KA Duff, seconded Cr DA Potter.

That the Officer's Recommendation be adopted.

Carried 7/0 FOR VOTE - Councillors voted unanimously

5.2.3 ED - 2551394 - Presentation of the Minutes of the South Burnett Rail Trail Management Advisory Committee (SBRT MAC)

Officer's Recommendation

That Council receive the Minutes of the South Burnett Rail Trail Management Advisory Committee held on 2 August 2018, 6 September 2018, 4 October 2018 and 1 November 2018.

Resolution:

Moved Cr RLA Heit, seconded Cr KA Duff.

That the Officer's Recommendation be adopted.

FORESHADOWED MOTION

Cr KM Campbell foreshadowed that if the Motion on the floor failed he would move

That a full review of the Rail Trail MAC and Boondooma MAC be undertaken with a report to be brought back to a future Council Meeting.

> The ORIGINAL MOTION was PUT and LOST 3/4 FOR VOTE - Cr DA Potter, Cr KA Duff, Cr RLA Heit

AGAINST VOTE - Cr KM Campbell (Mayor), Cr RJ Frohloff, Cr GA Jones, Cr TW Fleischfresser

Foreshadowed Motion Moved:

As foreshadowed Cr KM Campbell moved and seconded Cr TW Fleischfresser.

That a full review of the Rail Trail MAC and Boondooma MAC be undertaken with a report to be brought back to a future Council Meeting.

> Carried 7/0 FOR VOTE - Councillors voted unanimously

5.3 Corporate Performance (CP)

Officer's Report

5.3.1 CP - 2539266 - Advising details regarding the Local Government Change Commission; the process for submitting Local Government change proposals to the Minister and Council's key contacts during the LGCC process

Cr KM Campbell (Mayor)

Officer's Recommendation

That the South Burnett Regional Council maintain a divisional system for the election of Councillors for the 2020 Local Government Quadrennial Election.

Resolution:

Moved Cr DA Potter, seconded Cr KA Duff.

That the Officer's Recommendation be adopted.

Carried 6/1 FOR VOTE - Cr KM Campbell (Mayor), Cr RJ Frohloff, Cr GA Jones, Cr DA Potter, Cr KA Duff, Cr RLA Heit AGAINST VOTE - Cr TW Fleischfresser

5.3.2 CP- 2543168 - Council Delegations from Council to the CEO under the Waste Reduction and Recycling Act 2011, Integrity Act 2009, Workplace Health and Safety Act 2011and Public Health Regulation 2018

Officer's Recommendation

That pursuant to section 257 of the Local Government Act 2009 Council:

- delegate the exercise of the powers contained in Schedule 1 of the Instruments of Delegation attached to this resolution as Appendixes, to the Chief Executive Officer. These powers must be exercised subject to any limitations contained in Schedule 2 of the attached Instruments of Delegation.
- 2. repeal all prior resolutions delegating the same powers to the Chief Executive Officer.

Resolution:

Moved Cr RJ Frohloff, seconded Cr KA Duff.

That the Officer's Recommendation be adopted.

Carried 7/0 FOR VOTE - Councillors voted unanimously

5.3.3 CP - 2542048 - Minutes of the Audit Committee Meeting held on Thursday 4 October 2018.

Officer's Recommendation

That Council receive the minutes of the Audit Committee Meeting held on Thursday 4 October 2018.

Resolution:

Moved Cr RLA Heit, seconded Cr GA Jones.

That the Officer's Recommendation be adopted.

Carried 7/0 FOR VOTE - Councillors voted unanimously

Cr KM Campbell (Mayor) Page 7

5.3.4 CP - 2550585 - Meeting Dates for the Ordinary Meetings of Council

Officer's Recommendation

That Council:

- 1. Fix the day and time for the ordinary meetings of South Burnett Regional Council as the third Wednesday of the month (except for the June and December meetings which will be the second Wednesday) commencing at 9.00am.
- 2. Adopt the dates, times and locations for Council meetings to December 2019 as follows:

Date	Time	Location
Wednesday 16 January 2019	9.00am	Warren Truss Chamber Glendon Street Kingaroy
Wednesday 20 February 2019	9.00am	Warren Truss Chamber Glendon Street Kingaroy
Wednesday 20 March 2019	9.00am	Warren Truss Chamber Glendon Street Kingaroy
Wednesday 17 April 2019	9.00am	Warren Truss Chamber Glendon Street Kingaroy
Wednesday 15 May 2019	9.00am	Warren Truss Chamber Glendon Street Kingaroy
Wednesday 12 June 2019	9.00am	Warren Truss Chamber Glendon Street Kingaroy
Wednesday 17 July 2019	9.00am	Warren Truss Chamber Glendon Street Kingaroy
Wednesday 21 August 2019	9.00am	Warren Truss Chamber Glendon Street Kingaroy
Wednesday 18 September 2019	9.00am	Warren Truss Chamber Glendon Street Kingaroy
Wednesday 16 October 2019	9.00am	Warren Truss Chamber Glendon Street Kingaroy
Wednesday 20 November 2019	9.00am	Warren Truss Chamber Glendon Street Kingaroy
Wednesday 11 December 2019	9.00am	Warren Truss Chamber Glendon Street Kingaroy

Cr KM Campbell (Mayor)

Resolution:

Moved Cr RJ Frohloff, seconded Cr DA Potter.

That the Officer's Recommendation be adopted.

Carried 7/0 FOR VOTE - Councillors voted unanimously

5.3.5 CP - 2551497 - Adoption of proposed projects for submission to the Drought Communities Programme

Officer's Recommendation

That Council adopt the proposed projects for submission to the Drought Communities Programme:

- "Rural Road Gravel Re-sheeting" \$500,000 To assist rural property owners conducting their business through the rural transport corridors.
- "On-Farm Improvements" \$250,000 To assist rural property owners to invest in on-farm improvements to minimise the impact of drought and prepare for future business impacts.
- "Durong Truck Breakdown Infrastructure Improvements" \$100,000 To assist rural property owners and commercial transport operators.
- "Rural Community Infrastructure Upgrade" \$150,000 To support social cohesion and inclusion activities in our rural communities;
 - Wondai showgrounds grandstand renovations;
 - Maidenwell sportsground toilet & power upgrades; and
 - Hivesville water standpipe installation.

Resolution:

Moved Cr KA Duff, seconded Cr RLA Heit

That the Officer's Recommendation be adopted.

Carried 7/0 FOR VOTE - Councillors voted unanimously

6. Portfolio - Roads & Drainage

6.1 Roads & Drainage Portfolio Report

Officer's Recommendation

That Cr Jones's Roads & Drainage Portfolio Report to Council be received.

Resolution:

Moved Cr GA Jones, seconded Cr DA Potter.

That Cr Jones's Roads & Drainage Portfolio Report to Council be received.

Cr KM Campbell (Mayor)

Construction Crews - Oct/Nov Works:

Niagara Rd – Reconstruction of sealed and unsealed road – Council construction crews have commenced on the upgrade of Niagara Rd with widening of the road formation and drainage pipe extensions currently underway.

Mant St/ Alford St, Kingaroy (TIDS) – Concrete Footpath – Installation of a new concrete footpath linking the Kingaroy State School in Alford St to the High School access in Markwell St is to commence in November.

Blackbutt Drainage Improvements – Stormwater pipes have been ordered and the concrete crew is anticipating commencing work early December.

Logan St, Kingaroy - Road upgrade work is to commence in November on Logan St.

Maintenance Crews - Works Planned for Nov/Dec:

Maintenance Grading – Heavy Formation Beutel's Rd Nords Rd Redtank Rd Youngman Rd

Gravel Resheeting Memerambi Barkers Creek Rd Coverty Rd

Storm Damage

Tree mulching crews have commenced work on various roads removing fallen branches and trees resulting from the October storms

Completed - Oct Work:

Construction Crews:

Haly St, Wondai – Installation of Pedestrian Bridge – The new pedestrian footbridge has been installed.

Fitzroy St, Kingaroy (TIDS) – Concrete Footpath – Installation of a new concrete footpath near St Marys School has been completed.

Maintenance Crews - Heavy Formation Grading & Gravel Resheeting:

Jorgensens Rd Weeks Rd Memerambi Barkers Creek Rd – Grading only (Resheet underway) Rex Shultzs Rd Contract Work – Oct/Nov:

Rogers Drive roundabout – Kingaroy

The final stage of asphalt works has been completed, and the roundabout is now open.

A small section of Rogers Drive has also been resurfaced in conjunction with the roundabout work. Street lighting has been installed. Landscaping is largely completed

RMPC:

Mundubbera-Durong Rd - shoulder grading on narrow sections has been completed

Bunya Hwy, Kingaroy Barkers Creek Rd, and Kingaroy Cooyar Rd - shoulder grading at various locations is underway on these roads.

Pavement repairs on various roads are to commence this month in preparation for the annual bitumen reseal programme.

Carried 7/0 FOR VOTE - Councillors voted unanimously

6.2 Roads & Drainage (R&D)

Officer's Reports

6.2.1 R&D - 2550600 - 2019/20 Budget Allocation Murgon CBD Footpath

Officer's Recommendation

That Council allocate \$500,000 from its infrastructure renewal budget and allocate \$500,000 from its next round of "Works for Queensland" for the replacement of the Murgon CBD footpath in its 2019/20 budget.

Resolution:

Moved Cr KA Duff, seconded Cr DA Potter.

That the Officer's Recommendation be adopted.

Carried 7/0 FOR VOTE - Councillors voted unanimously

ADJOURNMENT:

Motion:

Moved Cr GA Jones, seconded Cr DA Potter.

That the meeting adjourn for a Citizenship Ceremony and Moming Tea.

Carried 7/0 FOR VOTE - Councillors voted unanimously

CITIZENSHIP CEREMONY:

During the adjournment a Citizenship Ceremony was held for,

Rogel Batenga Brittany O'Neill Aaron Castro Darlene Castro Alexa Casto

RESUMPTION:

Motion:

Moved Cr RJ Frohloff, seconded Cr RLA Heit.

That the meeting resume at 11.02am with attendance as previous to the adjournment.

Carried 7/0 FOR VOTE - Councillors voted unanimously

6.3 Design & Technical Services (D&TS)

Officer's Reports

6.3.1 D&TS – 2550599 - Minutes of the Traffic Advisory Committee Meeting held on Monday 10 September 2018

Officer's Recommendation

That Council receive the minutes of the Traffic Advisory Committee held on Monday 10 September 2018.

Resolution:

Moved Cr GA Jones, seconded Cr TW Fleischfresser.

That the Officer's Recommendation be adopted.

Carried 7/0 FOR VOTE - Councillors voted unanimously

7. Portfolio - Community, Arts, Tourism and Health Services

7.1 Community, Arts, Tourism and Health Services Portfolio Report

Officer's Recommendation

That Cr Potter's Community, Arts, Tourism and Health Services Portfolio Report to Council be received.

Resolution:

Moved Cr DA Potter, seconded Cr GA Jones.

That Cr Potter's Community, Arts, Tourism and Health Services Portfolio Report to Council be received.

Community:

South Burnett Libraries

During Mental Health Week in October, the Nanango library displayed a range of books to support good mental health. Also on display were printouts from the Queensland Health website under this year's theme of 'Value Mental Health, six steps to help achieve good mental health'. In addition

the Kingaroy Library partnered with a mental health expert to present an interactive discussion on the topic.

This month at the 'South Burnett Unpacked' economic development session held in Nanango, the Nanango library staff delivered an information session about the extensive range of services and programs offered through the library. Participants were keen to let library staff know that this session was engaging and informative.

The South Burnett Mums and Bubs Information Support Group sessions continue to be held at the Kingaroy Library after Rhyme Time each Monday. New Mums are given the opportunity to meet other new mums and share experiences. Guest speakers present information to the group on various aspects of health and safety for young children and I encourage any new mums or carers of babies to come along.

World Nursery Rhyme this week 19-23 November is in full swing with the Nanango Library holding a special Story time today at 10.30am where there will be singing of rhymes and finger plays, finishing off with a craft to take home.

The artist of the month program in our libraries has been well received by library patrons and I would like to extend an invitation to local artists to exhibit their artwork in Kingaroy and Nanango libraries for 2019. This program has been very popular so I encourage anyone who is interested to make contact with the libraries as soon as possible.

Who doesn't love a free card making workshop, especially at this time of year? Well the Murgon library has the answer hosting a workshop on 29 November. Spaces are limited and bookings are essential.

November is National Novel Writing Month and the Kingaroy Library provided an opportunity for local budding writers to participate in a 'write-in' session held weekly at the Kingaroy Library. The sessions encourage aspiring writing writers and emerging authors to write. Thanks to local author Imogene Nix who is the mentor for our region.

As the year draws to a close the Kingaroy Library will hold their annual 'Groups Christmas Gettogether' on Tuesday 4 December at 9.30am. This is an acknowledgment and thank you to community members who make up the nine (9) different groups that meet regularly at the library, some weekly and some monthly. Over 50 people are expected to attend. Attendees have been invited to be creative and come in their best Christmas hats. There will be live entertainment with a surprise invited entertainer. The morning will conclude with a morning tea.

4610 Partnerships for Kids

This passionate group of professionals volunteering their time, skill and knowledge continue to meet regularly to discuss and implement local partnership programs to build the literacy and numeracy skills of the children in our community. As the Council representative on this group my role is to promote and advocate for early childhood literacy and numeracy support from the various levels of government and service providers.

Community Grants Program

The Community Grants Program, in the lead up to Christmas, is very busy supporting our local not for profit community groups organising Christmas carnivals and carol events. Council supports, through Community Grants Program, the following Christmas events:

Event	Sponsorship
Blackbutt Community Christmas Carnival	\$2,000 cash contribution
Nanango Community Christmas Carols. Breakup Party and Hangi	\$1,500 cash contribution
Kumbia Christmas Carnival	\$1,200 cash contribution
Kingaroy Christmas Camival	up to \$2,000 in-kind services

Kingaroy Community Carols by Candlelight	\$1,500 cash contribution
Proston Lions Community Christmas Camival	\$500 cash contribution
Wondai Christmas Carnival	Anticipated application for up to \$2,000 in- kind services
Murgon Christmas Carnival	up to \$2,000 in-kind services

Tourism Update:

Over the past month there has been work undertaken to align the hours of operation for the South Burnett Visitor Information Centre (VIC) network across region. The five (5) Council operated VICs now open 9am to 4pm Monday to Friday and 9am to 1pm weekends and public holidays. This alignment will make it easier for locals and tourists to plan their visit.

The last 'destination event' of 2018 rock 'n' rolled in October. 'Waterhole Rocks' was held in Nanango and this year visitors arrived in the region earlier to enjoy an extra day or two (2) in the South Burnett.

Arts Update:

I am excited to announce that Council is partnering with Arts Queensland to host a consultation forum on 11 December at the Kingaroy Town Hall supper room from 3.30pm to 6.30pm. Council will host organisations, groups, associations and individuals to come together and share their insights and views on how the arts, cultural and creative sector can best deliver positive social and economic outcomes for Queensland. This forum will provide a regional response to the Queensland Government's Creating Queensland's Future: 10-Year Roadmap for the arts, cultural and creative sector discussion paper. I would like to encourage anyone who has an interest in the arts to come along.

A free family storm recovery bbg will be hosted by South Burnett Regional Council this Sunday from 11.00am to 2.00pm for all those affected by the storm event in our region. All welcome. There will be information sessions held on the day and it is being catered for by the Coolabunia P&C.

> Carried 7/0 FOR VOTE - Councillors voted unanimously

8. Portfolio - Planning & Property

8.1 Planning and Property Portfolio Report

Officer's Recommendation

That Cr Fleischfresser's Planning and Property Portfolio Report to Council be received.

Resolution:

Moved Cr TW Fleischfresser, seconded Cr KA Duff.

That Cr Fleischfresser's Planning and Property Portfolio Report to Council be received.

Property

Property Section has been assisting the new pool managers with pool plant operations and maintenance to ensure water quality in the pools is safe for our swimmers. New water testing device called a Waterlink Spintouch photometer has recently been purchased. This device requires one water sample to be collected and within 60 seconds the test results are uploaded into DataMate software and analysed to display results and recommend precise treatment instructions.

This device is an advanced system for precise use of wet chemistry testing and removes any guessing or adjusting of chemical results. The data is then kept and analysed by Council's Property staff and pool managers.

Property Section has engaged a local electrician to assist in the electrical upgrades to Ringsfield house to stop further black outs and disruptions to the café. The large outdoor shade sails were damaged in the recent storm events and will be replaced in coming weeks.

> Carried 7/0 FOR VOTE - Councillors voted unanimously

8.2 Planning (P&LM)

Officer's Reports

8.2.1 P&LM - 2543877 - Adoption of Council Policy - Demolish, Remove or Relocation of Building

Officer's Recommendation

That Council adopt the policy to Demolish, Remove or Relocate Buildings.

Resolution:

Moved Cr TW Fleischfresser, seconded Cr RJ Frohloff.

That the Officer's Recommendation be adopted.

Carried 7/0 FOR VOTE - Councillors voted unanimously

8.2.2 P&LM - 2539399 - Request to Change an Existing Approval - remove/ amend development conditions and update the approved plans and drawings to reflect the constructed outcomes of the Centre approval at 48-50 Coulson St Blackbutt -MCUC2016/0004 - MCU18/0019

Officer's Recommendation

That Council:

Approve the minor change request and make changes to the conditions of approval as follows:

Stage 1 Development Permit Conditions

Amended Plans GEN1. Prior

Prior to the issue of a development permit for building work or operational work related to stage 1 of this approval, the applicant must submit to Council for approval amended proposal plans identifying the following amendments:

- (a) A maximum road frontage setback to Coulson Street of 3 metres;
- (b) A minimum of 65% of the Coulson Street façade of Stage 1 as glass;

(c) Provision of pedestrian shelter at the Coulson Street frontage of buildings (Muir Street frontage need not comply) in compliance with Probable Solution S11.7 of the Nanango Planning Scheme 2006, specifically:

- minimum width of 3.2 metres; or otherwise replicating the width for (ii) adjoining buildings, but not more than 600mm off the kerb, and
- head-height clearance of 3.0 to 4.2 metres above pavement height; (11)
- Provision of pedestrian shelter at the Coulson Street frontage of buildings (c) (Muir Street frontage need not comply), specifically:
 - Minimum width of 3.2m; or otherwise replicating the width for adjoining buildings; and
 - Head height clearance of 3.0m to 4.2m above pavement height; ii.
- Property access sufficient to allow servicing for an Articulated Vehicle (AV); (d)
- Car parking for Stage 1 in compliance with the car parking rates required by the (e)
- Nanango Shire Planning Scheme 2006, as specified by Condition ENG 5; Gross floor area must remain no greater than 499sqm for Stage 1 (f)
- The amended plans/drawings must be submitted to Council for approval by the Chief

Executive Officer. The amended plans/drawings, when approved by the Chief Executive Officer, will be the approved plans/drawings forming part of this approval and a stamped copy will be returned to the applicant. The development must be carried out in general accordance with the approved plans/drawings.

General GEN2.

GEN4

- The subject site must be developed generally in accordance with the plans and information submitted with the application as amended by these conditions:
- PROPOSED STAGE 01 SITE PLAN Drawing Number DA 01.03 Issue P Z dated 3/8/2016 December 2016
- PROPOSED STAGE 01_ROOF PLAN Drawing Number DA 01.04 Issue P Z dated 3/8/2016 December 2016
- PROPOSED STAGE 01_ELEVATIONS Drawing Number DA 01.05 Issue P Z dated 3/8/2016 December 2016
- PROPOSED STAGE 01 ELEVATIONS Drawing Number DA 01.06 Issue P Z dated 3/8/2016 December 2016
- SECTION Drawing Number DA 02.09 Issue P dated 3/8/2016

Development in Stages

Unless otherwise varied by a subsequent Development Permit for a Material Change of GEN3. Use, develop the site in accordance with the staging identified on the approved plans, in numeric order.

Further Development Permits

- The development herein approved for Stage 1 must not start until the following development permits have been issued and complied with as required:
 - Development Permit for Building Work:
 - Development Permit for Operational Work;
 - Development Permit for Plumbing and Drainage Work.
- The applicant must submit a completed Permit to Work on Council Roads-Footpaths GEN5. Application form available from http://www.southburnett.gld.gov.au/infrastructure-roadsand-drainage for approval by Council before commencing and works within the Council road reserve (i.e., in this case, the required property access).
- GEN6. All works, including the repair or relocation of services (Telstra, lighting) must be completed at no cost to Council.
- GEN7. Dust prevention measures must be undertaken to ensure that dust does not cause a nuisance to occupiers of adjacent properties.
- GEN8. Maintain the site in a clean and orderly state at all times.

GEN9.	Any new earthworks or structures are not to concentrate or impede the natural flow o
	water across property boundaries and onto any other lots.
Complian GEN10.	ce Assessment All conditions of this approval must be satisfied prior to Council issuing a Compliance Certificate for the commencement of the use, and it is the applicant's responsibility to notify Council to inspect compliance with conditions.
	A Compliance Certificate fee will be charged, with payment required prior to Counci approval of the associated documentation requiring compliance assessment.
Amalgam	ation
MCU1.	Prior to the commencement of use, the applicant must amalgamate the subject lots, Lo 8 on SP105981 and Lot 9 on RP32384, into one allotment and submit evidence of such to Council.
Fencing	
MCU2.	Provide a minimum 1.8m high screen fence along the side and rear property boundaries of the site, tapered to 1.2m in height over a length of 4m toward Coulson Street and Muir Street frontages.
MCU3.	Read frontage fonces or walk are not permitted. Submit to Council for endorsement external details of the building, façade treatment and materials with colours and finishes that are not reflective materials, generally consistent with the approved plans and drawings.
	Elevations with a Road Frontage, should present an attractive design and interface to any pedestrian environment and may include light boxes/ public artwork or similar (Muir Road Frontage) that contributes to an appropriate and active streetscape frontage.
	Note: This condition is imposed to reflect the changes to the plans which have limited opportunity for landscaping and activation through tenancy access from a major road frontage.
Lighting MCU4.	Design all external lighting in accordance with AS4282-1997 "Control of the Obtrusive Effects of Outdoor Lighting".
	Artificial illumination is not to cause a nuisance to occupants of nearby premises and any passing traffic. Direct security and flood lighting away from adjacent premises to minimise the protrusion of light outside the street.
Landscap	ing
MCU5.	A detailed landscaping plan propared in accordance with Planning Scheme Policy No. - Landscaping must be submitted to Council for Compliance Accossment prior to any work commencing on site.
	Landscaping must be planted, maintained and irrigated in accordance with the approved Landscaping Plan prior to commoncoment of the use.
	A detailed landscaping plan prepared in accordance with Planning Scheme Policy No.5 - Landscaping (for both Stages) must be submitted to Council for Compliance Assessment prior to any work commencing on site. Landscaping must be planted, maintained and irrigated in accordance with the approved Landscaping Plan prior to commencement of the use.

Muir Street Frontage fencing is to be shown on the landscape plan and must be a minimum 60% transparent and no greater than 1.5m in height (where combined with retaining walls, the same height limit applies). Landscaping, lighting and pedestrian wayfinding are to be outlined on the plans.

Refuse Storage Collection

- MCU6. Any areas that are dedicated for the collection and/or storage of solid waste on the premises must be:
 - (a) level;
 - (b) provided with impervious hard stand and drained; and
 - (c) screened from view from the street or adjoining properties.
- MCU7. Dedicated refuse bin areas must be provided for the washing out of the refuse bins and:
 - (a) all tap outlets must be fitted with backflow prevention devices;
 - (b) the floor areas must be drained to sewer; and
 - (c) must be covered so that water not associated with the washing out process (e.g. rainfall) does not enter the sewer.

Property Access ENG1. Prope

Property access shall be provided in accordance with the details in table S2.7 – Design and Construction Standards of the Nanango Shire Council IPA Planning Scheme; and IPWEAQ standard Drawing No. RS-051 Driveways Heavy Duty Vehicle Crossing, Type A, with dimension W1 being the greatest of:

- (a) 6.0m; and
- (b) the minimum value necessary to meet the swept path requirements of the Articulated Vehicle (AV) as defined in AS/NZS 2890.2.
- ENG2. Only one access to the site will be permitted, which must be from Muir Street.
- ENG3. Fencing, landscaping, signs and letterboxes must not impede sight lines for vehicles entering or leaving the site or travelling along Muir Street.

ENG4. Road works and entrances must be constructed so as to:

- remove all disused vehicle entrances and reinstate kerbing consistent with the adjacent kerb profile;
- (b) permit all vehicles to enter and leave the site in a forward gear;
- (c) avoid a trip hazard to pedestrians; and
- ensure that low-clearance vehicles can clear the cross-over pavement upon entering and leaving the property

Car Parking & Manoeuvrability

ENG5. The applicant must provide line-marked vehicular parking spaces for Stage 1 in accordance with the requirements of Schedule 1 and Table S1.1 of the Nanango Shire IPA Planning Scheme, comprising of:

- (a) Twenty-five (25) spaces for B99 vehicles including one (1) disabled bay, in compliance with the requirements of the current version of AS/NZS 2890.1; and
- (b) one (1) parking space to suit an Articulated Vehicle (AV) in compliance with the requirements of the current version of AS/NZS 2890.2.
- ENG6. The applicant must provide the number of marked car parking spaces at Stage 2 for B99 vehicles including one (1) disabled bay as required by Schedule 1 and Table S1.1 of the Nanango Shire IPA Planning Scheme, or otherwise submit a technical report that provides an assessment of; and justification for another proposed number of car parks, for compliance assessment by Council's General Manager of Infrastructure.
- ENG7. As part of a separate development application for an Operational Works permit, the applicant must provide a Signage and Linemarking Plan for compliance assessment by

Council's General Manager of Infrastructure and install the traffic management devices required in accordance with the *Manual of Uniform Traffic Control Devices* (MUTCD); ensuring that the plan provides for the use of vehicles, pedestrians and mobility aids for disabled access. Driveways and vehicular parking areas must be adequately sign-posted including indicating combined usage by pedestrians and vehicles.

- ENG8. Disabled car parks shall be designed and constructed in accordance with the requirements of the current version of AS/NZS 2890.6.
- ENG9. All driveways, vehicle manoeuvring areas and turning radii shall be designed and constructed in all other respects in accordance with the requirements of Table S2.7 *Design and Construction Standards* of the Nanango Shire IPA Planning Scheme and the current version of AS/NZS 2890.1 for a B99 vehicle, except that the turning radii and areas used by the HRV to service refuse collection and the AV to services goods delivery including the Muir Street access, internal driveways, parking and manoeuvring areas shall be designed and constructed in accordance with the requirements of the current version of AS/NZS 2890.2 to suit both the HRV and AV as appropriate.
- ENG10. As part of a separate application for an Operational Works permit, the applicant must provide for compliance assessment by Council's General Manager of Infrastructure, DWG format drawings demonstrating the turning templates required to both enter and exit the property at the proposed cross-over in a forward direction and to enter and exit: (a) all proposed parking bays using a B99 class vehicle, meeting the requirements of
 - Australian Standard AS/NZS 2890.1, including a clearance of 300mm to both sides of the turning path as required by clause B3.2 of AS/NZS 2890.1
 - (b) the proposed parking bays for a HRV and an AV as defined in AS/NZS 2890.2; including a clearance of 300mm to both sides of the turning path as required by clause 5.4 of AS/NZS 2890.2.
- EGN11. Kerbing associated with the car parking bays shall be low enough to provide for clearance under vehicles as a B99 swept vehicle path protrudes over them.
- ENG12. Car parking areas and internal driveways shall be constructed, drained and surfaced with either asphaltic concrete or reinforced concrete; or where such surfacing exists but is damaged, repaired to the requirements of the Nanango Shire IPA Planning Scheme or another standard agreed to by Council's General Manager of Infrastructure, so as to minimise dust emissions, erosion and sediment run-off. The construction and design shall be in accordance with the relevant part of current version of either AS 2890 or AS/NZS 2890 and to the requirements of the Nanango Shire IPA Planning Scheme.

Roads

- ENG13. Any alterations or improvements to roads must be designed and constructed in accordance with the requirements of the Nanango Shire IPA Planning Scheme and of the MUTCD.
- ENG14. The applicant must submit all required engineering drawings related to roadworks for compliance assessment to Council's General Manager of Infrastructure under a separate development application for an Operational Works permit.

Kerb and Channel

ENG15. Any damage to existing kerb & channel must be repaired or replaced to a profile matching the existing profile in Coulson Street and Muir Street as appropriate, for the full road frontages of Lot 8 SP105981 and Lot 9 RP32384.

Footpaths

ENG16. The Applicant must construct a concrete footpath at least 2.0m wide along the frontage of Lot 9 on RP32384 (the western side of Muir Street between Coulson Street and joining to the existing footpath) at Stage 1 in accordance with the details in IPWEA

Standard Drawing RS-065. Concrete Pathway Construction Details, and the requirements of Table S2.7 – Design and Construction Standards of the Nanango Shire IPA Planning Scheme.

ENG17. Kerb ramps complete with TGSIs must be installed at Stage 1 at locations agreed to by Council in accordance with IPWEA Standard Drawing RS-090. A kerb ramp must be provided adjacent to all disabled car parking bays to provide access to the footpath if they are required to be through kerb and channel.

Water Supply

- ENG18. The proposed development must connect to Council's reticulated water supply system at the nearest practicable location as advised by Council's General Manager of Infrastructure and in accordance with Schedule 2, Division 3.2 – Design and Construction Standards, Table S2.10 of the Nanango Shire IPA Planning Scheme and the South-east Queensland Water Supply & Sewerage Design & Construction Code (SEQ Code) requirements at no cost to Council.
- ENG19. The applicant must advise Council of its expected water supply demand for Stages 1 and 2 and any water reticulation main upgrades required to meet this additional demand must be installed at no cost to Council.
- ENG20. Design details and engineering drawings required to comply with water supply conditions, prepared and certified by a RPEQ Civil Engineer must be submitted for compliance assessment to Council's General Manager of Infrastructure.
- ENG21. All required water supply works will be subject to approval under a separate development application for an Operational Works permit.

Sewerage

- ENG22. The proposed development shall connect to Council's sewerage system at the nearest practicable location as advised by Council's General Manager of Infrastructure and in accordance with Schedule 2, Division 3.2 Design and Construction Standards, Table S2.10 of the Nanango Shire IPA Planning Scheme and the South-east Queensland Water Supply & Sewerage Design & Construction Code (SEQ Code) requirements. at no cost to Council.
- ENG23. Engineering drawings required to comply with sewerage conditions including required changes to Council's sewers, prepared and certified by a RPEQ Civil Engineer must be submitted for compliance assessment to Council's General Manager of Infrastructure.
- ENG24. All required sewerage works will be subject to approval under separate development application for an Operational Works permit.
- ENG25. Buildings must not be located over the existing sewer, or the existing sewer must be relocated through the site so that it is clear of proposed buildings.

Building Over and Adjacent to Sewer

- ENG26. Relocation or alteration of Council's existing sewer passing through Lot 9 RP 32384 and Lot 8 SP105981 necessary to comply with the requirements of MP1.4 Building over or near relevant infrastructure, will be subject to a separate development application for an Operational Works permit.
- ENG27. Where vehicular access pavement is proposed to be built over an existing or proposed sewer, construction jointed sections must be incorporated to facilitate future Council access for maintenance/service purposes. The joints shall be located symmetrically about the centre-line of the sewer and at least 600mm apart. The location of the existing sewer may be inferred from the location of the nearest manholes to each side of the pavement.

Trade Waste Facilities

ENG28. Trade waste facilities to service any food processing must be provided by the applicant at its cost, in compliance with Council's Trade Waste Management Policy.

Stormwater

- ENG29. The stormwater drainage system serving the site including all surface, underground and roof water components must be designed in accordance with the requirements of the *Queensland Urban Drainage Manual* (QUDM) for Level III roof and allotment drainage and certified by a RPEQ engineer; and so that the development will not make material changes to the pre-development location, duration, frequency or concentration of overland stormwater flow at the point of discharge to all downstream properties including road reserves. In the event that a material change to the pre-development stormwater flows will occur, the applicant must produce evidence to the satisfaction of Council's General Manager of Infrastructure of a lawful right as to the method for stormwater discharge over the downstream land.
- ENG30. The development must have as its Lawful Point of Discharge, the stormwater manhole provided by Council opposite the south-western corner of lot 8 SP105981 which shall be nominated in the Stormwater Management Plan and shown on the drawings submitted for compliance assessment to Council's General Manager of Infrastructure as part of a development application for an operational works permit.
- ENG31. All stormwater drainage systems, including all surface, underground and roof water components:
 - (a) shall effectively drain all stormwater falling onto the proposed development to Council's stormwater manhole, rain water tanks, or another lawful point of discharge agreed to by Council's General Manager of Infrastructure;
 - (b) shall enable the post-development flows at the point of discharge to all downstream properties including road reserves to remain consistent with the predeveloped case; and
 - (c) shall be designed such that no restriction to existing or developed stormwater flow from upstream properties or ponding of stormwater within upstream properties occurs as a result of the development.

ENG32. The Applicant must submit for Stage 1 an on-site Stormwater Management Plan (SMP) report for Compliance Assessment by Council's General Manager of Infrastructure, indicating drainage paths for all roofed and impervious areas. The on-site SMP shall also provide the following:

- (a) Hydraulic design for all 1% AEP and 50% AEP AR&R design storms from 5 minutes to 450 minutes duration; and provision of all software data files for both pre-development and post-development scenarios
- (b) Preliminary design showing sizes, levels and location of all proposed pipes and channels; on-site storage tanks; roof drainage, gully pits, manholes and field inlets, etc.;
- (c) Details of all pre and post development flows; and
- (d) Details of any cut or fill required to direct stormwater to a lawful point of discharge.
- ENG33. Detailed engineering design drawings of the proposed stormwater system showing plans and longitudinal sections for stormwater infrastructure, including hydraulic grade lines, stormwater flow rates and velocities, proposed locations and details of all stormwater pipelines, manholes, gully pits, field inlet pits, culverts, channels, on-site detention/ retention tanks and/or detention basins including inlet and outlet details, guttering and downpipes must be submitted for compliance assessment to Council's General Manager of Infrastructure under a separate development application for an Operational Works permit.

Cr KM Campbell (Mayor) Page 21

- ENG34. All stormwater systems must be constructed in accordance with the approved drawing details before commencing any approved use.
- ENG35. Any damage to existing stormwater infrastructure shall be repaired or replaced equivalent to its existing condition or better at no cost to Council.
- ENG36. Any new earthworks, landscaping, pavements or structures shall not concentrate or impede the natural flow of water across property boundaries and onto any other properties or road reserve.

Earthworks

ENG37. Any proposed earthworks shall be undertaken in accordance with the Urban Locality Code, Element (g) within the Nanango Shire IPA Planning Scheme Part 3 Division 2 unless approved separately under a Development Permit for Operational Works; and strictly in accordance with the requirements of Australian Standard 3798; other relevant Australian Standards; and accepted engineering Codes of Practice and Industry Guidelines. A certificate of quality and uniformity of fill shall be provided by the Supervising RPEQ for all filled areas.

Standard of Works

ENG38. Works shall be constructed generally in accordance with the specification requirements outlined in Aus-Spec #1 and the IPWEAQ Standard Drawings unless otherwise agreed by Council's General Manager of Infrastructure.

Maintenance Bond

ENG39. A Maintenance Bond, equal to 5% of the total cost of construction of the civil works, including landscaping where applicable, must be lodged with the Council for a period of twelve (12) months from the date of acceptance "on maintenance" of any donated assets which are the subject of an Operational Works application.

Advice

- ADV1. All engineering designs submitted to Council for compliance assessment approval must be certified by an appropriate Registered Professional Engineer of Queensland.
- ADV2. Council will check its existing water supply system to determine whether any reticulation upgrades are necessary to meet the water supply and firefighting demand from the development, for which it will require advice from the applicant on its expected demand at Stages 1 and 2. A water connection upgrade may be required at Stage 1 based on the applicant's requirements and this will be at the applicant's cost.
- ADV3. The applicant is advised that the existing water mains passing the site along Coulson Street and Muir Street are of asbestos cement manufacture and appropriate safety measures and methodology are required when working at or near these mains. All live works including new connections and capping off of any connection no longer required will be carried out by Council at the applicant's cost.
- ADV4. Any work over or adjacent to Council's sewerage infrastructure, including the construction/rebuilding/alteration of buildings, pavements, or other structures; and filling or excavation of material is subject to the requirements of the Queensland Development Code MP1.4 Building over or near relevant infrastructure.
- ADV5. The proposed sewerage relocation concept in Lenecon drawing No. S-0131617-01 Revision A dated 10/6/2015, "Sewer Diversion" is not acceptable and it is expected that the sewer will require relocation along the northern boundaries of Lot 9 RP 32384 and Lot 8 SP105981.
- ADV6. It is expected that Muir Street from the intersection with Coulson Street to the northern boundary of Lot 9 RP32384 will require resurfacing with AC in order to meet the additional service requirements of the proposed development.

- ADV7. At the time of application for Operational Works approval and before construction works may commence, the applicant will be required to submit the following design drawings for compliance assessment by Council's General Manager of Infrastructure: roadworks plans, cross-sections, typical detailed cross-section and pavement (a)
 - design details;
 - (b)Water supply internal reticulation plans and design details;
 - Sewerage layout plans, longitudinal sections and design details; (c)
 - Stormwater layout plans longitudinal sections and design details; (d)
 - Landscaping plan and detailed planting schedule; (e)
 - (f) Electricity layout; and
 - Environmental management works. (q)
- ADV8. The coordinate system to be adopted for drawings submitted by the applicant in relation to future and completed operational works shall be GDA94 MGA Zone 56.
- ADV9. Council expects that as-constructed revisions of all drawings submitted for operational works will be provided in DWG or DXF format and one (1) hard copy wet-signed on reinforced paper or film; and in accordance with the IPWEAQ Asset Design As Constructed (ADAC) Guidelines for Creation and Submission of ADAC XML Files. All text should be easily legible at A3 size.
- ADV10. State Planning Policy (July 2014) Appendix 3 Table B does not require any water quality treatment within Council's region since no population centres exceed 25,000 people; and there are no requirements in Council's Planning Scheme, but the proponent is encouraged to provide such facilities on its site and if required to meet its General Environmental Duty. However, Council will not accept such facilities as donated assets, due to the potential maintenance burden.
- ADV11. In analysing the stormwater system to meet QUDM Level III requirements, calculation of the contribution to on-site detention (OSD) volumes of roofwater should not assume that more than Q20 flow is contributed to the OSD, unless the roofwater design (gutters and downpipes) has actually been designed to contribute a greater amount (for example, if these are designed for Q100).
- Stormwater calculations should not assume that rainwater tank retention storage ADV12. contributes to the required detention volume.
- ADV13. The applicant should consider the effects of any proposed Stage 2 works (should they be approved) upon the stormwater management plan for the site. Provision for Stage 2 stormwater drainage works at stage 1 such that minimal modification of Stage 1 works would be required has the potential for saving significant costs.
- Stage 2 Preliminary Approval Conditions GEN1.
 - Subject to the requirements of the planning scheme in effect at the time, an amended proposal for Stage 2 must be submitted to Council for assessment and must comply with the following requirements:
 - A maximum road frontage setback to Coulson Street of 3 metres;
 - A minimum of 65% of the Coulson Street facade of Stage 1 as glass;
 - Provision of pedestrian shelter at the Coulson Street frontage of buildings (Muir Street frontage need not comply) in compliance with Probable Solution S11 Nanango Planning Scheme 2006, specifically:
 - minimum width of 3.2 metres; or otherwise replicating the width for adjoining buildings, but not more than 600mm off the kerb, and
 - head-height clearance of 3.0 to 4.2 metres above pavement height;
 - Gross floor area must remain no greater than 923 sqm for the combined total of Stage 1 and Stage 2.

Further Development Permits

- GEN2. The development herein given preliminary approval for Stage 2 must not start until the required development permits have been issued and conditions complied with, particularly:
 - Development Permit for Material Change of Use.

Car Parking & Manoeuvrability

ENG1. The applicant must provide the number of marked car parking spaces at Stage 2 for B99 vehicles including one (1) disabled bay as required by Schedule 1 and Table S1.1 of the Nanango Shire IPA Planning Scheme, or otherwise submit a technical report that provides an assessment of; and justification for another proposed number of car parks, for compliance assessment by Council's General Manager of Infrastructure.

Sewerage

- ENG2. Buildings must not be located over the existing sewer, or the existing sewer must be relocated through the site so that it is clear of proposed buildings.
- ENG3. Engineering drawings required to comply with sewerage conditions including required changes to Council's sewers, prepared and certified by a RPEQ Civil Engineer must be submitted for compliance assessment to Council's General Manager of Infrastructure.
- ENG4. All required sewerage works will be subject to approval under separate development application for an Operational Works permit.

Trade Waste Facilities

ENG5. Trade waste facilities to service any food processing must be provided by the applicant at its cost, in compliance with Council's Trade Waste Management Policy.

Stormwater ENG6.

- The Applicant must submit at Stage 2 an amended on-site Stormwater Management Plan (SMP) report based upon the approved Stage 1 report, for Compliance Assessment by Council's General Manager of Infrastructure, indicating drainage paths for all roofed and impervious areas. The on-site SMP shall also provide the following:
 - (a) Hydraulic design for all 1% AEP and 50% AEP AR&R design storms from 5 minutes to 450 minutes duration; and provision of all software data files for both pre-development and post-development scenarios
 - (b) Preliminary design showing sizes, levels and location of all proposed pipes and channels; on-site storage tanks; roof drainage, gully pits, manholes and field inlets, etc.;
 - (c) Details of all pre and post development flows; and
 - (d) Details of any cut or fill required to direct stormwater to a lawful point of discharge.

Advice - Both Stages

- ADV1. Section 85 (1)(a) of the *Planning Act 2016* provides that, if this approval is not acted upon within the period of six (6) years the approval will lapse.
- ADV2. This development approval does not authorise any activity that may harm Aboriginal Cultural Heritage. Under the Aboriginal Cultural Heritage Act 2003 you have a duty of care in relation to such heritage. Section 23(1) provides that "A person who carries out an activity must take all reasonable and practicable measures to ensure the activity does not harm Aboriginal Cultural Heritage." Council does not warrant that the approved development avoids affecting Aboriginal Cultural Heritage. It may therefore, be prudent for you to carry out searches, consultation, or a Cultural Heritage. The Act and the associated duty of care guidelines explain your obligations in more detail and should be consulted before proceeding. A search can be arranged by visiting

https://www.datsip.qld.gov.au and filling out the Aboriginal and Torres Strait Islander Cultural Heritage Search Request Form.

ADV3. Infrastructure charges are now levied by way of an infrastructure charges notice, issued pursuant to Section 119 of the *Planning Act* 2016.

Appeal Rights

ADV4. Attached for your information is a copy of Chapter 6 of the *Planning Act 2016* as regards Appeal Rights.

Resolution:

Moved Cr TW Fleischfresser, seconded Cr GA Jones.

That the Officer's Recommendation be adopted.

Carried 7/0 FOR VOTE - Councillors voted unanimously

DECLARATION OF CONFLICT OF INTEREST:

Cr Roz Frohloff declared a conflict of interest (as defined in section 175D of the *Local Government Act 2009)* in agenda item 8.2.3 - 'P&LM - 2409773 - Development Permit - MCU Major Utility (Solar Farm) & RAL (Proposed Access Easement & Subdivision by Lease) Lots 4&5 SP219361 & Lot 228 FTZ37463 - Applicant: Terrain Solar P/L - MCU17/0008 & RAL17/0005'

Cr Frohloff's sister Joan Price and brother in law Carl Price are adjoining property owners and have signed a petition objecting to this project.

Cr RJ Frohloff voluntarily left the meeting at 11:32am while the matter was discussed and voted on.

8.2.3 P&LM - 2409773 - Development Permit - MCU Major Utility (Solar Farm) & RAL(Proposed Access Easement & Subdivision by Lease) Lots 4&5 SP219361 & Lot 228 FTZ37463 - Applicant: Terrain Solar P/L - MCU17/0008 & RAL17/0005

Officer's Recommendation

It is recommended the application for Material Change of Use for *Major Utility* (Solar Farm) and Reconfiguring a Lot (Access Easement and Subdivision by Lease) be refused on the following grounds:

- (1) Approval of the proposed development would conflict with or compromise the achievement of the following principles of the Wide Bay Burnett Regional Plan:
 - (a) Principle 2.4 in that it does not manage, maintain or enhance the regional landscape, with respect to the removal of good quality agricultural land, such that it contributes toward the Region's liveability or economy.
 - (b) Principle 3.4 in that it does not protect the Region's primary production areas to ensure their continuing contribution to the economy.
- (2) Approval of the proposed development would conflict with or compromise the achievement of the following principles of the State Planning Policy:

- (a) State Interest Agriculture (1) in that the proposed development does not promote or enhance agriculture and agricultural development in important agricultural areas.
- (b) State Interest Agriculture (2) in that the proposed development does not protect Class A GQAL for sustainable agricultural use because it will have an avoidable unacceptable impact for 50 years, which is a time frame akin to being irreversible.
- (c) State Interest Agriculture (4)(d) in that the proposed development would not promote growth in agricultural production and a strong agriculture industry as it does not facilitate opportunities for co-existence with development that is complementary to agricultural uses that do not reduce agricultural productivity.
- (3) Approval of the proposed development would conflict with or compromise the achievement of the following Desired Environmental Outcomes of the Planning Scheme for the Shire of Kingaroy (Amendment No. 1) 2006:
 - (a) DEO (a) in that it does not protect the Region's land resources from adverse effects from disturbance in the short-term;
 - (b) DEO (d) in that it does not protect the economic value of good quality agricultural land or promote its sustainable use for the Region;
 - (c) DEO (e) in that it does not provide benefit to, or fulfils an economic demand, from the community.
- (4) Approval of the proposed development would conflict with the following provisions of the Rural Locality Code:
 - (a) Overall outcome (iii) in that there is not a demonstrable need for it, particularly on the proposed site, such that it would support rural activities and rural communities.
- (5) Approval of the proposed development would conflict with the following provisions of the Natural Features and Resources Overlay Code (element (f)):
 - (a) Specific outcome (1) in that while the use does not involve the "permanent" alienation of GQAL, to the extent it is "temporary", a 50-year period is an unacceptable long term loss of the land (akin to permanency) for productive rural use of the soil.
 - (b) Specific Outcome (2) in that the Applicant has failed to sufficiently demonstrate that:
 (i) the land is not actually GQAL;
 - (ii) the development is for farm restructuring to optimise productive usage;
 - (iii) the development is essential for better management of land and water resources to prevent degradation or waste;
 - (iv) there is an overriding community need in terms of public benefit for the proposal and the proposal cannot be located on alternative sites that are not identified as GOAL.

Resolution:

Moved Cr TW Fleischfresser, seconded Cr DA Potter.

That the Officer's Recommendation be adopted.

Carried 6/0 FOR VOTE - Councillors voted unanimously ABSENT. DID NOT VOTE - Cr RJ Frohloff

ATTENDANCE:

Cr RJ Frohloff returned to the meeting at 11.47am Cr GA Jones left the meeting at 11.49am Cr GA Jones returned to the meeting at 11:51am

DECLARATION OF CONFLICT OF INTEREST:

Cr KM Campbell (Mayor) declared a conflict of interest (as defined in section 175D of the Local Government Act 2009) in agenda item 8.2.4 - 'P&LM - 2549991 - Request for fee waiver Peace Lutheran Church Hall at 8965 Bunya Highway, Benair on Lot 187 FY872

Cr Campbell has family members on the executive of the church and is a former member of that Church.

Cr Campbell voluntarily left the meeting at 11:51am while the matter was discussed and voted on.

The Deputy Mayor assumed the chair.

P&LM - 2549991 - Request for fee waiver Peace Lutheran Church Hall at 8965 8.2.4 Bunya Highway, Benair on Lot 187 FY872.

Officer's Recommendation

That Council refuse the request from the Peace Lutheran Church to waive the application fee of \$547.00 for the development application to remove the church hall from the site at 8965 Bunya Highway, Benair.

Resolution:

Moved Cr TW Fleischfresser, seconded Cr KA Duff.

That the Officer's Recommendation be adopted.

Lost 1/5 FOR VOTE - Cr TW Fleischfresser AGAINST VOTE - Cr RJ Frohloff, Cr GA Jones, Cr DA Potter, Cr KA Duff, Cr RLA Heit ABSENT. DID NOT VOTE - Cr KM Campbell (Mayor)

Motion:

Moved Cr DA Potter, seconded Cr RLA Heit.

That South Burnett Regional Council allows the exception to waive the fee of \$547 for the development application to remove the church hall from the site at 8965 Bunya Highway, Benair for the following reason:

The confusion generated by the Land Heritage Register listing.

Carried 5/1 FOR VOTE - Cr RJ Frohloff, Cr GA Jones, Cr DA Potter, Cr KA Duff, Cr RLA Heit AGAINST VOTE - Cr TW Fleischfresser ABSENT. DID NOT VOTE - Cr KM Campbell (Mayor)

In accordance with Section 260(d) of the Local Government Regulation 2012 if a Councillor present fails to vote, the Councillor is taken to have voted in the negative.

ATTENDANCE:

Cr KM Campbell (Mayor) returned to the meeting at 12:11pm and resumed the chair.

8.3 Property (P)

Officer's Reports

8.3.1 P - 2549645 - Kingaroy State Primary School proposed Pool Entry Fees and Charges for 2018/2019

Officer's Recommendation

That Council declines Kingaroy State Primary School request to pay a reduced fee for school children to gain entry to Kingaroy Swimming Pool.

Resolution:

Moved Cr TW Fleischfresser, seconded Cr RLA Heit.

That the Officer's Recommendation be adopted.

Carried 7/0 FOR VOTE - Councillors voted unanimously

DECLARATION OF CONFLICT OF INTEREST:

Cr GA Jones declared a conflict of interest (as defined in section 175D of the Local Government Act 2009) in agenda item 8,3.2 P - 2549775 - Proposed lease to the Maidenwell Community Committee Inc over Maidenwell Sportsground, being part of Lot 16 on SP187861, on Kingaroy-Cooyar Road

Cr Jones is President of the Maidenwell Community Committee.

Cr Jones voluntarily left the meeting at 12.16pm while the matter was discussed and voted on.

8.3.2 P - 2549775 - Proposed lease to the Maidenwell Community Committee Inc over Maidenwell Sportsground, being part of Lot 16 on SP187861, on Kingaroy-Cooyar Road

Officer's Recommendation

That Council enter into a lease with the Maidenwell Community Committee for the continued occupation of a shed at the Maidenwell Sportsground for the benefit of the community.

Resolution:

Moved Cr TW Fleischfresser, seconded Cr KA Duff.

That the Officer's Recommendation be adopted.

Carried 6/0 FOR VOTE - Councillors voted unanimously ABSENT. DID NOT VOTE - Cr GA Jones

Cr KM Campbell (Mayor) Page 28

ATTENDANCE:

Cr GA Jones returned to the meeting at 12:17pm

8.3.3 P - 2549967 - Approving Kingaroy Regional Enterprise Centre Association Inc (KRECA) request to enter into a sublease with South Burnett Antique Car Club over a part of Lot 5 on SP106946, at 6 Cornish Street Kingaroy

Officer's Recommendation

That Council approve Kingaroy Regional Enterprise Centre Association Inc's (KRECA) to enter into a sublease with the South Burnett Antique Car Club for an area of approximately 54 square metres to construct and occupy a 6 x 9m storage shed.

Resolution:

Moved Cr TW Fleischfresser, seconded Cr DA Potter.

That the Officer's Recommendation be adopted.

Carried 7/0 FOR VOTE - Councillors voted unanimously

8.3.4 P - 2550047 - Proposed realignment of boundary between the Nanango office building and adjoining Nanango Court House to formalise the encroachment of the office building and carpark onto the adjoining property

Officer's Recommendation

That Council acquire the area of land encroached by Council facility by realigning the boundary between Lot 346 on SP276543 and Lot 185 on FY1534.

Resolution:

Moved Cr TW Fleischfresser, seconded Cr RJ Frohloff.

That the Officer's Recommendation be adopted.

Carried 7/0 FOR VOTE - Councillors voted unanimously

8.3.5 P - 2551170 - Proposed lease of land - Proston Boondooma Road - Part of Lot 60 on BO424 - Reserve for Recreation to Proston Golf Club

Officer's Recommendation

That Council enter into a lease with the Proston Golf Club for the continued operation of the Proston Golf Course for the benefit of the community.

Resolution:

Moved Cr KA Duff, seconded Cr TW Fleischfresser.

That the Officer's Recommendation be adopted.

Carried 7/0 FOR VOTE - Councillors voted unanimously

8.3.6 P - 2551172 - Proposed lease of land - 42 Macalister Street, Murgon - Lot 618 on M5513 to the Creche and Kindergarten Association of Queensland Ltd

Officer's Recommendation

That Council enter into a lease with the Crèche and Kindergarten Association of Queensland Ltd for the continued operation of the C&K Murgon Community Kindergarten for the benefit of the community.

Resolution:

Moved Cr TW Fleischfresser, seconded Cr KA Duff.

That the Officer's Recommendation be adopted.

Carried 7/0 FOR VOTE - Councillors voted unanimously

ADJOURNMENT:

Motion:

Moved Cr DA Potter, seconded Cr RJ Frohloff.

That the meeting adjourn for lunch.

Carried 7/0 FOR VOTE - Councillors voted unanimously

RESUMPTION:

Motion:

Moved Cr RLA Heit, seconded Cr GA Jones.

That the meeting resume at 1.10pm with attendance as previous to the adjournment.

Carried 7/0 FOR VOTE - Councillors voted unanimously

9. Portfolio - Water, Waste Water, Waste Management, Sport & Recreation

9.1 Water, Waste Water, Waste Management, Sport & Recreation Portfolio Report

Officer's Recommendation

That Cr Frohloff's Water, Waste Water, Waste Management, Sport & Recreation Portfolio Report to Council be received.

Resolution:

Moved Cr RJ Frohloff, seconded Cr DA Potter.

That Cr Frohloff's Water, Waste Water, Waste Management, Sport & Recreation Portfolio Report to Council be received.

Deakin Street Water Main Replacement - Nanango Stage 2 Chester St commenced on 19th September and is 60% complete

Watt Street Water Main Replacement - Murgon Water main construction commenced on 20 August and is 100% complete

Future works:

Brisbane Street Water Main Replacement - Nanango Works programmed to start in December

Middle Road Water Main Replacement – Proston Works Programmed to start October 29

Reen Street Main Replacement - Kingaroy Works Programmed to start December 5

Class A Recycled Water Plants – Murgon and Wondai Wondai and Murgon recycle water scheme options have been developed.

Hydrant Maintenance

Ongoing hydrant testing and maintenance is being undertaken as time permits across all towns within the region. All areas have been completed except Kingaroy which has now completed approx. 40 %

Dam Levels

Dam levels have had inflows however water restrictions within all town water supplies in the South Burnett Region will remain at Level 3 restriction levels until significant inflows to the major dams are received.

Hivesville Standpipe

The identified site for Hivesville Standpipe, network analysis has confirmed water supply and signal reception is good.

> Carried 7/0 FOR VOTE - Councillors voted unanimously

9.2 Water & Waste Water (W&WW)

Officer's Reports

DECLARATION OF CONFLICT OF INTEREST:

Cr KA Duff declared a conflict of interest (as defined in section 175D of the *Local Government Act* 2009) in agenda item 9.2.1 - W&WW - 2550520 - Requesting Council consider waiving the water connection fees for the Murgon Sports Association.

Cr Duff is the chair of the Murgon Sports Association.

Cr Duff voluntarily left the meeting at 1.14pm while the matter was discussed and voted on.

9.2.1 W&WW - 2550520 - Requesting Council consider waiving the water connection fees for the Murgon Sports Association

Officer's Recommendation

That Council accepts the request from the Murgon Sports Association to waive the water connection fees of \$1,490.

Resolution:

Moved Cr RJ Frohloff, seconded Cr GA Jones.

That the Officer's Recommendation be adopted.

Carried 6/0 FOR VOTE - Councillors voted unanimously ABSENT, DID NOT VOTE - Cr KA Duff

ATTENDANCE:

Cr KA Duff returned to the meeting at 1.16pm

- 10. Portfolio Natural Resource Management, Rural Services, Parks and Indigenous Affairs
- 10.1 Natural Resource Management, Rural Services, Parks and Indigenous Affairs Portfolio Report

Officer's Recommendation

That Cr Duff's Natural Resource Management, Rural Services, Parks and Indigenous Affairs Portfolio Report to Council be received.

Resolution:

Moved Cr KA Duff, seconded Cr RJ Frohloff.

That Cr Duff's Natural Resource Management, Rural Services, Parks and Indigenous Affairs Portfolio Report to Council be received.

Natural Resource Management:

Weed Control

October rainfall allowed Pest management contractors to commence lantana control at Tarong, Proston, Abbeywood, Speedwell and Hivesville. Tree pear treatment continued in Benair and Hivesville, Proston and Speedwell. Cats Claw Creeper was treated at Carroll Nature Area reserve and Kingaroy Heights Environmental area.

Equipment loan

Feral animal traps were provided in Nanango and Gordonbrook areas and a monitoring carnera in the Maidenwell area.

The loan of quick spray trailers enabled landholders to undertake an additional 115 hours of weed control targeting Giant Rats Tail Grass and Lantana. Rabbit traps were used by landholders in Coolabunia.

Regional Wild Dog and Feral Pig Control Program

During October there were 60 dog baits provided to landholder/s in the Proston and Nanango areas. In addition, there was 12 Doggone dog baits delivered to the Cobbs Hill area.

Rabbit Control

Rabbits were trapped and injected with Calici virus on properties in the Coolabunia area.

Wandering Livestock

Councils stock route officer attended to reports of wandering livestock in Ballogie, Kingaroy, Booie, Wooroolin, Wilksdale and Windera areas.

Stock Route Grazing permits

Council stock route officer received and approved one stock route grazing permit in October.

Pest Management Services tender

A tender briefing session was held at the Wondai Council chambers on the 10th October. Tender submission period closed on 26 October, applications will now be assessed with a recommendation report to be submitted to Council at the December meeting.

Proston Flying fox roost

Botanists and wildlife researchers have been engaged to assess the roost and its location to determine management options available, the risks associated with each option and their potential for success.

Information has been disseminated via media and factsheets regarding health and biosecurity concerns raised by residents.

An information session was held at Proston Town hall on 20 November with presentations from Queensland health and veterinary epidemiologist from Biosecurity Queensland to discuss concerns regarding Hendra Virus and Lyssa Virus.

Parks:

Kingaroy, Kumbia and Maidenwell areas

October was busier than normal for Kingaroy Parks staff with clean up from the severe hail storm at the Coolabunia Saleyards and the D'Aguilar Hwy Rest Area. Also a little outside their normal routine was the request to assist with maintenance work on the old Black Bean tree and gardens at Boondoorna Hornestead. With the recent storm rain across the region the mowing program is now in full swing across all areas. Planting of the new roundabout at the entrance to Kingaroy on the D'Aguilar Hwy and replacement of Security camera's in Memorial Park.

Cr KM Campbell (Mayor)

Page 33

Wondai, Murgon and Proston areas

There has been a focus on the Wondai main street in readiness for the Christmas camival. The erection of the Christmas Tree is planned for next week as well as street decorations. General mowing and maintenance occurring in all areas.

Nanango, Blackbutt and Maidenwell areas

Remembrance day banners were erected. Maidenwell received a clean-up for the music weekend. Recent rain has the general mowing and maintenance in full swing across all areas.

Saleyards:

The saleyards were extensively damaged by a severe hail storm on the 11 October. The office was damaged when a large tree fell on the eastern side of the building and many of the trees within the compound were stripped and the debris was scattered all through the facility. The underground power mains between the main switch board and the Ergon supply pole were destroyed as a result of a lightning strike. This power surge also destroyed a pump and some of the flood lights.

Council staff and contractors have undertaken repairs to the facility and managed to restore it to a usable state however further work is still required to return it to pre-storm condition.

Dams:

Boondooma

Fishing Freshwater conducted the Golden Lure fishing tournament at Boondooma on the 19-21 October this was a very well run event with 47 teams participating. This event is a semiprofessional event with a heavy focus on family involvement over 250 people attended this event. This event boosted accommodation bookings and Kiosk takings. Very positive feedback was received back to Dam staff by organisers and competitors.

Yallakool

The Bjelke-Petersen fish stocking committee held their fishing competition on the 6 October this has returned after a 5year break. They received 270 nominations for the weekend which was a pleasing and successful result for the committee.

Monthly Visitor Numbers (Facility Usage Report October)

	Boondooma		Yalla	kool
4	2017	2018	2017	2018
Cabins	126	167	239	282
Bunkhouse	290	530	N/A	N/A
Powered Sites	274	207	499	580
Unpowered Camping	982	1777	246	363

Both Dams received a small flow following the recent rain event on the 11-14 October. Boondooma Dam reached 42% Bjelke-Petersen Dam reached 17.7%

Airports

The annual technical inspection of the Kingaroy Airport has been scheduled for November. The procurement process for the W4Q(2) project to the replacement of the old WW2 Hanger roof has been finalised with work starting 19th November.

Rail Trail

The procurement process on behalf of the Ambassadors of the BVRT to undertake maintenance work between Blackbutt and Moore has been completed. Blackbutt Sand and Gravel has been

successful with their quote and works to the value of \$50,000 will start in the coming weeks. The funding was provided to the ambassadors by the QLD Department of Main Roads, (rail corridor) section.

The Wondai counter for the South Burnett Rail Trail for the month of October was 1620.

Rural:

The BlazeAid Camp is finishing up this week. The Mayor and I attended a Thankyou Dinner with around 110 people at the Campsite. We handed out South Burnett hampers to all of the workers. Kingsley Grove donated two bottles of wine for the Coordinator, John Lillico and we presented Lynne Walters, John's assistant, with flowers. A local Church group provided Aldi vouchers to the value of \$100 for all of the farming families that attended on the night.

There were enough for all of the families that BlazeAid helped and we will make sure the other vouchers are distributed to the remaining farmers. A big thank you has been extended to the Kingaroy Men's Shed for coordinating the meals and to the Kingaroy Vintage Machinery Club for providing the venue.

BlazeAid have worked on 53 properties, cleared 45kms of fences and repaired 41kms. They have cleared debris on 82 acres of land and provided 503 days worth of volunteer labour. The locals have provided 14 teams of caterers to feed the workers and these teams have provided 589 meals. It has been a huge effort from a lot of people. John Lillico said that the devastation in our region was the worst he has seen at any BlazeAid camp and that this community is the best community he has ever worked with.

I think this whole effort has really given our farmers a tremendous help along and I would like to say another huge thank you to everyone involved. BIEDO and Council are coordinating a luncheon this coming Sunday at the Coolabunia School for farmers. There will be a free meal and information available to help any farmers who have been affected by any of the past severe weather events.

> Carried 7/0 FOR VOTE - Councillors voted unanimously

11. Portfolio - Finance, ICT & Human Resources

11.1 Finance, ICT and Human Resources Portfolio Report

Officer's Recommendation

That Cr Heit's Finance, ICT and Human Resources Portfolio Report to Council be received.

Resolution:

Moved Cr RLA Heit, seconded Cr DA Potter.

That Cr Heit's Finance, ICT and Human Resources Portfolio Report to Council be received.

Financial Reports to 31 October 2018

Operating Budget

The financial reports presented to this meeting are as at 31 October 2018.

All financial indicators are in within target or exceeding target in the case of the Operating Ratio.

Statement of Financial Positon

In terms of the Statement of Financial Position or the Balance Sheet the numbers are also as at 31 October.

Cash levels will improve particularly up to the close of discount (7 November), this result will be reflected in the November report.

Capital Expenditure

Actual expenditure together with committed costs at the end of October is \$6.14m.

External Audit

The audited 2017/18 Financial Statements were unqualified and signed off by the Queensland Audit Office.

Works for Queensland

Total expenditure along with committed expenditure to date on all projects currently is \$3.042m.

Road Maintenance Total expenditure plus committed expenditure across the region as of reporting date is \$2.014m.

Other Projects

- The budget managers are currently working on the second quarter review of the 2018/19 financial year budget. While this is a little early, the review coincides with the Christmas period and a time when staff traditionally start to take recreation leave. The revised budget will be on the agenda for consideration at the January 2019 General Meeting.
- Some underlying reports have been prepared to facilitate the first meeting for the preparation
 of the 2019/2020 financial year budget with that meeting to be held today following the
 General Meeting.

Carried 7/0 FOR VOTE - Councillors voted unanimously

11.2 Finance (F)

Officer's Reports

11.2.1 F -2550439 - Monthly Financial Statements

Officer's Recommendation

That the Monthly Financial Report as at 31 October 2018 be received and noted.

Cr KM Campbell (Mayor) .

Page 36

	Description	Fatteula	SBRC's Target	Status	s Oct-18
Cash Ratio	Numear of months operating accanditure covered by total cash held	Cash Held (Total Operating Expense - Depresention)/Number of Periods	Target greater trian or equal to 1 months		+ 35
Operating Cash Ratio	Number of months operating schendlure covered by working cean held	Gash if eid – Restructed Cash (Total Operating Expense – Deprectation)/Number of Periods	Target greater than or squality il months		19 19
Current Ratio (Nonking Capital Ratio)	The measures the actor, to which Council has flow desets area which to meet short error than cell obligations.	¢turrent hastet Avrent habilities	Target petween 2.3.6.4 D	*	ŝ
Funded Long Term Llabilities	Percentage of Restricted Cash and Long Term Leab thes backed by Cash	Cash Held Restricted Cash + Non – Curren Borrowings	Target preater than of equal to 56%.	×	88%
Debt Servicing Ratio	This indicates Council's ability to meet current debt instaments with recourtent revenue	l ntorest ärpaue + loon Redemption. **** Des des beiden	$^{\rm T}$ anget less them or equal to 13%	\$	3.3%
Cash Balance - \$M	Total Cash livel Council held	a para operations proventee Cash Held at Period End	Target greater than or equal to \$23M	¥	34.86
Debt to Asset Ratio	To what event our debt will be covered by total assets	Current and Non – Current Loans ToutAssets	Target less than or equal to 12%	¥	3,896
Operating Performance Ratio	Ting ratio provides an indeation of Councif's cash iflow cagabilities	Net Gash from Operations + interest Revenue and Expense	Target creater than or equal to 20%	~	465 V
Interest Coverage Ratio	This ratio demonstrates the extern which operating revenues are being used to meet the financing charges	taste opperating Aeroniae + Janesis, Nevertae Ves Interest, Expirse on Debt Service Total Operating Revenue	Terget between 0 % and 5%	*	502

Statement of Comprehensive Income as at 31 Otctober 2018

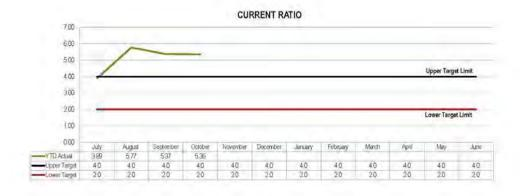
	2018/2019	Original Budget	Amended Budget
	\$	S	\$
Income			
Revenue			
Recurrent Revenue			
and the second second	24,620,951	47,493,748	47,493,748
Rates, Levies and Charges			
Fees and Charges Rental Income	1,708,820		3,816,162
Interest Received	141,904		473,693
Interest Received	284,001	1,005,453	1,005,453
Sales Revenue	1,360,680	3,474,362	3,474,362
Other Income	326,505	417,562	421,062
Grants, Subsidies, Contributions and Donations	2,183,769	7,412,560	7,483,466
	30,626,629	64,068,040	64,167,946
Capital Grants, Subsidies, Contributions and Donations	329,542	6,544,702	5,229,18
Capital Revenue	349,086	455,100	455,100
Total Revenue	31,305,256	71,067,842	69,852,22
Total Income	31,305,256	71,067,842	69,852,22
Expenses			
Recurrent Expenses			
Employee Benefits	7,932,817		23,500,175
Materials and Services	7,766,495		21,773,076
Finance Costs	652,966		2,316,560
Depreciation and Amortisation	5,192,662 21,544,940		15,577,986
	21,544,940	62,943,599	03,107,79
Total Expense	21,544,940	62,943,599	63,167,79
Net Result	9,760,316	8,124,243	6,684,43

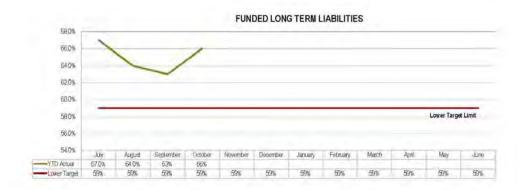
Statement of Financial Position as at 31 October 2018

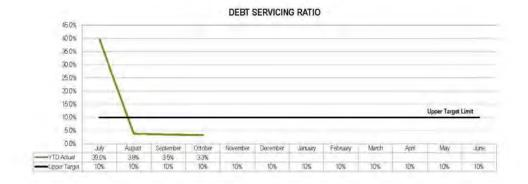
	2018/2019	Original Budget	Amended Budget
	\$	\$	\$
Current Assets		and the second	
Cash and Cash Equivalents	34,829,545		38,778,616
Trade and Other Receivables	17,465,404	4,858,960	4,837,187
Inventories	1,028,316	1,164,711	1,164,71
Investments			
Total Current Assets	53,323,265	49,045,087	44,780,514
Non-Current Assets	and the second		1000
Trade and Other Receivables	1,897,174	1,999,654	1,999,654
Property, Plant and Equipment	940,030,887	946,617,628	943,755,414
Intangible Assets	8,727,808		8,678,362
Total Non-Current Assets	950,655,869	957,295,644	954,433,430
TOTAL ASSETS	1,003,979,134	1,006,340,731	999,213,944
Current Liabilities		- Correct	1.000
Trade and Other Payables	3,889,886	3,427,717	3,427,97
Borrowings	2,623,849	3,234,879	2,758,080
Provisions	3,309,612	3,582,934	3,582,934
Unearned Revenue	127,440	1	
Total Current Liabilities	9,950,786	10,245,529	9,768,98
Non-Current Liabilities			
Borrowings	35,581,336	41,029,888	33,978,660
Provisions	13,495,265	13,700,835	13,700,835
Unearned Revenue	1,936,896		1,840,794
Total Non-Current Liabilities	51,013,496	104,251,012	49,520,289
TOTAL LIABILITIES	60,964,282	64,976,253	59,289,278
NET COMMUNITY ASSETS	943,014,852	941,364,479	939,924,666
Community Equity			
Retained Surplus/(Deficiency)	436,506,859	433,691,086	432,251,273
Asset Revaluation Surplus	506,507,718	507,673,393	507,673,39
TOTAL COMMUNITY EQUITY	943,014,577	941,364,479	939,924,666





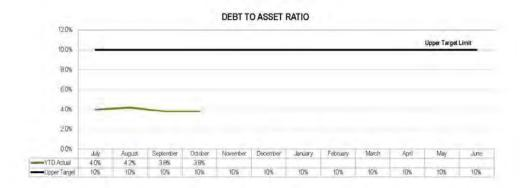






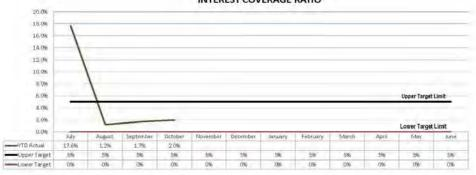


CASH BALANCE (M)



OPERATING PERFORMANCE





INTEREST COVERAGE RATIO

Resolution:

Moved Cr RLA Heit, seconded Cr KA Duff.

That the Officer's Recommendation be adopted.

Carried 7/0 FOR VOTE - Councillors voted unanimously

11.2.2 F - 2546655 - Isabelle Johnson-Lear Requesting that Council Provide an Exemption or Concession on Rates for Property Situated at 4 Mary Street, Kingaroy (Kingaroy Christian Fellowship) [11549-00000-000]

Officer's Recommendation

That Council approve the request and provide a rate exemption (religious purposes) for the property situated at 4 Mary Street, Kingaroy commencing from 1 July 2015, despite the ownership of the land not being in the name of a Religious Entity, as follows:

- Exemption from General Rates by Local Government Regulation 2012 Section 120 1(b)(i) and (c)
- Exemption from Waste Management Levy, Community Rescue and Evacuation Levy and the previous Road Levy and Environmental Levy.

Resolution:

Moved Cr DA Potter, seconded Cr KM Campbell.

That the Officer's Recommendation be adopted.

Carried 7/0 FOR VOTE - Councillors voted unanimously

11.2.3 F - 2551282 - Cam Barrie on Behalf of Patricia M Barrie Requesting Council Provide a Reduction in Water Consumption Charges for Property at 99 Moore Street, Kingaroy [P12624-00000-000]

Officer's Recommendation

That Council agree to reduce the water charges and write-off \$16,142.14 - an amount equivalent to 100% of the difference between Patricia Barries' water bill from August 2018 and the normal averaged water usage.

Resolution:

Moved Gr TW Fleischfresser, seconded Gr RLA Heit.

That the Officer's Recommendation be adopted.

Carried 7/0 FOR VOTE - Councillors voted unanimously

11.2.4 F - 2551171 - Rate Exemptions and Remissions - Additions to Approved List -Blackbutt and District Tourism and Heritage Association - 2 Bowman Road, Blackbutt [20101-00000-001]

Officer's Recommendation

That Council agree to provide a rate remission for the Blackbult and District Tourism and Heritage Association on their property situated at 2 Bowman Road, Blackbutt effective from 1 July 2018.

Resolution:

Moved Cr RJ Frohloff, seconded Cr KA Duff.

That the Officer's Recommendation be adopted.

Carried 7/0 FOR VOTE - Councillors voted unanimously

12. Consideration of Notices of Motion

No Report.

13. Information Section (IS)

13.1 IS - 2540308 - List of Correspondence Pending Completion of Assessment Report

Officer's Recommendation

That the List of Correspondence Pending Completion of Assessment Report be received.

Resolution:

Moved Cr RLA Heit, seconded Cr DA Potter.

That the Officer's Recommendation be adopted.

Carried 7/0 FOR VOTE - Councillors voted unanimously

13.2 IS - 2547088 - Delegated Authority Report

Officer's Recommendation

That the Delegated Authority Report be received.

Resolution:

Moved Cr TW Fleischfresser, seconded Cr DA Potter.

That the Officer's Recommendation be adopted.

Carried 7/0 FOR VOTE - Councillors voted unanimously

Cr KM Campbell (Mayor) Page 44

13.3 IS - 2550462 - Monthly Road Maintenance Expenditure Report

Officer's Recommendation

That the South Burnett Regional Council's Road Maintenance Expenditure Report as at 31 October 2018 be received.

Resolution:

Moved Cr GA Jones, seconded Cr RJ Frohloff.

That the Officer's Recommendation be adopted.

Carried 7/0 FOR VOTE - Councillors voted unanimously

13.4 IS - 2550454 - Monthly Capital Works Report

Officer's Recommendation

That the South Burnett Regional Council's Monthly Capital Works Report as at 31 October 2018 be received.

Resolution:

Moved Cr RLA Heit, seconded Cr KA Duff.

That the Officer's Recommendation be adopted.

Carried 7/0 FOR VOTE - Councillors voted unanimously

13.5 IS - 2550466 - Monthly Works for Queensland (W4Q) Grant Projects Report -Round Two

Officer's Recommendation

That the Works for Queensland (W4Q) Grant Projects Report - Round Two as at 31 October 2018 be received.

Resolution:

Moved Cr GA Jones, seconded Cr TW Fleischfresser.

That the Officer's Recommendation be adopted.

Carried 7/0 FOR VOTE - Councillors voted unanimously

CLOSED SESSION:

Motion:

Moved Cr DA Potter, seconded Cr TW Fleischfresser.

That the meeting be closed to the public for Council discussions in accordance with Section 275(1)(c) the local government's budget and Section 275(1)(e) contracts proposed to be made by it, of the Local Government Regulation 2012.

Carried 7/0 FOR VOTE - Councillors voted unanimously

OPEN COUNCIL:

Motion:

Moved Cr RJ Frohloff, seconded Cr KA Duff.

That the meeting resume in Open Council.

Carried 7/0 FOR VOTE - Councillors voted unanimously

Report:

The Mayor reported that whilst in Closed Session, in accordance with Section 275(1)(c) the local government's budget and Section 275(1)(e) contracts proposed to be made by it, of the Local Government Regulation 2012, Council considered matters concerning tenders and Council's budget.

Motion:

Moved Cr TW Fleischfresser, seconded Cr RLA Heit.

That the Mayor's report be received

Carried 7/0 FOR VOTE - Councillors voted unanimously

14. Confidential Section

14.1 CONF - 2550523 - Tenders (SBRC-17/18-18, SBRC-17/18-19 and SBRC-17/18-23) for Dry and Wet Hire of Plant and Equipment, and Quarry and Road Making Materials

Reason for Confidentiality

This report is **CONFIDENTIAL** in accordance with Section 275(1)(e) of the *Local Government Regulation 2012*, which permits the meeting to be closed to the public for business relating to the following:

(e) contracts proposed to be made by it

Recommendation

That Council approve the list of providers to be included in the:

- Prequalified Supplier Register for the Dry Hire of Plant and Equipment for the period 1 December 2018 to 30 November 2023
- Prequalified Supplier Register for the Wet Hire of Plant and Equipment for the period 1 December 2018 to 30 November 2023
- Prequalified Supplier Register for the Quarry and Road Making Materials for the period 1 December 2018 to 30 November 2023.

That the providers who are partially compliant with the necessary documentation will be required to submit these documents within a given time frame for the specific compliance requirement and will remain suspended until the required compliance is provided.

Resolution:

Moved Cr RJ Frohloff, seconded Cr RLA Heit.

That the Officer's Recommendation be adopted.

Carried 7/0 FOR VOTE - Councillors voted unanimously

14.2 CONF - 2550611 - Wondai/Murgon Recycled Water Options Assessment

Reason for Confidentiality

This report is **CONFIDENTIAL** in accordance with Section 275(1)(e) of the Local Government Regulation 2012, which permits the meeting to be closed to the public for business relating to the following:

(e) contracts proposed to be made by it

Recommendation

That Council proceed to further design and tender with upgrade Option one (1) - Clarified (Lamella Plate) Settling, Direct Pressure Filtration and Chlorine Disinfection for the Wondai Recycled Water Treatment Plant to provide Class A recycled water.

Resolution:

Moved Cr RLA Heit, seconded Cr KA Duff.

That the Officer's Recommendation be adopted.

Carried 7/0 FOR VOTE - Councillors voted unanimously

14.3 CONF - 2550503 - Tender SBRC 17/18-25 Mount Wooroolin, Orana and Scott Street Reservoir Roof Replacements.

Reason for Confidentiality

This report is **CONFIDENTIAL** in accordance with Section 275(1)(e) of the Local Government Regulation 2012, which permits the meeting to be closed to the public for business relating to the following:

(e) contracts proposed to be made by it

Recommendation

That Council

- delegate the Chief Executive Officer to negotiate with tenders on a revised scope of works for Orana and Scott Street Reservoirs to align with the approved budget and;
- postpone the Mount Wooroolin Re-roofing Project to align with the future New Reservoir project.

Resolution:

Moved Cr RJ Frohloff, seconded Cr DA Potter.

That the Officer's Recommendation be adopted.

Carried 7/0 FOR VOTE - Councillors voted unanimously

14.4 CONF - 2550177 - Council to call for tenders for the construction of Nanango Library and Administration Building Refurbishment and Modifications.

Reason for Confidentiality

This report is **CONFIDENTIAL** in accordance with Section 275(1)(e) of the *Local Government Regulation 2012*, which permits the meeting to be closed to the public for business relating to the following:

(e) contracts proposed to be made by it

Recommendation

That Council calls for tenders for the construction of Nanango Library and Administration Building Refurbishment and Modifications.

Resolution:

Moved Cr RJ Frohloff, seconded Cr GA Jones.

That the Officer's Recommendation be adopted.

Carried 7/0 FOR VOTE - Councillors voted unanimously

14.5 CONF - 2550044 - Appointment of Successful Tenderer for the Building Asset Condition Assessments

Reason for Confidentiality

This report is **CONFIDENTIAL** in accordance with Section 275(1)(e) of the Local Government Regulation 2012, which permits the meeting to be closed to the public for business relating to the following:

(e) contracts proposed to be made by it

Recommendation

That Council accepts the tender for \$133,305 (excl GST) from CT Management Group and enters into a contract to deliver the Building Asset Condition Assessments Project.

Resolution:

Moved Cr TW Fleischfresser, seconded Cr RLA Heit.

That the Officer's Recommendation be adopted.

Carried 7/0 FOR VOTE - Councillors voted unanimously

14.6 CONF - 2548003 - Consideration of additional budget for hiring Swimming Pool Managers for additional hours of operation.

Reason for Confidentiality

This report is **CONFIDENTIAL** in accordance with Section 275(1)(c) of the Local Government Regulation 2012, which permits the meeting to be closed to the public for business relating to the following:

(c) the local government's budget

Recommendation

That Council provides eleven thousand, two hundred dollars (\$11,200.00) for extending the school holiday opening hours at Wondai, Murgon and Kingaroy swimming pools.

Resolution:

Moved Cr GA Jones, seconded Cr DA Potter.

That the Officer's Recommendation be adopted.

Carried 7/0 FOR VOTE - Councillors voted unanimously

There being no further business the meeting was declared closed at 2.38pm.

Confirmed before me this 2018

MAYOR

4. Declaration of Interest

Nil.

CONSIDERATION OF BUSINESS SECTIONS INCLUDING BUSINESS ARISING OUT OF MINUTES OF PREVIOUS MEETINGS

See Business Function Headings

- 5. Portfolio Economic Development and Corporate Performance
- 5.1 Economic Development and Corporate Performance Portfolio Report

Document Information

ECM ID 2556118

Author Mayor, South Burnett Regional Council

Date 7 December 2018

Précis

Economic Development and Corporate Performance Portfolio Report

Summary

Mayor Campbell presented his Economic Development and Corporate Performance Portfolio Report to Council.

Officer's Recommendation

That Mayor Campbell's Economic Development and Corporate Performance Portfolio Report to Council be received.

5.2 Economic Development (ED)

Officer's Report

No Report.

5.3 Corporate Performance (CP)

Officer's Report

5.3.1 CP - 2557089 - Council to apply for the proposed projects for submission to the Drought Communities Programme

Document Information

ECM ID	2557089
Author	Manager Social & Corporate Performance
Endorsed By	Chief Executive Officer

Date 5 December 2018

Précis

Council to apply for the proposed projects for submission to the Drought Communities Programme

Summary

The Drought Communities Programme is an initiative of the Federal government providing eligible Councils with up to \$1 million for local community infrastructure and other drought relief projects for communities impacted by drought.

Council has been invited to apply for the grant funding which will provide 100% of eligible project costs.

The projects Council identifies need to:

- provide employment for people whose work opportunities have been impacted by drought;
- stimulate local community spending;
- use local resources, businesses and suppliers; and
- provide a long-lasting benefit to communities and the agricultural industries on which they depend.

Council Officers received advice from the Department that the 'On-Farm Improvements" project was unachievable within the time frames, therefore Council to submit an alternative project to the value of \$250,000.00.

The alternative project is 'Building Improvement Program' to the value of \$250,000.00 to support social cohesion and inclusion activities in our rural communities:

- 1. Proston Showgrounds reroofing Pavilion/Hall
- 2. Murgon SES replace and upgrade toilet and shower
- 3. Kingaroy Pool Hydraulic chair lift
- 4. Nanango Swimming Pool Heat Blankets
- 5. Wondai Swimming Pool Equipment shed
- 6. Wondai Dingo Statue replacement
- 7. Nanango Appin St Aged Care units external repainting

Officer's Recommendation

That Council apply for the following building improvement projects to the value of \$250,000 in lieu of the previously approved 'On-farm Improvements' project;

- 1. Proston Showgrounds reroofing Pavilion/Hall
- 2. Murgon SES replace and upgrade toilet and shower
- 3. Kingaroy Pool Hydraulic chair lift
- 4. Nanango Swimming Pool Heat Blankets
- 5. Wondai Swimming Pool Equipment shed
- 6. Wondai Dingo Statue replacement
- 7. Nanango Appin St Aged Care units external repainting

Financial and Resource Implications

No additional financial and resource implications arise from the delivery of the proposed projects. Funded projects need to be completed by 30 June 2019.

Link to Corporate/Operational Plan

- EC3 An active, safe and healthy community
- EC4 Our community is prepared and resilient to disasters
- GO1 Strong and sustainable regional economy
- INF1 Infrastructure that meets our communities needs

Communication/Consultation (Internal/External)

Contributions were sourced from relevant members of the Senior Management Team and Property Team Members.

Legal Implications (Statutory Basis, Legal Risks)

No direct legal implications arise from this report.

Policy/Local Law/Delegation Implications

No direct policy/local law/delegation implications arise from this report.

Asset Management Implications

Direct asset management implications will be managed within Council's Asset Management Program.

Report

The Drought Communities Programme is an initiative of the Federal government providing eligible Councils with up to \$1 million for local community infrastructure and other drought relief projects for communities impacted by drought.

Council has been invited to apply for the grant funding which will provide 100% of eligible project costs.

The projects Council identifies need to:

- provide employment for people whose work opportunities have been impacted by drought;
- stimulate local community spending;
- use local resources, businesses and suppliers; and
- provide a long-lasting benefit to communities and the agricultural industries on which they depend.

Council Officers received advice from the Department that the 'On-Farm Improvements' project was unachievable within the time frames, therefore Council to submit an alternative project to the value of \$250,000.00.

The alternative project is 'Community Infrastructure Improvement Program' to the value of \$250,000.00 to support social cohesion and inclusion activities in our rural communities:

- 1. Proston Showgrounds reroofing Pavilion/Hall \$50,000
- 2. Murgon SES replace and upgrade toilet and shower \$50,000
- 3. Kingaroy Pool Hydraulic chair lift \$20,000
- 4. Nanango Swimming Pool Heat Blankets \$35,000
- 5. Wondai Swimming Pool Equipment shed \$20,000
- 6. Wondai Dingo Statue replacement \$25,000
- 7. Nanango Appin St Aged Care units external repainting \$50,000

Total Cost: \$250,000

5.3.2 CP - 2551367 - Delegations to the Chief Executive Officer under the Heavy Vehicle National Law (Queensland), Heavy Vehicle (Mass, Dimension and Loading) National Regulation, Environmental Protection Regulation 2008 - Dated 12 December 2018

Document Information

ECM ID 2551367

Author Senior Governance Officer

Endorsed

By Manager Social & Corporate Performance General Manager Corporate Services

Date 10 December 2018

Précis

Delegate powers to the Chief Executive Officer (CEO) under the Heavy Vehicle National Law (Queensland), Heavy Vehicle (Mass, Dimension and Loading) National Regulation. Review and update the delegated powers to the CEO under the Environmental Protection Regulation 2008 and the Planning Regulation 2017.

Summary

Council subscribes to a delegation update service provided by MacDonnells Law. Council has been advised that the following legislation has been reviewed and the delegations under the relevant pieces of legislation are to be delegated or updated accordingly.

- 1. Heavy Vehicle National Law (Queensland) new delegation
- 2. Heavy Vehicle (Mass, Dimension and Loading) National Regulation new delegation
- 3. Environmental Protection Regulation 2008 updated
- 4. Planning Regulation 2017 reviewed no updates required

Officer's Recommendation

That pursuant to section 257 of the Local Government Act 2009 Council:

- 1. delegate the exercise of the powers contained in Schedule 1 of the Instruments of Delegation attached to this resolution as Appendixes, to the Chief Executive Officer. These powers must be exercised subject to any limitations contained in Schedule 2 of the attached Instruments of Delegation.
- 2. repeal all prior resolutions delegating the same powers to the Chief Executive Officer.

Financial and Resource Implications

The delegation update service is funded in the current budget; however, delegated authority must be appropriately granted and periodically reviewed to ensure that any expenditure incurred by staff acting on Council's behalf is legislatively compliant.

Link to Corporate/Operational Plan

EXC2.1 Deliver governance that provides sound organisational management and complies with relevant legislation.

Communication/Consultation (Internal/External)

The CEO, Senior Executive Team (SET), Manager Environment and Waste, Manager Planning and Land Management, Senior Governance Officer and MacDonnells Law have been consulted in regards to the delegation of powers under the above listed legislation.

Legal Implications (Statutory Basis, Legal Risks)

The delegation of Local Government powers is important and necessary for the effective operation of Council.

Council in delegating its powers to the CEO does not in any way relinquish or limit its own authority to maintain and utilise all of the powers conferred upon it under legislation. Delegated authority granted by Council to the CEO can further be amended or revoked via Council resolution at any time.

Policy/Local Law/Delegation Implications

This report has been provided in compliance with section 257(1) of the *Local Government Act 2009* (LOGA), which allows Council by resolution, to delegate a power under the LOGA or another Act to the CEO.

Council's Employee Code of Conduct also requires all employees to ensure that appropriate delegated authority is in place prior to undertaking any action, or exercising any power, that requires a delegation under State legislation.

Asset Management Implications

No direct asset management implications arise from this report.

Report

Section 257 of the LOGA allows Council to delegate its powers under State and other laws to the CEO.

While delegations are currently in place, MacDonnells Law have provided Council with updated delegable powers based on the recent changes to the relevant legislation under their update service.

The instruments attached as appendixes to this report reflect the delegations that required delegation from Council to the CEO. All other legislation that has been reviewed don't require delegation from the Council.

Heavy Vehicle National Law (Queensland) ('HVNL')

New delegations have been identified under the *Heavy Vehicle National Law (Queensland)*. The Law is applied (with modifications) as a law of Queensland by the *Heavy Vehicle National Law Act 2012*.

The object of this Law is to establish a national scheme for facilitating and regulating the use of heavy vehicles on roads and came into effect on 1 October 2018.

Heavy Vehicle (Mass, Dimension and Loading) National Regulation ('HVNR')

New delegations have been identified under the *Heavy Vehicle (Mass, Dimension and Loading) National Regulation* is a law of Queensland under the *Heavy Vehicle National Law (Queensland)*.

The regulation commences on 1 October 2018 in line with the Heavy Vehicle National Law (Queensland).

Environmental Protection Regulation 2008 ('ENPR')

The ENPR has been amended by the *Environmental Protection (Regulated Waste) Amendment Regulation 2018.* The amendment resulted in a number of new delegable powers, however these powers are not yet in force, and will only come into force from 4 February 2019.

These changes relate to a number of new powers in relation to tested waste, in circumstances where Council is the generator or receiver of tested waste.

Planning Regulation 2017 ('PLAR')

The powers under the *Planning Regulation 2017* have been reviewed in the MacDonnells Law monthly update however no changes have been noted.

Attachments

- 1. Appendix A Instrument of Delegation under the *Heavy Vehicle National Law (Queensland)* to the Chief Executive Officer.
- 2. Appendix B Instrument of Delegation under the *Heavy Vehicle (Mass, Dimension and Loading) National Regulation* to the Chief Executive Officer.
- 3. Appendix C Instrument of Delegation under the *Environmental Protection Regulation 2008* to the Chief Executive Officer.

Appendix A

INSTRUMENT OF DELEGATION

South Burnett Regional Council Heavy Vehicle National Law (Queensland) ("HVNL")

Under section 257 of the *Local Government Act 2009*, South Burnett Regional Council resolves to delegate the exercise of the powers contained in Schedule 1 to the Chief Executive Officer. These powers must be exercised subject to the limitations contained in Schedule 2.

1

All prior resolutions delegating the same powers to the Chief Executive Officer are repealed.

Instrument of Delegation Heavy Vehicle National Law (Queensland) ("HVNL") Current as at 1 July 2018

Schedule 1

Heavy Vehicle National Law (Queensland) ("HVNL")

CHAPTER 4 - VEHICLE OPERATIONS - MASS, DIMENSION AND LOADING

Part 4.5 -Exemptions for particular overmass or oversize vehicles

Division 3 - Exemptions by permit

Entity power given to	Section of HVNL	Description	
Relevant Road Manager	124(1)(b)	Power to consent to the grant of an exemption.	

Part 4.6 -Restricting access to roads by large vehicles that are not overmass or oversize vehicles

Division 3 - Authorisation by Commonwealth Gazette notice

Entity power given to	Section of HVNL	Description
Relevant Road Manager	139(1)(b)	Power to consent to a grant for an authorisation.

Division 4 - Authorisation by permit

Entity power given to	Section of HVNL	Description
Relevant Road Manager	145(1)(b)	Power to consent to a grant under this section

Part 4.7 -Particular provision about mass or dimensions authority

Division 2 - Obtaining consent of a relevant road manager

Entity power given to	Section of HVNL	Description
Road Manager	156(1)	Power to decide to give consent within the time specified and agree to a longer period for providing consent.
Road Manager	156(2)(b)	Power to ask the Regulator for a longer period under subsection 156(1)(b) and power to consider a route assessment is necessary for deciding whether or not to give the consent under section 156(1).
Local Government Authority	156(2)(c)	Power to be consulted about a Road Manager's decision to grant consent to the grant of a mass or dimension authority.
Road Manager	156(3)	Power to decide not to give consent to the grant of a mass or dimension authority and power to be satisfied of the things stated in section 156(3)(a) and (b).
Relevant Road Manager	156(6)	Power to give the Regulator a written statement that explains the Road Manager's decision and complies with section 172.
Road Manager	158(4)(c)	Power to decide not to give the consent on the ground that the consent would be inoperative.

Instrument of Delegation Heavy Vehicle National Law (Queensland) ("HVNL")

Current as at 1 July 2018

Road Manager	158(4)(d)	Power to decide to give the consent but the consent is inoperative without the other entity's approval.
Road Manager	159(2)	Power to notify the Regulator of the things stated in section 159(2)(a) and (b).
Relevant Road Manager	161(1)	Power to consent to the grant of an authority subject to conditions,
Relevant Road Manager	161(2)	Power to give a Regulator a written statement that explains the Road Manager's decision to consent to the grant of an authority subject to conditions which complies with section 172.
Relevant Road Manager	162(1)	Power to ask the Regulator to impose stated vehicle conditions on an authority.
Relevant Road Manager	167(2)(b)	Power to give the Regulator a Notice of Objection to the application under section 167 to a proposed replacement authority within the time specified.
Relevant Road Manager	167(3)	Power to give written notice to the Regulator that the Road Manager gives or refuses consent.
Relevant Road Manager	169(1)	Power to give consent to the grant of a mass or dimension authority for a trial period as set in that section.

Division 3 – Amendment, cancellation or suspension of mass or dimension authority granting by Commonwealth Gazette Notice

Entity power given to	Section of HVNL	Description
Relevant Road Manager	174(1)	Power to be satisfied the use of heavy vehicles on a road under the Authority in the circumstances set out in section 174(1)(a) – (c)
Relevant Road Manager	174(2)	Power to ask the Regulator about the matters stated in section 174(2)(a)(ia) – (iii) and (2)(b).

Division 4 – Amendment, cancellation or suspension of mass or dimension authority granted by permit

Entity power given to	Section of HVNL	Description
Relevant Road Manager	178(1)	Power to be satisfied the use of heavy vehicles on a road under the Authority will do the things stated in section 178(1)(a) –(c).
Relevant Road Manager	178(2)	Power to ask the Regulator about the things stated in section 178(2)(a) and (b).

CHAPTER 10 - SANCTIONS AND PROVISIONS ABOUT LIABILITY FOR OFFENCES

Part 10.1 - Formal Warnings

Entity power given to	Section of HVNL	Description
Person	590A(2)	Power to provide undertaking to the Regulator or an authorised officer (the promisee) in relation to a contravention or alleged contravention of the Law,

Instrument of Delegation Heavy Vehicle National Law (Queensland) ("HVNL") Current as at 1 July 2018

Person	590C(1)	Power to at any time, with the written agreement of the promisee to withdraw the undertaking or change the undertaking
--------	---------	--

Part 10.4 – Provisions about liability

Entity power given to	Section of HVNL	Description
Person	632(A)(4)	Power to introduce evidence of complying with this Law in a way that differs from the code but that provides a standard of safety or protection equivalent to or higher than the standard required in the code.

CHAPTER 11 - REVIEWS AND APPEALS

Part 11.2 – Internal review			
Entity power given to	Section of HVNL	Description	
Reviewer	664(2)	Power to conduct the review as set out in section 664(2).	
Reviewer	664(3)	Power to give an applicant a reasonable opportunity to make written or oral representations to the Reviewer.	
Reviewer	645(1)	Power to make a review decision.	
Reviewer	645(5)	Power to give the Regulator notice of a review decision stating the decision and the reasons for the decision.	
Road Manager	645(6)(11)	Power to agree with the Regulator to a longer period for a review of a reviewable decision.	

4

Instrument of Delegation Heavy Vehicle National Law (Queensland) ("HVNL")

Schedule 2

Limitations to the Exercise of Power

- 1 Where Council in its budget or by resolution allocates an amount for the expenditure of Council funds in relation to a particular matter, in exercising delegated power in relation to that matter, the delegate will only commit Council to reasonably foreseeable expenditure up to the amount allocated.
- The delegate will not exercise any delegated power in relation to a matter which, to the delegate's knowledge, adversely affects, or is likely to adversely affect, Council's relations with the public at large.
- 3. The delegate will not exercise any delegated power contrary to a resolution or other decision of Council (including a policy decision relating to the matter).
- 4. The delegate will not exercise any delegated power in a manner, or which has the foreseeable effect, of being contrary to an adopted Council policy or procedure.
- 5. The delegate will only exercise a delegated power under this resolution in a manner which complies with the requirements of Council's Planning Scheme, and any exercise of power which involves a departure from or variation of those requirements will only be undertaken by Council.
- The delegate will not exercise any delegated power which cannot lawfully be the subject of delegation by Council.

5

[2018 07 01 - HVNL - Delegation Instrument]

Appendix B

INSTRUMENT OF DELEGATION

South Burnett Regional Council Heavy Vehicle (Mass, Dimension and Loading) National Regulation ("HVNR")

Under section 257 of the Local Government Act 2009, South Burnett Regional Council resolves to delegate the exercise of the powers contained in Schedule 1 to the Chief Executive Officer.

These powers must be exercised subject to the limitations contained in Schedule 2.

All prior resolutions delegating the same powers to the Chief Executive Officer are repealed.

Instrument of Delegation Heavy Vehicle (Mass, Dimension and Loading) National Regulation ("HVNR")

Schedule 1

Heavy Vehicle (Mass, Dimension and Loading) National Regulation ("HVNR")

Part 2 – Mass Requirements

Division 3 – Additional provisions relating to a higher mass limits

Subdivision	1 -	HML	declarations
-------------	-----	-----	--------------

Entity power given Section of Description		Description	
Relevant Road Manager	13(1)(b)	Power to consent to the making of the declaration.	
Relevant Road Manager	13(3)	Power to consent to the declarations subject to conditions.	
Relevant Road Manager	13(4)	Power to give the Regulator written reasons for the Road Manager's decision to give consent to the making of the declaration subject to the conditions.	
Relevant Road Manager	18(1)	Power to be satisfied of the matters stated in section 18(1)(a) to (c).	
Road Manager	18(2)(a)	In certain circumstances, power to ask the Regulator to amend the declaration.	
Road Manager	18(2)(b)	In certain circumstances, power to ask the Regulator to cancel a declaration.	

Subdivision 2 – HML permits

Entity power given to	Section of HVNR	Description	
Relevant Road Manager	24(1)(a)	Power to require road conditions or travel conditions be imposed for a HML permit.	
Relevant Road Manager	29(4)(c)	Power to be consulted by the Regulator about giving consent t an amendment of a HML permit and power to consent to an amendment of the HML permit.	
Relevant Road Manager	31(1)	Power to be satisfied of the matters stated in section 31(1)(a) to (c).	
Relevant Road Manager	31(2)(a)	Power to ask the Regulator to amend the HML permit in certain circumstances	
Relevant Road Manager	31(2)(b)	In certain circumstances, power to ask the Regulator to cancel a HML permit.	

Part 5 – Exemptions for particular overmass or oversize vehicles

Division 2 - Declaration of areas, roads and routes and major roads

Entity power given to	Section of HVNR	Description
Relevant Road Manager	41(1)	Power to consent to a declaration made under section 40.

2

Instrument of Delegation Heavy Vehicle (Mass, Dimension and Loading) National Regulation ("HVNR")

Schedule 2

Limitations to the Exercise of Power

- 1 Where Council in its budget or by resolution allocates an amount for the expenditure of Council funds in relation to a particular matter, in exercising delegated power in relation to that matter, the delegate will only commit Council to reasonably foreseeable expenditure up to the amount allocated.
- The delegate will not exercise any delegated power in relation to a matter which, to the delegate's knowledge, adversely affects, or is likely to adversely affect, Council's relations with the public at large.
- The delegate will not exercise any delegated power contrary to a resolution or other decision of Council (including a policy decision relating to the matter).
- 4. The delegate will not exercise any delegated power in a manner, or which has the foreseeable effect, of being contrary to an adopted Council policy or procedure.
- 5. The delegate will only exercise a delegated power under this resolution in a manner which complies with the requirements of Council's Planning Scheme, and any exercise of power which involves a departure from or variation of those requirements will only be undertaken by Council.
- The delegate will not exercise any delegated power which cannot lawfully be the subject of delegation by Council.

3

[2018 07 01 - HVNR - Delegation Instrument]

Instrument of Delegation Heavy Vehicle (Mass, Dimension and Loading) National Regulation ("HVNR")

Appendix C

INSTRUMENT OF DELEGATION

South Burnett Regional Council Environmental Protection Regulation 2008 ("ENPR")

Under section 257 of the *Local Government Act* 2009, South Burnett Regional Council resolves to delegate the exercise of the powers contained in Schedule 1 to the Chief Executive Officer.

ñ

These powers must be exercised subject to the limitations contained in Schedule 2.

All prior resolutions delegating the same powers to the Chief Executive Officer are repealed.

Instrument of Delegation Environmental Protection Regulation 2008 ("ENPR")

Schedule 1

Environmental Protection Regulation 2008 ("ENPR")

CHAPTER 3 - ENVIRONMENTALLY RELEVANT ACTIVITIES

Part 1 -

Environmentally Relevant Activities - General Matters

Division 3A - Development application relating to concurrence ERAs

Entity power given to	Section of ENPR	Description	
Local Government (as Assessment Manager or Referral Agency)	19B	 Power to consider the following assessment benchmarks (a) an environmental objective assessment against the environmental objectives and performance outcomes stated in schedule 5, part 3, table 2; (b) the standard criteria; (c) if the concurrence ERA is to be carried out in a strategic environmental area – the impacts of the activity on the environmental attributes for the area under the <i>Regional Planning Interests Act 2014.</i> 	

CHAPTER 4 - REGULATORY REQUIREMENTS

Part 2 -Regulatory Requirements for all Environmental Management Decisions

Entity power given to	Section of ENPR	Description
Administering Authority	51(1)	When making an environmental management decision relating to an activity, other than a prescribed ERA, power to:
		 (a) carry out an environmental objective assessment (to be carried out in accordance with Schedule 5, Part2) against the environmental objective and performance outcomes mentioned in schedule 5, part 3, tables 1 and 2; (b) consider the environmental values declared under this regulation; (b) if the activity is to be carried out in a strategic environmental area – consider the impacts of the activity on the environmental attributes for the area under the <i>Regional Planning Interests Act 2014</i>; (c) consider each of the following under any relevant environmental protection policies: (i) the management hierarchy; (ii) environmental values; (iii) quality objectives; (iv) the management intent; and
		significance.
Administering 51(2) Authority		For an environmental management decision relating to a prescribed ERA, power to:
		 (a) carry out an environmental objective assessment (to be carried out in accordance with Schedule 5, Part2) against the environmental objective and performance

Instrument of Delegation Environmental Protection Regulation 2008 ("ENPR")

		 outcomes mentioned in schedule 5, part 3, table 1, and (b) consider the matters mentioned in subsection (1)(b), (ba) and (c).
Administering Authority	52(1)	When making an environmental management decision relating to an activity, power to consider imposing conditions about the specified matters.
Administering Authority	53(1)	When making an environmental management decision relating to an activity, power to consider whether to impose conditions about the release of contaminants from the activity on the receiving environment.
Administering Authority	53(2)	Power to consider the specified matters when considering whether to impose a monitoring condition.

Additional Regulatory Requirements for Particular Environmental Part 3 -Management Decisions

Entity power given Section of to ENPR		Description	
Administering Authority	58(2)	When making an environmental management decision relating to an activity that involves, or may involve the release of water or waste to a referable wetland or a significant coastal wetland for treatment, power to refuse to grant the application after considering the specified matters.	
Administering Authority	63(2)	When making an environmental management decision relating to an activity that involves, or may involve, the release of waste directly to groundwater, power to refuse to grant the application after consideration of the specified matters.	

CHAPTER 5 - MATTERS RELATING TO ENVIRONMENTAL MANAGEMENT AND ENVIRONMENTAL OFFENCES

Part 1 -

Categorisation of commercial and industrial waste1

Division 3 – Notification,	reporting and	record keeping
----------------------------	---------------	----------------

Entity power given to	Section of ENPR	Description
Generator of Waste	641(2)	In certain circumstances the power to notify the administering authority of the change in the waste type within 24 hours after receiving the test results for the retesting.
Generator of Waste	64!(3)(a)-(e)	In certain circumstances, the power within 10 business days after receiving the test results for the retesting of the waste, to prepare and give the administrating authority a written report specifying state matters.
Generator of Tested Waste	64J(1)	Power for each load of tested waste transported to a receiver to record the prescribed information for the load in the approved form.
Generator of Tested Waste	64J(2)	Power to in certain circumstances, to give the prescribed information for the load to the receiver.

¹ This part does not come into force until 4 February 2019

Instrument of Delegation Environmental Protection Regulation 2008 ("ENPR")

Receiver of Tested Waste	65(2)	Power to, in certain circumstances, make a record of the prescribed information for the load in the approved form.
Receiver of Tested Waste	65(3)	Power to, in certain circumstances, give written notice of the omission or inaccuracy to the administering authority.

Waste Tracking Part 9 -

Division 4 – Miscellaneous

Entity power given to	Section of ENPR	Description
Waste Handler	81U(1)(b)	Power to enter a written agreement with another person (the agent) to do the thing for the waster handler
Person	81W(1)	Power to apply to the administering executive for approval of a particular way of giving prescribed information to the administering authority under division 3.
Person	81X(1)	Power to apply to the administering executive for a consignment number for a number of matters.
Person	81Y(1)	Power to apply to the administering authority for an exemption for the transportation of trackable waste to this part applies.

CHAPTER 5A - WASTE MANAGEMENT BY LOCAL GOVERNMENTS²

Part 2 -

Waste Management in Local Government Areas

Division 1 - Storage of general waste

Entity power given to	Section of ENPR	Description
Local Government	81ZF(1)(b)	Power to require the owner or occupier of relevant premises in the local government area, to supply at the relevant premises, enough waste containers, other than standard general waste containers, to contain the general waste produced at the relevant premises.
Local Government	81ZF(2)	Power to consider reasonable, the number of standard general waste containers required at the relevant premises.
Local Government	81ZG(1)(a)	Power to require the occupier of the relevant premises to store general waste at the relevant premises in another type of waste container other than a standard general waste container.
Local Government	81ZH(1)(a)	Power to require a waste container supplied for the premises to be kept at a particular place at the premises.
Local Government	81ZH(2)(a)	Power to arrange to collect waste from the container at the place.
Local Government	81ZI(2)	Power to require the prescribed person to ensure certain things are supplied at the premises.
Local Government	81ZI(2)(a) (i)	Power to require the level of an elevated stand for the holding of all waste containers.

.2 Section 81ZS - Devolution - Waste Management in Local Government Areas - Act, 514, the administration and enforcement of Part 2 is devolved to each local government for its local government area. Section 81ZT – Devolution – Receiving and Disposing of Waste – Act, 514, the administration and enforcement of Part 3, to the extent it relates to a waste facility owned, operated or otherwise controlled by a local government, is devolved to the local government.

Instrument of Delegation Environmental Protection Regulation 2008 ("ENPR")

Local Government	81ZI(2)(a)	Power to require drainage of an imperviously paved area where
	(ii)	all waste containers can be placed

Division 2 – Removal of general waste

Entity power given to	Section of ENPR	Description
Local Government	81ZJ(2)	Power to give a written notice to the occupier of the relevant premises stating a number of matters listed in $s81ZJ(2)(a) - (c)$.
Local Government	81ZK(2)(a)	Power to approve and give written approval to the owner or occupier of the relevant premises for depositing or disposing of the waste.
Local Government	81ZK(2)(b)	Power to impose conditions on the approval.

Division 3 - Storage and treatment of industrial waste

Entity power given to	Section of ENPR	Description
Local Government	81ZL(1)	Power to require the occupier of the relevant premises where there is industrial waste to do a number of things as set out in section $81ZL(1)(a) - (c)$.
Local Government	81ZL(1)(a)	Power to require the number of industrial waste containers to be supplied at the premises for storing the waste at the premises safely, efficiently and without causing a nuisance.
Local Government	81ZL(1)(b)	Power to require the occupier of the relevant premises to keep the waste containers at a place at the premises.
Local Government	81ZL(4)	Power to approve a type of container as an industrial waste container for the storing of industrial waste at the premises within the local government area.
Local Government	81ZM	Power to require the occupier of the relevant premises where there is industrial waste to treat the waste to a standard
Local Government	81ZM	Power to approve the standard to treat waste for the occupier of the relevant premises where there is industrial waste.

Part 3 -

Receiving and Disposing of Waste

Entity power given to	Section of ENPR	Description
Waste Facility Owner or Operator	81ZQ(1)	Power to consent to the matters set out in section 81ZQ(1)(a) - (c).
Waste Facility Owner or Operator	81ZR(2)(b)	Power to give reasonable instructions to a person to deal with waste.

5

Instrument of Delegation Environmental Protection Regulation 2008 ('ENPR')

CHAPTER 8 - FEES

Part 3 -

Part 2 -

Annual Fees

Division 2 – Reduced annual fees in particular circumstances

Subdivision 3 - Offences and record keeping

Entity power given to	Section of ENPR	Description
Administering Authority	133	Power to require the holder of a relevant authority to pay the authority the difference between the annual fee and the reduced annual fee.

CHAPTER 9 - REPEAL, TRANSITIONAL AND SAVINGS PROVISIONS

Transitional and Savings Provisions

Division 2 - Transitional provisions about environmentally relevant activities

Subdivision 1 - General

Entity power given to	Section of ENPR	Description
Administering Authority	150(3)	In the specified circumstances, as soon as practicable after commencement, power to:
		 give the holder of the registration certificate a notice stating that, under this regulation, the activity is no longer an environmentally relevant activity; and
		(b) from the anniversary day of the registration certificate, the holder no longer needs a registration certificate to carry out the activity.
Administering Authority	151(2)	In the specified circumstances, as soon as practicable after commencement, power to give the holder of a relevant authority a notice stating that:
		 (a) under this regulation, the activity is still an environmentally relevant activity;
		 (b) the provision of schedule 2 applicable to the holder's activity;
		(c) from the anniversary day of the relevant authority, the holder is taken to have a relevant authority to carry out the activity mentioned in the provision of schedule 2 applicable to the holder's activity.
Administering Authority	153(2)	In the specified circumstances, as soon as practicable after commencement, power to give the holder of an environmental authority a notice stating that:
		 (a) under this regulation, the activity is still an environmentally relevant activity;
		(b) the provision of schedule 5 or 6 applicable to the holder's activity;
		(c) from the anniversary day of the former environmental authority, the holder is taken to have an environmental authority to carry out the activity mentioned in the provision of schedule 5 or 6 applicable to the holder's activity.

Instrument of Delegation Environmental Protection Regulation 2008 ("ENPR")

Schedule 2

LIMITATIONS TO THE EXERCISE OF POWER

- 1 Where Council in its budget or by resolution allocates an amount for the expenditure of Council funds in relation to a particular matter, in exercising delegated power in relation to that matter, the delegate will only commit Council to reasonably foreseeable expenditure up to the amount allocated.
- The delegate will not exercise any delegated power in relation to a matter which, to the delegate's knowledge, adversely affects, or is likely to adversely affect, Council's relations with the public at large.
- The delegate will not exercise any delegated power contrary to a resolution or other decision of Council (including a policy decision relating to the matter).
- 4. The delegate will not exercise any delegated power in a manner, or which has the foreseeable effect, of being contrary to an adopted Council policy or procedure.
- 5. The delegate will only exercise a delegated power under this resolution in a manner which complies with the requirements of Council's Planning Scheme, and any exercise of power which involves a departure from or variation of those requirements will only be undertaken by Council.
- The delegate will not exercise any delegated power which cannot lawfully be the subject of delegation by Council.

7

[2018 07 01 - ENPR - Delegation Instrument]

5.3.3 CP - 2556403 - Adoption of the Councillor Conduct Complaints Investigation Policy

Document Information

ECM ID 2556403

Author Manager Social & Corporate Performance

Endorsed

By General Manager Corporate Services

Date 3 December 2018

Précis

Adoption of the Councillor Conduct Complaints Investigation Policy

Summary

Council has developed a Councillor conduct complaints management process in accordance with the *Local Government Act 2009* (the Act) which is intended to ensure that breaches of Council's Councillor Code of Conduct Policy or any other inappropriate Councillor conduct are handled in accordance with legislative and regulatory requirements.

The Councillor Conduct Complaints Investigation Policy states how complaints about the inappropriate conduct of Councillors will be dealt with as required by the section 150AE of the Act.

Officer's Recommendation

That Council adopt the Councillor Conduct Complaints Investigation Policy

Financial and Resource Implications

No direct financial or resource implications arise from this report.

Link to Corporate/Operational Plan

Corporate Plan: EXC2.1 Deliver governance that provides sound organisational management and complies with relevant legislation.

Communication/Consultation (Internal/External)

This policy has been based on the Department of Local Government, Racing and Multicultural Affairs "Example Investigation Policy" available for Queensland Local Governments to adopt as a mandatory investigations policy for dealing with complaints about Councillor conduct in Queensland.

Internal consultation was undertaken with the Senior Management Team and Elected Members.

Legal Implications (Statutory Basis, Legal Risks)

No direct legal implications arise from this report.

Policy/Local Law/Delegation Implications

Direct policy implications which arise from this report have been addressed in the review of the relevant Councillor policies.

Asset Management Implications

No direct asset management implications arise from this report.

Report

Council has developed a Councillor conduct complaints management process in accordance with the *Local Government Act 2009* (the Act) which is intended to ensure that breaches of Council's Councillor Code of Conduct Policy or any other inappropriate Councillor conduct are handled in accordance with legislative and regulatory requirements.

The Councillor Conduct Complaints Investigation Policy states how complaints about the inappropriate conduct of Councillors will be dealt with as required by the section 150AE of the Act.



ECM ID: "ECM ID" MINUTE NUMBER: [Minute Number] ADOPTED ON/SIGN OFF DATE: [Date]

Councillor Conduct Complaints Investigation Policy

Table of Contents

1.	POLICY STATEMENT	1
2.	SCOPE	1
3.	POLICY OBJECTIVES	1
4.	BACKGROUND AND/OR PRINCIPLES	1
5.	GENERAL INFORMATION	1
6.	DEFINITIONS	4
7.	LEGISLATIVE REFERENCE	5
8.	RELATED POLICIES/PROCEDURES	5
9.	NEXT REVIEW	5
10.	VERSION CONTROL	5

1. POLICY STATEMENT

This policy states how complaints about the inappropriate conduct of Councillors will be dealt with as required by the section 150AE of the Local Government Act 2009 (LGA2009).

2. SCOPE

This policy applies to investigations and determinations of a complaint about the alleged inappropriate conduct of a Councillor/s which has been referred by the Independent Assessor.

3. POLICY OBJECTIVES

South Burnett Regional Council (Council) has developed a Councillor conduct complaints management process in accordance with the LGA2009 which is intended to ensure that breaches of Council's Councillor Code of Conduct Policy or any other inappropriate Councillor conduct are handled in accordance with legislative and regulatory requirements.

4. BACKGROUND AND/OR PRINCIPLES

To ensure the system of local government is accountable, effective, efficient and sustainable, the Councillors are responsible for performing their duties under section 12 of the LGA2009 in accordance with the local government principles pursuant to section 4(2) of LGA2009.

The local government principles are:

- (a) transparent and effective processes, and decision-making in the public interest; and
- (b) sustainable development and management of assets and infrastructure, and delivery of effective services; and
- (c) democratic representation, social inclusion and meaningful community engagement; and
- (d) good governance of, and by, local government; and
- (e) ethical and legal behaviour of Councillors and local government employees.

5. GENERAL INFORMATION

5.1. Confidentiality

Matters of suspected inappropriate conduct of a Councillor are confidential except as otherwise specifically provided for either in the LGA2009 or this policy.

Councillor Conduct Complaints Investigation Policy - Version 4

Page 1 of 5

Note: It must be kept in mind that the matter is an allegation only and not yet proven. Further, there will be circumstances where the detail of the referral will need to remain confidential to the local government. Any release of confidential information that a Councillor knows, or should reasonably know, to be confidential to the local government may be contrary to section 171(3) of the LGA2009 and dealt with as misconduct.

5.2. Natural Justice

Any investigation of suspected inappropriate conduct of a Councillor/s must be carried out in accordance with natural justice. An overview of the principles of natural justice follows.

"Natural justice" or procedural fairness, refers to three key principles:

- the person being investigated has a chance to have his or her say before adverse formal findings are made and before any adverse action is taken (fair hearing);
- the investigator(s) should be objective and impartial (absence of bias); and
- any action taken is based on evidence (not suspicion or speculation).

A fair hearing means the Councillor who is the subject of the suspected inappropriate conduct matter must be told of the case against them including any evidence and be provided, with an opportunity to put their case in writing at least two business days before the investigation report is provided to the Councillors as part of the meeting agenda.

An absence of bias means that any investigation must not be biased or be seen to be biased in any way. This principle embodies the concept of impartiality.

Decisions based on evidence requires that the investigation should not be based on mere speculation or suspicion but instead must be based upon logical proof or evidence material.

A proper examination of all issues means the investigation must give a proper and genuine consideration to each party's case.

5.3. Protection from Reprisal

As part of the system of Councillor complaints management, another Councillor or local government employee who makes a complaint or notification or intends to make a complaint or notification against a Councillor, are protected from acts of reprisal, payback or revenge.

5.4. Independent Assessor's Referral

The Council may receive from the Independent Assessor a referral notice about the suspected inappropriate conduct of a Councillor/s. Council may also receive referrals directly.

5.5. Receipt of the Independent Assessor's Referral

On receipt of a referral notice about the suspected inappropriate conduct of a Councillor/s from the Independent Assessor, the Council's Chief Executive Officer (CEO) will forward a copy of that referral notice to the Mayor and all Councillors as a confidential document.

Should the Mayor or a Councillor/s (other than the subject of the complaint or the complainant) disagree with any recommendation accompanying the Independent Assessor's referral notice or form the opinion that the complaint should be dealt with in a way other than under this policy, the Mayor or Councillor may request the matter be placed on the agenda of the next Council meeting to decide on the appropriate process to investigate the complaint. Such a request must be made in accordance with the Council's Conduct of Council & Committee Meetings Policy.

5.6. Investigator

Unless otherwise resolved by Council, the Mayor will manage the investigation of suspected inappropriate conduct of other Councillors.

If the suspected inappropriate conduct involves conduct that in the circumstances, the Mayor believes, it is in the best interests of the investigation to refer the matter for external investigation,

Councillor Conduct Complaints Investigation Policy - Version 4

Page 2 of 5

then the CEO must refer the suspected inappropriate conduct to the President of the Tribunal to investigate and make recommendations to the Council about dealing with the conduct.

If the suspected inappropriate conduct involves:

- an allegation about the conduct of the Mayor, or
- the Mayor as the complainant, then

the CEO must refer the suspected inappropriate conduct to the President of the Tribunal to investigate and make recommendations to the Council about dealing with the conduct.

5.7. Early Resolution

Before beginning an investigation, the investigator must consider whether the matter is appropriate for resolution prior to the investigation. This consideration includes any recommendation made by the Independent Assessor.

A matter is only appropriate for early resolution if the parties to the matter agree to explore early resolution.

The investigator may engage an independent person with suitable qualifications or experience to facilitate this process.

If the matter cannot be resolved, the matter will then be investigated as outlined in this policy.

If the matter is resolved prior to investigation, the investigator will advise the CEO of this outcome. In turn, the CEO will advise the Mayor (if the Mayor is not the investigator) and all Councillors that the matter has been resolved. The CEO will also ensure that the Councillor Conduct Register is updated to reflect this outcome.

5.8. Timeliness

The investigator will make all reasonable endeavours to complete the investigation and provide a report for inclusion on the agenda of a Council meeting no more than eight (8) weeks after the receipt of the complaint.

Note: If the investigator is of the opinion that it may take longer than eight (8) weeks to complete the investigation, the matter should be raised with the Mayor (if the Mayor is not the investigator) to seek an extension of time.

5.9. Assistance for investigator

If the Mayor is the investigator of a matter of suspected inappropriate conduct, the Mayor may use section 170A of the LGA2009 to seek assistance during the investigation.

The Mayor is authorised by Council to expend money as reasonably needed to engage contractors in accordance with the Council's procurement policy.

5.10. Possible misconduct or corrupt conduct

If during the course of an investigation the investigator obtains information which indicates a Councillor/s may have engaged in misconduct, the investigator must cease the investigation and advise the CEO. The CEO will then notify the Independent Assessor of the possible misconduct.

If during the course of an investigation, the investigator obtains information which indicates a Councillor/s may have engaged in corrupt conduct, the investigator must cease the investigation and advise the CEO. The CEO will then notify the Crime and Corruption Commission of the possible corrupt conduct.

Instances of suspected misconduct or corrupt conduct may be referred back to the Council if determined by the Independent Assessor or Crime and Corruption Commission to be inappropriate conduct.

Councillor Conduct Complaints Investigation Policy - Version 4

Page 3 of 5

5.11. Completion of investigation

On the completion of an investigation, the investigator will provide a report to the Council outlining the investigation process, the investigation findings, any recommendations about dealing with the conduct and a record of the investigation costs.

The Council will consider the findings and recommendations of the investigator's report and decide whether the Councillor has engaged in inappropriate conduct and, if so, what action it will take under section 150AH of the LGA2009.

Provisions for internal and external review of decisions are set out in sections 150CO to 150CS of the LGA2009.

5.12. Notice about the outcome of investigation

After an investigation is finalised, the Council must give notice about the outcome of the investigation to the person who made the complaint about the Councillor/s' conduct that was the subject of the investigation.

5.13. Councillor conduct register

The CEO must ensure decisions about suspected inappropriate conduct of a Councillor/s must be entered into the Councillor Conduct Register.

Where a complaint has been resolved under section 5.7 of this policy, the CEO will update the register to reflect that the complaint was withdrawn.

5.14. Expenses

Council must pay any reasonable expenses of Council associated with the informal early resolution or investigation of suspected inappropriate conduct of a Councillor including any costs of:

- the president of the Tribunal in undertaking an investigation for Council;
- a mediator engaged under this investigation policy;
- · a private investigator engaged on behalf of or by the investigator;
- travel where the investigator needed to travel to undertake the investigation or to interview witnesses;
- seeking legal advice; and
- engaging an expert.

Council may order the subject Councillor reimburse it for all or some of the costs arising from the Councillor's inappropriate conduct.

Any costs incurred by complainants or the subject Councillors will not be met by Council.

6. DEFINITIONS

Independent Assessor means the Independent Assessor appointed under section 150CV of the LGA2009.

Behavioural standard means a standard of behaviour for Councillors set out in the Councillor Code of Conduct Policy approved under section 150E of the LGA2009.

conduct includes -

- a) failing to act; and
- b) a conspiracy, or attempt, to engage in conduct.

Councillor conduct register means the register required to be kept by Council as set out in section 150DX of the LGA2009.

Inappropriate conduct see section 150K of the LGA2009.

Investigator means the person responsible under this policy for carrying out the investigation of the suspected inappropriate conduct of a Councillor or Mayor.

Councillor Conduct Complaints Investigation Policy - Version 4

Page 4 of 5

LGA2009 means the Local Government Act 2009

Local government meeting means a meeting of -

- a) a local government; or
- b) a committee of a local government.

Misconduct see section 150L of the LGA2009 model procedures see section 150F of the LGA2009.

Natural justice - a set of principles to ensure fair and just decision making, including a fair hearing, an absence of bias, decisions based on evidence, and the proper examination of all issues.

Referral notice see section 150AC of the LGA2009.

Tribunal means the Councillor Conduct Tribunal as established under section 150DK of the LGA2009.

Unsuitable meeting conduct see section 150H of the LGA2009.

7. LEGISLATIVE REFERENCE

Local Government Act 2009 Crime and Corruption Act 2001

8. RELATED POLICIES/PROCEDURES

Councillor Code of Conduct Policy Conduct of Council & Committee Meetings Policy Acceptable Request Guidelines Expenses Reimbursement Policy for Councillors

9. NEXT REVIEW

December 2020

10. VERSION CONTROL

Version	Revision Description	Approval Date
1	Adoption of policy	8 April 2008
2 Revision of policy		24 June 2014
3	Revision of policy	15 February 2017
4	Creation of separate complaints policy for Councillors	Anticipated 12 December 2018

Mark Pitt CHIEF EXECUTIVE OFFICER

Date

Councillor Conduct Complaints Investigation Policy - Version 4

Page 5 of 5

5.3.4 CP - 2556511 - Adoption of the Councillor Code of Conduct Policy

Document Information

ECM ID2556511AuthorManager Social & Corporate PerformanceEndorsed
ByGeneral Manager Corporate ServicesDate3 December 2018

Précis

Adoption of the Councillor Code of Conduct Policy.

Summary

The *Local Government Act 2009* (the Act) provides a regulatory framework for the adoption and enforcement of a Councillor code of conduct in Queensland.

The Councillor Code of Conduct Policy once adopted by resolution of Council is considered to be a "local government procedure" for the purposes of section 176(4)(a) of the Act, meaning breaches of this policy are considered to be breaches of the Act.

Whilst it is recognised that this policy is not exhaustive, it sets out the standards of behaviour expected of the Councillors and the Mayor ('Councillors') when carrying out their roles, responsibilities and obligations as elected representatives for the South Burnett Regional Council.

Officer's Recommendation

That Council adopt the Councillor Code of Conduct Policy.

Financial and Resource Implications

No direct financial or resource implications arise from this report.

Link to Corporate/Operational Plan

Corporate Plan: EXC2.1 Deliver governance that provides sound organisational management and complies with relevant legislation.

Communication/Consultation (Internal/External)

This policy has been based on the Department of Local Government, Racing and Multicultural Affairs documents which are provided to assist local governments to develop policies that align with the changes to the Act.

Internal consultation was undertaken with the Senior Management Team and Elected Members.

Legal Implications (Statutory Basis, Legal Risks)

No direct legal implications arise from this report.

Policy/Local Law/Delegation Implications

Direct policy implications which arise from this report have been addressed in the review of the relevant Councillor policies.

Asset Management Implications

No direct asset management implications arise from this report.

Report

The *Local Government Act 2009* (the Act) provides a regulatory framework for the adoption and enforcement of a Councillor code of conduct in Queensland.

The Councillor Code of Conduct Policy once adopted by resolution of Council is considered to be a "local government procedure" for the purposes of section 176(4)(a) of the Act, meaning breaches of this policy are considered to be breaches of the Act.

Whilst it is recognised that this policy is not exhaustive, it sets out the standards of behaviour expected of the Councillors and the Mayor ('Councillors') when carrying out their roles, responsibilities and obligations as elected representatives for the South Burnett Regional Council.





Councillor Code of Conduct Policy

Table of Contents

1.	POLICY STATEMENT	1
2.	SCOPE	1
3.	POLICY OBJECTIVES	1
4.	BACKGROUND AND/OR PRINCIPLES	.1
5.	GENERAL INFORMATION	.2
6.	DEFINITIONS.	.4
7.	LEGISLATIVE REFERENCE	.5
8.	RELATED POLICIES/PROCEDURES	.5
9.	NEXT REVIEW	.5
10.	VERSION CONTROL	.5

1. POLICY STATEMENT

This Councillor Code of Conduct Policy sets out the standards of behaviour expected of the Councillors and the Mayor ('Councillors') when carrying out their roles, responsibilities and obligations as elected representatives for the South Burnett Regional Council.

2. SCOPE

This Councillor Code of Conduct Policy applies to the Councillors of the South Burnett Regional Council.

3. POLICY OBJECTIVES

To ensure the system of local government is accountable, effective, efficient and sustainable, the Councillors are responsible for performing their duties under section 12 of the *Local Government Act 2009* (the Act) in accordance with the local government principles pursuant to section 4(2) of the Act.

The local government principles are:

- (a) transparent and effective processes, and decision-making in the public interest; and
- (b) sustainable development and management of assets and infrastructure, and delivery of effective services; and
- (c) democratic representation, social inclusion and meaningful community engagement; and
- (d) good governance of, and by, local government; and
- (e) ethical and legal behaviour of Councillors and local government employees.

4. BACKGROUND AND/OR PRINCIPLES

The requirements of this policy are in addition to the roles, responsibilities and obligations of the Councillors, as set out in the Act.

This policy has been adopted by resolution of Council and accordingly is considered to be a "local government procedure" for the purposes of section 176(4)(a) of the Act, meaning breaches of this policy are considered to be breaches of the Act. While it is recognised that this policy is not exhaustive, it does identify the main responsibilities of Councillors. Where there is any inconsistency between this policy and the Code of Conduct for Councillors in Queensland (CCCQ) and the Act, the CCCQ and the Act take precedence.

Councillor Code of Conduct - Version 6

Page 1 of 5

5. GENERAL INFORMATION

2

This policy provides a set of values that describe the types of conduct Councillors should demonstrate under each principle. These values are listed below:

- 1. In making decisions in the public interest, Councillors will:
 - make decisions in open council meetings;
 - properly inform relevant personnel of all relevant information;
 - make decisions in accordance with law and policy; and
 - commit to exercising proper diligence, care and attention.
 - To ensure the effective and economical delivery of services, Councillors will:
 - manage Council resources effectively, efficiently and economically; and
 foster a culture of excellence in service delivery.
- 3. In representing and meaningfully engaging with the community, Councillors will:
 - show respect to all persons;
 - clearly and accurately explain Council's decisions; and
 - accept and value differences of opinion.
- 4. In exercising good governance, Councillors are committed to:
 - the development of open and transparent processes and procedures; and
 - keeping clear, concise and accessible records of decisions.
- 5. To meet the community's expectations for high level leadership, Councillors will:
 - be committed to the highest ethical standards; and
 - uphold the system of Local Government and relevant laws applicable.

This policy also sets out standards of behaviour aimed at helping Councillors

understand how the principles and values are put into practice while performing their official duties as elected representatives.

Each standard of behaviour is not intended to cover every possible scenario. However, they provide general guidance about the manner in which Councillors are expected to conduct themselves.

All councillors must demonstrate the three (3) Standards of behaviour summarised as the three (3) R's being:

- 1. RESPONSIBILITIES
- 2. RESPECT
- 3. REPUTATION

Each standard of behaviour includes, but is not limited to, several examples to guide Councillors in complying with the Code of Conduct when carrying out their role as elected officials. Councillors are to understand and comply with the following standards of behaviour as set out in the Code of Conduct listed below.

- 1. Carry out RESPONSIBILITIES conscientiously and in the best interests of the Council and the community
 - 1.1 Attend and participate meaningfully in all Council meetings, briefings, relevant workshops and training opportunities to assist Councillors in fulfilling their roles other than in exceptional circumstances and/or where prior leave is given;
 - 1.2 Respect and comply with all policies, procedures and resolutions of Council;
 - 1.3 Use only official Council electronic communication accounts (e.g. email accounts) when conducting Council business;
 - 1.4 Report any suspected wrongdoing to the appropriate entity in a timely manner;
 - 1.5 Ensure that their behaviour or capacity to perform their responsibilities as a Councillor is not impaired by the use of substances that may put them or others at

Councillor Code of Conduct - Version 6

Page 2 of 5

risk while performing their duties (for example, alcohol, illegal drugs or prescribed/non-prescribed and/or restricted substances); and

- Cooperate with any investigation being undertaken by the local government or other entity.
- 2. Treat people in a reasonable, just, RESPECTFUL and non-discriminatory way
 - Show respect for fellow Councillors, Council employees and members of the public;
 - 2.2 Not bully, harass, intimidate or act in a way that the public would reasonably perceive a Councillor's behaviour to be derogatory towards other Councillors, Council employees and members of the public; and
 - 2.3 Be respectful of other people's rights, views and opinions.
- 3. Ensure conduct does not reflect adversely on the REPUTATION of Council
 - 3.1 When expressing an opinion dissenting with the majority decision of Council, respect the democratic process by acknowledging that the Council decision represents the majority view of the Council;
 - 3.2 When making public comment, clearly state whether they are speaking on behalf of Council or expressing their personal views;
 - 3.3 Avoid making unnecessary or irrelevant comments or accusations about Councillors or Council employees in order to undermine them or their position; and
 - 3.4 Ensure behaviour and presentation is appropriate to maintain the dignity of the office of the Councillor.

A complaint about the conduct of a Councillor must be submitted to the Independent Assessor who will assess the complaint and determine the category of the allegation. In order of most to least serious, the categories of complaint are corrupt conduct, misconduct, inappropriate conduct and then unsuitable meeting conduct.

Unsuitable meeting conduct

Under section 150H of the Act, any conduct by a Councillor that is contrary to the standards of behaviour in the Code of Conduct that occurs within a meeting of Council (including standing committee meetings), is dealt with as unsuitable meeting conduct.

Unsuitable meeting conduct by a Councillor is dealt by the Chairperson of the meeting. It is important that the Chairperson deal with matters of unsuitable meeting conduct locally, and as efficiently and effectively as possible so that Council can continue with their business of making effective decisions in the public interest.

Note: Chairpersons of meetings are carrying out a statutory responsibility under the Act to manage and lead the meeting. As such, where a Chairperson behaves inappropriately in a meeting this involves a serious breach of the trust placed in them as the Chairperson of the meeting and may be dealt with as misconduct.

Inappropriate conduct

Under section 150K of the Act, any conduct by a Councillor that is contrary to the standards of behaviour in the Code of Conduct or a policy, procedure or resolution of a Council, and is not unsuitable meeting conduct, misconduct or corrupt conduct (i.e. occurs outside of a meeting of Council) is dealt with as inappropriate conduct.

The conduct of a Councillor is also inappropriate conduct if the conduct contravenes an order by the Chairperson of a meeting of Council for the Councillor to leave the meeting, or is conduct at Council meetings that leads to orders for the Councillor's unsuitable meeting conduct being made on three (3) occasions within a period of one (1) year.

The Independent Assessor is responsible for assessing allegations of suspected inappropriate conduct. If the Independent Assessor chooses to refer the matter to the Council to deal with, the Council must deal with the matter as quickly and effectively as possible.

Councillor Code of Conduct - Version 6

Page 3 of 5

Misconduct

Councillors are required to comply with all laws that apply to local governments. This includes refraining from engaging in misconduct.

The Independent Assessor is responsible for assessing and investigating instances of suspected misconduct. The Independent Assessor may then refer the matter to the Councillor Conduct Tribunal to be heard and determined.

The conduct of a Councillor is misconduct if the conduct:

- adversely affects, directly or indirectly, the honest and impartial performance of the Councillor's functions or exercise of powers, or
- is, or involves:
 - a breach of trust placed in the Councillor;
 - misuse of information or material acquired by the Councillor, whether the misuse is for the benefit of the Councillor or for the benefit or to the detriment of another person;
 - a Councillor giving a direction to any Council employee (other than the Mayor giving direction to the Chief Executive Officer and senior executive employees)
 - a release of confidential information outside of the Council;
 - failure by a Councillor to report a suspected material personal interest, conflict of interest or perceived conflict of interest of another Councillor; or
- is a failure by the Councillor to comply with:
 - an order made by the Council or Tribunal;
 - any acceptable request guidelines of the Council made under section 170A of the Act; or
 - the reimbursement of expenses policy of the Council.

The conduct of a Councillor is also misconduct if the conduct leads to the Councillor being disciplined for inappropriate conduct on three occasions within a period of one year, or is conduct that is identified in an order of Council that will be dealt with as misconduct if the Councillor engages in the conduct again.

Corrupt conduct

Corrupt conduct is defined by, and dealt with, under the *Crime and Corruption Act 2001* and must be referred to the Crime and Corruption Commission. For a Councillor, corrupt conduct involves behaviour that:

- adversely affects or could adversely affect the performance of the Councillors responsibilities; and
- involves the performance of the Councillors responsibilities in a way that:
 - is not honest or impartial; or
 - involves a breach of the trust placed in the Councillor; or
 - involves the misuse of information acquired by the Councillor; and
- is engaged in for the purpose of providing a benefit or a detriment to a person; and
- if proven would be a criminal offence.

Failure to comply with the standards of behaviour in this Code of Conduct, or other conduct prescribed in this Code of Conduct may give rise to a complaint against a Councillor's conduct and subsequent disciplinary action under the Act.

6. DEFINITIONS

Independent Assessor means the person who will investigate all Councillor complaints (other than unsuitable meeting conduct).

Crime and Corruption Commission means the organisation that will investigate complaints about corrupt conduct.

Councillor Code of Conduct - Version 6

Page 4 of 5

Councillor Conduct Tribunal means a body, created under the Act that is responsible for hearing and deciding a complaint of misconduct by a Councillor.

7. LEGISLATIVE REFERENCE

Local Government Act 2009 Crime and Corruption Act 2001

8. RELATED POLICIES/PROCEDURES

South Burnett Regional Council Acceptable Request Guidelines Conduct of Council and Committee Meetings Policy Expenses Reimbursement Policy for Councillors Councillor Conduct Complaints Investigation Policy Media Relations Policy Portfolio Representative Policy

Department of Local Government, Racing and Multicultural Affairs

Code of Conduct for Councillors in Queensland Councillor Conduct Examples for Queensland Local Governments Example Investigation Policy

9. NEXT REVIEW

December 2020

10. VERSION CONTROL

Version	Revision Description	Approval Date
1	Adoption of Policy	9 April 2008
2	Revision of Policy	6 October 2010
3	Revision of Policy	16 May 2012
4	Revision of Policy	7 April 2016
5	Revision of Policy	13 June 2018
6	Legislation Update	Anticipated 12 December 2018

Mark Pitt CHIEF EXECUTIVE OFFICER

Date

Councillar Code of Conduct - Version 6

Page 5 of 5

5.3.5 CP - 2556569 - Adoption of the Administrative Action Complaints Management Policy

Document Information

ECM ID 2556569

Author Manager Social & Corporate Performance

Endorsed

By General Manager Corporate Services

Date 3 December 2018

Précis

Adoption of the Administrative Action Complaints Management Policy.

Summary

Pursuant to section 306 of the *Local Government Regulation 2012*, Council must adopt a complaints management process that effectively manages administrative action complaints from receipt to resolution; and implement written policies and procedures supporting the complaints management process.

On 15 February 2015, Council adopted the Administrative Action and Councillor Conduct Complaints Management Policy.

Due to changes to the *Local Government Act 2009* relating to how Councillor conduct complaints are managed, the scope of this policy has been revised accordingly to only cover complaints of an administrative action nature.

Officer's Recommendation

That Council adopt the Administrative Action Complaints Management Policy

Financial and Resource Implications

No direct financial or resource implications arise from this report.

Link to Corporate/Operational Plan

Corporate Plan: EXC2.1 Deliver governance that provides sound organisational management and complies with relevant legislation.

Communication/Consultation (Internal/External)

Internal consultation was undertaken with the Senior Management Team and Elected Members.

Legal Implications (Statutory Basis, Legal Risks)

No direct legal implications arise from this report.

Policy/Local Law/Delegation Implications

Direct policy implications which arise from this report have been addressed in the review of the relevant Councillor policies.

Asset Management Implications

No direct asset management implications arise from this report.

Report

Pursuant to section 306 of the *Local Government Regulation 2012*, Council must adopt a complaints management process that effectively manages administrative action complaints from receipt to resolution; and implement written policies and procedures supporting the complaints management process.

On 15 February 2015, Council adopted the Administrative Action and Councillor Conduct Complaints Management Policy.

Due to changes to the *Local Government Act 2009* relating to how Councillor conduct complaints are managed, the scope of this policy has been revised accordingly to only cover complaints of an administrative action nature.



ECM ID: "ECM ID" MINUTE NUMBER: [Minute Number] ADOPTED ON/SIGN OFF DATE: [Date]

Administrative Action Complaint Management Policy

Table of Contents

1.	POLICY STATEMENT	.1
2	SCOPE	1
3.	POLICY OBJECTIVES	.1
4.	BACKGROUND AND/OR PRINCIPLES	2
5.	GENERAL INFORMATION	.2
6.	DEFINITIONS	.3
7.	LEGISLATIVE REFERENCE	.4
8.	RELATED POLICIES/PROCEDURES	4
9.	NEXT REVIEW	4

1. POLICY STATEMENT

This policy has been developed in accordance with the obligations of local government as provided for in the *Local Government Act 2009* (LGA2009) and *Local Government Regulation 2012* (LGR2012) and should be viewed in line with Council's Administrative Action Complaint Management Process.

2. SCOPE

This policy applies to all complaints relating to an Administrative Action of Council made to South Burnett Regional Council.

This policy does not apply to a complaint:

- · which is a request for service, or information;
- in relation to Fraud and Corruption allegations. Complaints made about alleged Fraud and Corruption matters will be investigated in accordance with Council's Fraud and Corruption Framework;
- in relation to the conduct of a Councillor. Complaints made about alleged Councillor conduct matters will be investigated in accordance with Council's Councillor Complaints Investigation Policy;
- regarding a decision made under a Local Law which is reviewable under a local law process;
- about Council employee conduct. Complaints about Council employee conduct will be investigated by the Chief Executive Officer in accordance with Council's Employee Code of Conduct;
- regarding any matter already covered by a separate statutory review process, for example, planning complaints covered under the Sustainable Planning Act 2009 or competitive neutrality complaints covered under the LGA2009.
- regarding Public Interest Disclosures made under the Public Interest Disclosure Act 2010; or
- about a court decision.

3. POLICY OBJECTIVES

Complaints are an essential part of any accountability process and South Burnett Regional Council (Council) has developed an Administrative Action Complaint Management Process (CMP) intended to:

enable poor decisions to be rectified quickly and efficiently;

Administrative Action Complaint Management Policy – Version 4

Page 1 of 4

- identify and rectify defective business processes;
- promote customer satisfaction; and
- develop good administrative practice.

4. BACKGROUND AND/OR PRINCIPLES

Council believes that good complaints management is an integral part of quality customer service, as it provides tangible benefits for Council, its employees and in particular the public.

Council encourages discussion as a first step in resolving issues, failing which a Preliminary Assessment of the complaint is carried out, and if necessary, an investigation follows.

By implementing its CMP, Council seeks to: -

- ensure that, to the greatest practical extent, all complaints are dealt with fairly, promptly, professionally, in confidence (subject to any legal requirements) and in a manner respectful to the Complainant;
- encourage feedback along with a culture that respects a person's right to complain about any aspect of Council's operations;
- identify appropriate remedies for complaint issues;
- adopt internal accountability for the effective operation of the CMP;
- use complaint data captured on the Administrative Action Complaint Management Database to identify and rectify systematic and recurring problems; and
- promote and support the handling of complaints as well as acknowledging their value by ensuring that complainants are provided with information on this policy and ensuring the policy is available on Council's website.

5. GENERAL INFORMATION

Feedback and complaints are valued so that Council can continually improve its processes and service delivery. Complainants can be assured that their complaint will be readily received, they will be treated with respect, their issues will be taken seriously and they will receive a meaningful response. Complainants will not suffer any reprisal from Council or its officers for making a complaint. Council equips employees with the necessary skills to appropriately receive and record the complaint, consider the issues, adopt appropriate investigation methods, refer the complaint to an external agency (where necessary and legislatively required), make decisions, communicate progress and convey the decision - all within reasonable timeframes.

The process adopted:-

- recommends discussion as a first step in attempting to resolve issues;
- ensures employees make themselves available to provide reasonable assistance to Complainants in submitting Complaints; and advising on any additional information or material which may be required;
- provides a structured process to receive, record, understand, investigate, manage and make a
 decision on a complaint;
- provides a mechanism for an Internal Review of a complaint Decision; and
- advises a Complainant of the decision and any appeal options available, should they remain
 unsatisfied with the complaint Decision and/or Review Decision.

Types of complaints which can be made:

Administrative Action Complaint

This type of complaint is about an administrative action, inaction, decision, failure to make a decision or the formulation or a proposal or intention of a local government. This type of complainant can be made by a person directly affected by that action or by another person on behalf of a complainant, provided written authority to do so is provided with the Complaint Form.

Administrative Action Complaint Management Policy - Version 4

Page 2 of 4

An Administrative Action Complaint must be made no later than six (6) months after the Complainant was notified or made aware of the decision or action in question.

Councillor Conduct Complaint

This type of complaint is about the conduct of a Councillor (including the Mayor or Deputy Mayor) and could relate to unsuitable meeting conduct, inappropriate conduct, misconduct, corrupt conduct or another matter, such as a breach of Council's Councillor Code of Conduct Policy. These matters are dealt with under Council's Councillor Complaints Investigation Policy and is not part of Council's CMP.

Petition

Petitions are dealt with pursuant to the Council's Conduct of Council & Committee Meetings Policy and is not part of Council's CMP.

Employee Conduct Complaints

Employee Conduct Complaints are dealt with pursuant to the Council's Employee Conduct of Conduct Policy and is not part of Council's CMP.

Notwithstanding the above, it is the right of an individual to lodge a complaint at any time, with an external agency relative to the nature of the complaint.

Administrative Action Complaint Management Process (CMP)

Council's CMP consists of the following four (4) stage process: -

Stage 1 – Assessment of Complaint

Determines the complaint type, severity, complexity and urgency

Stage 2 – Investigation and Decision

Consists of gathering of information, investigation processes and issue of a Complaint Decision by the relevant General Manager

Stage 3 – Internal Review and Decision

Conducted by the Chief Executive Officer and requested by the Complainant where they are not satisfied with the investigative process and Complaint Decision

Stage 4 - External Review

Complainants are provided with the options available to them to contact External Agencies, should they still not be satisfied with either the Complaint Decision or the Internal Review Decision.

6. **DEFINITIONS**

Terms used in this document have the following meanings:

Administrative Action Complaint is an expression of dissatisfaction made in person, by telephone, email, online form, mail, fax, anonymously or by representative for a person affected by:

- a decision, or a failure to make a decision, including a failure to provide a written statement of reasons for a decision;
- · an act, or a failure to do an act;
- · the formulation of a proposal or intention by Council; or
- the making of a recommendation by Council.

Administrative Action Complaint Management Policy - Version 4

Page 3 of 4

Administrative Action Complaint Management Database means a database managed by Council for recording complaint details and outcomes as well as details required for statutory and Council reporting.

Complainant means the person or party making a Complaint.

Complaint Decision means the decision by the Investigating Officer in relation to the complaint.

Council means the South Burnett Regional Council.

Councillor means an elected representative of a local government, including the Mayor and Deputy Mayor.

Employee means a person employed by or contracted to Council - whether a permanent, part-time, temporary or casual.

External Agency means an organisation or company external to Council that interact with Council and may influence Council decision but are not under its direct control.

Internal Review means a review by the CEO (or delegated person) of the complaint, investigation process/methods and Complaint Decision.

Request for Service means a requirement for Council to carry out action on an operational issue.

7. LEGISLATIVE REFERENCE

Local Government Act 2009 Local Government Regulation 2012

8. RELATED POLICIES/PROCEDURES

Administrative Action Complaint Procedure Councillor Code of Conduct Policy Councillor Complaints Investigation Policy Conduct of Council & Committee Meetings Policy Employee Code of Conduct Policy Fraud & Corruption Prevention Management Framework

9. NEXT REVIEW

December 2020

10. VERSION CONTROL

Version	Revision Description	Approval Date
1	Adoption of policy	8 April 2008
2	Revision of policy	24 June 2014
3	Revision of policy	15 February 2017
4	Revision of policy	Anticipated - 12 December 2018

Mark Pitt CHIEF EXECUTIVE OFFICER

Date

Administrative Action Complaint Management Policy - Version 4

Page 4 of 4

5.3.6 CP - 2556588 - Adoption of Council's Conduct of Council & Committee Meetings Policy

Document Information

ECM ID 2556588

Author Manager Social & Corporate Performance

Endorsed

By General Manager Corporate Services

Date 3 December 2018

Précis

Adoption of Council's Conduct of Council & Committee Meetings Policy.

Summary

A good governance approach congruent with ethical, accountable and transparent decision making is a mandate of Council. The purpose of the Conduct of Council & Committee Meetings Policy is to set out the arrangements that govern the conduct of business and proceedings at Council and Committee meetings.

The Conduct of Council & Committee Meetings Policy is to be regularly reviewed as part of Council's commitment to good governance.

Officer's Recommendation

That the Conduct of Council & Committee Meetings Policy be adopted.

Financial and Resource Implications

No direct financial or resource implications arise from this report.

Link to Corporate/Operational Plan

EXC1 Effective financial management EXC2 Effective business management EXC4 Ethical, accountable and transparent decision-making

Communication/Consultation (Internal/External)

The Conduct of Council & Committee Meetings Policy was circulated to Councillors and the Senior Management Team providing suitable time for review and response.

The Conduct of Council & Committee Meetings Policy was tabled for discussion at Council's Portfolio Meeting in November 2018.

Legal Implications (Statutory Basis, Legal Risks)

No direct legal implications arise from this report.

Policy/Local Law/Delegation Implications

Direct policy implications which arise from this report have been addressed in the review of the relevant Councillor policies.

Asset Management Implications

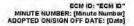
No direct asset management implications arise from this report.

Report

A good governance approach congruent with ethical, accountable and transparent decision making is a mandate of Council. The purpose of the Conduct of Council & Committee Meetings Policy is to set out the arrangements that govern the conduct of business and proceedings at Council and Committee meetings.

The Conduct of Council & Committee Meetings Policy is to be regularly reviewed as part of Council's commitment to good governance.





Conduct of Council & Committee Meetings Policy

Table of Contents

1.	POLICY STATEMENT	1
2.	SCOPE	.1
3.	POLICY OBJECTIVES	1
4.	BACKGROUND AND/OR PRINCIPLES	. 1
5.	GENERAL INFORMATION	.1
6.	DEFINITIONS	24
7.	LEGISLATIVE REFERENCE	25
8.	RELATED POLICIES/PROCEDURES	25
9.		25
10.	VERSION CONTROL	26

1. POLICY STATEMENT

This policy has been developed in accordance with the obligations of local government as provided for in the *Local Government Act 2009* (LGA2009) and *Local Government Regulation 2012* (LGR2012).

2. SCOPE

This policy applies to all Councillors and Council employees, Council committee members, invited guests, media representatives and the general public.

3. POLICY OBJECTIVES

The object of this policy is to establish procedures for the conduct of Council and committee meetings, including the post-election meeting and to provide for the orderly and proper conduct of Council and committee meetings.

4. BACKGROUND AND/OR PRINCIPLES

This policy supports the State government prescribed:

- Local Government Principles under section 4 of the LGA2009;
- Model Meeting Procedures for local government; and
- Standing Orders of Council Meetings including Standing Committees Best Practice Guide.

5. GENERAL INFORMATION

PART 1 MEETINGS OF THE COUNCIL

Division 1 - Time of Meetings

1. Times of Ordinary Meetings

- 1.1 The days and times of ordinary meetings of the Council will be as resolved at the post-election meeting and from time to time thereafter.
- 1.2 All ordinary meetings of the Council will be held at its public office unless otherwise resolved at an ordinary meeting.
- 1.3 Council must, at least once in each year, publish in a newspaper circulating generally in the South Burnett area and the on the Council website, a notice of the days and times when its ordinary meetings will be held.

Conduct of Council & Committee Meetings Policy - Version 3

Page 1 of 26

1.4 Council must display in a conspicuous place in its public office a notice of the days and times when its meetings will be held and meeting of its committees will be held.

2. Special Meetings

- 2.1 The Chief Executive Officer (CEO) will call a special meeting of the Council if -
 - (a) the special meeting is required by a resolution of the Council; or
 - a written request for the special meeting is lodged with the CEO under section 2.2 (Special Meetings) of this policy; or
 - a special meeting is required to comply with the LGA2009 or some other legislation; or
 - (d) where the CEO determines it is in the interests of the Council that a special meeting be held.
- 2.2 A written request for a special meeting of the Council will -
 - (a) be signed by the Mayor or three (3) or more Councillors; and
 - (b) specify the object of the special meeting; and
 - (c) propose a day and time for the holding of the special meeting.
- 2.3 The CEO calls a special meeting by giving written notice of the date and the time of the meeting, and the business to be conducted at the meeting, to each Councillor, (see section 258 of the LGR2012).

Division 2 - Agenda for Council Meetings

3. Notice and Agenda for Council Meetings

- 3.1 The CEO will distribute a written notice of the meeting at least two (2) days prior to each meeting. The only business that may be conducted at a special meeting is the business specified in the notice of meeting (see section 258 LGR2012).
- 3.2 Any notice of meeting or agenda will be given to a Councillor by -
 - (a) personal delivery; or
 - (b) delivery to a nominated address; or
 - (c) post; or
 - (d) facsimile transmission; or
 - (e) electronic mail.

Division 3 - Procedures for Meetings of Council

- 4. Presiding Officer
 - 4.1 The Mayor will preside at a meeting of the Council.
 - 4.2 If the Mayor is absent or unavailable to preside, the Deputy Mayor will preside.
 - 4.3 If both the Mayor and Deputy Mayor are absent or unavailable to preside, a Councillor chosen by the Councillors present at the meeting will preside at the meeting.
- 5. Order of Business for Meetings of Council
 - 5.1 Before proceeding with the business of the meeting, the person presiding at the meeting shall undertake the acknowledgement and/or greetings deemed appropriate by the Council.
 - 5.2 The order of business will be determined by resolution of the Council from time to time.
 - 5.3 However, the Council may, by resolution and without notice of that motion, alter the order in which it proceeds with the business for a particular meeting.
 - 5.4 Unless otherwise resolved under sub-clause 5.2 or 5.2 above, the order of business will be as follows:

Conduct of Council and Committee Meetings Policy - Version 3

Page 2 of 26

- (a) Opening of Meeting
- (b) Attendance including apologies
- (c) Leave of Absence
- (d) Prayers
- (e) Presentation of Petitions
- (f) Confirmation of Minutes of the Previous Meeting
- (g) Declaration of Interest
- (h) Consideration of Business Sections including:
 - (i) Business arising out of the minutes of previous meeting
 - (ii) Councillor Portfolio Reports
 - (iii) Reception and consideration of correspondence
 - (iv) Committees' reports to Council referred to the meeting by the CEO
 - (v) Officers' reports to Council referred to the meeting by the CEO
 - Consideration of Notices of Motion
- (j) Reception of Notices of Motion for Next Meeting
- (k) Reports for Information of Council
- (I) Confidential Reports.
- 5.5 The CEO determines the business paper content for any meeting.
- 5.6 Business not on the Agenda or not fairly arising from the Agenda shall not be considered at any Meeting unless permission for that purpose is given by Council at such meeting. Business must be in accordance with the adopted Terms of Reference for each Committee.
- 6. Time and Recording of Meetings

Council meetings must not start before the time provided in the notice of the Council meeting. Council will electronically record Council meetings for the purpose of accurate record keeping and where Council consents a recording will be made available to the public.

7. Confirmation of Minutes

(i)

- 7.1 The minutes of any preceding meeting, whether an ordinary or a special meeting, not previously confirmed, will be taken into consideration at every ordinary meeting of the Council, so that they can be confirmed.
- 7.2 No discussion will be permitted on the Minutes except to confirm the accuracy as a record of proceedings.
- 8. Clarification Members

A Councillor feeling aggrieved by a matter which has transpired between the termination of one meeting and the commencement of the next may, immediately after the confirmation of the minutes of the preceding meeting and with the consent of the Chairperson, raise a matter for clarification and which may require discussion.

9. Matter Arising

Where, at an ordinary meeting of the Council, a matter arises which is not provided for in these standing orders, the matter will be determined by resolution of the Council upon a motion which may be put without notice but otherwise in conformity with these standing orders, the LGA2009 / LGR2012 and Model Meeting Procedures for local government.

10. Objectionable Business

If the Chairperson or a Councillor considers that a matter or motion before a meeting is of an objectionable nature or outside the powers of the Council, the Chairperson may on their own motion or that of another Councillor, declare on a point of order that the matter not be considered further.

11. Business Confined to Agenda

Page 3 of 26

Conduct of Council and Committee Meetings Policy - Version 3

- 11.1 Business not on the agenda or arising from the agenda will not be considered at any meeting unless permission for that purpose is given by resolution of the Council at that meeting.
- 11.2 A matter considered under sub-clause 11.1 will be considered during that part of the meeting set aside under sub-clause 15.11(f).
- 12. Petitions
 - 12.1 Any petition presented to a meeting of the Council will be:
 - (a) in legible writing or typewritten and contain a minimum of ten (10) signatures
 (b) include the name and contact details of the Principal Petitioner (i.e., one person who is the organiser and who will act as the key contact for the issue)
 - (c) include the postcode of all petitioners, and
 - (d) have the details of the specific request/matter appear on each page of the petition.
 - 12.2 A petition may be presented to a meeting of the Council by a Councillor who before presenting the petition will, as far as practicable, become acquainted with the subject matter of the petition.
 - 12.3 A Councillor, on presenting a petition to a meeting, will -
 - (a) state the nature of the petition.
 - (b) read the petition.
 - 12.4 Where a Councillor presents a petition to a meeting of Council no debate on or in relation to it shall be allowed and the only motion which may be moved is that the petition be received; or received and referred to a committee or officer for consideration and a report to Council; or not be received because it is deemed invalid.
 - 12.5 The only motion which will be moved is that -
 - (a) the petition be received and referred to a committee or an officer for consideration and relevant action; or
 - (b) the petition not be received.
 - 12.6 A petition may be forwarded or handed to the Chief Executive Officer who will present it at the first ordinary meeting of the Council as an item of correspondence.
 - 12.7 Council will respond to the Principal Petitioner in relation to all petitions deemed valid.
- 13. Deputations and Presentations
 - 13.1 A deputation wishing to attend and address a meeting of Council shall apply in writing to the CEO not less than five (5) business days before the meeting,
 - 13.2 The CEO, on receiving an application for a deputation shall notify the Chairperson who shall determine whether the deputation may be heard. The CEO shall inform the deputation of the determination in writing. Where it has been determined the deputation will be heard, a convenient time shall be arranged for that purpose, and an appropriate time period allowed.
 - 13.3 For deputations comprising three (3) or more persons, only three persons shall be at liberty to address Council unless the Councillors at the meeting determine otherwise by resolution. A deputation shall be given adequate opportunity to explain the purpose of the deputation.
 - 13.4 If a member of the deputation other than the appointed speakers interjects or attempts to address the Council, the Chairperson may finalise the deputation.

Page 4 of 26

Conduct of Council and Committee Meetings Policy – Version 3

- 13.5 The Chairperson may terminate an address by a person in a deputation at any time where:
 - the Chairperson is satisfied that the purpose of the deputation has been sufficiently explained to the Councillors at the meeting
 - the time period allowed for a deputation has expired, or
 - the person uses insulting or offensive language or is derogatory towards Councillors, Council officers or members of the gallery / media representatives.
- 13.6 The CEO is responsible for the deputation including that the appointed speaker/s are notified in writing of developments or future actions as appropriate.

Division 4 – Motions

- 14. Notices of Motion Rescinding or Repealing Previous Resolutions
 - 14.1 A resolution of the Council can be rescinded or repealed only if written notice, in the correct format, of intention to propose the repeal is given to each Councillor at least five (5) days before the meeting at which the proposal is to be made.
 - 14.2 At the meeting to decide the rescission motion, the proposed motion is taken to have been defeated unless it is agreed to by -
 - (a) the number of Councillors present at the meeting is more than the number present at the meeting at which the resolution was adopted - a majority of the Councillors present; or
 - (b) in any other case a majority of all Councillors.
 - 14.3 A resolution of the Council can only be rescinded or repealed if it has not been acted upon. If an alternative resolution is proposed to be moved, notice of intention to move the alternative motion is to also be provided.
 - 14.4 The Chairperson must call notices of motion in the order they appear on an agenda. Where there is no objection to a motion to rescind or repeal a previous resolution being taken as a formal motion, the Chairperson may put the motion to rescind or repeal to the vote without discussion.
 - 14.5 If the motion to rescind or repeal a previous resolution of Council is carried then, if there is an alternative motion, it will be moved and seconded for discussion and voting thereon.
 - 14.6 Where a Councillor who has given notice of a motion is absent from the meeting of the Council at which the motion is to be considered, the motion may be -
 - (a) moved by another Councillor at the meeting; or
 - (b) deferred to the next ordinary meeting of Council.
 - 14.7 Councillors present at the meeting at which a motion to repeal or amend a resolution is put, may defer consideration of that motion. Such deferral shall not be longer than three (3) months.
 - 14.8 Where a motion to rescind or repeal a previous resolution is lost, a motion of the same or like effect is not to be moved until at least three (3) months after the date on which the first mentioned motion to rescind was lost unless the Council, by resolution, decides otherwise.

15. Consideration of Motions and Amendments

- 15.1 A motion or an amendment to a motion will not be debated at a meeting of the Council unless or until the motion or the amendment is seconded, with the exception of procedural motions which are not debated.
- 15.2 A motion or an amendment to a motion (other than a procedural motion relating to a point of order) that is not seconded, lapses for want of a seconder.

Page 5 of 26

Conduct of Council and Committee Meetings Policy - Version 3

- 15.3 Notwithstanding sub-clause 15.1, a Councillor who moves a motion or an amendment to a motion may speak with the permission of the Chairperson for the purpose of explaining the purport of that motion before it is seconded.
- 15.4 A motion may not be withdrawn where a Councillor at the meeting objects to its removal.
- 15.5 When a motion has been moved and seconded, it is subject to the control of the Council and may not be withdrawn without the consent of the Council.
- 15.6 Only one motion, or one proposed amendment to a motion, may be put at any one time.
- 15.7 An amendment to a motion will be in terms which retain the identity of the original motion and does not directly negative the motion.
- 15.8 Where an amendment to a motion is put before a meeting of the Council, no other amendment to the motion will be considered until after the first amendment has been determined.
- 15.9 A Councillor who proposes or seconds a motion may propose or second an amendment to that motion.
- 15.10 Where a motion is amended by another motion and determined, the original motion will not be put as a subsequent motion to amend the substantive motion.
- 15.11 The following items of business on the agenda of a Council meeting requires the movement of a motion:
 - (a) Confirmation of Minutes
 - (b) Reception of correspondence
 - (c) Receipt of petitions
 - (d) Consideration of Notices of Motion
 - (e) Reception and adoption of reports from Council Standing Committees and Advisory Committees
 - (f) Matters resolved by the Council to be placed on the agenda
 - (g) General Business including leave of absence

16. Withdrawal of a Motion

- 16.1 A Councillor who has moved or seconded a motion may elect to withdraw the motion:
 - (a) before an amendment to the motion is moved and seconded; or
 - (b) after an amendment is seconded but not adopted.
- 16.2 A modification to a motion may be accepted by the Councillors who have moved and seconded the motion in which case the original motion is deemed to be withdrawn and the motion, as accepted, becomes the motion.

17. Speaking to Motions and Amendments

- 17.1 Subject to sub-clause 15.2 above, the mover of a motion or amendment will read it and will state that it is so moved but will not speak to it until the motion is seconded.
- 17.2 A Councillor may request the Chairperson for further information before or after the motion or amendment is seconded.
- 17.3 The Chairperson will manage the debate by allowing the following order of speakers to be:
 - (a) the Councillor moving the motion.
 - (b) Councillors alternatively against and for the motion
 - (c) the mover of the motion who has the final right of reply provided there has been a speaker against the motion or amendment.

Conduct of Council and Committee Meetings Policy - Version 3

Page 6 of 26

- 17.4 A motion or amendment may be withdrawn by the mover with the consent of the Council, which will be signified without debate, and a Councillor will not speak to the motion or amendment after the mover has been granted permission by the Council for its withdrawal.
- 17.5 The mover of any amendment will have no right of reply.
- 17.6 Once the right of reply has been exercised on a motion, debate on the motion is closed.
- 17.7 Each speaker, including when exercising a right of reply, will be restricted to not more than five (5) minutes and will speak directly to the motion.
- 17.8 Any extension of time for a Councillor to speak in accordance with sub-clause 17.9, will only be granted by the Chairperson and any extension will be for a period of not more than three (3) minutes.
- 17.9 When two (2) or more Councillors rise or motion to speak at the same time, the Chairperson will determine who is entitled to priority.
- 17.10 In accordance with Section 273 of the LGR2012, if a decision made at a meeting is inconsistent with a recommendation or advice given to Council by an advisor of the Council, the minutes of the meeting must include a statement of the reasons for not adopting the recommendation or advice.
- 18. Method of Taking Vote
 - 18.1 Before any matter is put to the vote, the Chairperson may direct the motion or amendment to be read again by the CEO or other officer who is taking the minutes of the meeting.
 - 18.2 The Chairperson will call for all Councillors in favour of the motion to indicate their support. The Chairperson will then call for all Councillors against the motion to indicate their objection.
 - 18.3 A Councillor may call for a 'division' to ensure their objection to the motion is recorded in the minutes. A Councillor may call for a division on an item by requesting that the item be voted on separately. If a division is taken, the minute secretary shall record the names of Councillors voting in the affirmative and of those voting in the negative.
 - 18.4 The Council will vote by a show of hands.
 - 18.5 The Chairperson shall declare the result of a vote or a division as soon as it has been determined.
 - 18.6 Except upon a motion to rescind or alter it, the resolution will not be discussed after the vote on it has been declared.
- 19. Points of Order
 - 19.1 A Councillor may ask the Chairperson to decide on a 'point of order' where it is believed that -
 - (a) another Councillor has failed to comply with proper meeting procedures.
 - (b) a matter before the Council is in contravention of the local laws or the LGA2009/LGR2009.
 - (c) a matter before the Council is beyond the Council's jurisdiction.
 - 19.2 Points of order cannot be used as a means of contradicting a statement made by the Councillor speaking.
 - 19.3 Where a 'point of order' is moved, consideration of the matter to which the motion was moved will be suspended.
 - 19.4 The Chairperson will determine whether the point of order is upheld.

Page 7 of 26

Conduct of Council and Committee Meetings Policy - Version 3

- 19.5 Upon a question of order arises during the process of a debate, a Councillor may raise a point of order, and thereupon the Councillor against whom the point of order is raised, will immediately cease speaking and be seated when the point of order is submitted.
- 19.6 Notwithstanding anything contained in these standing orders or the Local Law No. 1 (Administration) 2011 to the contrary, all questions of order at any time arising will, until decided, suspend the consideration and decision of every other question.

20. Procedural Motions

- 20.1 A Councillor at a meeting of the Council may, during the debate of a matter at the meeting, move as a procedural motion the following motions:
 - (a) that the motion be now put; or
 - (b) that the debate on the motion and/or amendment now before the meeting be adjourned; or
 - (c) that the meeting proceed to the next item of business on the agenda; or
 - (d) that the question lie on the table or that the matter be taken from the table; or
 - (e) that the matter be referred to a committee; or
 - (f) that this report/document be tabled; or
 - (g) submission of a 'point of order' (see clause 19); or
 - (h) that the Chairperson's ruling on a point of order be dissented from; or
 (i) that the meeting be closed or opened to the public in accordance with the
 - that the meeting be closed or opened to the public in accordance with the provisions of sections 274-275 of the LGR2012; or
 - (j) that the meeting stand adjourned.
- 20.2 A procedural motion will be seconded.
- 20.3 A procedural motion will not be debated and will be immediately put to the vote by the Chairperson.
- 20.4 Where a procedural motion is lost, the Chairperson will not accept a similar motion until the expiration of fifteen (15) minutes after the time the motion was lost.

21. Motion - That the Motion be Now Put [Clause 20.1(a)]

- 21.1 A procedural motion "that the motion be now put" may be moved without notice and without comment, at the conclusion of the speech of any member, to the motion or amendment before the meeting, to bring on the finalisation of a motion.
- 21.2 Where such a procedural motion is carried, the Chairperson will immediately put the motion or amendment under consideration, subject to the right of reply.
- 21.3 Where a procedural motion is lost, debate on the motion or amendment to that motion may continue.
- 21.4 Any mover or seconder or speaker to the original motion or amendment to the motion, cannot move a procedural motion that the motion be put.

22. Motion - That Debate be Adjourned [Clause 20.1(b)]

- 22.1 A procedural motion "that the debate on the motion and/or amendment now before the meeting be adjourned" will specify a time or date to which the debate is to be adjourned.
- 22.2 A procedural motion may not adjourn debate for a period more than two (2) months after the date of that procedural motion.
- 22.3 Where no date or time is specified in the procedural motion -
 - (a) a further motion may be moved to specify such a time or date; or
 - (b) the matter about which the debate is to be adjourned will be included in the agenda for the next meeting of the Council.

Conduct of Council and Committee Meetings Policy - Version 3

Page 8 of 26

23. Motion - That the Meeting Proceed to the Next Item of Business [Clause 20.1(c)]

Where a procedural motion "that the meeting proceed to the next item of business" is carried, debate on the matter being considered will cease and the motion is deemed to have lapsed.

24. Motion - That the Question Lay on the Table [Clause 20.1(d)]

- 24.1 A procedural motion "that the question lay on the table" will only be moved where the Chairperson or a Councillor requires additional information on the matter being considered or the result of some other action of the Council or person is required before the matter may be concluded at the meeting.
- 24.2 If the motion is carried, the matter is disposed of unless and until a motion is carried "that the matter be taken from the table" Once the matter is taken off the table, all members, whether or not they have previously spoken, have the right to speak.
- 24.3 If the motion for the question to lay on the table is lost, debate continues and the "Tabling Motion" cannot be moved again in respect to that substantive motion.
- 24.4 If the motion for the question to lay on the table is moved and carried whilst an amendment is before the Chair, both the motion and the amendment are laid on the table.
- 24.5 A procedural motion "that the matter be taken from the table" may be moved at the meeting at which the procedural motion to lay the question on the table was carried or at any later meeting.
- 25. Motion That the Matter be Referred to a Committee [Clause 20.1(e)]
 - 25.1 If a procedural motion "that the matter be referred to a committee for consideration" is carried, debate on the matter will cease and the Council will proceed with the next matter on the agenda.
 - 25.2 Any Councillor may move to amend the procedural motion in order to specify or clarify the terms of reference under which the matter is referred or the composition or identity of the committee to which the matter is to be referred.

26. Motion - That This Report/Document be Tabled [Clause 20.1(f)]

A motion "that this report/document be tabled" may be used by a Councillor to introduce a report or other document to the meeting. Once the document is tabled, it ceases to be a confidential document and forms part of the minutes of the Council meeting, unless otherwise resolved by the Council.

27. Motion - That the Chairperson's Ruling Be Dissented From [Clause 25.1(h)]

- 27.1 A Councillor may move "a motion of dissent" in relation to a ruling of the Chairperson.
- 27.2 Where such a motion is moved, further consideration of any matter will be suspended until after the motion of dissent is determined.
- 27.3 Only the mover of the motion of dissent and the Chairperson will speak to the motion. The mover of the motion and the Chairperson will speak only once to the motion with the mover speaking first and the Chairperson second.
- 27.4 Where a motion of dissent is carried, the matter to which the ruling of the Chairperson was made will proceed as though that ruling had not been made.
- 27.5 Where, as a result of that ruling, a matter was discharged as out of order, it will be restored to the agenda and be dealt with in the normal course of business.
- 27.6 Where a motion of dissent is not carried, the ruling of the Chairperson will stand.
- 28. Motion That the Meeting be Closed or Opened [Clause 20.1(i)]

Conduct of Council and Committee Meetings Policy – Version 3.

Page 9 of 26

- 28.1 Where a procedural motion "that the meeting be closed to the public" is carried, the public will leave and not re-enter the room where the Council meeting is being held until a procedural motion "that the meeting be opened", is carried.
- 28.2 No motion can be moved and seconded and voted on while the meeting is closed to the public.
- 28.3 Where the Council has resolved to close a meeting, all debate in the course of the closed meeting will be considered to be confidential.
- 29. Motion That the Meeting Stand Adjourned [Clause 20.1(j)]
 - 29.1 A procedural motion "that the meeting stand adjourned" may be moved by a Councillor at the conclusion of debate on any matter on the agenda or at the conclusion of a Councillor's time for speaking to the matter, and will be put without debate.
 - 29.2 The procedural motion must specify a time for the resumption of the meeting and, on resumption, will continue with the business before the meeting at the point where it was discontinued on the adjournment.

Division 5 – Questions

- 30. Questions Without Notice
 - 30.1 A Councillor may ask a question, without notice, for reply by another Councillor or an officer regarding any item of business under consideration at the meeting of the Council. A question shall be asked categorically and without argument and no discussion shall be permitted at the meeting of Council in relation to a reply or a refusal to reply to the question.
 - 30.2 A Councillor to whom a question is asked without notice may request that the question be taken on notice at the next Council meeting.
 - 30.3 An officer to whom a question is asked without notice may:
 - (a) request that the guestion be taken on notice for the next Council meeting; or
 - (b) request that the question be the subject of a report to a Council committee.
 - 30.4 Any Councillor wishing to ask a question relating to the general work or procedure of the Council but not related to any matter under consideration at the meeting, will provide the question in writing to the Chief Executive Officer at least four (4) days prior to the day of the meeting at which it is to be asked.
 - 30.5 A Councillor who asks a question at a meeting, whether or not upon notice, will be deemed not to have spoken to the debate of the motion to which the question relates.
 - 30.6 The Chairperson may disallow a question which the Chairperson considers inconsistent with good order.
 - 30.7 A Councillor may move a motion of dissent against the Chairperson's ruling and, if the motion is carried, the Chairperson will allow the question.

Division 6 - Record of Decision-making

31. Recording of reasons for particular decisions

Pursuant to section 273 LGR2012, if a decision made at a meeting is inconsistent with a recommendation or advice given to the local government by an advisor of the local government and either or both the following apply to the decision:

- (a) the decision is about entering into a contract the total value of which is more than the greater of the following:
 - (i) \$200,000 exclusive of GST; or

Conduct of Council and Committee Meetings Policy - Version 3

Page 10 of 26

- (ii) 1% of the local government's net rate and utility charges as stated in the local government's audited financial statements included in the local government's most recently adopted annual report.
- (b) The decision is inconsistent with:
 - the policy or approach ordinarily followed by the local government for the type of decision; or
 - a policy previously adopted by the local government by resolution, whether or not as required by the LGA2009, and still in force.

The Chief Executive Officer must ensure the minutes of the meeting include a statement of the reasons for not adopting the recommendation or advice.

PART 2 COUNCIL STANDING COMMITTEE/S

Division 1 - Appointment and Function of Standing Committee/s

- 32. Standing Committee/s
 - 32.1 The Council may, by resolution, appoint from its Councillors one or any number of standing committees of the Council and determine the name of the committee or committees.
 - 32.2 The Council may, by resolution, appoint the number of members to each appointed committee.
 - 32.3 Where one (1) committee only is appointed, the committee will comprise all members of Council with the Mayor as Chairperson. Each Councillor will be assigned a portfolio and will be referred to as the Spokesperson for that particular portfolio.
 - 32.4 The Chief Executive Officer will decide the order of business for the agenda.

33. Function of a Standing Committee

- 33.1 The function of a committee is to consider, report upon and make recommendations to the Council in respect of matters comprised within or related to the business with which that committee is charged by the Council. A committee can also exercise powers of the Council if those powers have been delegated to it under section 257 of the LGA2009.
- 33.2 The reports and recommendations of every committee must, except where power has been delegated to the committee to implement its decisions, be submitted to the Council for consideration.
- 33.3 This section does not limit the power of the Council itself to deal with any matter which has been referred to or delegated to a committee.

Division 2 - Time of Standing Committee Meetings

34. Times and Places of Standing Committee Meetings

- 34.1 The days and times of ordinary meetings of standing committees will be as resolved at the post-election meeting and from time to time thereafter.
- 34.2 All meetings of standing committees will be held at the Council's public office unless otherwise resolved by Council.
- 34.3 Council must, at least once in each year, publish in a newspaper circulating generally in the South Burnett area and the on the Council website, a notice of the days and times when its ordinary meetings of its standing committees will be held.
- 34.4 Council must display in a conspicuous place in its public office a notice of the days and times when its meetings will be held and meeting of its committees will be held.
- 35. Special Standing Committee Meetings

Conduct of Council and Committee Meetings Policy – Version 3

Page 11 of 26

- 35.1 The CEO will call a special meeting of a standing committee if -
 - (a) the special meeting is required by a resolution of the Council; or
 - (b) a written request for the special meeting is lodged with the CEO under subclause 35.2.
- 35.2 A written request for a special meeting of a standing committee will -
 - (a) be signed by the Mayor or three (3) or more Councillors; and
 - (b) specify the object of the special meeting; and
 - (c) propose a day and time for the holding of the special meeting.
- 35.3 The CEO calls a special meeting by giving written notice of the date and the time of the meeting, and the business to be conducted at the meeting, to each Councillor.
- 35.4 Council must, where possible, publish in a newspaper circulating generally in the South Burnett area and the on the Council website, a notice of the day and time when its special meeting will be held.
- 35.5 Council must display in a conspicuous place in its public office a notice of the day and time when its special meeting will be held.

Division 3 - Notice of Standing Committee Meetings

Notice of Standing Committee Meetings

- 1 The CEO will distribute a written notice of the meeting at least two (2) days prior to each meeting The only business that may be conducted at a special meeting is the business specified in the notice of meeting (see section 258 of the LGR2012).
- 2 Any notice of meeting or agenda will be given to a Councillor by -
 - (a) personal delivery; or
 - (b) delivery to a nominated address; or
 - (c) post; or
 - (d) facsimile transmission; or
 - (e) electronic mail.
- 3 If the notice relates to a special meeting, it must also specify the object of the meeting.

Division 4 - Conduct of Standing Committee Meetings

- 36. Chairperson
 - 36.1 The Chairperson of a committee will preside at a meeting of a Council committee.
 - 36.2 If the Chairperson is not present at a meeting, the members present will appoint a chairperson for the meeting (see section 267 of the LGR2012).

37. Procedure at Standing Committee Meetings

- 37.1 A Committee will deal with the items of business on its agenda in accordance with:
 - (a) procedural directions given to the committee by resolution of the Council; or
 - (b) procedural directions specified in these Standing Orders; or
 - (c) if there is no procedural direction governing a particular matter, the Chairperson's decision.
- 37.2 However, a committee may, by resolution, overrule a decision on a procedural question made by the Chairperson.
- 37.3 If an appropriate or adequate method of dealing with any matter is not provided for in these Standing Orders, the method of dealing with the matter may be determined by the Chairperson or by resolution upon a motion which may be put without notice.
- 38. Deputations and Presentations at Standing Committee Meetings

Conduct of Council and Committee Meetings Policy - Version 3

Page 12 of 26

- 38.1 A deputation or presentation group wishing to address a meeting of a committee on any matter relevant to the committee will apply in writing to the CEO not less than five (5) working days before the day of the meeting.
- 38.2 The CEO, on receiving an application for a deputation or presentation, will notify the Mayor and/or the Chairperson of the committee who will determine whether the deputation or presentation may be heard.
- 38.3 The CEO, or his delegate, will inform the deputation or presentation group of the determination under sub-clause 39.2.
- 38.4 Where it has been determined under sub-clause 39.2 that the deputation or presentation will be heard, a convenient time will be arranged for that purpose and a time period allowed.
- 38.5 A deputation or presentation will not exceed fifteen (15) minutes unless otherwise agreed by the Chairperson.
- 38.6 A maximum of three (3) persons from a deputation or presentation will be at liberty to address the committee.
- 38.7 The Chairperson may terminate an address by a person in a deputation or presentation at any time where:
 - (a) the Chairperson is satisfied that the purpose of the deputation or presentation has been sufficiently explained to the Councillors at the meeting; or
 - (b) the person uses insulting or offensive language; or
 - (c) if a member of the deputation or presentation, other than the appointed speakers, continues to interject or attempt to address the Council after the Chairperson has warned the member of the deputation or presentation.

39. Reports by Standing Committee/s

- 39.1 All Committees, unless otherwise resolved by Council pursuant to Section 272 of the LGR2012, will submit reports and/or recommendations to the CEO who will list them on the agenda for the next available ordinary meeting of Council.
- 39.2 All Committee reports submitted to the Council will be signed by the Chairperson of the committee or the person presiding over the meeting at which the report was authorised.
- 39.3 Where Council has one standing committee only, the report will be signed by all Councillors present at the meeting.
- 39.4 If in a report of a committee distinct recommendations are made, the decision of the Council may be taken separately on each recommendation.
- 39.5 The Chairperson of the ordinary meeting of the Council will decide whether the distinct recommendations or parts of recommendations are considered separately by the meeting of the Council.
- 39.6 The committee recommendations adopted by Council are resolutions of the Council.

PART 3 ADVISORY COMMITTEES

Division 1 - Appointment of Advisory Committees

- 40. Appointment of Advisory Committees
 - 40.1 The Council may, by resolution, appoint advisory committees for the performance of any duty, not of a permanent nature, for which in the opinion of the Council an advisory committee ought to be appointed.
 - 40.2 The appointment of every advisory committee will be made by resolution of the Council and the motion to appoint the advisory committee will include the following:

Page 13 of 26

Conduct of Council and Committee Meetings Policy - Version 3

- (a) the duties proposed to be entrusted to the committee; and
- (b) the term of the appointment of the committee; and
- the committee membership, including Councillors and, where applicable, persons who are not Councillors; and
- Council senior staff who provide technical operational expertise and who are non-voting members; and
- (d) the committee Chairperson will be a Councillor unless the Council decides otherwise.
- 40.3 The Council will provide reasonable administrative assistance for the conduct of advisory committee meetings however, the staff providing the administrative assistance will not be members of the advisory committee or have voting entitlements.

Division 2 - Conduct of Advisory Committee Meetings

- 41. Conduct of Meetings
 - 41.1 The advisory committee, through the Chairperson, may determine the dates, times and places for its meetings pursuant to section 265 of the LGR2012, subject to operational resources.
 - 41.2. The Chairperson will preside at an advisory committee meeting pursuant to section 267 ('Chairperson of committee') of the LGR2012. However, if the Chairperson is absent or unavailable to preside, a Councillor will be chosen by the Mayor to preside. Should a Councillor be unavailable to preside, the CEO will nominate a member of the senior management team to preside.
 - 41.3 With the permission of the Chairperson, a non-member may attend an advisory committee meeting and, with the permission of the Chairperson, address the advisory committee on any item of business listed on the agenda.
 - 41.4 A non-member will not vote on any matter at an advisory committee meeting.

Division 3 - Conduct of Members of Advisory Committees

- 42. Conduct of Members
 - 42.1 A member of an advisory committee must ensure that there is no conflict or possible conflict between the member's private interests and the honest performance of the member's role of advising or making a recommendation to the Council.
 - 42.2 A member of an advisory committee will not:
 - make improper use of information acquired as a member of the advisory committee to gain directly or indirectly a financial advantage for that person or someone else; or
 - (b) make improper use of information acquired as a member of the advisory committee to harm the Council; or
 - (c) release information that the person knows or should reasonably know is information that is confidential to the Council; or
 - 42.3 Termination of membership of a committee member for in appropriate conduct will be determined by Council.

Division 4 - Reports by Advisory Committees

43. Reports by Advisory Committees

43.1 An advisory committee through the Department responsible for the function will submit a report to Council of each of its meetings, namely the minutes of the meeting. The report will list the recommendations for Council consideration and be tabled on an agenda for an ordinary meeting of Council. Council is to have adopted

Conduct of Council and Committee Meetings Policy – Version 3

Page 14 of 26

the recommendation/s prior to any action being taken operationally to deliver on the recommendations.

Division 5 - Termination of Advisory Committees

44. Tenure of Advisory Committee Membership

- 44.1 Subject to any resolution to the contrary, if a committee is appointed for a particular purpose or for a limited time, the committee is abolished and appointment of members to the committee is terminated upon the fulfilment of that purpose or the expiration of that time.
- 44.2 If any member of a committee is absent from three (3) consecutive meetings without having obtained a leave of absence from the committee, the member's continued membership of that committee will be referred to Council for determination.
- 44.3 Individual membership is for a period of two (2) years unless for a shorter period as stated in the establishment of the committee. At the conclusion of the two (2) year appointment, the committee member is released from the committee. For Councillors and Council staff membership positions, the membership will be reinstated unless otherwise decided by Council. For external membership positions, nominations will be called for from relevant community groups / sectors to fill the vacant positions. The process to assess the applications will be formalised operationally in consultation with Council.
- 44.4 A report will be tabled for Council to adopt the committee membership at an ordinary meeting of Council.

PART 4 PUBLIC PARTICIPATION IN COUNCIL MEETINGS

45. Attendance of Public and Media at Council Meetings

- 45.1 Every ordinary meeting of the Council, other than a closed meeting pursuant to section 275 of the LGR2012, will be open to media representatives and to the public.
- 45.2 Copies of the Council meeting agenda, excluding confidential items, will be made available to the representatives of the press, radio and television. Reasonable access will be allowed to the representatives to correspondence and reports laid on the table or submitted to the meeting. However, access will be withheld where the Council by resolution so decides on the grounds that publication may prejudice the Council's interests.
- 45.3 An area shall be made available at the place where any meeting of Council is to take place for members of the public and representatives of the media to attend the meeting and as many members of the public as reasonably can be accommodated in that area shall be permitted to attend the meeting.
- 45.4 Subject to Part 7, when the Council or a committee proposes to close a meeting pursuant to section 275 of the LGR2012, the Chairperson will direct all persons, other than members of the Council or the committee, to leave the meeting and every person will immediately comply with the direction.
- 45.5 Unless resolved otherwise, sub-clause 45.4 above does not apply to the officers of the Council or its legal and technical advisers who are required to be in attendance for the matters under discussion.
- 45.6 The resolution that Council proceed into Closed Session must specify the nature of the matters to be considered and these matters must be in accordance with Section 275 Local Government Regulation 2012. The Chairperson may direct any persons improperly present to withdraw immediately. Council must not make a resolution (other than a procedural resolution) in a closed session. Council must resolve to move out of closed session so that a resolution can be passed on the matters considered in Closed Session.

Conduct of Council and Committee Meetings Policy - Version 3

Page 15 of 26

46. Public Participation at Council Meetings

- 46.1 Except when invited to do so by the Chairperson, a member of the public will not take or attempt to take part in the proceedings of a Council meeting.
- 46.2 Any person addressing the Council will stand and act and speak with decorum and frame any remarks in respectful and courteous language.
- 46.3 Any person who is considered by the Council or the Mayor to be unsuitably dressed may be directed by the Mayor or Chairperson to immediately withdraw from the meeting.
- 46.4 Failure to comply with a request under sub-clause 47.3 above will be considered an act of disorder.
- 46.5 The Council Chairperson may, as a mark of distinction, admit a non-member to a part of the Council Chambers normally reserved for Councillors during the conduct of a Council meeting to participate in the discussion of a particular item of business, on conditions decided by the Council.

PART 5 MAINTENANCE OF GOOD ORDER AT COUNCIL AND COMMITTEE MEETINGS

- 47. Conduct During Council and Committee Meetings
 - 47.1 After a meeting of the Council or a committee has been formally constituted and the business commenced, a Councillor or committee member will not enter or leave the meeting without first notifying the Chairperson.
 - 47.2 A Councillor or committee member is not deemed to be present at any meeting of the Council or committee unless the Councillor or committee member is inside the meeting room or in attendance via teleconference in accordance with section 276 of the LGR2012.
 - 47.3 At ordinary and special meetings of the Council, unless exempted by the Chairperson, Councillors will stand and address the Chairperson while:
 - (a) moving any motion or amendment; or
 - (b) seconding any motion or amendment; or
 - (c) taking part in any discussion; or
 - (d) replying to any question; or
 - (e) addressing the Council for any other purpose.
 - 47.4 Councillors and committee members will, during a meeting of the Council or a committee, address:
 - (a) other Councillors by their respective titles, "Mayor" or "Councillor"; and
 - (b) officers by designating them by their respective official or departmental title.
 - 47.5 Councillors and committee members will confine their remarks to the matter under consideration.
 - 47.6 Councillors and committee members will remain seated and silent while a vote is being taken.
 - 47.7 Councillors and committee members will act with due decorum during meetings in order that the meeting is conducted in an efficient and effective manner. Councillors and committee members will not make a noise or disturbance except to raise a point of order, nor converse aloud, while another person is addressing the Council or a committee.
 - 47.8 The Chairperson may specify orally or in writing appropriate standards of decorum which will be observed by all Councillors and other persons attending a meeting of the Council or a committee.

Conduct of Council and Committee Meetings Policy – Version 3

Page 16 of 26

- 47.9 Councillors and committee members will not make personal reflections on or impute improper motives to any other Councillor, committee member or an officer of the Council.
- 47.10 A Councillor or committee member who is speaking will not be interrupted except upon a point of order being raised either by the Chairperson or Councillor or committee member.
- 47.11 When the Chairperson speaks during the process of a debate, the Councillor then speaking or offering to speak, will immediately cease speaking and resume their seat, and each Councillor and committee member present will preserve strict silence so that the Chairperson may be heard without interruption.
- 47.12 The Chairperson may:
 - (a) call the attention of the meeting to continued irrelevance or tedious repetition on the part of any Councillor or committee member; and
 - (b) direct a Councillor or committee member to discontinue a speech.

48. Lapse of a Quorum

- 48.1 If during the conduct of a meeting, the Chaîrperson becomes aware that a quorum is no longer present; the meeting will be adjourned to a date and time to be determined by the Chairperson but no later than fourteen days from the date of the adjournment.
- 48.2 However, the meeting may be adjourned to a later time on the same day.
- 48.3 When the conduct of a meeting is interrupted as a result of the loss of a quorum, the business of the resumed meeting must commence at the point in the meeting agenda at which the interruption occurred.

49. Declaration of Material Personal Interest

Councillors are ultimately responsible for informing of a material personal interest on matters to be discussed at a Council or committee meeting. When dealing with a material personal interest, Councillors must abide by the following procedures:

- 49.1 A Councillor with a material personal interest must inform the meeting of the Local Government of their material personal interest and set out the nature of the interest, including:
 - (a) The name of the person or other entity who stands to gain a benefit, or suffer a loss, depending on the outcome of the consideration of the matter at the meeting
 - (b) How a person or other entity stands to gain the benefit or suffer the loss
 - (c) If the person or other entity who stands to gain the benefit or suffer the loss is not the Councillor – the nature of the Councillor's relationship to the person or entity.
- 49.2 The Councillor must then leave the place of the meeting and stay away while the matter is being discussed and voted on unless the subject Councillor has Ministerial approval to participate in the matter. The Councillor must not influence or attempt to influence the remaining Councillors to vote on the matter in a particular way.
- 49.3 Once the Councillor has left the area where the meeting is being conducted, the Local Government can continue discussing and deciding on the matter at hand.
- 49.4 If a Councillor at a meeting reasonably believes, or reasonably suspects that another Councillor has a material personal interest in a matter to be discussed at the meeting and has not informed the meeting about the interest, the Councillor must advise the Chairperson of the meeting, as soon as practicable, about their belief or suspicion, and the facts and circumstances that form the basis of the belief or suspicion.

Conduct of Council and Committee Meetings Policy - Version 3

Page 17 of 26

- 49.5 The Chairperson then should ask the Councillor with the suspected material personal interest whether they do in fact have a material personal interest. If that is the case, the Councillor must follow the above procedures from item 49.1.
- 49.6 In the event the majority of Councillors inform a meeting of a material personal interest regarding a matter:
 - (a) the Local Government must resolve to delegate the consideration and decision on the matter, pursuant to section 257 of the LGA; or
 - (b) if the matter cannot be delegated under section 257 of the LGA, the Local Government should seek Ministerial approval for the Councillors to be able to consider and vote on the matter, subject to any conditions the Minister for Local Government may impose.
- 49.7 Where a Councillor informs a meeting of a material personal interest in a matter, the Chairperson must ensure the minutes of the meeting (to be posted on the Council's website) record:
 - (a) The name of the Councillor who has a material personal interest in the matter
 - (b) The material personal interest, including the particulars mentioned by the Councillor regarding the material personal interest
 - (c) Whether the Councillor participated in the meeting, or was present during the meeting, under an approval granted by the Minister for Local Government.

50. Declaration of Conflict of Interest

Councillors are ultimately responsible for informing of any personal interest where they have a real or perceived conflict of interest on matters to be discussed at Council or committee meetings (other than ordinary business matters). When dealing with a conflict of interest, Councillors must abide by the following procedures:

- 50.1 A Councillor with a real or perceived conflict of interest must inform the meeting of the Local Government of their personal interest and set out the nature of the interest, including:
 - (a) The nature of the interest
 - (b) If the Councillor's personal interest arises because of the Councillor's relationship with, or receipt of a gift or benefit from, another person:
 - (i) the name of the other person
 - the nature of the relationship or value and date of receipt of the gift or benefit received, and
 - (iii) the nature of the other person's interests in the matter.
- 50.2 The subject Councillor may themselves elect to leave the meeting while the matter is being discussed and voted on due to a perceived conflict of interest or conflict of interest. If the Councillor does not leave the meeting, they may advise the other Councillors why they believe they are able to act in the public interest while remaining in the meeting. This could include prior advice from the Integrity Commissioner on the personal interest.
- 50.3 The other Councillors entitled to vote at the meeting must then decide whether the subject Councillor has a conflict of interest (including a perceived conflict of interest) in the matter due to their personal interest. A Councillor who has declared a personal interest in relation to a matter, must not vote under section 175E(4) LGA2009 as to whether another Councillor may stay in the meeting.
- 50.4 If the other Councillors decide there is no conflict of interest or a perceived conflict of interest, the subject Councillor may remain in the meeting and the meeting may continue.
- 50.5 If the other Councillors decide there is a conflict of interest they must then decide whether the subject Councillor must leave the meeting while the matter is being

Conduct of Council and Committee Meetings Policy - Version 3

Page 18 of 26

discussed and voted on or can participate in the meeting in relation to the matter including voting on the matter. If the Councillor must leave the place of the meeting the Councillor must not influence or attempt to influence the remaining Councillors to vote on the matter in a particular way.

- 50.6 When deciding whether a Councillor may stay in a meeting and vote following the decision of a conflict of interest, the other Councillors must consider significant variables including, but not limited to:
 - (a) The size or significance of the benefit the subject Councillor stands to receive or benefit
 - (b) The benefit the subject Councillor stands to receive versus the benefit the community stands to receive from the potential decision
 - (c) The closeness of any relationship the subject Councillor may have with a given person or group.
- 50.7 In making the decision under 50.6, it is irrelevant how the subject Councillor intended to vote on the issue or any other issue (if known or suspected).
- 50.8 If a Councillor at a meeting reasonably believes, or reasonably suspects that another Councillor has a real or perceived conflict of interest in a matter to be discussed at the meeting and has not informed the meeting about the interest, the Councillor must advise the Chairperson of the meeting, as soon as practicable, about their belief or suspicion, and the facts and circumstances that form the basis of the belief or suspicion.
- 50.9 The Chairperson then should ask the Councillor with the suspected conflict of interest to inform the meeting of any personal interest they have in the matter and follow the above procedures from item 50.1.
- 50.10 In the event the majority of Councillors inform of a personal interest in a matter:
 - (a) the Local Government must resolve to delegate the consideration and decision on the matter, pursuant to section 257 of the LGA2009, or
 - (b) if the matter cannot be delegated under the section 257 of the LGA2009, the Local Government should seek Ministerial approval for the Councillors to be able to consider and vote on the matter, subject to any conditions the Minister for Local Government may impose.
- 50.11 Where a Councillor informs a meeting of a personal interest in a matter, the Chairperson must ensure the minutes of the meeting (to be posted on the Council's website) record:
 - (a) the name of the Councillor who has declared the conflict of interest
 - (b) The nature of the personal interest, as described by the Councillor
 - (c) The decisions made under 50.3 and 50.5 above
 - (d) Whether the Councillor participated in the meeting under an approval by the Minister
 - (e) If the Councillor voted on the matter, how they voted
 - (f) How the majority of Councillors voted on the matter.

51. Acts of Unsuitable Meeting Conduct by a Councillor in a Meeting

When dealing with an instance of unsuitable conduct by a Councillor in a meeting, the following procedures must be followed:

- 51.1 The Chairperson must decide whether or not unsuitable meeting conduct has been displayed by a Councillor.
- 51.2 If the Chairperson decides the unsuitable meeting conduct has occurred, the Chairperson must consider the severity of the conduct and whether the Councillor has had any previous warnings for unsuitable meeting conduct issued. If the

Page 19 of 26

Conduct of Council and Committee Meetings Policy – Version 3

Chairperson decides the conduct is of a serious nature, refer to 51.7 for the steps to be taken.

- 51.3 If the Chairperson decides unsuitable meeting conduct has occurred but is of a less serious nature, the Chairperson may request the Councillor take remedial actions such as:
 - Ceasing the unsuitable meeting conduct and refraining from exhibiting the conduct
 - (b) Apologising for their conduct
 - (c) Withdrawing their comments.
- 51.4 If the Councillor complies with the Chairperson's request for remedial action, no further action is required.
- 51.5 If the Councillor fails to comply with the Chairperson's request for remedial action, the Chairperson may warn the Councillor that failing to comply with the request may result in an order being issued.
- 51.6 If the Councillor complies with the Chairperson's warning and request for remedial action, no further action is required.
- 51.7 If the Councillor still continues to fail to comply with the Chairperson's request for remedial actions, the Chairperson may make one or more of the orders below:
 - (a) an order reprimanding the Councillor for the conduct
 - (b) an order requiring the Councillor to leave the meeting, including any area set aside for the public and stay out for the duration of the meeting pursuant to section 150I (2) LGA2009.
- 51.8 If the Councillor fails to comply with an order to leave and stay away from the meeting, the Chairperson can issue an order that the Councillor be removed from the meeting by an appropriate officer. The meeting must be adjourned whilst the Councillor is being removed pursuant to section 150I(2)(c) of the LGA2009.
- 51.9 Following the completion of the meeting, the Chairperson must ensure:
 - details of any order issued is recorded in the minutes of the meeting pursuant to section 150I(3) of the LGA2009.
 - (b) if it is the third (3rd) or more order within a 12-month period made against a Councillor or the Councillor has refused to leave following an order issued to leave the meeting, these matters are to be dealt with at the next meeting of the Local Government and treated as inappropriate conduct pursuant to section 150J of the LGA2009.
 - (c) the Local Government's Chief Executive Officer is advised to ensure details of any order made must be updated in the Local Governments Councillor Conduct Register pursuant to the LGA2009.

Any Councillor aggrieved with an order issued by the Chairperson can move a motion of dissent for parts 51.1, 51.7 and 51.8 above.

52. Acts of Disorder by Members of a Committee of Council

- 52.1 A member of the Council or a committee commits an act of disorder at a meeting of the Council or a committee if the member:
 - (a) obstructs or interrupts the proper conduct of the meeting; or
 - (b) uses indecent or offensive language; or
 - (c) makes a statement reflecting adversely on the reputation of the Council; or
 - (d) makes an intemperate statement reflecting adversely on the character or motives of a member or officer of the Council; or
 - refuses or wilfully fails to comply with a direction given by the Chairperson of the meeting; or

Conduct of Council and Committee Meetings Policy - Version 3

Page 20 of 26

- commits an act which, in the Chairperson's opinion, constitutes an act of disorder; or
- (g) fails to comply with the South Burnett Regional Council's Code of Conduct for Councillors.
- 52.2 If a member of the Council or a committee has, in the Chairperson's opinion, committed an act of disorder; the Chairperson may direct the member to make a retraction or apology.
- 52.3 If the member does not comply immediately with a direction under sub-clause 52.2, the Chairperson may immediately move a motion (a "suspension motion") that the member be suspended for the remainder of the meeting or a lesser time fixed by the Chairperson.
- 52.4 If the Chairperson moves a suspension motion:
 - (a) the motion will be put to the vote immediately without discussion; and
 - (b) if the motion is passed, the member will immediately leave the meeting place and will remain away for the period of the suspension.
- 52,5 A member will comply with sub-clause 52.4(b).
- 52.6 The use of mobile phones in the area set aside for Councillors and committee members in the Council Chambers or other meeting places is not permitted unless authorised by the Chairperson.

53. Acts of Disorder by a Person Other Than a Member

- 53.1 A person who is not a member of the Council or a committee will not interrupt or obstruct the proper conduct of a meeting of the Council or a committee. Maximum penalty - 20 penalty units Local Law No.1 (Administration) 2011.
- 53.2 If a person (other than a member) interrupts or obstructs the proper conduct of a meeting of the Council or a Committee, the Chairperson may ask the person to withdraw from the meeting place.
- 53.3 A person asked to withdraw from a meeting place under sub-clause 53.2 will immediately withdraw from the place and will remain away until the end of the meeting or for a lesser period fixed by the Chairperson. Maximum penalty 20 penalty units Local Law No. 1 (Administration) 2011.
- 53.4 If a person contravenes sub-clause 53.3, an authorised person may, at the request of the Chairperson, exercise reasonable force to remove the person and keep the person away from the meeting place.
- 53.5 The use of mobile phones in the area set aside for the representatives of the press, radio and television and the public in the Council Chambers or other meeting places is not permitted unless authorised by the Chairperson.
- 54. Adjournment for Disorder
 - 54.1 The Chairperson may adjourn a meeting of the Council or a committee for not more than thirty (30) minutes and quit the Chair if an act of disorder arises at a Council or committee meeting and the meeting cannot properly continue.
 - 54.2 On resumption of the meeting, the Chairperson will move a motion, which will be put without debate, to determine whether the meeting will proceed.
 - 54.3 Where a motion under sub-clause 53.2 is lost, the Chairperson will declare the meeting closed, and any outstanding matters will be referred to a future meeting.
- 55. Council Officers Attendance at Council and Standing Committee Meetings
 - 55.1 The CEO and General Managers will be available to attend all ordinary and special meetings of the Council.

Conduct of Council and Committee Meetings Policy - Version 3

Page 21 of 26

55.2 Every Standing Committee may, before entering into discussion on any matter, call on the relevant General Manager and/or the General Manager's nominee to be present at the discussion and the General Manager or the General Manager's nominee will attend.

PART 6 RECORD OF MEETINGS

56. Agenda and Minutes of Meetings

Agenda of a meeting of the Council or a committee will include:

- a copy of any report whether by a committee or an officer adopted by the meeting, excluding confidential reports; and
- (b) a copy of any other documentary material necessary for a proper understanding of the proceedings of the meeting.

Minutes of a meeting of the Council or a committee must comply with section 272 and 273 LGR2012.

57. Audio and Video Recording of Meetings

- 57.1 The Council may direct that an audio or video recording of a meeting of the Council or a Committee be made for the purpose of verifying the accuracy of the minutes of the meeting.
- 57.2 An audio or video recording made under this section:
 - (a) will only be used for the purpose of verifying the accuracy of the minutes of the meeting; and
 - (b) after being used for that purpose will dealt with as directed by the CEO.
 - (c) where Council consents, will be made available to the public.
- 57.3 A person (other than the Council) will not, without the approval of the Chairperson, use an electronic recording or transmitting device or a mobile phone in the public gallery of a meeting place of a meeting of the Council or a committee.

Meeting process for dealing with suspected Inappropriate Conduct which has been referred to a Local Government

Pursuant to section 150AF of the LGA, after receiving a referral by the Independent Assessor or under paragraph 51.9 (b) of this document of an instance of suspected inappropriate conduct, the Local Government must complete an investigation into the alleged conduct.

After the completion of the investigation, the Local Government must decide whether the Councillor has engaged in inappropriate conduct in a Council meeting, unless it has delegated responsibility for this decision under section 257 of the LGA.

When dealing with an instance of suspected inappropriate conduct which has been referred to a Local Government by the Independent Assessor, the Local Government must:

- 58.1 Be consistent with the Local Government principle of transparent and accountable decision making in the public interest, by dealing with suspected inappropriate conduct in an open meeting of the Council. Where the complainant or other parties may be adversely affected due to the nature of the complaint, the Council may resolve to go into closed session under section 275 of the Local Government Regulation 2012 (the LGR).
- 58.2 When deliberating on the issue the subject Councillor must leave the place where the meeting is being held, including any area set aside for the public. Should the complainant be a Councillor, that Councillor must inform the meeting of a personal interest and follow the conflict of interest procedures in Section 4.
- 58.3 The Local Government should then debate the issue and decide whether the accused Councillor engaged in inappropriate conduct.

Conduct of Council and Committee Meetings Policy - Version 3

Page 22 of 26

- 58.4 If the Local Government decides that the subject Councillor has engaged in inappropriate conduct, the Local Government is then required to decide what penalty or penalties from the following orders, if any, to impose on the subject Councillor: 2.4.1 an order that the Councillor make a public admission that the Councillor has engaged in inappropriate conduct
 - (a) an order reprimanding the Councillor for the conduct
 - (b) an order that the Councillor attend training or counselling to address the Councillor's conduct, including at the Councillor's expense
 - an order that the Councillor be excluded from a stated Local Government meeting
 - (d) an order that the Councillor is removed, or must resign, from a position representing the Local Government, other than the office of Councillor, for example, the Councillor is ordered to resign from an appointment representing the Local Government on a State board or committee
 - (e) an order that if the Councillor engages in the same type of conduct again, it will be treated as misconduct
 - (f) an order that the Councillor reimburse the Local Government for all or some of the costs arising from the Councillor's inappropriate conduct.
- 58.5 When making an order, the Local Government can take into consideration any previous inappropriate conduct of the Councillor, and any allegation made in the investigation that was admitted, or not challenged and that the Local Government is reasonably satisfied is true.
- 58.6 The subject Councillor and where relevant the complainant Councillor, must be invited back into the place where the meeting is being held once a decision has been made.
- 58.7 The Local Government must ensure the meeting minutes reflect the resolution made.

PART 7 CLOSED MEETING

Local government and standing committees may resolve that a meeting be closed to the public if its Councillors or members consider it necessary to discuss any of the following matters:

- (a) Appointment, dismissal or discipline of employees
- (b) Industrial matters affecting employees
- (c) Local government's budget
- (d) Rating concessions or contracts proposed to be made by the Local government or starting or defending legal proceedings involving the local government
- (e) Any action to be taken by the local government under the *Planning Act 2016*, including applications made to it under the *Planning Act 2016*
- (f) Business for which a public discussion would be likely to prejudice the interests of the local government or someone else or enable a person to gain a financial advantage.

59. Procedure

A local government or committee must not make a resolution (other than procedural) in a closed session meeting. If a closed session includes attendance by teleconference, the Councillor/s attending by teleconference must maintain confidentiality by ensuring no other person can hear their conversation.

59.1 To take an issue into a closed session, the local government must first pass a resolution to do so.

Conduct of Council and Committee Meetings Policy – Version 3

Page 23 of 26

- 59.2 In the interests of accountability and transparency, the local government must specify the nature of the matter to be discussed and the reasoning of the Councillors for going into closed session.
- 59.3 If the matter is known in advance, the agenda should clearly identify that the matter will be considered in closed session and name the topic to be discussed and a brief explanation of why it is deemed necessary to take the issue into closed session.
- 59.4 The minutes of a local government must detail the matter discussed and reasoning for discussing the matter in closed session. The local government must also ensure that it complies with the statutory obligations associated with recording of passed resolutions.

60. Confidentiality

For the purposes of section 275 of the LGR2012, information obtained by a Councillor or officer at or during a closed meeting of the Council or a committee is deemed to be information that he or she knows or should reasonably know is information that:

- (a) is confidential to the Council, and
- (b) the Council wishes to keep confidential.

6. DEFINITIONS

"standing committee" means a standing committee appointed by the Council pursuant to section 264 (Appointment of Committees) of the LGR2012.

"advisory committee" means an advisory committee appointed by the Council pursuant to section 264 (Appointment of Committees) of the LGR2012.

"advisor" means a person who is an employee of the local government or is otherwise engaged to provide services to the local government and whose duties include giving a recommendation or advice.

"authorised person" means a person authorised by the CEO for the purpose of enforcing and maintaining order at a Council or committee meeting.

"Chief Executive Officer" (CEO) means the person appointed and employed by the Council as its chief executive officer pursuant to section 194 (Local Government Employees) of the LGA2009.

"Chairperson" means:

- a) the Mayor in the case of a Council meeting; or
- b) the person appointed by the Council pursuant to section 267 (Chairperson of committee) of the LGR2012 as chairperson of the Council committee or the advisory committee; or
- c) a person acting in the position of chairperson pursuant to this policy.

"deputation" means a group of people appointed to undertake a mission or take part in a formal process on behalf of a larger group.

"Mayor" means the Mayor of the Council and includes any person acting in the position of the Mayor pursuant to the LGA2009 or this policy.

"media" means regionally recognised media from a registered publication with a public distribution.

"member" means in the case of:

- a) a Council meeting, Councillors of the Council; and
- b) a Council standing committee meeting, Councillors appointed to the standing committee by the Council; and
- c) an advisory committee, persons appointed to the advisory committee by the Council.

"non-member" means:

Conduct of Council and Committee Meetings Policy - Version 3

Page 24 of 26

- a) the Chief Executive Officer; or
- b) an officer nominated by the Chief Executive Officer; or
- c) an officer invited to a Council or standing committee or advisory committee meeting by the Chairperson of that meeting; or
- d) in the case of a Council meeting, a standing committee meeting or an advisory committee meeting, a person admitted to the meeting by the respective Council, standing committee or advisory committee; or
- e) in the case of a standing committee meeting or an advisory committee meeting, a Councillor who is not a member of that committee.

"ordinary meeting" of the Council means -

- a post-election meeting of the Council which is required to be held under section 175 (Postelection meetings) of the LGA2009; or
- a periodic meeting of the Council which is required to be held under section 257 (Frequency and place of meetings) of the LGR2012.

"presentation" means a speech or talk in which a new product, idea or piece of work is shown and explained to the audience.

"point of order" means an objection to an action which:

- a) is in contravention of the LGA2009; or
- b) is irrelevant; or
- c) was the matter the subject of discussion at a closed meeting of the local government; or
- d) otherwise prejudices the interests of the Council.

"procedural motion" means a motion set out in clause 20 of this policy.

"quorum" means a majority of Local Government Councillors as prescribed under section 259 of the LGR2012.

"statutory notice of meeting" means a notice of meeting to be given under section 258 (Notice of meetings) of the LGR2012.

"suspension motion" means a motion moved pursuant to clause 52 (Acts of Disorder by Members of the Council or a Committee) of this policy

7. LEGISLATIVE REFERENCE

Local Government Act 2009 Local Government Regulation 2012

8. RELATED POLICIES/PROCEDURES

South Burnett Regional Council

Acceptable Request Guidelines Conduct of Council and Committee Meetings Policy Councillor Conduct Complaints Investigation Policy Employee Code of Conduct Expenses Reimbursement Policy for Councillors Investigation Policy Media Relations Policy Portfolio Representative Policy

Department of Local Government, Racing and Multicultural Affairs

Code of Conduct for Councillors in Queensland Councillor Conduct Examples for Queensland Local Governments Model Meeting Procedures Standing Orders of Council Meetings including Standing Committees Best Practice Guide

9. NEXT REVIEW

December 2020

Conduct of Council and Committee Meetings Policy - Version 3

Page 25 of 26

10. VERSION CONTROL

Version	Revision Description	Approval Date
1	Adopted by Council	9 December 2015
2	Review in line with policy framework	15 November 2017
3	Legislation update	Anticipated 12 December 2018

Mark Pitt CHIEF EXECUTIVE OFFICER

Date

Conduct of Council and Committee Meetings Policy - Version 3

Page 26 of 26

5.3.7 CP - 2556632 - Adoption of the Acceptable Request Guidelines

Document Information

ECM ID2556632AuthorManager Social & Corporate PerformanceEndorsed
ByGeneral Manager Corporate ServicesDate3 December 2018

Précis

Adoption of the Acceptable Request Guidelines

Summary

Under section 170A of the *Local Government Act 2009*, the Chief Executive Officer is required to prepare Acceptable Request Guidelines that set out the procedure that Councillors must follow when requesting help or advice from Council employees.

The Acceptable Request Guidelines for South Burnett Regional Council are based on both the requirements of *Local Government Act 2009* and best practice guidelines developed by the Local Government Association of Queensland.

The Acceptable Request Guidelines are to be regularly reviewed as part of Council's commitment to good governance.

Officer's Recommendation

That Council adopt the Acceptable Request Guidelines

Financial and Resource Implications

No direct financial or resource implications arise from this report.

Link to Corporate/Operational Plan

Corporate Plan: EXC2.1 Deliver governance that provides sound organisational management and complies with relevant legislation.

Communication/Consultation (Internal/External)

Internal consultation was undertaken with the Senior Management Team and Elected Members.

Legal Implications (Statutory Basis, Legal Risks)

No direct legal implications arise from this report.

Policy/Local Law/Delegation Implications

Direct policy implications which arise from this report have been addressed in the review of the relevant Councillor policies.

Asset Management Implications

No direct asset management implications arise from this report.

Report

Under section 170A of the *Local Government Act 2009*, the Chief Executive Officer is required to prepare Acceptable Request Guidelines that set out the procedure that Councillors must follow when requesting help or advice from Council employees.

The Acceptable Request Guidelines for South Burnett Regional Council are based on both the requirements of *Local Government Act 2009* and best practice guidelines developed by the Local Government Association of Queensland.

The Acceptable Request Guidelines are to be regularly reviewed as part of Council's commitment to good governance.



ECM ID: "ECM ID" MINUTE NUMBER: [Minute Number] ADOPTED ON/SIGN OFF DATE: [Date]

Acceptable Requests Guidelines

Table of Contents

1.	POLICY STATEMENT	1
2.	SCOPE	.1
3.	POLICY OBJECTIVES	1
4.	BACKGROUND AND/OR PRINCIPLES	1
5.	GENERAL INFORMATION	2
6.	DEFINATIONS	4
7.	LEGISLATIVE REFERENCE	.5
8.	RELATED POLICIES/PROCEDURES	5
9.	NEXT REVIEW	5
10.	VERSION CONTROL	5

1. POLICY STATEMENT

The Acceptable Requests Guidelines are intended to provide clear guidelines to Councillors and Council employees about the way in which a Councillor may:

- ask a Council employee for advice to assist the Councillor carry out his or her responsibilities under section 170A(1) of the Local Government Act 2009 (LGA2009); and
- ask the Chief Executive Officer (CEO) to provide information, that the local government has access to, relating to the local government in accordance with 170A(2) of the LGA2009.

It is the responsibility of all Council employees to abide by these Acceptable Requests Guidelines.

These Guidelines are considered to be a local government "procedure" under Section 176 of LGA2009, a breach of these Guidelines will be considered to be a breach of the LGA2009 under section 150L.

2. SCOPE

The Acceptable Requests Guidelines apply to all Councillors and Council employees, when a Councillor is requesting advice or information.

3. POLICY OBJECTIVES

The guidelines specifically assist Councillors, the CEO and Council employees in meeting:

- their statutory obligations under section 170A of LGA2009 "Requests for assistance or information"; and
- the CEO's statutory obligation under section 13(3)(f) of LGA2009 to comply with requests from Councillors.

4. BACKGROUND AND/OR PRINCIPLES

It is a requirement of LGA2009 section 170A(6) for Council to adopt acceptable requests guidelines about:

- (a) the way in which a Councillor may ask a local government employee for advice to help the Councillor to carry out his or her responsibilities under the LGA2009; and
- (b) reasonable limits on requests that a Councillor may make.

Acceptable Requests Guidelines - Version 4

Page 1 of 5

5. GENERAL INFORMATION

- 5.1 Communications between Councillors and Council employees must,
 - (a) be conducted in accordance with the Local Government Principles prescribed in section 4(2) of the LGA2009;
 - (b) be conducted in accordance with the Councillor Code of Conduct Policy,
 - (c) comply with the law and Council policies, procedures and guidelines;
 - (d) be conducted in good faith; and
 - (e) be conducted in a respectful, reasonable and professional manner.
- 5.2 Councillors shall consider the likely cost implications in making requests for advice or information, and shall not make requests where the costs could not be justified as being in the public interest.
- 5.3 Councillors may request, from any Council employee, advice or information of a similar nature and in a similar manner to that which the Council employee ordinarily gives similar advice to the public (e.g. a Customer Contact Officer at a Customer Service Centre).
- 5.4 Councillor's requests for access to confidential information shall only be made to the relevant Manager, General Manager or CEO and shall be put in writing if requested.
- 5.5 In respect to advice and information provided by Council employees to Councillors, Councillors may refer complaints to the CEO in writing. All written complaints will be referred to the Office of the Independent Assessor or dealt with under Council's Administrative Action Complaints Policy, Councillor Conduct Complaints Investigation Policy and associated procedures.
- 5.6 Councillor's requests for advice or information during the caretaker period of a local government election shall be restricted to information or advice that is available to members of the public and/or any other candidates in the election, other than in accordance with matters being formally considered by Council.
- 5.7 Any Councillor's decision to rely on verbal advice given by a Council employee shall be the responsibility of the Councillor and shall be made entirely at the discretion of the Councillor. Any such decision to rely on verbal advice given shall be made with due regard for the level of knowledge and experience of the Council employee providing the advice and shall be made with due regard for alternative advice available from other sources.
- 5.8 Councillors must not breach conflict of interest or material personal interest's provisions as described in Division 5A the LGA2009 when requesting information from Council employees.
- 5.9 Other than in emergency situations, as detailed in section 5.10 and 5.11 hereunder, Councillors are not to contact a Council employee outside working hours other than with the prior approval of the Council employee.
- 5.10 If an afterhours matter is of a non-emergency operational nature Councillors should, as far as possible, defer the matter for consideration during business hours. Otherwise, Councillors must log a request through the general Council phone number (4189 9100) which is also Council's after hours emergency number.
- 5.11 When a matter occurs after hours and is of such urgency that to delay contact will bring harm to the Council or damage the reputation of Council, Councillors may successfully contact one (1) of the Council employees listed below:
 - (a) CEO;
 - (b) General Manager; or
 - (c) Manager.
- 5.12 When referring service requests, Councillors shall use the Customer Request Management system rather than directly referring requests to any Council employee individually. This will ensure the matter is recorded and can be appropriately actioned.

Acceptable Requests Guidelines - Version 4

Page 2 of 5

- 5.13 Councillors may request advice or information from a Council employee only in accordance with these Acceptable Requests Guidelines and Appendix 1 hereto "Table of Authorised Employees". Where the nominated officer is not available when the contact or request is made, another suitably qualified Council employee may, entirely at the Council employee's discretion, determine either to provide the advice or information requested or decide to take a message for the nominated officer to respond in person to the Councillor.
- 5.14 Councillors may be given approval by the CEO to request advice and information from a Council employee other than General Managers and Managers, in specific circumstances; for example where a Council employee is a member or support officer to an Advisory Committee. In these specific circumstances, written approval will be provided to both the Councillor and the Council employee. This written approval will be provided by the CEO and recorded electronically in Council's Enterprise Content Management system.
- 5.15 Pursuant to section 170A(3) of the LGA2009 Councillors may not ask for information that:
 - (a) is a record of the regional conduct review panel or the tribunal;
 - (b) if disclosure of the information to the Councillor would be contrary to an order of a court or tribunal; or
 - (c) would be privileged from production in a legal proceeding on the grounds of legal professional privilege.
- 5.16 Other than in accordance with these guidelines, Councillors shall:
 - not direct, or attempt to direct any Council employee to do anything (except for the Mayor, who is entitled to direct the CEO and senior executive employees in accordance with Section 170(1) of the LGA2009); and
 - (b) not behave towards Council employees in an overbearing or threatening manner; and
 - not coerce or entice, or attempt to coerce or entice any Council employee to do anything that does not comply with these Acceptable Requests Guidelines; and
 - (d) not unduly disrupt a Council employee in the undertaking of that Council employee's routine employment obligations, nor during a Council employee's meal breaks, nor shall Councillors unduly disrupt that Council employee's workplace e.g. lengthy, unscheduled discussions with a Council employee in the corridor or unplanned attendance at the Council employee's work station; and
 - (e) not place, or attempt to place any Council employee in a position that would create a conflict of interest for that Council employee, or that would compromise the integrity and honest performance of that Council employee; and
 - (f) not direct or pressure a Council employee in relation to their work or recommendations they should make or action they should take.
 - 5.17 A Mayoral direction may be given to the CEO and General Managers but only in fulfilling the Mayoral responsibilities outlined in section 12(4)(d) of the LGA2009.
 - 5.18 All Council employees are bound by Council's Employee Code of Conduct and the LGA2009 principles and the *Public Sector Ethics Act 1994* principles. Council employees will maintain an awareness of their role as a public service provider. They will seek to maintain and enhance public confidence in the integrity of public administration, and to advance the common good of the community served by Council.

Specifically, Council employees will not:

- make improper use of information acquired as a Council employee to gain, directly or indirectly, an advantage for themselves (or someone else); or to cause detriment to the Council; and
- release information that the employee knows, or should reasonably know, is information that is confidential to Council, and which the Council wishes to keep confidential; and

Acceptable Requests Guidelines - Version 4

Page 3 of 5

· improperly use, or allow the improper use of, their official powers or position.

Council employees must ensure that any conflict that may arise between their personal interests and their official responsibilities is recorded on the Conflicts of Interest form and resolved in favour of the public interest.

Where a Council employee is uncertain about whether or not they should respond to a Councillor enquiry, or how to respond to a Councillor enquiry, then they must not provide a response, but rather refer the matter to their Manager, General Manager or the CEO who may then action the Councillor request.

Council employees must keep records of advice given to Councillors as they would do when advising a member of the public. This should be recorded electronically in Council's Enterprise Content Management system.

- 5.19 Where Councillors are dissatisfied with the response from a Council employee (for a request for advice or information) the Councillor may report their dissatisfaction to the Council employee's Manager or General Manager. Councillors may seek a further review if they are dissatisfied with the Manager or General Manager's response, by putting their concerns in writing to the CEO.
- 5.20 If the Mayor or a Councillor behaves inappropriately or asks for help or advice from a Council employee other than under these guidelines, the Council employee must inform their Manager, General Manager or the CEO about the request as soon as is practicable as outlined under section 170A(4) of the LGA2009.

An allegation of a breach of these Acceptable Requests Guidelines will be dealt with in accordance with section 176 – 182 of the LGA2009 and recorded in the Councillor Conduct Register.

Failure to comply with the Acceptable Requests Guidelines by the Mayor or a Councillor will be defined as misconduct under 150L(c) of the LGA2009 and will be referred to the Independent Assessor to be investigated under 150S of the LGA2009. If the Independent Assessor is reasonably satisfied the conduct is misconduct the Independent Assessor will make an application to the conduct tribunal about the conduct.

6. **DEFINITIONS**

conduct includes -

- a) failing to act; and
- b) a conspiracy, or attempt, to engage in conduct

Council employee means a person employed by or contracted to Council - whether a permanent, part-time, temporary or casual.

Councillor conduct register means the register required to be kept by Council as set out in section 150DX of the LGA2009

Inappropriate conduct see section 150K of the LGA2009

Independent Assessor means the Independent Assessor appointed under section 150CV of the LGA2009

Acceptable Requests Guidelines, refers to this policy, as required by section 170A of the LGA2009

LGA2009 means the Local Government Act 2009

Local government meeting means a meeting of -

- a) a local government; or
- b) a committee of a local government.

Acceptable Requests Guidelines - Version 4

Page 4 of 5

Misconduct see section 150L of the LGA2009 model procedures see section 150F of the LGA2009

Senior Executive Employee – is the equivalent of a General Manager within the Council organisational structure.

Tribunal means the Councillor Conduct Tribunal as established under section 150DK of the LGA2009

7. LEGISLATIVE REFERENCE

Local Government Act 2009 (LGA2009) Public Sector Ethics Act 1994

8. RELATED POLICIES/PROCEDURES

Administrative Action Complaints Policy Councillors Code of Conduct Policy Councillor Conduct Complaints Investigation Policy Employee Code of Conduct Policy

9. NEXT REVIEW

December 2020

10. VERSION CONTROL

Version	Revision Description	Approval Date
t i	Adopted by Council	15 April 2014
2	Review in line with term of office - Adopted by Council	7 April 2016
3	Review in line with policy framework – Proposed adoption by Council	15 November 2017
4	Reviewed in relation to the Local Government Legislation Amendments	Anticipated 12 December 2018

Mark Pitt CHIEF EXECUTIVE OFFICER

Date

Acceptable Requests Guidelines – Version 4

Page 5 of 5



Acceptable Requests Guidelines Appendix 1 Issued: December 2018

Table of Authorised Employees

The following Council employees are authorised to provide information and/or advice to Councillors in accordance with the "Acceptable Requests Guidelines – South Burnett Regional Council".

Advice on any matter

Chief Executive Officer

Advice on Departmental matters

General Managers (relevant to their departments)

- Corporate Services
- Finance
- Infrastructure

Advice on matters relating to programs in specific Branches

AUTHORISED OFFICER	MATTER	
General Manager Corporate Services	Indigenous Affairs Libraries Local Disaster Recovery	
General Manager Finance	Budget Preparation Business Systems Plant & Fleet	
General Manager Infrastructure	Disaster Management Infrastructure Management	
Manager Human Resources	Employee Relations Learning & Development Payroll Functions Performance Management Recruitment & Selection Workplace Health & Safety Workplace Relations	

Table of Authorised Employees

Page 1 of 5

AUTHORISED OFFICER	MATTER
Senior Economic Development Officer	Art Gallery Associations Arts Development Boondooma Homestead Management Advisory Committee Museum Associations SB Community Hospital Foundation Ltd SB Directions Advisory Board SB Tourism Advisory Board Ringsfield House Advisory Committee Tourism Development & Marketing Visitor Information Centres
Manager Finance	Accounts Payable Accounts Receivable Budget monitoring Budget preparation Cash Management Contract Compliance Finance Registers Financial Compliance Financial Planning Financial Planning Financial Reporting Insurance Preferred Suppliers Prequalified Suppliers Rates / Revenue Stores Taxation Trust Accounts
Manager Information & Communications Technology	Computer Hardware GIS System Administration Internet Operating Systems Intranet Operating Systems Network Systems Operating Software Telecommunications

Table of Authorised Employees

Page 2 of 5

AUTHORISED OFFICER	MATTER
Manager Property	Building Maintenance Administration Buildings Aerodrome Buildings Art Galleries Facilities Boondooma Homestead Facilities Heritage Buildings Library Facilities Museum Facilities PCYC Facility Private Hospital Facilities Showground Facilities Showground Facilities Sport Ground Facilities Council Depots Facility Operations Caravan Parks Commercial Housing Commercial Shops Community Housing Halls Land Management (Sales) Leases and Licences Swimming Pools
Manager Works	Bridges Cycleways Drainage Flood Mitigation Footpaths Roads Road Mowing & Slashing Streetscapes Traffic Facilities
Manager Water & Wastewater	Bulk Water Storage Bulk Water Treatment Waste Water Treatment Waste Water Service Delivery Water Service Delivery
Manager Design & Technical Services	Asset Management Design Services & Infrastructure Planning Infrastructure Charges Quality Assurance Road Naming Soil Laboratory State Emergency Services Street Lighting Traffic Assessments

Table of Authorised Employees

Page 3 of 5

AUTHORISED OFFICER	MATTER
Manager Social & Corporate Performance	Complaint Management Process Corporate Brand Corporate Communications Community Consultation Community Development Community Engagement Community Engagement Community Grants Program Corporate Registers Corporate Registers Corporate Risk Management Corporate Strategic Planning & Performance Council Community Events Customer Service Delegations & Authorisations Fraud & Corruption Control Information Privacy Intranet Internal Audit Local Laws Coordination Legal Operational Planning & Performance Quality Management Records Management Right to Information
Manager Environment & Waste	Animal Management Environmental Protection Health Services Landfills & Transfer Stations Local Laws policing Nuisance Control Waste Collection
Manager Planning & Land Management	Building Assessment Building Compliance/ Inspection Development Assessment Planning Compliance/ Inspection Plumbing Assessment Plumbing Compliance/ Inspection Strategic Land Use Planning Strategic Planning

Table of Authorised Employees

Page 4 of 5

AUTHORISED OFFICER	MATTER	
Manager Natural Resource Management (NRM) & Parks	Weeds & Pest Management - Boondooma Tourist Park - Cemetery Management - Coolabunia Saleyard - Ficks Crossing - Natural Resources - Parks & Gardens - Public Conveniences - Rail Trails - Recreational Reserves - Sporting Grants - Sports Development - Stock Routes - Straying Livestock - Tick Facilities - Yallakool Tourist Park	

Mark Pitt CHIEF EXECUTIVE OFFICER

Date

Table of Authorised Employees

Page 5 of 5

5.3.8 CP - 2556641 - Adoption of the Expenses Reimbursement Policy for Councillors

Document Information

ECM ID2556641AuthorManager Social & Corporate PerformanceEndorsed
ByGeneral Manager Corporate ServicesDate3 December 2018

Précis

Adoption of the Expenses Reimbursement Policy for Councillors

Summary

Under section 250 of the *Local Government Regulation 2012*, a local government is required to adopt a Councillor expenses reimbursement policy to deal with the reimbursement of reasonable expenses and the provision of facilities to Councillors in their roles as elected representatives.

The Expenses Reimbursement Policy for Councillors must also be consistent with the five (5) Local Government Principles under section 4(2) of the *Local Government Act 2009* (the Act) and meet the financial sustainability criteria under section 104 of the Act.

This policy is to be regularly reviewed as part of Council's commitment to good governance.

Officer's Recommendation

That Council adopt the Expenses Reimbursement Policy for Councillors

Financial and Resource Implications

No direct financial or resource implications arise from this report.

Link to Corporate/Operational Plan

Corporate Plan: EXC2.1 Deliver governance that provides sound organisational management and complies with relevant legislation.

Communication/Consultation (Internal/External)

Internal consultation was undertaken with the Senior Management Team and Elected Members.

Legal Implications (Statutory Basis, Legal Risks)

No direct legal implications arise from this report.

Policy/Local Law/Delegation Implications

Direct policy implications which arise from this report have been addressed in the review of the relevant Councillor policies.

Asset Management Implications

No direct asset management implications arise from this report.

Report

Under section 250 of the *Local Government Regulation 2012*, a local government is required to adopt a Councillor expenses reimbursement policy to deal with the reimbursement of reasonable expenses and the provision of facilities to Councillors in their roles as elected representatives.

The Expenses Reimbursement Policy for Councillors must also be consistent with the five (5) Local Government Principles under section 4(2) of the *Local Government Act 2009* (the Act) and meet the financial sustainability criteria under section 104 of the Act.

This policy is to be regularly reviewed as part of Council's commitment to good governance.



Expenses Reimbursement Policy for Councillors

Table of Contents

1.	POLICY STATEMENT	.1
2.	SCOPE	.1
3.	POLICY OBJECTIVES	2
4.	BACKGROUND AND/OR PRINCIPLES	.2
5.	GENERAL INFORMATION	2
6.	DEFINITIONS	2
7.	LEGISLATIVE REFERENCE	5
8.	RELATED POLICIES/PROCEDURES	
9.	NEXT REVIEW	6
10.	VERSION CONTROL	6

1. POLICY STATEMENT

This policy ensures that Council's reimbursement of expenses incurred by Councillors and facilities provided to Councillors is consistent with the local government principles and financial sustainability criteria as defined in the *Local Government Act 2009* (LGA2009).

The local government principles are:

- (a) transparent and effective processes, and decision-making in the public interest; and
- (b) sustainable development and management of assets and infrastructure, and delivery of effective services; and
- (c) democratic representation, social inclusion and meaningful community engagement; and
- (d) good governance of, and by, local government; and
- (e) ethical and legal behaviour of councillors and local government employees.

Furthermore, additional principles that underpin this policy are: -

(a) Public Interest

The use of public monies in the public interest by responsible budgeting and accounting.

(b) Fair and Reasonable

Fair and reasonable allocation of Council resources in the form of allowances, facilities and other benefits, to enable all Councillors to conduct the duties of their office.

(c) Accountability

Accountability for expenditure and use of facilities through full justification and acquittal.

Councillors should not be financially disadvantaged when carrying out their roles and should be fairly and reasonably compensated in accordance with statutory requirements and community expectations. Councillors should not receive a private benefit through their role as a Councillor and as such this policy provides for actual reimbursement of legitimate expenses and full disclosure through appropriate accountability requirements.

Page 1 of 6

ECM ID: UTE NUMBER: ADOPTED ON:

Expenses Reimbursement Policy for Councillors – Version 7

2. SCOPE

This policy applies to the Mayor, Deputy Mayor and Councillors of South Burnett Regional Council.

This policy does not provide for Councillor Remuneration.

3. POLICY OBJECTIVES

This policy is to provide for the proper control of the reimbursement of reasonable expenses incurred, or to be incurred by Councillors in discharging their duties and responsibilities.

The policy covers: -

- · the reimbursement to Councillors of legitimate expenses incurred; and
- the facilities to be provided to Councillors.

4. BACKGROUND AND/OR PRINCIPLES

Pursuant to section 250 of the *Local Government Regulation 2012* (LGR2012) Council is required to adopt an Expenses Reimbursement Policy that provides the payment of reasonable expenses incurred, or to be incurred, by Councillors for discharging their duties and responsibilities as Councillors and the provision of facilities to Councillors for that purpose.

5. GENERAL INFORMATION

The Expenses Reimbursement Policy for Councillors must be consistent with the five (5) local government principles under section 4(2) of LGA2009 and meet the financial sustainability criteria under section 104 of the LGA2009.

The Local Government Regulation 2009 (LGR2012) legislates that Council must in its Annual Report detail the expenses incurred by each Councillor during the year under the local government's expenses reimbursement policy.

5.1 Payment of Expenses

Expenses will be paid to Councillors in accordance with the relevant administrative processes as approved by the Chief Executive Officer (CEO). Wherever possible most expenses will be booked and paid for by Council in advance. Councillors making a claim for legitimate expenses incurred for Council business must submit the appropriate form detailing the relevant expense within one (1) month of the expense being incurred or invoiced.

Professional Development

Council will pay for/reimburse expenses incurred for:

- mandatory professional development; and
- discretionary professional development deemed essential for the Councillor's role and approved by Council.

Corporate Uniform

Council will make available a professional Corporate Uniform pack (one (1) blouse/shirt, one (1) skirt/trouser, and one (1) jacket at the commencement of the elected term and thereafter an allowance of \$330 per annum (exclusive of GST) to purchase uniform items from Council's corporate uniform range.

Legal Assistance and Insurance Cover

Council shall pay any reasonable expenses of Council associated with the informal resolution or investigation of suspected inappropriate conduct of a Councillor including any costs of:

- · the president of the Tribunal in undertaking an investigation for Council;
- · a mediator engaged under this investigation policy;
- · a private investigator engaged by the investigator;
- travel where the investigator needed to travel to undertake the investigation or to interview witnesses;

Expenses Reimbursement Policy for Councillors - Version 7

Page 2 of 6

- seeking legal advice; or
- · engaging an expert.

The provision of legal assistance/payment of legal costs incurred by a Councillor shall be provided subject to prior approval being granted by the CEO by resolution of Council. Where it has been found that the Councillor has acted dishonestly or neglectfully or breached the provisions of the LGA2009, the Councillor will, by resolution of Council, reimburse Council with all associated costs incurred by Council.

Councillors will be covered under Council insurance policies while discharging civic duties. Specifically, insurance cover will be provided for public liability, professional indemnity, Councillor's liability, personal accident and/or workers' compensation, international and domestic travel insurance.

Travel as Required to Represent Council

Council may reimburse local and in some cases interstate and overseas travel expenses (e.g. flights, car, accommodation, meals and associated registration fees) deemed necessary to achieve the business of Council where:

- · a Councillor is an official representative of Council; and
- the activity/event and travel have been endorsed by resolution of Council.

Councillors are to travel via the most direct route, using the most economical and efficient mode of transport. Council will pay for reasonable expenses incurred for overnight accommodation when a Councillor is required to stay outside the South Burnett region.

Note: Any fines incurred while travelling in Council-owned vehicles or privately owned vehicles when attending Council business, will be the responsibility of the Councillor (driving or in charge of the motor vehicle) incurring the fine.

Travel Bookings

All Councillor travel approved by Council will be booked and paid for by Council. Economy class is to be used where possible although Council may approve business class in certain circumstances. Airline tickets are not transferable and can only be procured for the Councillor's travel on Council business. Travel costs cannot be used to offset other unapproved expenses (e.g. cost of partner or spouse accompanying the Councillor).

Travel Transfer Costs

All travel transfer expenses associated with Councillors travelling for Council approved business will be reimbursed, e.g. trains, taxis, road tolls, buses and ferry fares. Cab charge vouchers may also be used if approved by the CEO where Councillors are required to undertake duties relating to the business of Council.

Accommodation

All Councillor accommodation for Council business will be booked and paid for by Council. Council will pay for the most economical deal available. Where possible, the minimum standards for Councillors' accommodation should be three (3) star rating. Where particular accommodation is recommended by conference organisers, Council will take advantage of the package deal that is the most economical and convenient to the event.

Meals

Council will reimburse costs of meals for a Councillor when:

- the Councillor incurs the cost personally and can produce original documents sufficient to verify the actual meal cost; and
- the meal was not provided within the registration costs of the approved activity/event; or during a funded flight.

The following limits (inc GST) are considered to be reasonable for reimbursement by Council.

Expenses Reimbursement Policy for Councillors - Version 7

Page 3 of 6

- Breakfast- \$25.00
- Lunch- \$35.00
- Dinner- \$70.00

Note: Alcoholic beverages will not be reimbursed under this policy.

Should the cost be for a greater value than those listed above and the cost is deemed reasonable by the CEO, then reimbursement for the full cost may be provided.

Hospitality

The Mayor may claim up to \$2,000.00 per annum for hospitality expenses deemed necessary in the conduct of Council business. Each Councillor may claim up to \$500.00 per annum for hospitality expenses deemed necessary in the conduct of Council business. In claiming hospitality expenses, a Councillor or the Mayor, will be required to complete the relevant form to identify why the hospitality occurred and who attended with authorisation by the CEO.

Responsibility

Councillors accept full responsibility for the accuracy of each claim. Failure to comply with this policy, falsifying claims or the misuse of facilities may represent official misconduct and be referred to the Office of the Independent Assessor or Crime and Corruption Commission.

5.2 Facilities

All facilities provided to Councillors remain the property of Council and must be returned to Council when a Councillor's term expires.

Private Use of Council Owned Facilities

Based on the principle that no private benefit is to be gained, the facilities provided to Councillors by Council are to be used only for Council business unless prior approval has been granted by resolution of Council. The Council resolution authorising private use of Council owned facilities will set out the terms under which the Councillor will reimburse Council for the percentage of private use. This would apply to Council vehicles and mobile telecommunication devices.

Councillors will be provided facilities as detailed below which have been based on the principle that no private benefit is to be gained from the facilities provided.

Administrative Tools

Administrative tools will be provided to Councillors as required to assist Councillors in their role Administrative tools include:

- designated office space and access to meeting rooms;
- computer including internet access and wireless remote access where appropriate;
- stationery;
- access to photocopiers, printers, and facsimile machines;
- copies of publications; and
- use of Council landline telephones and internet in Council offices.

Administration support will be provided to the Mayor with limited administration support provided to Councillors with approval from the CEO.

Maintenance costs of Council owned equipment

Council will be responsible for the ongoing maintenance and reasonable wear and tear costs of Council owned equipment that is supplied to Councillors for official business use. This includes the replacement of any facilities, which fall under Council's asset replacement program.

Name Badge & Safety Equipment for Councillors

Council will provide Councillors with one (1) Identification Card and up to two (2) name badges. Councillors will be provided the necessary safety equipment for use on official business when

Expenses Reimbursement Policy for Councillors - Version 7

Page 4 of 6

needed (i.e. safety helmet, vest and boots). Councillors are expected to observe the appropriate Workplace Health and Safety policies and procedures while at any workplace.

Use of Council Vehicles on Council Business

Councillors may have access to a Council vehicle for official business in emergent or exceptional circumstances as approved by the CEO.

Private Use of Mayors Council Vehicle

The Mayor will be provided with a Council vehicle with full private use.

Telecommunication Needs - Mobile Devices

Mobile telecommunication devices owned by Council will be provided to each Councillor for official Council business.

Contribution to Councillors Telephone Costs

Council will contribute up to \$2,000.00 per annum to each Councillor (excluding the Mayor) to offset the cost of fixed and mobile telephone costs. This will only be reimbursed on the production of appropriate invoices/tax receipts. For the Council supplied mobile telephone Council will pay the monthly account.

Contribution to Mayors Telephone Costs

Council will contribute up to \$3,000.00 per annum to the Mayor to offset the cost of fixed and mobile telephone costs. This will only be reimbursed on the production of appropriate invoices/tax receipts. For the Council supplied mobile telephone Council will pay the monthly account.

Vehicle Fuel and Operation Costs

A weekly amount will be paid to each Councillor covering the cost of fuel and fair wear and tear on the private vehicle of the Councillor as follows:

- Division Three (3) & Four (4) \$140.00
- Division One (1), Two (2) \$200.00
- Division Five (5) and Six (6) \$250.00

Car Parking Amenities

Councils will reimburse Councillors for parking costs paid by Councillors while attending to official Council business.

Limit

Council may by resolution reduce or limit benefits receivable under this policy.

6. DEFINITIONS

To assist in interpretation, the following definitions shall apply:

Council business: shall mean official business conducted on behalf of Council, where a Councillor is required to undertake certain tasks to satisfy legislative requirements or achieve business continuity for the Council, for example official Council meetings, Councillor forums and workshops, Committees/Boards as Council's official representative, scheduled meetings relating to portfolios or Council appointments.

Council Business should result in a benefit being achieved either for the local government and/or the local government area, for example Council may decide that Council business includes civic ceremony duties such as opening a school fete.

Participating in a community group event or being a representative on a Board not associated with Council is not regarded as Council business

Councillors: shall mean the Mayor, Deputy Mayor and Councillors unless otherwise specified.

Expenses Reimbursement Policy for Councillors - Version 7

Page 5 of 6

Expenses: shall mean costs reasonably incurred, or to be incurred, in connection with Councillors discharging their duties. The expenses may be either reimbursed to Councillors or paid direct by Council for something that is deemed a necessary cost or charge. Expenses are not included as remuneration.

Facilities: shall mean the facilities deemed necessary to assist Councillors in their role.

Reasonable: shall mean Council must make sound judgements and consider what is prudent, responsible and acceptable to the community when determining reasonable levels of facilities and expenditure.

7. LEGISLATIVE REFERENCE

Local Government Act 2009 Local Government Regulation 2012

8. RELATED POLICIES/PROCEDURES

Councillor Code of Conduct Policy

9. NEXT REVIEW

April 2021

10. VERSION CONTROL

Version	Revision Description	Approval Date
1	Policy Adopted	27 May 2009
2	Revision of Policy	16 May 2012
3	Revision of Policy	27 August 2014
4	Revision of Policy	7 April 2016
5	Revision of Policy	15 March 2017
6	Revision of Policy	13 June 2018
7	Legislation Amendments	Anticipated 12 December 2018

Mark Pitt CHIEF EXECUTIVE OFFICER

Date

Expenses Reimbursement Policy for Councillors - Version 7

Page 6 of 6

6. Portfolio - Roads & Drainage

6.1 Roads & Drainage Portfolio Report

Document Information

- ECM ID 2556119
- Author Cr Gavin Jones

Date 7 December 2018

Précis

Roads & Drainage Portfolio Report

Summary

Cr Jones presented his Roads & Drainage Portfolio Report to Council.

Officer's Recommendation

That Cr Jones's Roads & Drainage Portfolio Report to Council be received.

- 7. Portfolio Community, Arts, Tourism and Health Services
- 7.1 Community, Arts, Tourism and Health Services Portfolio Report

Document Information

ECM ID	2555980
Author	Cr Danita Potter
Date	7 December 2018

Précis

Community, Arts, Tourism and Health Services Portfolio Report

Summary

Cr Potter presented her Community, Arts, Tourism and Health Services Portfolio Report to Council.

Officer's Recommendation

That Cr Potter's Community, Arts, Tourism and Health Services Portfolio Report to Council be received.

8. Portfolio - Planning & Property

8.1 Planning and Property Portfolio Report

Document Information

ECM ID 2556117

Author Cr Terry Fleischfresser

Date 7 December 2018

Précis

Planning and Property Portfolio Report

Summary

Cr Fleischfresser presented his Planning and Property Portfolio Report to Council.

Officer's Recommendation

That Cr Fleischfresser's Planning and Property Portfolio Report to Council be received.

8.2 Planning (P&LM)

Officer's Reports

8.2.1 P&LM - 2345073 - IDAS Material Change of Use Development Permit to Increase Current Extraction Rates for Existing Quarry from <5000t/yr to 100,000t/yr - 1304 Wattlegrove Road & Half Mile Creek Road, Wattlegrove - L459 FY1925 & L425 FY2482 - MCUI2017/0003

Document Information

- IR No 2345073
- Author Planning Officer

Endorsed

By Manager Planning & Land Management General Manager Corporate Services

Date 26 November 2018

Précis

IDAS Material Change of Use Development Permit to Increase Current Extraction from Rates for Existing Quarry from <5000t/yr to 100,000t/yr – 1304 Wattlegrove Road and Half Mile Creek Road, Wattlegrove - L459 FY1925 & L425 FY2482 - MCUI2017/0003

Summary

- Application for a material change of use to increase the extractive capacity of the existing Extractive Industry (up to 100,000 tonne/year) which falls within the Industrial Use Class under the Kingaroy Shire IPA Planning Scheme;
- An environmental authority for ERA 16 Extractive and Screening Activities is also required: ERA16(2)(b) extracting, other than by dredging, a total of 5,000tonne up to 100,000tonne of material, in a year, from an area;
- The applicant is responsible to obtain the environmental authority via separate application to the Department of Environment and Science prior to the use commencing;
- Subject site area for the proposed activity is in the Rural zone;
- Application is subject to Impact Assessment under the *Sustainable Planning Act 2009* as the application as submitted prior to the commencement of the *Planning Act 2016*;
- Proposal triggers assessment against the entire Planning Scheme including but not limited to the:
 - Rural Locality Code
 - o Natural Features and Resources Overlay Code
 - Extractive Industry and Borrow Pit Code
- No public submissions were received within the period of Public Notification; and
- Application recommended for approval subject to reasonable and relevant conditions.

Officer's Recommendation

That Council *approve* the Development Application for a Material Change of Use (Extractive Industry up to 100,000 t/year) at 1304 Wattlegrove Road & Half Mile Creek Road (and described as Lot 459 on FY1925 & Lot 425 on FY2482) subject to the following conditions:

GENERAL

APPROVED PLANS AND DOCUMENTATION

GEN1. The development must be completed and maintained generally in accordance with the approved plans and documents and any amendments arising through conditions to this development approval:

Drawing Title		Reference no & Revision	Date
Site Layout Plan	Crawford Sand and Gravel Supplies	DWG001_SLP_RevA	-

- a) Planning and Environmental Assessment Report, 3 November 2017, Revision C.
- b) Crawford's Sand and Gravel Supplies Site Based Management Plan, 3 November 2017, Revision B.
- c) Traffic Impact Assessment Report, prepared by McMurtrie Consulting Engineers, Job No. 004-18-19, September 2018, Revision A.

Note: Where there is any conflict between the conditions of development approval and the details shown on the approved plans and documents, the conditions of approval prevail.

APPROVED USE

- GEN2. The use permitted as part of this approval is Extractive Industry (Extracting not more than 100,000 tonnes per annum).
- GEN3. Conditions within this approval are applicable to each stage of the development unless otherwise specified.
- GEN4. All conditions imposed by the relevant State Agencies are to be read in conjunction with this approval and form part of the conditions of this development permit at all times.

<u>Timing</u>: Prior to commencement of use and at all times thereafter, unless otherwise specified within the wording of this condition.

FURTHER PERMITS REQUIRED

GEN5. The following further Development Permits must be obtained prior to the commencement of any works associated with its purpose.

a) Operational Works.

NATURE AND EXTENT OF APPROVED USE

- GEN6. Extraction activities must not extend outside of the areas nominated and as shown on the approved plans (refer to GEN1 and GEN3).
 - <u>Timing</u>: Prior to commencement of the use and at all times thereafter.

KEEPING OF RECORDS

GEN7. The operator must maintain records that document the total tonnage of material transported from the site each calendar year, starting the day this development approval takes effect. Within ten (10) business days following the end of the calendar year, a yearly report must be provided to Council, including the receipts from the

weighbridge, which shows the total tonnage of material transported from the site for the previous calendar year.

Timing: As specified within the wording of this condition.

AMENITY - LIGHTING

- GEN8. If angle or shade lighting is to be used to illuminate the premises, ensure light does not directly illuminate or cause any environmental nuisance (eg. glare) to nearby premises or roads.
- GEN9. Lighting must be provided in accordance with AS4282:1997 Control of the Obtrusive Effects of Outdoor Lighting (as amended), CPTED (Crime Prevention through Environmental Design) Guidelines and CASA guidelines Lighting Near Aerodromes: Advice to Lighting Designers.

Timing: Prior to commencement of the use and at all times thereafter.

FENCING AND PUBLIC SAFETY

GEN10. Public signage, including warning of all safety hazards associated with the approved use, must be erected at the approved access.

Timing: Prior to commencement of the use and at all times thereafter.

HOURS OF OPERATION

GEN11. Extraction, crushing, screening, loading, operation of plan equipment, ancillary activities and haulage are limited to Monday to Friday between the hours of 6am to 6pm and Saturdays between the hours of 9am to 1pm.

No operation on Sundays and/or Public Holidays.

WORKS – APPLICANT'S EXPENSE

GEN12. All works, services, facilities and/or public utility alterations required by this approval or stated condition(s), whether carried out by Council or otherwise, must be at the developer's expense unless otherwise specified. Any repair work which proposes to alter the alignment or level of existing services and assets must first be referred to the relevant service authority for approval.

Timing: Prior to commencement of the use and at all times thereafter.

WEED MANAGEMENT

GEN13. All declared weeds located on the site must be managed in accordance with local best practice and/or the Queensland Government Pest Fact sheets.

Timing: Prior to commencement of the use and at all times thereafter.

STORAGE AND/OR DISPOSAL OF DISUSED BUILDINGS AND STRUCTUES

GEN14. In the event that any disused building or structure is removed from the site, the land must be rehabilitated to the pre-development scenario in an efficient and timely manner.

Alternatively, any disused building or structure remaining on site must be kept in good order and condition.

Timing: As specified within the wording of this condition.

ENGINEERING WORKS

ENG1. Submit to Council, an Operational Work application for roadworks.

- ENG2. Complete all works approved and works required by conditions of this development approval and/or any related approvals at no cost to Council, prior to commencement of the use unless stated otherwise.
- ENG3. Undertake Engineering designs and construction in accordance with the Planning Scheme, Council's Development Manual and Standard Drawings and relevant Australian Standards.
- ENG4. Be responsible for the full cost of any alterations necessary to electricity, telephone, water mains, sewer mains, stormwater drainage systems or easements and/or other public utility installations resulting from the development or from road and drainage works required in connection with the development.

LOCATION, PROTECTION AND REPAIR OF DAMAGE TO COUNCIL AND PUBLIC UTILITY SERVICES INFRASTRUCTURE AND ASSETS

- ENG5. Be responsible for the location and protection of any Council and public utility services infrastructure and assets that may be impacted on during construction of the development.
- ENG6. Repair all damages incurred to Council and public utility services infrastructure and assets, as a result of the proposed development immediately should hazards exist for public health and safety or vehicular safety. Otherwise, repair all damages immediately upon completion of works associated with the development

STORMWATER MANAGEMENT

- ENG7. Provide overland flow paths that do not alter the characteristics of existing overland flows on other properties or that create an increase in flood damage on other properties.
- ENG8. Ensure that adjoining properties and roadways are protected from ponding or nuisance from stormwater as a result of any site works undertaken as part of the proposed development.
- ENG9. Discharge all minor storm flows that fall or pass onto the site to the lawful point of discharge in accordance with the Queensland Urban Drainage Manual (QUDM).

HAUL ROUTE

- ENG10. The approved haul route is:
 - from the quarry entrance along Wattlegrove Road to Minmore Road;
 - Minmore Road to Deep Creek Road;
 - Deep Creek Road to River Road;
 - River Road to the Bunya Highway, and vice versa.

No other haul routes shall be used except for local deliveries.

ROAD UPGRADES

ENG11. The applicant shall undertake the upgrades described below (where applicable) on the approved haul route to South Burnett Regional Council standards, for the relevant trigger levels shown below:

<u>Trigger 1</u>: Prior to haulage over 10,000 tonnes but less than 20,000 tonnes of material in a single 12 month period:

Summary of Works Required:

• Wattlegrove Road -The existing pavement, from the quarry access to Minmore Road, shall be shaped, widened, and gravel added, where necessary, to provide an all-weather 6 metre wide (minimum) gravel pavement.

Timing: Once the trigger level has been exceeded

<u>Trigger 2</u>: Haulage of material over 20,001 tonnes of material in a single 12 month period.

Summary of Works Required:

- The existing unsealed section of Minmore Road (Wattlegrove Road to Deep Creek Road) shall be graded, and pavement added (where necessary), to provide a 6 metre wide gravelled pavement with a minimum depth of 100mm.
- The Minmore Road pavement in front of the house located approximately 730m west of the intersection of Minmore Road and Deep Creek Road shall be further upgraded. The upgrade shall comprise a bitumen sealed 6m wide pavement on an 8m formation, for a distance of 100m either side of the house. The minimum pavement depth in this section shall be 150mm.

Timing: Once the trigger level has been exceeded

Advice: An Operational Work application, or a Permit to Work on Council Roads or Footpaths, for roadworks is required for each trigger level. A maintenance period of one (1) years will apply to each Operational Work approval, and the applicant will be required to maintain the road for this period.

It is noted that the requirement for maintenance, after the 1 year maintenance period, on the section of roadworks to be constructed under this approval is not addressed under the conditions forming part of this approval.

Where applicable, maintenance costs are recouped by the levying of an annual special rate on the land or in some circumstances, by agreement between a major road user and Council.

These approaches allow for charges to be based on actual maintenance required, rather than preliminary estimates. It also allows for an equitable apportionment of costs where there are a number of major road users on a particular section of road.

TRAFFIC MANAGEMENT

- ENG12. Haulage shall to be managed through implementation of a traffic management plan for the operation, commensurate with the risks and campaign intensity, including but not limited to:
 - a Driver Code of Conduct;
 - extraction during 'dry' weather only;
 - route assessment and maintenance;
 - implementing strict in-vehicle management to allow monitoring during haulage periods;
 - school bus route considerations and timing.

ROAD SIGNAGE

ENG13. Install road signage at the following locations. All signage to be installed as specified in the Manual of Uniform Traffic Control Devices.

Road	Sign	Location
Wattlegrove Road	"Crest" Sign (W5-11)	Both approaches to the vertical
		crest
Minmore Road	"Trucks (crossing or entering)"	Both approaches to Wattlegrove
	(W5-22)	Road

EROSION AND SEDIMENT CONTROL - GENERAL

- ENG14. Ensure that all reasonable actions are taken to prevent sediment or sediment laden water from being transported to adjoining properties, roads and/or stormwater drainage systems.
- ENG15. Remove and clean-up sediment or other pollutants in the event that sediment or other pollutants are tracked/released onto adjoining streets or stormwater systems, at no cost to Council.

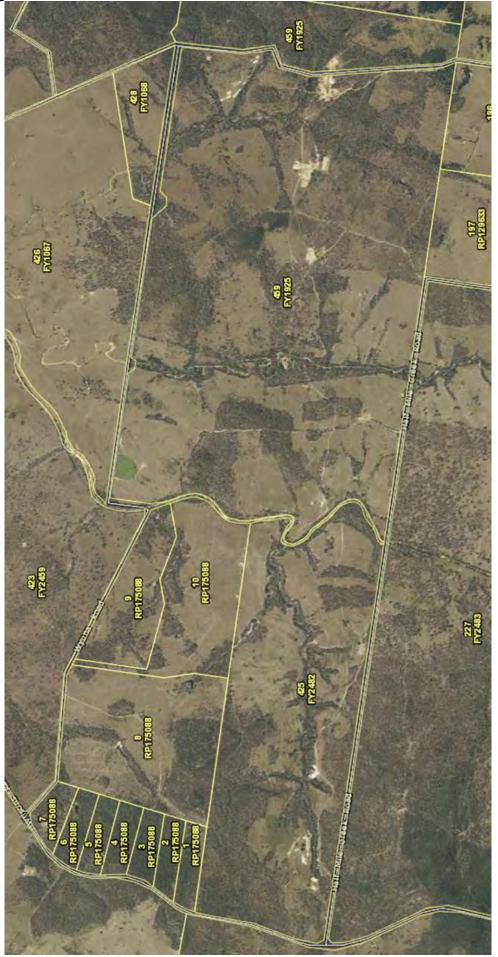
ADVICE

- ADV1. Section 341(1)(b) of the *Sustainable Planning Act 2009* provides that, if this approval is not acted upon within the period of six (6) years the approval will lapse.
- ADV2. This development approval does not authorise any activity that may harm Aboriginal Cultural Heritage. Under the *Aboriginal Cultural Heritage Act 2003* you have a duty of care in relation to such heritage. Section 23(1) provides that "A person who carries out an activity must take all reasonable and practicable measures to ensure the activity does not harm Aboriginal Cultural Heritage." Council does not warrant that the approved development avoids affecting Aboriginal Cultural Heritage. It may therefore, be prudent for you to carry out searches, consultation, or a Cultural Heritage. The Act and the associated duty of care guidelines explain your obligations in more detail and should be consulted before proceeding. A search can be arranged by visiting and filling out the Aboriginal and Torres Strait Islander Cultural Heritage Search Request Form.
- ADV3. Attached for your information is a copy of Chapter 6 of the *Planning Act 2016* as regards Appeal Rights.
- ADV4. The applicant is advised that the extraction, other than by dredging and screening of more than 5,000 tonne of material from the subject site requires an Environmental Authority for ERA 16. The applicant is advised to contact the Department of Environment and Science to obtain the relevant authority prior to the use commencing on site.

Locality Plan



Aerial Image



PROPOSAL PLAN

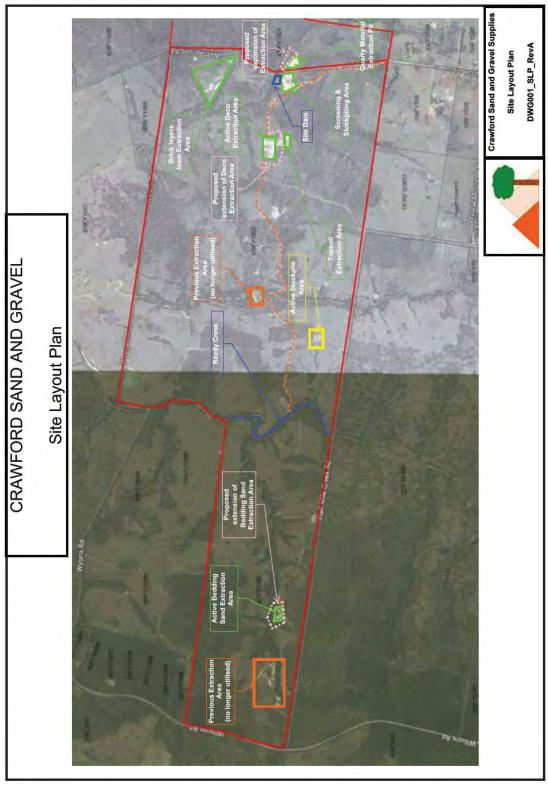


Figure 1 Source: Applicant

Financial and Resource Implications

No implication can be identified.

Link to Corporate/Operational Plan

Growth and Opportunity GO2 Balanced development that preserves and enhances our region. GO2.1 Implement Council's planning scheme to support sustainable development of business, industry and community liveability

Communication/Consultation (Internal/External)

Refer to Section 3.0 of this report.

Legal Implications (Statutory Basis, Legal Risks)

No implication can be identified.

Policy/Local Law/Delegation Implications

No implication can be identified.

Asset Management Implications

No implication can be identified.

Report

The applicant seeks approval for a Material Change of Use – Development Permit to conduct an Extractive Industry between 5,000 tonne/year up to 100,000 tonne/year.

APPLICATION SUMMARY	APPLICATION SUMMARY	
Applicant:	CRAWFORD SAND AND GRAVEL SUPPLY KEITH AND LINDA CRAWFORD	
Proposal:	EXTRACTIVE INDUSTRY	
Properly Made Date:	12 APRIL 2017	
Level of Assessment	IMPACT ASSESSABLE	
Number of Submissions:	NIL	
State Referral Agencies:	SARA – 19 MARCH 2018 (ATTACHMENT A)	
Referred Internal Specialists:	DEVELOPMENT ENGINEER (REFER TO CONSULTATION)	
Infrastructure Charges:	N/A	

PROPOSED DEVELOPMENT	
Proposed Development:	EXTRACTIVE INDUSTRY (UP TO 100,000 TONNE/YEAR) ERA 16(2) EXTRACTING, OTHER THAN BY DREDGING, IN A YEAR, THE FOLLOWING QUANTITY OF MATERIAL – (A) 5,000 TONNE TO 100,000 TONNE
Variations Sought:	N/A
Gross Floor Area:	N/A
Impervious Area:	N/A

Site Cover:	REFER TO SITE LAYOUT PLAN DWG001_SLP_REVA
Car Parking Spaces:	NONE PROPOSED
Service Vehicle Provision:	NOT ADDRESSED
Hours of Operation:	6AM TO 6PM MONDAY TO FRIDAY 6AM TO 1PM SATURDAY
	NO WORKS ON SUNDAYS OR PUBLIC HOLIDAYS
Decision Making Period Ends:	4 JANUARY 2019

The following table describes site details and key development parameters for the proposal:

SITE DETAILS	
Street Address:	1304 WATTLEGROVE ROAD & HALF MILE CREEK ROAD
RP Description:	LOT 459 ON FY1925 & LOT 425 ON FY2482
Land Area:	LOT 459 – 1,081.30 & 138.69HA LOT 425 – 472.62HA
Existing Use of Land:	EXTRACTIVE INDUSTRY AND CATTLE GRAZING
Road Frontage:	ACCESS TO THE QUARRY ENTRANCE VIA WATTLEGROVE ROAD
Road Network Usage:	WATTLGROVE ROAD, LEFT INTO MINMORE ROAD, MINMORE ROAD TO DEEP CREEK ROAD, LEFT INTO DEEP CREEK ROAD TO RIVER ROAD THROUGH TO THE BUNYA HIGHWAY. RETURN TRIP USING SAME ROAD CONFIGURATION.
Significant Site Features:	GENERAL PROPERTY HAS BEEN LARGELY DISTURBED BY EXTRACTIVE AND SCREENING ACTIVITIES FOR THE LAST THREE DECADES
Surrounding Land Uses:	RURAL ACTIVITIES SURROUNDING
PLANNING SCHEME SITE DETAIL	S
Planning Scheme:	KINGAROY SHIRE IPA PLANNING SCHEME
Zone:	RURAL
PLU:	NIL
Overlays:	2B - NATURAL HAZARD RISK MANAGEMENT AREAS 2C - ENVIRONMENTAL MANAGEMENT AREAS 2D - ECONOMIC RESOURCES
Applicable Codes	RURAL CODE, EXTRACTIVE INDUSTRY AND BORROW PIT CODE AND NATURAL FEATURES AND RESOURCES OVERLAY CODE.

Background / Site History

APPLICATION NO.	DECISION AND DATE
IR1163983	Negotiated Decision Notice dated 17 May 2013 references extracted material from watercourse (Boyne River) to be screened at a different location ie. Lot 459 on FY1925. Extractive Industry to extract up to a maximum of 10,000 tonnes of material per annum from Lot 39 on BO150.
IR193626	Application for Riverbed Bed Extraction and Screening at Lot 459 on FY1925 and Lot 425 on FY2482 received 29

Extractive operations described the sequence of activities or events involving winning the rock and other materials from the ground and transporting it from the site and for sale. Extractive operations at the site are undertaken using proven extraction techniques.

Operations will comprise of the following basic elements:

- Progressive removal vegetation as required stripping of topsoil. Topsoil will be used for rehabilitation and general site civil works;
- Stripping of weathered rock (overburden) by dozer to reveal harder, fresher and competent gravel;
- Winning (or ripping) the harder, fresher and competent gravel resource by bulldozer to further fragment the material. Extraction takes place sequentially both laterally and vertically resulting in the development of an open cut pit;
- Blasting activities utilised where material hardness is in excess and machines cannot remove material;
- Screening of extracted material via on site screening processes; and
- Stockpiling the material sale.

Access and haulage routes are designated by the applicant and conditioned as part of the approval. No additional access or haulage routes are proposed with the increase in extractive quantities.

Hours of operation are limited to 6am to 6pm Monday to Friday, 6am to 1pm on Saturday. No works are anticipated on Sundays or Public Holidays.

1.0 STATUTORY REQUIREMENTS

Kingaroy Shire IPA Planning Scheme

The overall outcomes for the Rural Locality is to locate development comprising predominantly rural and non-urban uses supported by rural industries and provided with utility services reasonably expected to service or locate in a rural area.

An extractive industry of this size is suited to a larger parcel of land with safe access to local roads (refer to Traffic Impact Assessment Report Revision A).

The proposed development generally complies with the Desired Environmental Outcomes contained within the Kingaroy Shire IPA Planning Scheme namely:

- Protects economic values of extractive and mineral resources;
- Provides economic benefit, thus fulfilling local demand;
- Protects the environmental values of the Shire through the Department of State Development, Manufacturing, Infrastructure and Planning (DSDMIP) Concurrence Agency Conditions and Department of Natural Resources, Mines and Energy (DNRME).

The size of the subject site and location of the proposed extraction and stockpiling areas are at a sufficient distance to property boundaries.

Non-Compliance of the Codes are addressed below:-

Rural Locality Code

The proposed development generally complies with the requirements of the Rural Locality Code and represents an extension to an existing land use. Suitable conditions will be imposed to ensure

minimal impacts on adjoining properties and allow for future agricultural land activities to occur once pits have been exhausted and rehabilitated in accordance with ERA conditions and Site Management Plan.

Natural Features and Resources Overlay Code

The proposed development generally complies with the requirements of the Natural Features and Resources Overlay Code and allows for the protection of significant vegetation and natural features whilst allowing for the availability of resources without long term environmental impacts through on-site operations and environmental management (refer to Site Based Management Plan Revision B).

Extractive Industry and Borrow Pit Code

Overall Outcomes

The proposed development addresses the character, water and environmental issues in the submitted Site Management Plan and Traffic Management Plan and will be conditioned in accordance with the submitted report.

It is noted that a dwelling house is within 30m and adjacent to Minmore Road. Due to the increased volume of trucks on Minmore Road it would be appropriate to condition a sealed section of this road in front of the dwelling to reduce the amount of dust generated as a result of the increased truck volume to and from the site (refer to Condition Road Upgrade ENG11 triggers). This condition will address the expectations of the Code which includes amenity, safety and the lifestyle of communities within close proximity to the site from adverse effects.

<u>Probable Solutions S1.1, S1.2, S1.3</u> – based on the prepared site layout, proposed extraction activities including stockpiling at located in excess of the required minimum setbacks of the code. The extractive industries are not visible by adjacent properties.

<u>Probable Solutions S2.1 and S2.2</u> – hours of operation will be conditioned in accordance with the Planning Scheme.

"Blasting operations are limited to the hours of 9am to 5pm Monday to Friday. Other operations including haulage, are limited to the hours of: (1) 6am to 6pm, Monday to Friday and 8am to 1pm on Saturdays. No operations are conducted on Sundays or public holidays".

Given the location of dwelling houses adjacent to the nominated haul route, the increased volume of trucks may trigger a greater impact than that of an extractive industry located in a relatively isolated area. The hours of operation should reflect those stated in the Planning Scheme to minimise the negative impact/s to the surrounding sensitive receptors.

<u>Probable Solutions S3.1 and S3.2, S4.1 and S4.2</u> – operational aspects in relation to land and water resource management have been identified and addressed within the Site Management Plan and will be imposed as part of the conditions of approval.

<u>Flooding</u>

The subject property is affected by the State Government Indicative Interim Floodplain Assessment Overlay. As shown in the image below the primary extraction area is outside of the Indicative floodplain. The Site Based Management Plan submitted by the applicant identified key mitigation measures to be implemented to minimise impacts to soil and water quality during site operations. Part of the mitigation measures include *"surface water diversion systems and erosion control measure may be in place during all site activities that are directly adjacent to waterways and drainage lines, until such time as the relevant area has been fully reinstated and/or rehabilitated".*



Figure 2 Source: Applicant

Wide Bay Burnett Regional Plan

The proposal is broadly consistent with the provisions of the regional plan for development in nonurban areas and does not compromise the future use of the land for rural and/or agricultural purposes.

Site Access and Traffic

As stated in the Site Details table the applicant will utilise the haulage route for extracted material via Wattlegrove Road – Minmore Road – Deep Creek – River Road to Bunya Highway.

Contributions / Charges

The subject site is not located within a rural area not serviced by reticulated sewer and water under Infrastructure Charges Resolution.

2.0 PUBLIC NOTIFICATION

The proposed development was publicly notified for a period of 16 days between 12 October 2018 to 5 November 2018.

No submissions were received by Council during the public notification period.

3.0 CONSULTATION

a) Council's Development Engineer

Council's Development Engineer applied conditions relating to works, stormwater management, haul route, road upgrades, signage and erosion control as a result of the haulage rooted associated with the extractive industry.

b) Department of State Development, Infrastructure, Manufacturing and Planning

The development application was referred to DSDMIP as a concurrence agency under the provisions of the Sustainable Planning Regulation 2009.

Referral Trigger – Schedule 7, Table 3, Item 2 (Development impacting on State Transport Infrastructure).

Conditions were provided by DSDMIP to be included to the development approval (refer Attachment A).

Extracting, other than by dredging, in a year, between 5,00 tonne up to 100,000 tonne of material in a year requires an environmental authority for ERA 16 under the Environmental protection Regulation, 2008. This ERA application is not listed as a concurrence ERA and no referral was triggered as part of the application assessment process. The applicant is required to obtain the ERA approval prior to the extracting activities exceeding 5,000 tonne per year.

4.0 CONCLUSION

The proposed development is appropriate given the existing land use, combined lot size of 1,585ha, rural zoning of the property and approximate location 13km west of Kingaroy.

Assessment against the Rural Locality Code, Natural Features and Resources Overlay Code and Extractive Industry and Borrow Pit Code results in general compliance with key Desired Environmental Outcomes and Specific Outcomes of the stated Codes.

It is recommended that Council issue a Development Permit for Material Change of Use (Extractive Industry >100,000 tonne) pursuant to Section 324 of the *Sustainable Planning Act 2009* and subject to reasonable and relevant conditions.

ATTACHMENT A - CONCURRENCE AGENCY CONDITIONS



Department of State Development, Manufacturing, Infrastructure and Planning

Our reference: Your reference: SDA-0218-041529 MCUI2017/0003 SD:LA

19 March 2018

The Chief Executive Officer South Burnett Regional Council PO Box 336 KINGAROY QLD 4610 info@southburnett.qld.gov.au

Attention: Ms Sam Dunstan

Dear Ms Dunstan

Concurrence agency response—with conditions Half Mile Creek Road, GORDONBROOK (Lot 459 on FY1925 & Lot 425 on FY2482) (Given under Section 285 of the Sustainable Planning Act 2009)

The referral agency material for the development application described below was received by the State Assessment and Referral Agency (SARA), administered by the Department of State Development, Manufacturing, Infrastructure and Planning under Section 272 of the Sustainable Planning Act 2009 on 15 February 2018.

Applicant details		
Applicant name:	Crawford's Sand and Gravel Supply	
Applicant contact details:	953 Kingaroy Burrandowan Road	
	KINGAROY QLD 4610 crawfordssand@gmail.com	
Site details		
Street address:	Half Mile Creek Road, GORDONBROOK	
Lot on plan:	Lot 459 on FY1925 and Lot 425 on FY2482	
Local government area:	South Burnett Regional Council	

Application details

Page 1

Wide Bay – Burnett Region PO Box 979 Bundaberg Queensland 4670 Australia Telephone (07) 431 5514 Website www.dsdmip.qld.gov.au

Proposed development:

Development Permit for Material Change of Use (Extractive Industry up to 100,000 tonnes per annum)

Aspects of development and type of approval being sought

Nature of	Approval	Brief Proposal of	Level of
Development	Type	Description	Assessment
Material Change of	Development	Extractive Industry (up to	Impact
Use	Permit	100,000 tonnes per annum)	Assessment

Referral triggers

The development application was referred to the department under the following provisions of the Sustainable Planning Regulation 2009:

Referral triggers Schedule 7, Table 3, Item 2 (Development impacting on State transport infrastructure)

Conditions

Under Section 287(1)(a) of the Sustainable Planning Act 2009, the conditions set out in Attachment 1 must be attached to any development approval.

Reasons for decision to impose conditions

Under Section 289(1) of the Sustainable Planning Act 2009, the department must set out the reasons for the decision to impose conditions. These reasons are set out in Attachment 2.

Approved plans and specifications

The department requires that the following plans and specifications set out below must be attached to any development approval.

Drawing/Report Title	Prepared by	Date	Reference no.	Version/Iss ue
Aspect of development Extractive Industry (up			I Change of Use	-
Site Layout Plan	Crawford's Sand & Gravel	1	Drawing No. DWG001_SP L_RevA	Revision A
Planning & Environmental Assessment Report	Crawford's Sand & Gravel	3 November 2017	-	Revision C
Traffic Impact Report	One Eng	10 August 2017		Version 1.2

A copy of this response has been sent to the applicant for their information.

Department of State Development, Manufacturing, Infrastructure and Planning

For further information, please contact Peter Mulcahy, Principal Planning Officer, SARA Wide Bay Burnett on (07) 4331 5614, or email WBBSARA@dilgp.qld.gov.au who will be pleased to assist.

Yours sincerely

M

Luke Lankowski Manager, Planning

cc: Crawford's Sand and Gravel Supply 953 Kingaroy Burrandowan Road KINGAROY QLD 4610 crawfordssand@gmail.com

> Department of Transport and Main Roads Wide.Bay.Burnett.IDAS@tmr.qld.gov.au

enc: Attachment 1—Conditions to be imposed Attachment 2—Reasons for decision to impose conditions Attachment 3—Approved plans and specifications

Department of State Development, Manufacturing, Infrastructure and Planning

Our reference:	SDA-0218-041529
Your reference:	MCUI2017/0003 SD:LA

Attachment 1-Conditions to be imposed

No.	Conditions	Condition timing
Devek annun	opment Permit for Material Change of Use – Extractive Industry (up to))	100,000 tonnes per
chief Trans develo	ule 7, Table 3, Item 2—Pursuant to Section 255D of the Sustainable executive administering the Act nominates the Director-General port and Main Roads (TMR) to be the assessing authority for the dev pment approval relates for the administration and enforcement of an ng conditions:	of the Department of elopment to which this
In acc	ordance with the approved plan	
1.	The development must be carried out generally in accordance with the following: • Site Layout Plan prepared by Crawford Sand and Gravel, Drawing No. DWG001_SLP_RevA.	Prior to the commencement of use and to be maintained at all times.
In acc	ordance with the submitted report	
2.	 The development must be generally in accordance with the <i>Planning & Environmental Assessment Report</i> prepared by Crawford Sand and Gravel, Revision C dated 3 November 2017, in particular Section 1.3 whereby: Annual extraction operations are limited to no more than 100,000 tonnes per annum. 	Prior to the commencement of use and to be maintained at all times.
Haula	ge on State-controlled roads	
3.	For access between the subject land (Lot 425 on FY2482 and Lot 459 on FY1925) and the state-controlled road network, vehicles associated with the proposed development must only use the haulage route, shown in red on Appendix A of the <i>Traffic Impact Report</i> prepared by One Eng, Revision 1.2 dated 10 August 2017 and amended in red by the Department of Transport and Main Roads on 12 March 2018 as the haulage route.	At all times.

Department of State Development, Manufacturing, Infrastructure and Planning

Our reference: Your reference: SDA-0218-041529 MCUI2017/0003 SD:LA SDA-0218-041529

Attachment 2-Reasons for decision to impose conditions

The reasons for this decision are:

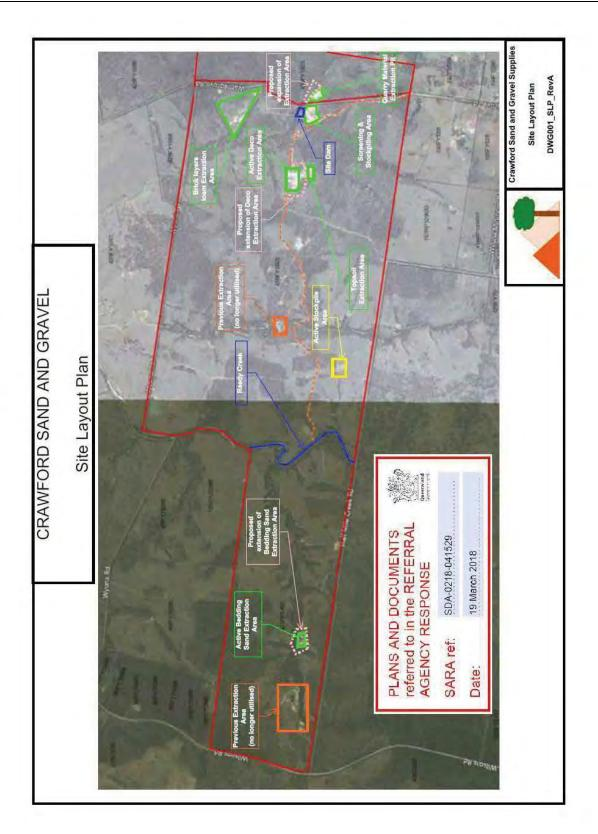
- To ensure the development is carried out generally in accordance with the plan of development submitted with the application.
- To ensure the development is carried out in accordance with the maximum extraction output of 100,000 tonnes per annum.
- To ensure the development does not compromise the safe and efficient management or operation of state-controlled roads.


Department of State Development, Manufacturing, Infrastructure and Planning

Our reference: Your reference: SDA-0218-041529 MCUI2017/0003 SD:LA

Attachment 3—Approved Plans and Specifications

Department of State Development, Manufacturing, Infrastructure and Planning





Appendix A – Traffic Distribution

8.2.2 P&LM - 2529551 - Requesting a Negotiated Decision - Material Change of Use for Extractive Industry & Environmentally Relevant Activities at 1551 Manar Road Boondooma - Lot 7 BO179 - MCUI2016/0009

Document Information

ECM ID 2529551 / MCUI2016/0009

Author Planning Officer

Endorsed

By Manager Planning & Land Management General Manager Corporate Services

Date 26 November 2018

Précis

Requesting a Negotiated Decision - Material Change of Use for Extractive Industry & Environmentally Relevant Activities at 1551 Manar Road Boondooma - Lot 7 BO179 - MCUI2016/0009

Summary

- Applicant submitted representations on 9 August 2018 requesting a Negotiated Decision Notice in relation to the Development Permit for a Material Change of Use Extractive Industry & ERAs under the appeal provisions of the *Sustainable Planning Act 2009*
- Original application was lodged on 28 November 2016 and approved at the General Meeting held on Wednesday 13 June 2018 with a Decision Notice forwarded to the applicant on Friday 15 June 2018;
- Six (6) submissions were received in objection to the original development application;
- Representations include (Refer to Attachment A):
 - Condition MCU 6 (Keeping of Records), applicant requested deletion of this condition as ENG 23 also requires record-keeping;
 - Condition ENG23 (Road Upgrading), applicant request this condition is retained and Council recommend minor amendments to the wording to reflect the amended road upgrading as required under the amended ENG 24;
 - Condition ENG7 and Advice ADV4 (Maintenance), applicant requested this condition is deleted as the bond can be dealt with as a condition of Operational Works approval and the special rating referred to in ADV4 is considered sufficient to ensure Manar Road is maintained;
 - Condition ENG24 (Road Upgrading), applicant suggested alternative trigger levels of requiring road upgrades to Manar Road;
 - Condition ENG25 (Traffic Management) and Advice 1, applicant requested alternative issues to be addressed in the required Traffic Management Plan to reflect amended condition ENG24; and
 - Applicant requested a six (6) year currency period under section 341(1)(b) of the *Sustainable Planning Act 2009* and reference to appeal rights under Chapter 6 of the *Planning Act 2016*.
- It is recommended that Council amend conditions as outlined in the Officer's Recommendation below.

Officer's Recommendation

A. That Council *approve* amendments to the following conditions of the Material Change of Use (deleted text in strikethrough and new text in bold):

<u>General</u>

- GEN1. The subject site is to be developed generally in accordance with the plans and information submitted with the application unless otherwise amended by the following conditions:
 - Plans
 - Drawing Number 1677.023 Revision N/A, Title Overall Site Layout Plan;
 - Drawing Number 1677.024 Revision 3, Title Conceptual Longer Term Layout Plan;
 - Drawing Number 1677.026 Revision 2, Title Conceptual Short Term Layout Plan.

Associated Reports

- Boondooma Quarry Environmental Assessment Report Prepared for: Sabre Resources Pty Ltd, Date: October 2016, Reference: 1677.620.001
- Boondooma Quarry Environmental Management Plan Prepared for: Sabre Resources Pty Ltd, Date: October 2016, Reference:1677.610.002
- Bushfire hazard assessment and management plan prepared for Sabre Resource Industries. Date 29 March 2017.

A full set of the approved plans and supporting documentation must be held on-site and available for inspection for the duration of the construction phase.

The development must implement the recommendations outlined in the above reports prior to the commencement of the use.

- GEN2. The applicant is required to maintain the site in a clean and orderly state at all times.
- GEN3. Dust prevention measures are to be undertaken to ensure that dust does not cause a nuisance to occupiers of adjacent premises during extraction operations.
- GEN4. All works, including the repair or relocation of services (Telstra, lighting) is to be completed at no cost to Council.

Hours of Operation

MCU1. Unless otherwise approved by Council, the activities associated with the use including haulage must only be conducted between 6am and 6pm Monday to Friday and 8am to 1pm Saturday.

The use is not to operate on Sundays or Public Holidays.

Blasting

MCU2. All blasting activities must be limited between the hours of 9am and 5pm Monday to Friday.

Waste Storage

MCU3. Provision must be made for the storage and removal of refuse in accordance with the *Environmental Protection (Waste Management) Regulation 2000.*

Washing and Maintenance Areas

MCU4. Any areas used for maintenance and washing down of plant, equipment and vehicles are to be roofed, sealed and bunded, draining to a sump for first flush holding (including collection of oils and greases from vehicle servicing) to remove suspended

sediment and neutralise contaminants, prior to discharge of treated waters to settlement ponds.

Notice of Intention to Commence

MCU5. Prior to commencement of the use on the site, written notice must be given to Council that the use (development and/or works) fully complies with Council's Decision Notice issued in respect to this development.

Keeping of Records

MCU6. The operator must maintain records that document the total tonnage of material transported from the site each calendar year, starting the day this development approval takes effect. Within ten (10) business days following the end of the calendar year, a yearly report must be provided to Council, including the receipts from the weighbridge, which shows the total tonnage of material transported from the site for the previous calendar year.

Amenity – Dampening of Grills or Metal Plates

MCU7. All metal grilles, metal plates or similar subject to vehicular traffic must be acoustically damped to prevent environmental nuisance and maintained at all times.

Amenity - Service Equipment

MCU8. All service equipment, including air conditioning units, waste disposal units (bins(and lighting must be located so as not to cause a nuisance to the occupants of adjoining and neighbouring premises.

All mechanical plant m	ust comply with the	noise criteria below:
------------------------	---------------------	-----------------------

Period	Time	Maximum noise limits at noise sensitive receiver (measured as LA90)
Day	7am – 6pm	51dB(A) + 5dB(A) = 56dB(A)
Evening	6pm – 10pm	46dB(A) + 5dB(A) = 51dB(A)
Night	10pm – 7am	42dB(A) + 5dB(A) = 45dB(A)

Amenity – Lighting

MCU9. Design all external lighting in accordance with AS4282-1997 "Control of the Obtrusive Effects of Outdoor Lighting".

Amenity – Dust Suppression

MCU10. Transportation (both internal and external to the site) and processing of raw materials on site shall not create a dust nuisance to surrounding premises. Install and maintain adequate dust suppression measures at all times and monitoring to control dust nuisance from the quarry, stockpiling and raw material processing, haul routes and access ways.

Engineering Works

- ENG1. Submit to Council, an Operational Work application for all civil works including roadworks.
- ENG2. Complete all works approved and works required by conditions of this development approval and/or any related approvals at no cost to Council, prior to commencement of the use unless stated otherwise.
- ENG3. Undertake Engineering designs and construction in accordance with the Planning Scheme, Austroads Standards, Council Standards and relevant Australian Standards.

- ENG4. Be responsible for the full cost of any alterations necessary to electricity, telephone, or other public utility installations resulting from the development or from road and drainage works required in connection with the development.
- ENG5. Submit to Council, certification from a Registered Professional Engineer of Queensland (RPEQ-Civil) that all works authorised by this development approval and any related approval issued by Council have been designed and constructed in accordance with the requirements of the development approval:
 - a. submit a Design Certificate with an application for Operational Work; and
 - b. submit a Construction Supervision Certificate at completion of the approved works and/or prior to Council's acceptance of the works on-maintenance.

<u>Maintenance</u>

- ENG6. Maintain all works that will become Council infrastructure for a period of 12 months (maintenance period) from the date of on-maintenance. Any defective works must be rectified within the maintenance period.
- ENG7. Provide Council with a maintenance bond in an acceptable form equal to 5% of the value of Council's infrastructure prior to commencement of the maintenance period.

Location, protection and repair of damage to Council and public utility services infrastructure and assets

- ENG8. Be responsible for the location and protection of any Council and public utility services infrastructure and assets that may be impacted on during construction of the development.
- ENG9. Repair all damages incurred to Council and public utility services infrastructure and assets, as a result of the proposed development immediately should hazards exist for public health and safety or vehicular safety. Otherwise, repair all damages immediately upon completion of works associated with the development

Stormwater Management

- ENG10. Provide stormwater management generally in accordance with the Environmental Management Plan prepared by Groundworks plus, Revision, dated October 2016, except as altered by conditions of this development approval.
- ENG11. Design and construct stormwater drainage to ensure that the development will achieve "no worsening" as described in the Queensland Urban Drainage Manual (QUDM) to all downstream properties including road reserves and the like for design storms of ARI 2, ARI 5, ARI 10, ARI 20, ARI 50 and ARI 100.
- ENG12. Provide overland flow paths that do not alter the characteristics of existing overland flows on other properties or that create an increase in flood damage on other properties.
- ENG13. Ensure that adjoining properties and roadways are protected from ponding or nuisance from stormwater as a result of any site works undertaken as part of the proposed development.

Lawful point of discharge

ENG14. Discharge all minor storm flows that fall or pass onto the site to the lawful point of discharge in accordance with the Queensland Urban Drainage Manual (QUDM).

Water Supply

ENG15. Provide a potable water supply, sufficient to meet the demands of the development.

<u>On-site Sewerage</u>

ENG16. Connect the development to an on-site effluent disposal system, in accordance with Schedule 1, Division 4: Standards for Sewerage Supply, Section 4.2; Standards for Onsite Sewerage, AS1547 and the Queensland Plumbing and Waste Water Code, or provide temporary facilities to be periodically pumped out by a licensed waste operator.

Hazardous chemical & fuel storage

- ENG17. Ensure that all hazardous chemicals are stored and handled in accordance to the Work Health and Safety Act 2011
- ENG18. Diesel is to be stored and handled in accordance with Australian Standard1940-2004 The storage and handling of flammable and combustible liquids.

Parking and access - general

ENG19. Provide a minimum of two car parking spaces.

ENG20. Maintain dust suppression treatment to all internal roadways, and vehicle manoeuvring areas ensuring not to have an adverse impact on adjoining properties.

Haul Route

ENG21. The approved haul route (Council roads) is from the quarry access along Manar Road to the Mundubbera-Durong Rd.

No other roads shall be used except for local deliveries.

Vehicle access - turnout

ENG22. Design and construct a vehicle turnout in accordance with Council's Standard Drawing No. 49 Rev B.

Road Upgrading

- ENG23. Provide Council with a statement of the weighbridge data for the number of trucks exiting the site and material tonnage transported from the site at six (6) monthly intervals, for the previous six (6) monthly period. Data for the number of trucks is to be broken down into weekly periods. Such data is to be provided within 20 business days from the 30 June (end of financial year) and each period thereafter. Once the works to Manar Road and the associated maintenance period is over, such reporting is to be reduced to twelve (12) monthly reporting.
- ENG24. The applicant shall undertake the upgrades described below (where applicable) on approved haul routes to South Burnett Regional Council standards, for the relevant trigger levels shown below:

Trigger: Works to be completed prior to the commencement of the use.

Summary of Works Required:

- a) Existing grids shall be upgraded to a minimum width of 8 metres.
- b) Signage shall be installed at each one lane creek crossings to control two-way movement.
- c) Signage shall be installed at the site entry and within 100m either side of the site entry to advise that "quarry trucks turn ahead".
- d) Signage shall be installed at the intersection of Manar Road and Mundubbera-Durong Road to advise that "quarry trucks use this road".
- e) Haul Route -The existing formation and pavement shall be shaped and gravel added, where necessary, to provide an all-weather 4 metre wide (minimum) gravel pavement on a 6 metre formation;
- f) The pavement shall be upgraded to have a minimum gravel depth of 125mm, comprising Type 3.4 material.

Trigger: Haulage of material in between 20,001 - 100,000 tonnes per annum of material averaged over any 2 consecutive annual periods, with the maximum amount of material to be hauled in any single 12 month period to be 150,000t.

Summary of Works Required:

- a) Haul Route The pavement shall be upgraded to provide a 6 metre wide gravelled pavement on an 8 metre formation
- b) Provide a gravel re-sheet to the road to bring the pavement depth up to a minimum 200mm, comprising Type 3.4 material.
- c) Existing floodways shall be upgraded to a minimum width of 8 metres, in accordance with SBRC Standards, and provide signage in accordance with relevant requirements.

A staging/implementation plan shall be prepared and approved by Council to stage and prioritise the works identified in (a) and (b)

Timing: Once the trigger level has been exceeded

<u>Trigger</u>: Haulage of material over 100,000 tonnes per annum of material averaged over any 2 consecutive annual periods, with the maximum amount of material to be hauled in any single 12 month period to be 150,000t.

Summary of Works Required:

- a) Haul Route Provide a 7 metre wide gravelled pavement on an 8 metre formation;
- b) Provide a bitumen sealed gravel pavement comprising a minimum 100mm Type 3.2 base, and 200mm Type 3.4 subbase, with 2 coat bitumen seal.
- c) Upgrades to the road alignment shall be made where required, in accordance with South Burnett Regional Council standards.

A staging/implementation plan shall be prepared and approved by Council to stage and prioritise the works identified in (a), (b) and (c)

Timing: Once the trigger level has been exceeded

The applicant shall undertake the upgrades described below (where applicable and as a direct result of the operation) on the approved haul route to South Burnett Regional Council standards, for the relevant trigger levels shown below:

- (1) Roadworks to be undertaken prior to commencement of the use;
 - (a) All works identified in the "Draft identified locations for works" prepared by Traffic and Transport Plus and received by Council on 11 May 2018.
 - (b) For the timber bridge at the creek crossing at ~Ch 2520, carry out widening, clearing, signage, and provide a layby location, to ensure adequate sight distance is available, and that safe two-way traffic operation is achieved.
 - (c) An initial grading of the haul route shall be carried out, and then annually, or at such intervals necessary to ensure damage to the pavement surface (as a result of the operation) is appropriately managed. Gravel patching (initial and periodic) of the existing road pavement may be required to be carried out by the quarry operator, and the locations to be patched shall be determined in collaboration with Council. Rectification of damage also applies to the concrete floodways and creek crossings.

- (2) Roadworks required prior to extraction of over 100,000 tonnes per annum averaged over 3 consecutive annual periods (Maximum of 150,000 tonnes in any 1 year, or 300 truckloads in any one calendar week occurring for 3 consecutive years, or 450 truckloads in any one calendar week;
 - (a) Haul Route a 4.0 wide pavement on a 6.0m formation, and a gravel re-sheet shall be provided in critical locations as agreed with Council.
 - (b) The pavement re-sheet shall have a minimum gravel depth of 150mm, comprising Type 3.4 material.
 - (c) Grading of the Haul Route shall occur annually, or at such intervals necessary to ensure damage to the pavement surface (as a result of the operation) is appropriately managed. Gravel shall be added as required to ensure that the gravel depth is maintained at a depth of 150mm. Rectification of damage also applies to the concrete floodways and creek crossings.

A staging/implementation plan shall be prepared and approved by Council to stage and prioritise the works identified for this trigger.

- (3) Roadworks required prior to extraction of over 350,000 tonnes per annum averaged over 3 consecutive annual periods (Maximum of 500,000 tonnes in any 1 year), or 1,050 truckloads in any one calendar week occurring for 3 consecutive years, or 1,500 truckloads in any one calendar week;
 - (a) Haul Route The existing formation and pavement shall be shaped and re-sheeted with gravel added, where necessary, to provide an allweather 6 metre wide (minimum) gravel pavement on a 7 metre (minimum) formation (with the exception of the one lane, two-way, creek crossings).
 - (b) Existing floodways shall be upgraded to a minimum width of 8 metres, in accordance with SBRC Standards, and provide signage in accordance with relevant requirements.
 - (c) The pavement shall have a minimum gravel depth of 150mm, comprising Type 3.4 material.

Grading of the Haul Route shall occur annually, or at such intervals necessary to ensure damage to the pavement surface (as a result of the operation) is appropriately managed. Gravel shall be added as required to ensure that the gravel depth is maintained at a depth of 150mm.

A staging/implementation plan shall be prepared and approved by Council to stage and prioritise the works identified for this trigger.

- (4) Roadworks required prior to the extraction of over 500,000 tonnes in any 1 year, or greater than 1,500 truckloads in any one calendar week;
 - (a) Provide a bitumen sealed gravel pavement comprising a minimum 100mm Type 3.2 base, and 150mm Type 3.4 subbase, with 2 coast bitumen seal, to a schedule as agreed with Council.

A staging/implementation plan shall be prepared and approved by Council to stage and prioritise the works identified for this trigger.

Traffic Management

ENG25. Each extraction campaign to be managed through implementation of a A traffic management plan (TMP) for the site, commensurate with the risks and campaign intensity, including but not limited to: shall be prepared for the management of quarry traffic on Council's haul route. At a minimum the TMP shall address:

- traffic management commensurate to risk, considering the volume of haulage
- reduced road speed limits;
- establishing establishment strict of speed and signage sign conditions; along the haulage route to facilitate contraflow at narrow sections of road;
- climatic (wet weather) protocols;
- extraction during 'dry' weather only;
- route assessment and maintenance;
- establishment of a driver code of conduct.
- implementing strict in-vehicle management to allow monitoring during haulage periods;

<u>Advice</u>: An Operational Work application for roadworks is required for each trigger level. A maintenance period of 1 year will apply to each Operational Work approval, and the applicant operator will be required to maintain the road for this period. For ongoing maintenance the operators attention is drawn to Advice Note ADV4.

It is noted that the requirement for maintenance, after the 1 year maintenance period, on the section of roadworks to be constructed under this approval is not addressed under the conditions forming part of this approval.

Roadworks - signage

ENG26. Advisory, warning, and regulatory signage shall be designed and installed in accordance with the requirements of the *Manual of Uniform Traffic Control Devices*. As a minimum, warning sign W5-22, and curve warning signs shall be erected as necessary.

B-Double route

ENG27. The section of Manar Road between the Mundubbera-Durong Road and the site entrance to the property is not currently an approved B-Double Route, hence B-Doubles are not permitted on Manar Road.

Erosion and sediment control - general

- ENG28. Ensure that all reasonable actions are taken to prevent sediment or sediment laden water from being transported to adjoining properties, roads and/or stormwater drainage systems.
- ENG29. Remove and clean-up sediment or other pollutants in the event that sediment or other pollutants are tracked/released onto adjoining streets or stormwater systems, at no cost to Council.
- <u>Advice</u>
- ADV1. Section 341(1)(a) (b) of the Sustainable Planning Act 2009 provides that, if this approval is not acted upon within the period of four (4) six (6) years the approval will lapse. Note that in accordance with section 341(7) a related approval may extend the relevant (currency) period.
- ADV2. This development approval does not authorise any activity that may harm Aboriginal Cultural Heritage. Under the *Aboriginal Cultural Heritage Act 2003* you have a duty of care in relation to such heritage. Section 23(1) provides that "A person who carries out an activity must take all reasonable and practicable measures to ensure the activity does not harm Aboriginal Cultural Heritage." Council does not warrant that the approved development avoids affecting Aboriginal Cultural Heritage. It may therefore, be prudent for you to carry out searches, consultation, or a Cultural Heritage. The Act and the associated duty of care guidelines explain your obligations in more detail and should be consulted before proceeding.

- ADV3. Attached for your information is a copy of Division 8 of the Sustainable Planning Act 2009 as regards Rights of Appeal. With respect to Appeal Rights of Applicants, the following is drawn to your attention
 - a) the applicant's Appeal Period commences upon receipt of this advice and expires twenty (20) business days thereafter.
 - b) should the applicant notify the Assessment Manager (Council) in writing of acceptance of the conditions of approval and that it is not intended to make an appeal, the Applicant's Appeal Period is at an end.

Attached for your information is a copy of Chapter 6 of the Planning Act 2016 as regards to Appeal Rights.

ADV4. Where applicable, maintenance costs of the approved haul route are recouped by the levying of an annual special rate on the land or in some circumstances, by agreement between a major road user and Council.

These approaches allow for charges to be based on actual maintenance required, rather than preliminary estimates. It also allows for an equitable apportionment of costs where there are a number of major road users on a particular section of road.

Financial and Resource Implications

No implication can be identified.

Link to Corporate/Operational Plan

Growth and Opportunity GO2 Balanced development that preserves and enhances our region. GO2.1 Implement Council's planning scheme to support sustainable development of business, industry and community liveability

Communication/Consultation (Internal/External)

Council's Development Engineer addressed the applicant's representations relating to the engineering conditions. Refer to Section 1 of this report and Council Officer Comments.

Legal Implications (Statutory Basis, Legal Risks)

No implication can be identified.

Policy/Local Law/Delegation Implications

No implication can be identified.

Asset Management Implications

No implication can be identified.

Report

SITE DETAILS	
Street Address:	1551 MANAR ROAD, BOONDOOMA
RP Description:	LOT 7 ON BO179
Applicant:	SABRE RESOURCES (C/- GROUNDWORK PLUS PTY LTD)
Land Area:	1,434HA (QUARRY FOOTPRINT APPROX 39HA)
Existing Use of Land:	RURAL / GRAZING
Road Frontage:	MANAR ROAD
Significant Site Features:	NIL
Surrounding Land Uses:	RURAL LAND USES SURROUNDING
PLANNING SCHEME SITE DETAILS	
Planning Scheme	WONDAI SHIRE IPA PLANNING SCHEME
Zone	RURAL
PLU	NIL
Overlays	NATURAL FEATURES AND RESOURCES OVERLAY CODE

APPROVED DEVELOPMENT	
Type of Approval	DEVELOPMENT PERMIT – MATERIAL CHANGE OF USE
Approved Development	EXTRACTIVE INDUSTRY
Variations Sought	N/A
Level of Assessment	IMPACT ASSESSABLE
Gross Floor Area	N/A
Impervious Area	N/A
Site Cover	QUARRY FOOTPRINT APPROXIMATELY 39HA
Car Parking Spaces	TWO (2)
Service Vehicle Provision	N/A
Submissions Received	SIX (6)

CHANGE REPRESENTATIONS	
Applicant Name	SABRE RESOURCES (C/- GROUNDWORK PLUS PTY LTD)
Type of Application	REQUEST FOR NEGOTIATED DECISION NOTICE
Appeal Period Suspended	15 JUNE 2018
Representations Received	9 AUGUST 2018

1.0 **REPRESENTATIONS**

Original Condition/s	
Keeping of Records MCU6.	The operator must maintain records that document the total tonnage of material transported from the site each calendar year, starting the day this development approval takes effect. Within ten (10) business days following the end of the calendar year, a yearly report must be provided to Council, including the receipts from the weighbridge, which shows the total tonnage of material transported from the site for the previous calendar year.
Road Upgrading ENG23.	Provide Council with a statement of the weighbridge data for the material tonnage transported from the site at six (6) monthly intervals, for the previous six (6) monthly period. Such data is to be provided within 20 business days from the 30 June (end of financial year) and each period thereafter. Once the works to Manar Road and the associated maintenance period is over, such reporting is to be reduced to twelve (12) monthly reporting.
APPLICANT'S REPRESENTATIONS	Both conditions MCU6 and ENG23 require the applicant to keep records at different times of the year. For consistency and given that ENG23 contains more elements that needs to be reported on, the applicant requested that MCU6 is deleted. Refer to Attachment A of this report.
COUNCIL OFFICER COMMENTS	It is acknowledged that there is a duplicate of conditions and it is recommended that the applicant's request to delete MCU6 and amend condition ENG23 to reflect the changes to the Road Upgrading conditions which include the number of trucks hauling material and also the material tonnage transported from the site.
AMENDED CONDITION	
Road Upgrading ENG23.	Provide Council with a statement of the weighbridge data for the number of trucks exiting the site and material tonnage transported from the site at six (6) monthly intervals, for the previous six (6) monthly period. Data for the number of trucks is to be broken down into weekly periods. Such data is to be provided within 20 business days from the 30 June (end of financial year) and each period thereafter. Once the works to Manar Road and the associated maintenance period is over, such reporting is to be reduced to twelve (12) monthly reporting.

Original Condition/s	
Maintenance ENG7.	Provide Council with a maintenance bond in an acceptable form equal to 5% of the value of Council's infrastructure prior to commencement of the maintenance period.
Advice ADV4.	Where applicable, maintenance costs of the approved haul route are recouped by the levying of an annual special rate on the land or in some circumstances, by agreement between a major road user and Council. These approaches allow for charges to be based on actual

	maintenance required, rather than preliminary estimates. It also allows for an equitable apportionment of costs where there are a number of major road users on a particular section of road.
APPLICANT'S REPRESENTATIONS	Applicant requested this condition is deleted as the bond can be dealt with as a condition of Operational Works approval and the special rating referred to in ADV4 is considered sufficient to ensure Manar Road is maintained. Refer to Attachment A of this report.
COUNCIL OFFICER COMMENTS	The request to delete ENG7 is supported as it is not required at this stage and will be subsequently conditioned in future Operational Works Development Permit.
DELETE CONDITION	Where applicable, maintenance costs of the approved haul route are recouped by the levying of an annual special rate on the land or in some circumstances, by agreement between a major road user and Council.
	These approaches allow for charges to be based on actual maintenance required, rather than preliminary estimates. It also allows for an equitable apportionment of costs where there are a number of major road users on a particular section of road.

 Road Upgrading ENG24. The applicant shall undertake the upgrades described below (where applicable) on approved haul routes to South Burnett Regional Council standards, for the relevant trigger levels shown below: <u>Trigger</u>: Works to be completed prior to the commencement of the use. Summary of Works Required: a) Existing grids shall be upgraded to a minimum width of 8 metres. b) Signage shall be installed at each one lane creek crossings to control two-way movement. c) Signage shall be installed at the site entry and within 100m either side of the site entry to advise that "quarry trucks turn ahead". d) Signage shall be installed at the intersection of Manar Road and Mundubbera-Durong Road to advise that "quarry trucks use this road". e) Haul Route -The existing formation and pavement shall be shaped and gravel added, where necessary, to provide an all-weather 4 metre wide (minimum) gravel pavement on a 6 metre formation; f) The pavement shall be upgraded to have a minimum gravel depth of 125mm, comprising Type 3.4 material. <u>Trigger</u>: Haulage of material in between 20,001 - 100,000 tonnes per annum of material averaged over any 2 consecutive annual 	Original Condition/s	
 the use. Summary of Works Required: a) Existing grids shall be upgraded to a minimum width of 8 metres. b) Signage shall be installed at each one lane creek crossings to control two-way movement. c) Signage shall be installed at the site entry and within 100m either side of the site entry to advise that "quarry trucks turn ahead". d) Signage shall be installed at the intersection of Manar Road and Mundubbera-Durong Road to advise that "quarry trucks use this road". e) Haul Route -The existing formation and pavement shall be shaped and gravel added, where necessary, to provide an all-weather 4 metre wide (minimum) gravel pavement on a 6 metre formation; f) The pavement shall be upgraded to have a minimum gravel depth of 125mm, comprising Type 3.4 material. Trigger: Haulage of material in between 20,001 - 100,000 tonnes per annum of material averaged over any 2 consecutive annual 	Road Upgrading	(where applicable) on approved haul routes to South Burnett Regional Council standards, for the relevant trigger levels shown
 a) Existing grids shall be upgraded to a minimum width of 8 metres. b) Signage shall be installed at each one lane creek crossings to control two-way movement. c) Signage shall be installed at the site entry and within 100m either side of the site entry to advise that "quarry trucks turn ahead". d) Signage shall be installed at the intersection of Manar Road and Mundubbera-Durong Road to advise that "quarry trucks use this road". e) Haul Route -The existing formation and pavement shall be shaped and gravel added, where necessary, to provide an all-weather 4 metre wide (minimum) gravel pavement on a 6 metre formation; f) The pavement shall be upgraded to have a minimum gravel depth of 125mm, comprising Type 3.4 material. Trigger: Haulage of material in between 20,001 - 100,000 tonnes per annum of material averaged over any 2 consecutive annual 		
noriode with the maximum amount of material to be bauled in		 a) Existing grids shall be upgraded to a minimum width of 8 metres. b) Signage shall be installed at each one lane creek crossings to control two-way movement. c) Signage shall be installed at the site entry and within 100m either side of the site entry to advise that "quarry trucks turn ahead". d) Signage shall be installed at the intersection of Manar Road and Mundubbera-Durong Road to advise that "quarry trucks use this road". e) Haul Route -The existing formation and pavement shall be shaped and gravel added, where necessary, to provide an all-weather 4 metre wide (minimum) gravel pavement on a 6 metre formation; f) The pavement shall be upgraded to have a minimum gravel depth of 125mm, comprising Type 3.4 material.

	 Summary of Works Required: a) Haul Route - The pavement shall be upgraded to provide a 6 metre wide gravelled pavement on an 8 metre formation b) Provide a gravel re-sheet to the road to bring the pavement depth up to a minimum 200mm, comprising Type 3.4 material. c) Existing floodways shall be upgraded to a minimum width of 8 metres, in accordance with SBRC Standards, and provide signage in accordance with relevant requirements. A staging/implementation plan shall be prepared and approved by Council to stage and prioritise the works identified in (a) and (b) Timing: Once the trigger level has been exceeded Trigger: Haulage of material over 100,000 tonnes per annum of material averaged over any 2 consecutive annual periods, with the maximum amount of material to be hauled in any single 12
	 the maximum amount of material to be hauled in any single 12 month period to be 150,000t. <u>Summary of Works Required</u>: a) Haul Route - Provide a 7 metre wide gravelled pavement on an 8 metre formation; b) Provide a bitumen sealed gravel pavement comprising a minimum 100mm Type 3.2 base, and 200mm Type 3.4 subbase, with 2 coat bitumen seal. c) Upgrades to the road alignment shall be made where required, in accordance with South Burnett Regional Council standards. A staging/implementation plan shall be prepared and approved by Council to stage and prioritise the works identified in (a), (b) and (c) <u>Timing</u>: Once the trigger level has been exceeded
APPLICANT'S REPRESENTATIONS	To address the economic viability and seasonality of the proposed quarry the applicant suggested alternative trigger levels of requiring road upgrades to Manar Road. Refer to Attachment A of this report.
COUNCIL OFFICER COMMENTS	Traditionally, trigger levels for road upgrading works are based on tonnages extracted, however as Council had some concerns about the existing width of Manar Rd, and the ability for vehicles to pass safely, a vehicle volume trigger has also been added. If either the tonnage trigger, or the volume trigger is reached, then road upgrading works are required to be implemented. Further to the changes proposed, a statement from Bryce Trevilyan (Principal Traffic Engineer – RPEQ #7745), has provided a statement confirming that in his professional opinion, that the traffic movements and proposed level of works at each of the trigger levels will provide for the safe and efficient operation of Manar Road (see below).
	"However, in my capacity as an RPEQ certified traffic

٦

	 engineer, I consider that the proposed suite of up-front ameliorative works not only significantly improves the operational performance of Manar Road, but also improves the safety for all road users. I consider that these works, with the initial level of use of Manar Road by quarry-related vehicles provides an holistic net improvement from both operational and safety perspectives. Whilst it is not possible to remove all risk, the proposed initial suite of work and levels of work at the thresholds identified in the condition, in combination with the recommended maintenance work and drivers' code of conduct, are considered to be commensurate to the additional burden placed upon the road, and sufficient to accommodate safe and efficient operation of Manar Road at all levels of haulage identified." It is proposed for ease of readability that Council amend the condition and also include provisions about ongoing maintenance responsibilities.
AMENDED CONDITION	
Road Upgrading ENG24.	 The applicant shall undertake the upgrades described below (where applicable and as a direct result of the operation) on the approved haul route to South Burnett Regional Council standards, for the relevant trigger levels shown below: (1) Roadworks to be undertaken prior to commencement of the use; (a) All works identified in the "Draft identified locations for works" prepared by Traffic and Transport Plus and received by Council on 11 May 2018. (b) For the timber bridge at the creek crossing at ~Ch 2520, carry out widening, clearing, signage, and provide a layby location, to ensure adequate sight distance is available, and that safe two-way traffic operation is achieved. (c) An initial grading of the haul route shall be carried out, and then annually, or at such intervals necessary to ensure damaget. Gravel patching (initial and periodic) of the existing road pavement may be required to be carried out by the quarry operator, and the locations to be patched shall be determined in collaboration with Council. Rectification of damage also applies to the concrete floodways and creek crossings. (2) Roadworks required prior to extraction of over 100,000 tonnes per annum averaged over 3 consecutive annual periods (Maximum of 150,000 tonnes in any 1 year, or 300 truckloads in any one calendar week occurring for 3 consecutive years, or 450 truckloads in

any one calendar week;
(a) Haul Route – a 4.0 wide pavement on a 6.0m formation, and a gravel re-sheet shall be provided in critical locations as agreed with Council.
 (b) The pavement re-sheet shall have a minimum gravel depth of 150mm, comprising Type 3.4 material. (c) Grading of the Haul Route shall occur annually, or at such intervals necessary to annually.
ensure damage to the pavement surface (as a result of the operation) is appropriately managed. Gravel shall be added as required to ensure that the gravel depth is maintained at a depth of 150mm. Rectification of damage also applies to the concrete floodways and creek crossings.
A staging/implementation plan shall be prepared and approved by Council to stage and prioritise the works identified for this trigger.
(3) Roadworks required prior to extraction of over 350,000 tonnes per annum averaged over 3 consecutive annual periods (Maximum of 500,000 tonnes in any 1 year), or 1,050 truckloads in any one calendar week occurring for 3 consecutive years, or 1,500 truckloads in any one calendar week;
 (a) Haul Route - The existing formation and pavement shall be shaped and re-sheeted with gravel added, where necessary, to provide an all-weather 6 metre wide (minimum) gravel pavement on a 7 metre (minimum) formation (with the exception of the one lane, two-way, creek crossings). (b) Existing floodways shall be upgraded to a minimum width of 8 metres, in accordance with SBRC Standards, and provide signage in accordance with relevant requirements. (c) The pavement shall have a minimum gravel depth of 150mm, comprising Type 3.4 material.
Grading of the Haul Route shall occur annually, or at such intervals necessary to ensure damage to the pavement surface (as a result of the operation) is appropriately managed. Gravel shall be added as required to ensure that the gravel depth is maintained at a depth of 150mm.
A staging/implementation plan shall be prepared and approved by Council to stage and prioritise the works identified for this trigger.
(4) Roadworks required prior to the extraction of

over 500,000 tonnes in any 1 year, .or greater than 1,500 truckloads in any one calendar week;
(a) Provide a bitumen sealed gravel pavement comprising a minimum 100mm Type 3.2 base, and 150mm Type 3.4 subbase, with 2 coast bitumen seal, to a schedule as agreed with Council.
A staging/implementation plan shall be prepared and approved by Council to stage and prioritise the works identified for this trigger.

Original Condition/s	
Traffic Management ENG25.	 Each extraction campaign to be managed through implementation of a traffic management plan for the site, commensurate with the risks and campaign intensity, including but not limited to: reduced road speed limits; establishing strict speed and signage conditions along the haulage route to facilitate contraflow at narrow sections of road; extraction during 'dry' weather only; route assessment and maintenance; implementing strict in-vehicle management to allow monitoring during haulage periods; Advice: An Operational Work application for roadworks is required for each trigger level. A maintenance period of 1 year will apply to each Operational Work approval, and the applicant will be required to maintain the road for this period. It is noted that the requirement for maintenance, after the 1 year maintenance period, on the section of roadworks to be constructed under this approval is not addressed under the conditions forming part of this approval.
APPLICANT'S REPRESENTATIONS	The applicant requested an alternative Traffic Management Plan to align with the different upgrade trigger of amended condition ENG24 and reflect the upgrading activities proposed for each stage. Refer to Attachment A of this report.
COUNCIL OFFICER COMMENTS	The intention of the condition is for the ongoing management of quarry traffic during its operation not whilst road works is being carried out. The requested changes by the applicant are supported with additional amendments required to reflect the intention of the condition.
AMENDED CONDITION	
Traffic Management ENG25.	 Each extraction campaign to be managed through implementation of a A traffic management plan (TMP) for the site, commensurate with the risks and campaign intensity, including but not limited to: shall be prepared for the management of quarry traffic on Council's haul route. At a minimum the TMP shall address: traffic management commensurate to risk, considering the volume of haulage

 reduced road speed limits; establishing establishment strict of speed and signage
 sign conditions; along the haulage route to facilitate contraflow at narrow sections of road; climatic (wet weather) protocols; extraction during 'dry' weather only;
 route assessment and maintenance;
 establishment of a driver code of conduct.
 implementing strict in-vehicle management to allow monitoring during haulage periods;
<u>Advice</u> : An Operational Work application for roadworks is required for each trigger level. A maintenance period of 1 year will apply to each Operational Work approval, and the applicant operator will be required to maintain the road for this period. For ongoing maintenance the operators attention is drawn to Advice Note ADV4.
It is noted that the requirement for maintenance, after the 1 year maintenance period, on the section of roadworks to be constructed under this approval is not addressed under the conditions forming part of this approval.

Original Condition/s	
Advice ADV1.	Section 341(1)(a) of the <i>Sustainable Planning Act 2009</i> provides that, if this approval is not acted upon within the period of four (4) years the approval will lapse. Note that in accordance with section 341(7) a related approval may extend the relevant (currency) period.
APPLICANT'S REPRESENTATIONS	Refer to Attachment A of this report.
COUNCIL OFFICER COMMENTS	The applicant's representations align with the new Act and is considered relevant to establish this level of use. The condition is to be amended to reflect the Planning Act currency period for a Material Change of Use.
AMENDED CONDITION	
Advice ADV1.	Section 341(1) (a) (b) of the <i>Sustainable Planning Act 2009</i> provides that, if this approval is not acted upon within the period of four (4) six (6) years the approval will lapse. Note that in accordance with section 341(7) a related approval may extend the relevant (currency) period.

2.0 CONCLUSION

On this basis of this report, it is recommended that Council pursuant to Section 363 of the *Sustainable Planning Act 2009* issue a Negotiated Decision Notice.

All other conditions of development approval have been retained as per Council's Decision Notice dated 13 June 2018 with a currency period of six (6) years.

ATTACHMENT A – NEGOTIATED DECISION NOTICE REQUEST

GROUNDWORK

Department Principal: Tegan Smith Project Contact: Megan Benham

9 August 2018 Ref: 1677.DA1.320.012

Chief Executive Officer South Burnett Regional Council PO Box 159 Caboolture QLD 4510 ABN: 13 609 422 791

Queensland 6 Mayneview Street, Milton Qkd 4064 PO Box 1779, Milton BC, Qld 4064 P: +61 7 3871 0411 P: +61 7 3367 3317

South Australia 2/1 First Street, Nuriootpa SA 5355 PO Box 854, Nuriootpa SA 5355 P: +61 8 8562 4158

E: info@groundwork.com.au

Via email: <u>info@southburnett.qld.gov.au</u> Attention: Chris Du Plessis, Manager Planning and Land Management

Dear Chris

DEVELOPMENT APPROVAL REFERENCE: MCUI2016/0009

MATERIAL CHANGE OF USE – DEVELOPMENT PERMIT FOR EXTRACTIVE INDUSTRY AND ASSOCIATED ACTIVITIES AND ENVIRONMENTALLY RELEVANT ACTIVITIES AT 1551 MANAR ROAD, BOONDOOMA QLD 4613, PROPERLY DESCRIBED AS LOT 7 B0179

Groundwork Plus continue to act on behalf of Sabre Resource Industries with regards to the approved Material Change of Use – Development Permit for Extractive Industry and associated environmentally relevant activities at Manar Road, Boondooma properly described as Lot 7 BO179. Council approved the development on 13 June 2018, with the decision notice received via email on 15 June 2018.

In accordance with section 361(1) of the Sustainable Planning Act 2009 ('SPA') we provide representations to conditions included within the decision notice.

1. CONDITIONS MCU6 AND ENG23

Keeping of Records MCU6. The operation

The operator must maintain records that document the total tonnage of material transported from the site each calendar year, starting the day this development approval takes effect. Within ten (10) business days following the end of the calendar year, a yearly report must be provided to Council, including the receipts from the weighbridge, which shows the total tonnage of material transported from the site for the previous calendar year.

Road Upgrading ENG23 Provid

Provide Council with a statement of the weighbridge data for the material tonnage transported from the site at six (6) monthly intervals, for the previous six (6) monthly period. Such data is to be provided within 20 business days from the 30 June (end of financial year) and each period thereafter. Once the works to Manar Road and the associated maintenance period is over, such reporting is to be reduced to twelve (12) monthly reporting.

Request:

Conditions MCU6 and ENG23 both seek for records to be kept of the total tonnage of material transported from the site. No objection is held to providing this information to Council. However, Conditions MCU6 and ENG23 require the operator to provide data at different times throughout the year.

For consistency, and given that ENG23 contains additional elements, it is requested that Condition MCU6 be deleted and Condition ENG23 remain unchanged.

2 CONDITION ENG7

ENG7 Provide Council with a maintenance bond in an acceptable form equal to 5% of the value of Council's infrastructure prior to commencement of the maintenance puriod

ADVA. Where applicable, maintenance costs of the approved haul route are recouped by the levying of an annual special rate on the land or in some circumstances, by agreement between a major road user and Council

> These approaches allow for charges to be based on actual maintenance required, rather than preliminary estimates. It also allows for an equitable apportionment of costs where there are a number of major road users on a particular section of road.

Request:

It is accepted that works are required to Manar Road, prior to the commencement of use and at practical intervals commensurate to the scale and intensity of the operation. Condition ENG7 requires a maintenance bond to be provided prior to commencement of a maintenance period. It is our view that this condition would be more appropriately applied to a subsequent operational works permit for road works.

Notwithstanding this, it is noted that Advice Note ADV4 allows Council to recoup any maintenance costs on the haulage route (where maintenance works are as a direct result of the operation). It is considered that the special rating system is sufficient to ensure that Manar Road is appropriately maintained at all times during the life of the operation. It is therefore requested that Condition ENG7 be deleted.

3. CONDITION ENG24

ENG24 The applicant shall undertake the upgrades described below (where applicable) on approved haul routes to South Burnett Regional Council standards, for the relevant trigger levels shown below

Trigger: Works to be completed prior to the commencement of the use

Summary of Works Required:

- Existing grids shall be upgraded to a minimum width of 8 metres a) Signage shall be installed at each one lane creek crossings to control twob)
- way movement c) Signage shall be installed at the sile entry and within 100m either side of the
- sile entry to advise thet "guarty trucks turn ahead". Signage shall be installed at the intersection of Manar Road and d)
- Mundubbera-Durong Road to advise that "quarry trucks use this road". Haul Route -The existing formation and pavement shall be shaped and (8) gravel added, where necessary, to provide an all-weather 4 metre wide
- (minimum) gravel pavement on a 6 metre formation; The pavement shall be upgraded to have a minimum gravel depth of 125min. ħ
- comprising Type 3.4 material.

Trigger: Haulage of material in between 20,001 - 100,000 tonnes per annum of material averaged over any 2 consecutive annual periods, with the maximum amount of material to be hauled in any single 12 month period to be 150,0001

Summary of Works Required:

- Haul Route The pavement shall be upgraded to provide a 6 metre wide a) gravelled pavement on an 8 metre formation
- Provide a gravel re-sheet to the road to bring the pavement depth up to a b)
- minimum 200mm, comprising Type 3.4 material Existing floodways shall be upgraded to a minimum width of 8 metres, in accordance with SBRC Standards, and provide signage in accordance with (2) relevant requirements

A staging/implementation plan shall be prepared and approved by Council to stage and prioritise the works identified in (a) and (b)

Timing. Once the trigger level has been exceeded

Trigger: Haulage of malenal over 100,000 tonnes per annum of material averaged over any 2 consecutive annual periods, with the maximum antount of material to be hauled in any single 12 month period to be 150,000t.

1677 DA1 \$40,012r1 LTRO Council Representations on decision notice

Summary of Works Required:

- a) Haul Route Provide a 7 metre wide gravelled pavement on an 8 metre formation;
 - b) Provide a bitumen sealed gravel pavement comprising a minimum 100mm
 - Type 3.2 base, and 200mm Type 3.4 subbase, with 2 cost bitumen seal. c) Upgrades to the road alignment shall be made where required, in accordance with South Burnett Regional Council standards.

A staging/implementation plan shall be prepared and approved by Council to stage and prioritise the works identified in (a), (b) and (c)

Timing: Once the trigger level has been exceeded

Request:

In its current form Condition ENG24 requires a number of roadworks along Manar Road including, but not limited to:

- 4m wide and 6m formation gravel road (125mm gravel depth, type 3.4 material) prior to the commencement
 of the use:
 - 6m wide and 8m formation gravel road (200mm gravel depth, type 3.4 material) after haulage in excess of 20,001 tonnes per annum; and
- 7m wide and 8m formation (200mm gravel depth, type 3.4 material with additional 100mm, type 3.2 material) plus 2 coat bitumen seal after haulage in excess of 100,000 tonnes per annum (averaged over 2 years).

Condition ENG24 includes other requirements such as signage and grid upgrades.

Production of quarry materials is solely dependent on market demand and therefore annual production will fluctuate over the life of the operation. Large up-front capital expenditure prior to any production occurring can result in the operation not being feasible. It is important that road upgrades are commensurate to impacts and therefore a level of flexibility is required to ensure that the use can establish, and that the ongoing feasibility of production is maintained.

In collaboration with Bryce Trevilyan (Principal Traffic Engineer – RPEQ #7745) of Traffic and Transport Plus, it is suggested that an holistic approach to roadworks is warranted. This approach must be cognisant of, and commensurate to, the actual impact generated by the operation as well as the current operated characteristics of Manar Road.

Table 1 below provides an estimate of the number of trucks generated by the operation, with reduced vehicle mass based on Council conditions. Table 1 has been prepared based on previously provided parameters. These parameters are based on assumptions, which are considered reasonable, if not conservatively high, and reflective of an appropriate 'design' level of operation:'

- Working weeks per year:
 - Working days per week:
- Working hours per day:
 - 12 hours (weekdays)

50 weeks

 Weighted average mass per vehicle: 20 tonne per vehicle Note: As per Condition ENG27 of the decision notice B-Doubles are not permitted on Manar Road. Therefore, 20t payload truck will primarily be used to transport the quarted products.

5.42 days (= 5 week days + 5 hours on Saturday)

Maximum production rate per annum	Daily truck volumes (two way = (production rate / weeks / days / mass) x 2) *Note: assumed truck volumes in & out of site are the same	Average truck movements per hour (= Daily truck volumes / 12)
40,000	15	1.23
100,000	37	3.08
200,000	74	6.15
300,000	111	9.23
400,000	148	12.30
500,000	185	15.38
600,000	221	18.45
700,000	258	21.53
800,000	295	24.60

1 Traffic and Pavement Impact Assessment Report, prepared by Traffic and Transport Plus, dated 7 June 2017 (Page 7)

1677.DA1.340.012r1_LTRO_Council_Representations on decision notice

As previously suggested to Council, the Rockhampton Council's Upgrading of Unsealed Rural Roads to Sealed Road Standard² ('Rockhampton standard') states that "...An unsealed rural road must be in the range of 150-500 AADT (Annual Average Daily Traffic). A road will not be considered for a minimum standard if there is less than 150 AADT unless there are significant issues shown in assessment score. A road that has an AADT greater than 500 will qualify for a full road design".³ This standard is based on Austroads design standards.⁴

Further, the Lower Order Road Design Guidelines⁵ ('LORDG') asset classification and usage are generally:

- Minor road: 50-150vpd
- Local access road: 10-50vpd
- Formed track: <10vpd

The tube count survey undertaken at Manar Road in April 2017 observed an average daily traffic volume of 34vpd.6

Applying the LORDG, a local access road standard would be commensurate to the scale of the operation up to 40,000 tonnes per annum. After this, a minor road standard would be commensurate to the scale of the operation for up to 350,000 tonnes per annum. As per the Rockhampton Standard, it is our view that the sealing of Manar Road is not warranted.

Notwithstanding the above, and being cognisant of the aforementioned desire to identify works commensurate with impact in an economically plausible way, four (4) trigger levels are provided for Council consideration, as outlined below:

- ENG24: The applicant shall undertake the upgrades described below (where applicable and as a direct result of the operation) on approved haul routes to South Burnett Regional Council standards, for the relevant trigger levels shown below:
- Roadworks to be undertaken prior to commencement of the use;
 - (a) All works identified in the "Draft identified locations for works" prepared by Traffic and Transport Plus and received by Council on 11 May 2018.
 - (b) Grading of the Haul Route shall occur annually, or at such intervals necessary to ensure damage to the pavement surface (as a result of the operation) is appropriately managed. Gravel patching of the existing road pavement may be required and should be undertaken in collaboration with Council.
- (2) Roadworks required prior to extraction of over 100,000 tonnes per annum averaged over 3 consecutive annual periods (Maximum of 150,000 tonnes in any 1 year);
 - (a) Haul Route a gravel re-sheet shall be provided in critical locations as agreed with Council.
 - (b) The pavement shall have a minimum gravel depth of 150mm, comprising Type 3.4 material.

A staging/implementation plan shall be prepared and approved by Council to stage and prioritise the works identified for this trigger.

- (3) Roadworks required prior to extraction of over 350,000 tonnes per annum averaged over 3 consecutive annual periods (Maximum of 500,000 tonnes in any 1 year)
 - (a) Haul Route The existing formation and pavement shall be shaped and re-sheeted with gravel added, where necessary, to provide an all-weather 6 metre wide (minimum) gravel

² Upgrading of Unsealed Rural Roads to Sealed Standard – Procedure No. Pro. 11.4*, Rockhampton Regional Council, October 2011

³ Traffic and Pavement Impact Assessment Report, prepared by Traffic and Transport Plus, dated 7 June 2017 (Page 15)
⁴ Guide to the Geometric Design of Rural Roads, Urban Road Design – Geometric Design for Major Urban Roads, Pavement Design – A Guide to the

Structural Design of Road Pavements, Austroads, various dates

Lower Order Road Design Guidelines, Institute of Public Works Engineering Australasia Queensland, dated 2016

⁸ Traffic and Pavement Impact Assessment Report, prepared by Traffic and Transport Plus, dated 7 June 2017 (Page 15)

pavement on a 7 metre (minimum) formation (with the exception of the one lane, twoway, creek crossings).

- (b) Existing floodways shall be upgraded to a minimum width of 8 metres, in accordance with SBRC Standards, and provide signage in accordance with relevant requirements.
- (c) The pavement shall have a minimum gravel depth of 150mm, comprising Type 3.4 material.

A staging/implementation plan shall be prepared and approved by Council to stage and prioritise the works identified for this trigger.

- (4) Roadworks required prior to the extraction of over 500,000 tonnes in any 1 year.
 - (a) Provide a bitumen sealed gravel pavement comprising a minimum 100mm Type 3.2 base, and 150mm Type 3.4 subbase, with 2 coast bitumen seal, to a schedule as agreed with Council.

A staging/implementation plan shall be prepared and approved by Council to stage and prioritise the works identified for this trigger.

The above conditions encapsulate:

- "up-front" works;
- scheduled maintenance strategy/works; and
- staged upgrading works.

An important observation with respect to the second trigger level is that at a haulage level of 100,000 tonnes per annum an average of approximately 3 haulage truck movements per hour (total two-way) would utilise Manar Road (refer to Table 1). This indicates approximately 1.5 haulage truck movements per hour each way, which for an approximately 15 minute drive distance would constitute a less than 50% chance of any one driver actually passing a guarry truck while travelling along Manar Road.

It is considered that these works, along with works and contributions conditioned by the Department of Transport and Main Roads will holistically provide for safe and efficient use of the external road network for all road users, including Manar Road and the State-controlled road network.

It has been confirmed with Bryce Trevilyan (Principal Traffic Engineer – RPEQ #7745) that the proposed suite of conditions, which include significant immediate improvements to portions of Manar Road benefitting all road users, along with cognisance of the additional use of road infrastructure by both light and heavy vehicles associated with the proposed Boondooma Quarry site, will provide for an holistic nett benefit to the overall safe and efficient use of the road infrastructure. It is considered that with suitable management, the use of Manar Road for vehicles associated with the operation, at the forecast staged volumes, would be satisfactory.

It is acknowledged that whilst not all risk associated with the increased use of the roads and intersections can be removed, that the elements of up-front works, staged improvement works, proposed ongoing maintenance and other operational procedures will provide for an holistic improvement in overall safety, most notably by way of providing significant safety improvements to existing sub-standard elements of Manar Road.

Furthermore, it is noted that Advice Note ADV4 allows Council to recoup any maintenance costs on the haulage route (where maintenance works are as a direct result of the operation). It is considered that the special rating system is sufficient to ensure that Manar Road is appropriately maintained at all times during the life of the operation.

In summary, it is requested that Condition ENG24 be amended as detailed above. No objection is held to an additional condition being imposed which requires a RPEQ to certify that the alignment of the road (width and geometry) is suitable for the anticipated number of truck haulage movements generated per day, at each threshold.

1677.DA1.340.012r1_LTRO_Council_Representations on decision notice

4. CONDITION ENG25

Each extraction campaign to be managed through implementation of a traffic ENG25. management plan for the site, commensurate with the risks and campaign intensity, including but not limited to:

- reduced road speed limits;
- establishing strict speed and signage conditions along the haulage route to facilitate contraflow at narrow sections of road;
- extraction during 'dry' weather only, route assessment and maintenance
- implementing strict in-vehicle management to allow monitoring during haulage periods;

Advice: An Operational Work application for roadworks is required for each trigger level. A maintenance period of 1 year will apply to each Operational Work approval, and the applicant will be required to maintain the road for this period.

It is noted that the requirement for maintenance, after the 1 year maintenance addressed under the conditions forming part of this approval is not addressed under the conditions forming part of this approval.

Request:

No objection is held to providing a Traffic Management Plan ('TMP') during roadworks which is commensurate with the scale and intensity of the operation at the time. It is understood that the intent of this condition is to ensure that traffic associated with the operation, and other road users, are not unreasonably disrupted while roadworks are being undertaken on Manar Road.

As contemplated by Condition ENG24 roadworks may occur in a staged manner. It is therefore suggested that the TMP needs to allow for flexibility in management measures which respond to the on-ground situation.

In this respect, the following comments are provided:

- Traffic management will be reflective of the volume of haulage from the operation at the time of works;
- The location and duration of roadworks may not necessitate the reduction of speed limits for all, or parts, of the haulage route;
- The location, type and number of signs required along the haulage route will be determined during the preparation of the TMP;
- Ongoing extraction, within the site, does not affect the traffic generation along the haulage route;
- Climatic, including wet weather, protocols will be considered during the preparation of the TMP (the current condition inadvertently limits extraction in wet weather);
- A Drivers Code of Conduct has been prepared and is attached for Council's reference. This Drivers Code of Conduct will apply to all employees or contractors associated with the operation.

It is therefore requested that Condition ENG25 be amended to read as follows:

ENG25. A Traffic Management Plan (TMP) shall be prepared prior to each identified trigger

- point. At a minimum the TMP shall address:
- traffic management commensurate to risk, considering the volume of haulage;
- road speed limits;
- establishment of speed and sign conditions;
- climatic (wet weather) protocols;
- route assessment and maintenance:
- establishment of a driver code of conduct.

Advice: An Operational Work application for roadworks is required for each trigger level. A maintenance period of 1 year will apply to each Operational Work approval, and the operator will be required to maintain the road for this period. For ongoing maintenance the operators attention is draw to Advice Note ADV4.

6

1677 DA1.340.012r1 LTRO_Council_Representations on decision notice

5. CONDITION ENG25 ADV1

Section 341(1)(a) of the Sustainable Planning Act 2009 provides that, if this approval is not acted upon within the period of four (4) years the approval will lapse. Note that in accordance with section 341(7) a related approval may extend the relevant (currency) period.

Request:

In accordance with section 341(1)(b) of the Sustainable Planning Act 2009 ('SPA') an approval lapses if the development is not started within the stated period from when the development takes effect.

Under the SPA, the relevant period was taken to restart on the day of the latest related approval. However, as the SPA is now repealed any future operational works would not have the opportunity to make use of this provision as these would be lodged under the *Planning Act* 2016.

Under section 85(1)(a)(ii) of the Planning Act 2016 the default currency period for a material change of use is 6 years.

It is therefore requested that Advice Note ADV1 be amended to identify a relevant period of 6 years.

Should you have any queries in relation to the above, please contact me by telephone: (07) 3871 0411 or by email: mbenham@groundwork.com.au.

Yours faithfully Groundwork Plus

Melan

Megan Benham Senior Town Planning Consultant

1677.DA1.340.012r1_LTRO_Council_Representations on decision notice

8.3 Property (P)

Officer's Reports

8.3.1 P - 2555714 - Proposed lease to Motors in Motion Inc over freehold, Councilowned land, being part of Lot 19 on SP156297, Bunya Avenue, Wondai, to store equipment and hold the Wondai Street Sprints annual event

Document Information

ECM ID 2555714

Author Manager Property

Endorsed

By General Manager Finance

Date 29 November 2018

Précis

Proposed lease to Motors in Motion Inc over freehold, Council-owned land, being part of Lot 19 on SP156297, Bunya Avenue, Wondai, to store equipment and hold the Wondai Street Sprints annual event.

Summary

Council to provide security of tenure to Motors in Motion Inc by offering a lease to occupy land adjacent to Council's Wondai Water Treatment Plant, on Bunya Avenue, Wondai, in accordance with Section 236 of the Local Government Regulation 2012.

Officer's Recommendation

That Council enter into a lease with Motors in Motion Inc to store equipment, and licence the use of the property for the annual event, Wondai Sprints.

Financial and Resource Implications

Rent for the lease will be a concessional rent applied to all community and not for profit groups of \$75.00 per year (excluding GST). The Motors in Motion Inc will be responsible for all other charges levied against the property including rates, water and waste charges.

Council will bear the cost of survey, lease preparation and fees associated with registration of the survey plan and the lease on the property titles.

Ongoing management of the lease will be undertaken by Senior Lease Officer within the Property Department of Council.

Link to Corporate/Operational Plan

ECS2.1 Encourage and support community organisations to enhance their sustainability.

GO3.1 Promote and support the development of the South Burnett as a premier tourist destination

Communication/Consultation (Internal/External)

Council has been in ongoing discussions with the Motors in Motion Inc and will draft a lease for their consideration.

Council's Wondai Water Treatment Plant has offered no objection for the location of the storage of the equipment by Motors in Motion Inc.

Legal Implications (Statutory Basis, Legal Risks)

Offer of lease is in accordance with Section 236 of the Local Government Regulation 2012.

Policy/Local Law/Delegation Implications

No policy implications.

Asset Management Implications

Offer of lease to Motors in Motion Inc formalises occupation of property which will be maintained by the lessee.

Report

Property Details:

RPD:	Lease and licence over part of Lots 19 on SP156297 and 100 on SP186437 (as
	shown approximately on the attached plan)
Area:	about 9,000 square metres (lease)
	about 7,500 square metres (licence)
Tenure:	Freehold
Owner:	South Burnett Regional Council
Zone:	Under the South Burnett Regional Council Planning Scheme v.1.2
	Lot 19 – Low impact Industry and Lot 100 – Medium Impact Industry

The Wondai Street Sprints inaugural event was in 2016 and has grown over the past 2 years. Equipment, such as bollards and concrete barriers used for the street sprints, has been stored on the land since 2016. A lease will formalise the use of the area to store equipment and also licence a portion of the property to be used by Motors in Motion Inc during the event. The lease area and licence areas are shown on the attached map.

Access for the lease will be from Bunya Avenue.

The area of the lease is not required by Council for any purpose at this time. However, expansion of the Wondai Water Treatment Plant within the lot may be required by Council in the future. There are no improvements on the area of the lease and licence. The lease conditions will prohibit building structures or permanent improvements on the lease area include a clause to ensure the lease can be amended or terminated in the event the land is required by Council.

Attachments

1. Proposed Lease aerial map



8.3.2 P - 2557227 - Proposed lease to Burnett Inland Economic Development Organisation Inc (BIEDO) for commercial space at Council-owned building, 80 Gore Street, Murgon to occupy as the head office of BIEDO

Document Information

ECM ID 2557227

Author Manager Property

Endorsed

By General Manager Finance

Date 4 December 2018

Précis

Proposed lease to Burnett Inland Economic Development Organisation Inc (BIEDO) for commercial space at Council-owned building, 80 Gore Street, Murgon to occupy as the head office of BIEDO.

Summary

Council to provide commercial space to BIEDO by offering a lease to occupy commercial space within the building at 80 Gore Street, Murgon. The lease is offered in accordance with Section 236 of the Local Government Regulation 2012.

Officer's Recommendation

That Council enter into a lease with BIEDO for their head office at 80 Gore Street, Murgon.

Financial and Resource Implications

Rent for the lease will be a concessional rent applied to all community and not for profit groups of \$75.00 per year (excluding GST). BIEDO will be responsible for all other charges levied against the property including rates, water and waste charges, and utilities and services connected to or used by BIEDO at the premises.

Ongoing management of the lease will be undertaken by Senior Lease Officer within the Property Department of Council.

Link to Corporate/Operational Plan

ECS2.1 Encourage and support community organisations to enhance their sustainability.

Communication/Consultation (Internal/External)

Council has been in ongoing discussions with BIEDO and lease will be drafted for their consideration.

Legal Implications (Statutory Basis, Legal Risks)

Offer of lease is in accordance with Section 236 of the Local Government Regulation 2012.

Policy/Local Law/Delegation Implications

No policy implications.

Asset Management Implications

Offer of lease to BIEDO extends the current occupancy of part of the commercial space and will allow for expansion of the BIEDO head office to include meeting space. The lease will formalise occupation of premises which will be maintained by the lessee.

Report

Property Details:

- RPD: Lease over part of the building on Lot 1 on M55124 (as shown approximately on the attached plans)
- Area: about 51.6 square metres
- Tenure: Freehold
- Owner: South Burnett Regional Council
- Zone: Local Centre under the South Burnett Regional Council Planning Scheme v.1.2

BIEDO are a community organisation that supports economic development across the South Burnett and North Burnett regions and has been established for over twenty years.

Previously located at Wondai, BIEDO moved its offices to Murgon in 2016 into offices at 80 Gore Street. Adjoining offices became vacant and BIEDO have expressed an interest in expanding and take up that vacant office space.

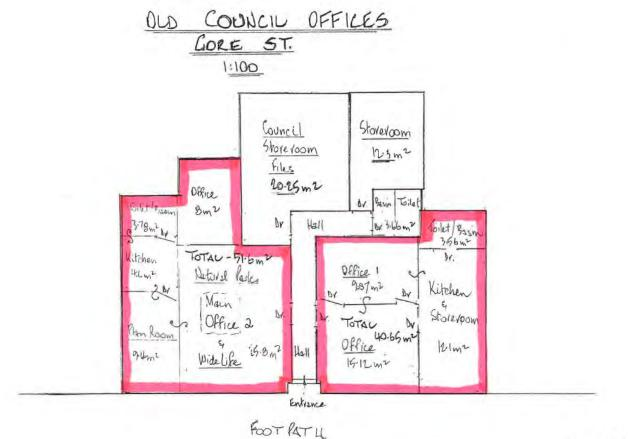
Improvements made to the office space includes new floor coverings and painting.

BIEDO will use the office space as a meeting room and adjoining small office and facilities.

The 80 Gore Street building forms part of Murgon Public Hall complex which is registered under the Queensland Heritage Act 1992.

Attachments

1. Proposed Lease Area – floor plan – 80 Gore Street



Notto Scale

1. Aerial Map – 80 Gore Street, Murgon



9. Portfolio - Water, Waste Water, Waste Management, Sport & Recreation

9.1 Water, Waste Water, Waste Management, Sport & Recreation Portfolio Report

Document Information

ECM ID	2556120
Author	Cr Roz Frohloff
Date	12 December 2018

Précis

Water, Waste Water, Waste Management, Sport & Recreation Portfolio Report

Summary

Cr Frohloff presented her Water, Waste Water, Waste Management, Sport & Recreation Portfolio Report

Officer's Recommendation

That Cr Frohloff's Water, Waste Water, Waste Management, Sport & Recreation Portfolio Report to Council be received.

9.2 Water & Waste Water (W&WW)

Officer's Reports

No Report.

9.3 Waste Management (WM)

Officer's Reports

No Report.

9.4 Sport & Recreation (S&R)

Officer's Reports

9.4.1 S&R - 2557027 - Adoption of the South Burnett Sport and Recreation Infrastructure and Strategic Plan 2018-2028

Document Information

ECM ID 2557027

Author Manager Natural Resource Management and Parks

Endorsed

By General Manager Corporate Services

Date 4 December 2018

Précis

Adoption of the South Burnett Sport and Recreation Infrastructure and Strategic Plan 2018-2028.

Summary

In August 2017, Council commissioned ROSS Planning Pty Ltd to assist Council in the development of a Sport and Recreation Infrastructure and Strategic Plan. Substantial research and community consultation has been undertaken over the past 15 months as part of the development of the plan.

Following the initial release of a draft plan for public consultation in May 2018, feedback was considered and an amended draft plan was released for a further period of public consultation during October/November 2018. Final feedback received has been collated, and considered by Council prior to the plan being finalised and presented for adoption.

The Plan will assist Council to:

- evaluate community requests for support and financial assistance within a strategic framework;
- prepare operational plans and project relevant expenditure for the next 10 years; and

• ensure 'shovel ready' projects to leverage external funding sources when they become available.

This report presents and seeks adoption of the Plan.

Officer's Recommendation

That the South Burnett Sport and Recreation Infrastructure and Strategic Plan 2018-2028 be received and adopted.

Financial and Resource Implications

The 2018/19 budget allows for resourcing the development, adoption and consultation on the draft South Burnett Sport and Recreation Infrastructure and Strategic Plan.

The implementation of the Plan will be considered by Council in future planning and budget workshops.

Link to Corporate/Operational Plan

Corporate Plan:

EC3.1 – Facilitate the implementation of Council's Sport and Recreation Plan.

Communication/Consultation (Internal/External)

The following internal and external stakeholders were identified for consultation and engaged to inform the draft Plan.

Internal stakeholders

- Councillors
- Manager Natural Resource Management (NRM) and Parks
- Senior Recreation and Services Officer
- Senior Executive Team
- Manager Property
- Senior Lease and Property Management Officer
- Senior Economic Development Officer
- Water and Wastewater Manager
- Program Supervisor NRM Kingaroy
- Supervisor Parks Kingaroy
- Supervisor Parks Nanango
- Supervisor Parks Murgon
- Assets and GIS Section

External stakeholders

- Sport organisations
- Primary schools
- Secondary schools
- Community organisations
- Community members
- Facility managers
- State sporting organisations

The following consultation methods were undertaken to gather relevant information to develop the draft Plan.

Consultation method	Outcome of consultation
Initial consultation	
Community meetings	Blackbutt - Tuesday 3 October 2017 Nanango – Tuesday 3 October 2017 Murgon – Wednesday 4 October 2017 Proston – Wednesday 4 October 2017 Kingaroy – Thursday 5 October 2017 Wondai – Thursday 5 October 2017
Sport club survey	39 surveys received
Community survey	195 surveys received
Interviews (in person / telephone)	32 interviews were undertaken with representatives from community organisations, facility managers, showground committees, sport organisations or interested community individuals
Council workshops	 November 2017 – outline of planning process, initial information gathering, initial issue identification; February 2018 – key findings from consultation and facility inspections; and April 2018 – Councillor feedback on draft concept Plan prior to public release.
Council staff meetings / interviews	Minimum of nine (9) meetings/interviews held with individual Officers identified as key internal stakeholders. As some Officers were more involved in the project, multiple meetings or telephone conversations occurred to gather information, clarify issues and discuss potential solutions.
School visits with Principal	11 x primary schools
and/or student class workshops	4 x secondary schools
Consultation post initial draft conc Written submissions	58 x written submissions from:
	 Benarkin (2) Brisbane (3) Ellesmere (1) Hivesville (5) Kingaroy (13) Kumbia (12) Mondure (1) Murgon (1) Nanango (1) Proston (3) Stonelands (1) Wondai (10) Wooroolin (2) Unknown (3)
One-on-one meetings / group meetings	Blackbutt (Sunday 20 May 2018) – approximately - 7 people Nanango (Sunday 20 May 2018) - 4 people Kingaroy (Monday 21 May 2018) - approximately 20 people Wondai (Monday 21 May 2018) - approximately 55 people Proston (Tuesday 22 May 2018) - approximately 10 people Murgon (Tuesday 22 May 2018) - 2 people
Portfolio / Councillor workshop	19 September 2018 – review submissions on draft Plan
Council Meeting	10 October 2018 - Endorsement of draft plan for release

	for further public consultation
Consultation post draft Plan release	
Community comment invited	11 October 2018 – 7 November 2018
Written submissions	10 x written submissions from:
	Blackbutt (1)
	Chelmsford (1)
	Kingaroy (3)
	Nanango (2)
	Moffatdale (1)
	Unknown (2)
Portfolio / Councillor workshop	28 November 2018 – review submissions on draft Plan
Council Meeting	12 December 2018 - proposed adoption of final plan

Key issues that arose from the community engagement process were:

• Popular places and activities

Walking, swimming (for recreation not club), gardening, playing in the park and bushwalking were recorded as the most popular recreation activities with fishing and canoe/kayaking also popular.

• Natural settings are highly valued

People's favourite open space or park was related to places with natural features and included Bjelke-Petersen Dam, Lake Boondooma, Ficks Crossing, Coomba Falls and Wooroolin Wetland. Memorial Park in Kingaroy (established shade trees) and the predominantly natural setting along the rail trail were also popular.

• Lack of shade

The lack of shade was a common theme throughout the engagement process and identified as a barrier to use of parks and open spaces.

• Maintenance standards

Dissatisfaction with maintenance standards in parks, along pathways and the rail trail was expressed however residents also recognised the extensive open space network and maintenance required.

• Lack of variety

Youth felt there was a lack of variety of play opportunities with many parks only catering to toddlers.

• Connectivity of walk and cycle paths

Lack of connectivity between pathways to key destinations and completion of short 'gaps' in the otherwise continuous pathways was identified by residents as an issue for them.

• Lack of supporting infrastructure

Additional walk/cycleways, bench seats and water bubblers along them were identified as barriers to increased use of parks and open spaces particularly by the ageing population. Sporting groups identified upgrades such as spectator areas, shade covers and bench seats improving their facilities.

Council has considered the input from stakeholders and has, where practical, incorporated elements into the Plan to address the expressed aspirations, concerns and needs. The summary of changes to the draft plan(V5.1), which now form part of the plan presented for adoption, is provided in this report.

Legal Implications (Statutory Basis, Legal Risks)

Council is in the process of developing Local Government Infrastructure Plans (LGIP) as a requirement of the Sustainable Planning (Infrastructure Charges) and Other Legislation Amendment Act 2014 (SPICOLA 2014). While the scope of this Plan does not extend to LGIP inclusions, the open space classification system described, and the open space analysis will contribute to Council's LGIP for public parks and land for community purposes. Development of the LGIP is a separate process requiring further detailed analysis and application of the framework provided in the Plan.

Policy/Local Law/Delegation Implications

The Plan outlines two (2) additional policies to guide decision-making and Council processes. The new policies are aimed at assisting the community and user groups to navigate and obtain efficient responses from Council.

New policies recommended:

- Community and Commercial Use of Council Land to guide individuals and groups on issues such as: approval and building on Council land, donating structures/assets to Council, use by sporting bodies, welfare organisations, commercial businesses etc.
- Public Art in Open Space to activate parks and open spaces via murals, light projections on buildings, sculptures etc.

With regard to delegation implications, the Plan recommends clarifying the process for sport, recreation and community organisations to obtain support letters from Council when seeking external funding for projects, particularly for facilities and infrastructure proposed for construction on Council owned or managed land. This is aimed at ensuring projects supported align with Council's adopted strategic, master, operational and other relevant plans.

Asset Management Implications

The sustainability of open space and sports facilities must be considered in the provision of future open space, with an important component being Council's ability to fund, operate and maintain the network and assets.

A tiered hierarchy of open spaces within the South Burnett has been proposed, in order to appropriately plan for the future sport and recreation needs of each segment of the community.

The Plan proposes an open space classification and hierarchy based around local and town level sport and recreation facilities (as the core open space). Indicative embellishment standards (facility inclusions) for each of these five (5) classifications of park are provided to classify existing facilities and to guide future development and upgrade. Parks should be developed with appropriate facilities and embellishments to suit their intended roles and functions.

By applying the hierarchy to existing parks and identifying key embellishments for parks, Council can critically analyse existing parks and assets to determine those suitable for disposal and thus cease depreciating those assets, potentially improving Council's operational budget 'bottom line', as well as approaching asset renewal and replacement in a more considered and strategic manner.

Report

Council recognises the community benefit that recreation and sport contributes to residents of and visitors to the, South Burnett Regional Council (Council). As such Council is committed to the development of a strategic plan to guide investment in parks, recreation and open space management over the next 10 years.

Council was successful in securing funding from State Government through a partnership application between South Burnett and North Burnett Regional Councils and the Cherbourg Aboriginal Shire Council. The funding was provided to develop individual regional Plans and an overarching plan for the Wide Bay Burnett region.

In August 2017, Council commissioned ROSS Planning Pty Ltd to assist Council in the development of the Sport and Recreation Infrastructure and Strategic Plan. Over the past 15 months, a comprehensive methodology has been implemented to inform the Plan including: undertaking park and facility audits, gathering and analysing statistical data; reviewing existing relevant plans and documents; conducting comprehensive community consultation including surveys, interviews and group meetings; and comparing national and state trends with South Burnett trends.

The content of the draft Plan is comprehensive explaining the methodology clearly, critically analysing Council's current management and resourcing as well as articulating the recommended future strategic direction. A detailed Implementation Plan summarises recommendations for easy reference.

Three (3) key values have been communicated by the community regarding provision and management of open space, recreation and sport:

- Appreciation of and interaction with the natural environment;
- A place that appeals to all ages where you can visit with family and friends and enjoy

social interaction; and

- A place where one can participate in a variety of activities and experiences.

The fundamental directions recommended in the draft Plan aimed at achieving the strategic direction are:

- Walking and cycling for short, medium and long trips;
 - Shared pathways connect high quality recreation parks with residential areas and key destinations (e.g. shops, schools);
 - Inclusion of shade is an essential elements of pathway design and construction (retention of existing and planting new trees); and
 - Trails connecting towns and villages, along rail trails and within natural areas including State and National Parks are identified and promoted.
- Outdoor recreation:
 - Strategically position the KKRT (particularly the South Burnett Rail Trail section) as a state and nationally recognised destination;
 - Strategically position Bjelke-Petersen Dam and Lake Boondooma as land-based and water-based outdoor leisure and adventure destinations;
 - Recreation activities provide by natural areas and waterways are recognised as fundamental components of Council's infrastructure network;
 - Further establish partnerships with National Parks managers to facilitate greater public access and promotion; and
 - Access to appropriate water-based and nature-based recreation opportunities are promoted.
- Open space and play:
 - Provide feature high quality recreation parks with a variety of play experiences that cater for all ages by upgrading a number of existing local level facilities;
 - Play experiences should complement and embrace the surrounding natural environment; and

- Shade is provided in key activity areas, in green corridors and along walk and cycle routes.
- Informal recreation and physical activity:
 - Continue to maintain (and renew/replace) wheeled recreation device facilities (skate parks); and
 - Facilitate physical activity programs, community programs and community events across the open space network.
- Sport:
 - Sport parks are developed to a standard where players, officials and spectators can enjoy quality experiences at the facility; and
 - Close liaison between Council and sporting organisations is maintained.
- Community halls and activity spaces:
 - Activate community halls and activity spaces to ensure sustainable use.

Emerging Trends

The draft Plan includes recommendations to assist Council keep pace with changing participation patterns in recreation at a community level. Moves toward non-organised structured sport, increased use of technology and increased time pressures are all contributing to how people recreate. In response to some of these changes, open space planning is beginning to take a new direction with a growing trend towards more challenging and imaginative play for all age groups at the one location.

The South Burnett's population is ageing with the impact on open space including the need for wider pathways, improved access for mobility impaired, more lighting, shaded seats for resting and increased use of mobility scooters.

National participation rates in organised sport have been declining for a number of years as participants move toward more social sport and informal recreation. Other trends impacting on sport include the extending lengths of pre-season and season fixtures, making sharing of field space more difficult. The draft Plan recommends additional master planning to allow sharing of ancillary facilities (e.g. change rooms and toilets) as well as upgrades to irrigation and lighting, and limited expansion to accommodate junior participation.

Recreation, Open Space and Sport Analysis

For each planning area (town or village) the draft Plan considers the social, demographic and environmental characteristics of the area, the location, activities (or experiences) and embellishment of existing open space facilities and preferred outcomes for that planning area.

Of particular note is the recommendation to rationalise part of or entire parcels of open space land in some of the towns and villages in the South Burnett region. It is important to recognise that the term rationalise may mean repurposing to an alternative use, 'planting out' with trees to reduce maintenance in the long term, sale or transfer of ownership, not replacing current assets at the end of useful life or changing management of the land to reduce ongoing operational costs.


Adoption of Plan

This report presents and seeks adoption of the Plan

Sport and Recreation Infrastructure and Strategic Plan 2018-2028

Summary of changes 04/12/2018

PG 6	Population Figures changed to 32168 as per 2016 census	
PG 8	Regionally Significant – wording removed	
PG 14	Toowoomba – word added	
PG 20	Capital Letters – changed	
PG 41	Demolish the third court - removed	
PG 53	Council-Wide – Added word Nanango (all Council owned pools	
	now listed)	
	Kingaroy – Added word Support the	
	Nanango – Reconstruct the Nanango Netball court wording	
	(removed) and change to Support Nanango Netball Club with	
	further development of court and facilities.	
PG 62	Capital Letters Needed – Rail Trail – changed word to KKRT	
PG 66	K46 – Carew Park – changed wording	
	K47 – Earle Park – new to document	
PG 74	N17 - wording changed - redevelopment of existing grass	
	courts	
PG 87	W17 – changed wording from remove to review	
PG 88	Current Population changed from 633 to 836 as per census 2016	
PG 91	Current Population changed from 217 to 61 as per census 2016	
PG 92	KU2 - Wording removed – Rationalised the third court	
PG 94	Map amended (Hall & Sports Ground)	
PG 95	Green space removed from bottom of map	
PG 98	7km from Murgon removed – replace with 7 km from Wondai	
PG 98	Map amended – (Hall & Sports Ground)	
PG 99	Removed wording swimming pools	
PG 100	Removed wording swimming pools	
PG 107	CW2 – Wording changed	
PG 109	CW23 – HTLS – Wording added	
PG 116	Apex Club wording removed	
PG 118	N17 - wording changed – redevelopment of existing grass	
	courts	
PG 119	M8 – wording changed to Murgon Swimming Pool	
PG 121	KU2 - Wording removed – Rationalised the third court	
PG 120	W7 & W8 – Netball Club removed as project leader	
PG 122	H1- removed word swimming pool	
PG 123	P3 – removed word swimming pool	







recreation open space and sport specialists

This report has been prepared by:

ROSS Planning Pty Ltd ABN 32 508 029 959 Upper floor, 63 Bay Terrace Wynnum QLD 4178

PO Box 5660 Manly QLD 4179

Telephone: (07) 3901 0730 Fax: (07) 3893 0593

© 2018 ROSS Planning Pty Ltd

This document may only be used for the purpose for which it was commissioned and in accordance with the terms of engagement for the commissions. Unauthorised use of this document in any form whatsoever is prohibited.



South Burnett Regional Council

Mayor's Foreword

There has been an enormous effort contributed by Council officers, Councillors and the community in developing the 10 year plan to guide the support and development of sport and recreation opportunities across the South Burnett region.

The Sport and Recreation plan provides a strategic approach to sustainably deliver diverse opportunities for residents and visitors while reflecting changing community needs and demographics. The plan has been developed to assist Council in preparing future budgets, quickly evaluate community requests, and ensure shovel ready projects when funding becomes available. Ultimately it provides data and direction to ensure Council is making informed decisions with a strategic focus. Other Council planning processes have been taken into consideration during the development of the plan to ensure actions and recommendations align with Council's over-arching Corporate Plan and strategic direction.

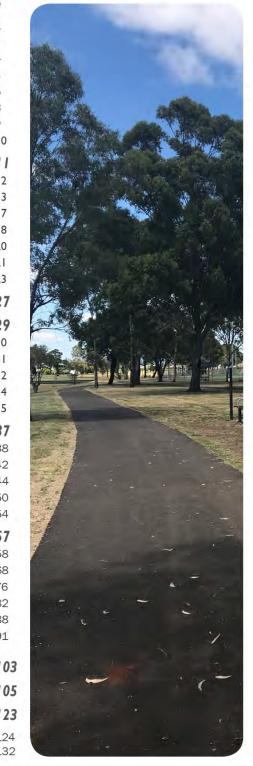
Sport and recreational facilities create the opportunity to contribute to well-being and healthy living for our residents. We want this plan to meet current and emerging needs as well as repurpose spaces that could be considered for other recreational purposes.

The ultimate goal of the plan is to create a strategic network of sport and recreation parks across the South Burnett to meet the needs of the community as it develops and changes over the next 10 years, and that can be sustainably managed to a standard encouraging active use by residents and visitors.

Mayor Keith Campbell

Table of contents

Section I -	Background	1
Purpose and sco		2
	nputs and outputs	3
Defining key teri	ms (glossary)	4
Benefits of physi		5
South Burnett co		6
Understanding C		8
	olvement in decision making	9 10
Asset and projec	승규는 것은 것을 잘 다 한 것 같아. 것은 것 같아요. 말 것 같아.	
Section 2 -	South Burnett Regional Council	11
Council's achieve		12
Current supply of Positioning - con	nmunity service obligations	13
Strategic directio		18
Engagement sum		20
Key issues		21
Open Space Clas	ssification	23
Section 3 -	State Government priorities	27
Section 4 -	Emerging trends	29
Open space/play	trends	30
Informal recreat	ion/physical activity trends	31
Sporting trends		32
Outdoor recreat		34
Community halls	s and activity spaces	35
Section 5 -	Analysis of recreation and sport	37
Council-wide an		38
	physical activity analysis	42
Outdoor recreat	ion analysis	44
Sport analysis Community halls	s and activity spaces analysis	50 54
	Community - town and village priorities	57
Section 6 - Kingaroy	Community - town and vinage priorities	58
Nanango		68
Murgon		76
Wondai		82
Blackbutt		88
Villages		91
Section 7 - L	ocal Government collaboration	10
Section 8 - In	mplementation Plan	10
Section 9 - A	ppendices	12
	Open space typologies and levels of service Outcomes of community consultation	124 133





This page has been left blank intentionally

Section one - Background

Purpose Scope Approach Defining key terms (glossary) Plan inputs and outputs Benefits of physical activity Understanding Council's role Community involvement in decision making Asset and project management



SOUTH BURNETT REGIONAL COUNCIL

Page 222

Purpose

South Burnett Regional Council sought to develop a Sport and Recreation Infrastructure and Strategic Plan (the Plan) to provide a current status of sport and recreation facilities and usage, and develop a strategic plan to sustainably deliver diverse opportunities for residents and visitors. Additionally, the Plan will address recent trends and reflect changing community needs and demographics.

The Plan's development coincided with similar planning processes for neighbouring Cherbourg Aboriginal Shire Council and North Burnett Regional Council providing opportunities for strategic collaboration across the three Councils. In addition, the Wide Bay Burnett Regional Organisation of Councils (WBBROC) developed a regional plan to identify regionally significant opportunities to support sport and recreation.

A successful open space network and quality sport and recreation facilities are the result of considerable planning and an understanding of local influences (recreation preferences and demographics). This Plan is based on the foundations that consider and embrace these matters. It has been developed giving thought to what we know about the LGA's open space, an understanding of local preferences to different open space types and functions and Council's (and the community's) capacity to deliver the infrastructure.

The Plan will assist Council in preparing future budgets, in quickly evaluating community requests, and in ensuring shovel-ready projects for when funding becomes available. Additionally, it will provide data and direction to ensure that Council is making informed decisions with a strategic focus, rather than ad-hoc reactions to immediate issues.

The Plan will provide realistic actions and solutions that reflect Council and community resources, and contribute to increased sport and recreation participation (and community health and well-being).

Scope

The Plan focuses on Council owned and/or managed public open space (community land, Crown land under Council control and road reserve). However, natural areas (including State Forests and National and Conservation Parks), have been considered for their role in providing for nature-based recreation and tourism while privately-owned sport facilities have also been included given the pressure they take off Council for provision. The information and analysis contained in the plan will contribute to development of Council's Local Government Infrastructure Plan (LGIP) for public parks and land for community purposes, acknowledging further work is required to deliver the infrastructure plan.

This Plan does not necessarily provide detailed analysis of each individual Council reserve nor detailed operational actions. However, it provides strategic guidance on key identified issues from the open space network and includes actions to encourage opportunities for increased participation in sport and recreation by a broad cross-section of the community.

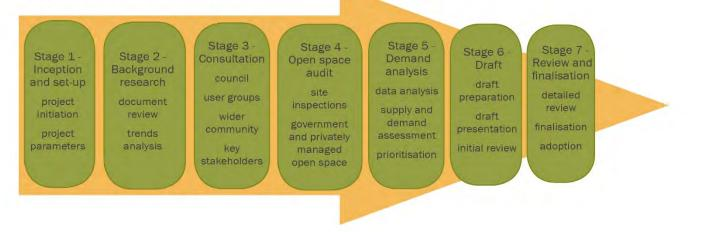
Information contained within this Plan is based on an audit and assessment of the Council's open space network and recreation facilities, and is a snapshot in time only. This information is accurate as at February 2018. Any open space and/or recreation facility developments or data updates since this time may not have been taken into account.

Wide-ranging engagement was undertaken to ensure community and Council perception and preference assisted to identify demand. A summary of the engagement strategy and key outcomes is included in a separate section.

It is also essential that Council is open and honest with the community regarding what it can afford to build and maintain and what the community will be required to contribute in order to provide sport and recreation opportunities. Innovative and pragmatic funding models and clear funding responsibilities need to be applied to deliver the Plan.

Approach

The methodology used in the development of this Plan has been broken down into seven stages. The figure below shows the sequential development of the project. The information gathered and generated throughout this process provides the various outputs required to produce a robust quality Plan.



Plan inputs and outputs



South Burnett Regional Council

Defining key terms (glossary) For ease of reference, key terms and their definition have been provided below as these terms may be new, uncommon or

specialised to the reader, as they relate to sport and recreation strategic planning.

Active recreation	recreation activities that require physical exertion but are unstructured, that is not part of a competition	
Australian Bureau of Statistics (ABS)	independent statistical agency of the Government of Australia	
Census	an official count or survey of a population	
CPTED	crime prevention through environmental design outlines how physical environments can be designed to lessen the opportunity for crime	
Embellishment	services, facilities and infrastructure that allow a recreation or sport park to be used for its intended purpose e.g. turf irrigation, goal posts, shelters, picnic table and chairs, playgrounds, change rooms	
Local Government Infrastructure Plan (LGIP)	part of Council's planning scheme that identifies plans for trunk infrastructure necessary to service urban development at a desired standard of service in a coordinated, efficient and financially sustainable manner	
Master Plan	a planning outcome providing a vision for a site, identifying what it should look like and how it should function into the future. It establishes a strong and consistent direction, providing a framework for ongoing improvement	
Open space	council-managed land and water bodies that are broadly available for public recreation, pedestrian and cycle movement, sport or for nature conservation purposes. Open space is the over-arching term for sports parks and recreation parks.	
Outdoor recreation range of unstructured activities undertaken in more natural settings that are not reliant infrastructure		
Passive recreation	range of unstructured activities and social interactions undertaken for enjoyment, relaxation, and mental health, with limited physical exertion	
Queensland Parks and Wildlife Service (QPWS)	business unit of the Queensland State Government Department of Environment and Science	
Rail Trail	rail trails are shared use paths for walking, cycling and horse riding, created on railway corridors that are no longer used for rail transport.	
Rationalise	re-purposing as an alternate use, 'planting out' with trees to reduce maintenance, sale of the land or returning the land to the State	
Recreation park	settings for informal recreation and social activities that enhance physical and mental health through activity that provides relaxation, amusement or stimulation.	
Reserves	crown land (typically owned by the State Government) managed as open space. May include sports parks, recreation parks and showgrounds.	
Sport	a range of structured activities capable of achieving a result requiring physical exertion and/o skill, that is competitive or training for competition	
Sport park designed to primarily support a range of formal structured sport activities such as competent physical skill development and training. These parks are designed to accommodate the plasurface and infrastructure requirements of specific sports		
Universal Design	the design and composition of an environment so that it can be accessed, understood and used to the greatest extent possible by all people regardless of their age, size, ability or disability	
Wide Bay Burnett Regional Organisation of Councils (WBBROC)	Wide Bay Burnett Regional Organisation of Councils Inc (WBBROC) was formed in 1999 to represent the interests of councils in the region including: Bundaberg, Cherbourg, Fraser Coast, Gympie, North Burnett and South Burnett	

Benefits of physical activity¹

Regular physical activity is one of the most important influences on personal health. Physical activity levels directly affect physical and mental health as well as contributing to social, economic and environmental benefits. The natural areas and open space network in South Burnett influences physical activity levels of residents and visitors by encouraging recreation in parks and public places.





- 1.1 reduced risk of chronic disease
- 1.2 reduced risk of developing and dying from a variety of cancers
- 1.3 prevention of weight gain when coupled with healthy nutrition and improved weight management
- 1.4 reduced risk of osteoporosis and osteoarthritis
- 1.5 increased energy
- 1.6 improved sleep quality
- 1.7 improved mobility flexibility and functional ability
- 1.8 reduced risk of falling and fracturing bones

2.0 Mental health

- 2.1 prevention and treatment of anxiety and depression
- 2.2 stress reduction
- 2.3 improved mood and sense of well-being
- 2.4 improved concentration, enhanced memory and learning and better performance
- 2.5 increased vitality, psychological well-being and improved body image
- 2.6 improved cognitive functioning including motor function, cognitive speed, auditory and visual attention

3.0 Social benefits

- 3.1 improved family and community connectedness
- 3.2 development of communication, interpersonal, leadership and cooperation skills
- 3.3 creation of friendships
- 3.4 lessons on how to deal with winning and losing
- 3.5 better concentration at school and improved academic performance
- 3.6 reduction in unhealthy behaviours (such as tobacco smoking, drug use)
- 3.7 prolonged, independent living

4.0 Economic benefits

- 4.1 creation of employment in the sport, recreation, fitness and tourism industries
- 4.2 attraction of tourism through destination marketing and recreation activities
- 4.3 reduction in household expenditure when choosing active transport options (walking and cycling)
- 4.4 support for local businesses when pedestrian and cyclist activity is improved through creation of
 - spaces and places encouraging physical activity

5.0 Environmental benefits

53

- 5.1 reduced stormwater runoff through on site capture in open spaces
- 5.2 lower daytime temperatures in large shaded parks compared with surrounding streets
 - reduced air pollution and greenhouse gases through fewer cars on the road
- 5.4 reduced impacts of road infrastructure when short trips are walked or cycled instead of driven
- 5.5 improved local neighbourhood amenity when traffic is reduced

Center for Disease Control and Prevention, 2018. Australian Government Department of Health, 2017. AUSPORT, 2001. WA Department of Local Government, Sport and Cultural Industries, 2018





5

1

The South Burnett community Steady population growth

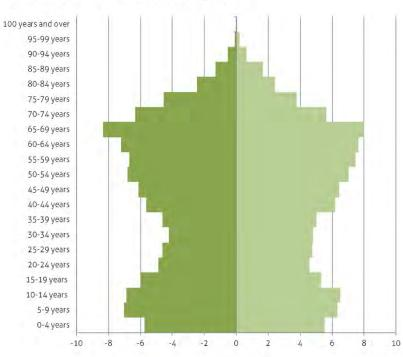
The estimated resident population of South Burnett was 32,186 in 2016. Population projections developed by the State Government in 2012 project that South Burnett will be home to 36,439 residents by 2026 (low series). This represents an additional 3,692 residents over a ten year period, or low steady growth.

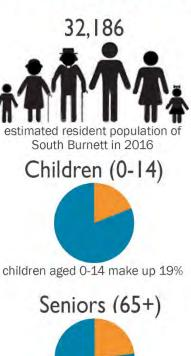
Year	2011	2016	2021	2026	2031
Population (recorded/ projected)	31,803	32,186	35,283	36,439	37,599

Age and life cycle stage

The median age of the South Burnett population is 45, which is significantly older than the Queensland median of 37. The population pyramid from the 2016 census shows that South Burnett has an aging population, with a high proportion of people already at retirement age. There is also a reasonably high proportion of children. The middle cohort is smaller, likely due to young adults migrating to metropolitan areas for tertiary education and employment. The age profile of the community helps in understanding the types of recreation opportunities that will be most in demand in the future.







seniors aged 65+ make up 23%

45 median age

\$925

median weekly household income

5.5% Aboriginal and/or Torres Strait Islander people

8,511 families in South Burnett 1.9 children per family with children

Family status and household structure

Of the families in South Burnett, 33.8% were couple families with children, 47.9% were couple families without children and 16.9% were one parent families. Of single parents, 19.8% were male and 80.2% were female.

Of household structures, family households were the most common at 68%, followed by single person households (28.2%) and group households (3.5%). The number of single person households in South Burnett is much higher than the state average of 23%. One contributing factor could be the greater number of people at retirement age.

Ethnicity indicators

9.1% of the population were born overseas, and 3.4% came from countries where English was not their first language.

The most common birthplaces outside of Australia were the United Kingdom, New Zealand, the Philippines and Germany. The largest group of non-English speaking country of birth is the Philippines.

Physical mobility barriers

9.1% of the population reported a need for assistance to undertake core activities. These activities include self-care, mobility and communication, because of a disability. This is an indicator of health/mobility barriers to accessing sport and recreation.

single person households an er family households

Understanding Council's role

South Burnett Regional Council is committed to supporting the community to be healthy and active. This Plan reconfirms Council's endeavours to work in partnership with community organisations, private providers and government agencies to achieve shared goals.

It is important for Council to be clear about its role and the role of other organisations in the provision of recreation and sport to the community. Council's role is explored in more detail below.

Strategic direction

Council's role is to take a long-term view to planning sustainably for the provision of recreation opportunities through:

- » planning scheme and LGIP provisions
- » strategic planning and partnership development
- » policy development
- master planning for open space, active transport, infrastructure and facilities
- » sustainable asset management practices.

Research and trend identification

Strategic direction requires evidence-based planning and policy development. Council has a responsibility to ensure its decision making is based on research including:

- » social planning and demographics
- » community specific research.

Partnerships and advocacy

Collaboration, co-operation and forming strategic partnerships with government, business and community sectors to support the provision of recreation and sport to the community including:

- » identifying key stakeholders in the provision of recreation and sport and building and maintaining strong working relationships that are action and results driven
- encouraging and supporting community organisations to increase awareness of their products and services to the community
- » supporting funding applications by organisations that are consistent with Council's strategic direction
- » developing strong relationships with state and federal government departments including:
 - Department of Public Works and Housing (formerly National Parks, Sport and Racing)
 - Queensland Health
 - Department of Transport and Main Roads
 - Department of Education and Training.

Financial support

Council provides strategically targeted funding opportunities to community organisations and individuals to support the provision of recreation and sport including:

- » rate concessions and subsidies
- » community and event sponsorship
- elite performance grants for state and national representation
- » physical and healthy programs and activities sponsorship
- » provision of equipment and resources via in-kind sponsorship
- unique projects or programs aimed at building capacity to deliver services activities and programs
- public liability insurance grants and subsidised hire of Council facilities including hall hire.

Provider and facilitator

Council delivers services to meet community, recreation and sport club's needs by:

- undertaking community consultation to inform strategic direction and policy position
- » providing quality sporting grounds that are under lease, licence or user agreements with Council
- » providing a range of recreation parks catering for all age groups across the LGA
- providing regional recreation parks and corridors providing outdoor recreation facilities, opportunities and events.

Community involvement in decision making

While this Plan provides Council with strategic direction for the provision of recreation and sport over the next 10 years, further information sharing, consultation and involvement of the community in decision making will be necessary. Council will need to determine the level of public participation in decision making and communicate this clearly to provide appropriate opportunities for input and feedback as well as being able to confidently make and act on decisions for the benefit of the whole community.

An example framework is provided below that may assist Council determine different levels of public participation depending on the goals, time frames, resources and levels of concern in the decision to be made. Importantly, the spectrum below clearly defines the 'promise' being made to the public to clarify expectations and promote transparent decision-making. The *Public Participation Spectrum* was developed to help define the public's role in any public participation process, by the International Association for Public Participation Federation¹.

1	International Association for P	olic Participation (IAP2) Interr	national Federation 2014
---	---------------------------------	----------------------------------	--------------------------

	INFORM	CONSULT	INVOLVE	COLLABORATE	EMPOWER
GOAL	To provide the public with balanced and objective information to assist them in understanding the problem, alternatives, opportunities and/or solutions	To obtain public feedback on analysis, alternatives and/or decisions	To work directly with the public to ensure that public concerns and aspirations are consistently understood and considered	To partner with the public in each aspect of the decision including the development of alternatives and the identification of the preferred solution	To place final decision making in the hands of the public
	We will keep you informed	We will keep you informed, listen to and acknowledge concerns and aspirations, and provide feedback on how public input influenced the decision	We will work with you to ensure your concerns and aspirations are directly reflected in the alternatives developed and provide feedback on how public input influenced the decision	We will look to you for advice and innovation in formulating solutions and incorporate your advice and recommendations into the decisions to the maximum extent possible	We will implement what you decide

South Burnett Regional Council

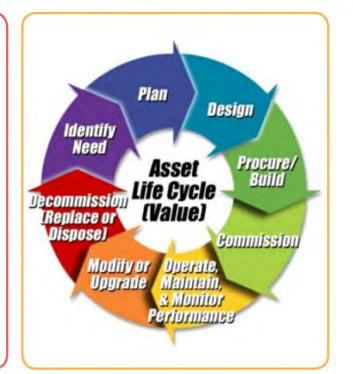
Asset management

Development of asset management plans for *parks* and open space and buildings and other structures (or similar) has commenced and will provide Council with an opportunity to have an honest and robust discussion with the community regarding the Level of Service (LOS) the community expects from the open space network, and the Cost of Service (COS) to deliver on those expectations.

This Plan identifies 'need' at a strategic level and provides recommendations regarding desired standards of service (DSS) as a basis for development of Council's *Local Government Infrastructure Plan* (*LGIP*) for public parks and land for community facilities. The DSS can also be used to establish the LOS for asset management purposes (type of park and embellishments).

The asset management cycle is continuous and at it's core aims to achieve the highest value for money from assets providing services to the community. This Plan should be referred to when developing relevant asset management plans.





Project management

Council demonstrates that it has established systems and strong skills in project management. Community members and organisations can benefit from these skills.

This Plan identifies the need to ensure sound project management practices are followed for projects in recreation and sport parks to build the capacity of the community to manage projects to a high standard.

Project management consists of distinct phases and Council can use these to partner with the community and communicate required steps to achieve the best outcomes. Project management phases include:

- » Initiation identify stakeholders and involve them
- » Planning involve users in concept and detailed design
- » Executing construction and commissioning
- » Monitoring and controlling tracking progress and making minor adjustments during works
- » Closing and evaluating documenting and learning for continuous improvement

Section two - South Burnett Regional Council

Council's achievements Overview of recreation sites Positioning - community service obligations Strategic direction Engagement summary Key issues Open space classification



SOUTH BURNETT REGIONAL COUNCIL

Page 232

Council achievements

Sport, recreation and open space plays a vital role in enhancing quality of life. Appropriately planned, developed and managed open space provides numerous opportunities to improve the health and wellbeing of individuals and the community, as well as bringing people together to develop social networks and friendships.

In 2010 Council developed the South Burnett Healthy Communities Plan (2010) with the 'primary purpose of improving the health and community outcomes in the South Burnett Regional Council area'¹. The plan included strategic goals and objectives covering strategic planning, infrastructure and facilities, programs and services, promotion and awareness and healthy eating. Major achievements of Council from the Healthy Communities Plan relevant to the current planning process include:

- » design and construction of the Kilkivan to Kingaroy Rail Trail
- » development of a master plan for Memorial Park, Kingaroy and commencement of implementation
- » development of a master plan for Pioneer Park, Nanango and commencement of implementation
- » further development of recreation and camping facilities at BP Dam and Lake Boondooma
- » installation of exercise stations on key walk/cycle paths
- » implementation of some of the key walk/cycle connections identified in the Kingaroy Shire Sport and Recreation Plan 2007
- » service, tenure and management review of public swimming pools
- » development of a main town park in Murgon
- » construction of a skate park in Murgon
- » improvements to the skate park in Wondai.

Council has developed a community plan to inform a range of strategic and operational planning documents. All of the recommendations of this Plan link with the themes, and will assist achieve the goals of, the *South Burnett Community Plan 2032*:

- » enhancing our community life
- » enhancing our environment
- » building our economy
- » decision making and implementation.

The overarching vision of the community plan underpins the strategic direction provided by the Sport and Recreation Infrastructure and Strategic Plan:

'In 20 years time, the South Burnett will be a friendly region of connected communities that celebrates its heritage and enjoys a country lifestyle with sustainable development and growth.²

South Burnett Healthy Communities Plan 2010

2 South Burnett Community Plan 2032

Current supply of places

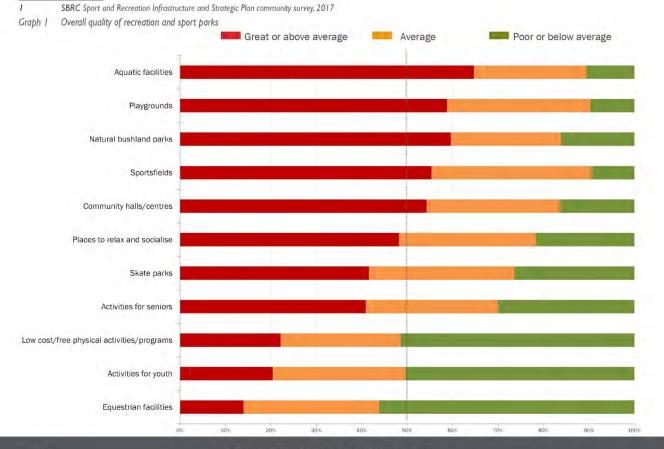
Council has an in-depth knowledge of its individual communities and can influence recreation and sport participation outcomes through its role as a strategic and land-use planning authority, a provider and manager of facilities and services, and a community leader.

Open space network

Community engagement to inform this Plan included a community survey. Survey responses revealed that Council has created an environment where:

- » 66% of respondents visit the open space network once a week or more
- » 90% of respondents view open space as important or very important
- » 84% of respondents perceive recreation, sport and open space as a high or very high priority for Council¹.

During the development of this Plan, residents were asked to rate the overall quality of the recreation and open space opportunities/facilities in the LGA. While the results above note that the open space network is well-used and is considered an important priority, respondents indicated mixed satisfaction in quality. Combined satisfaction ratings of *great* and *above average* of at least 55% (see graph below) were noted for aquatic facilities, playgrounds, natural bushland parks, sports fields and community halls/centres. However, respondents were generally displeased with the Council's equestrian facilities, activities for youth, lack of low cost/free physical activities/programs, activities for seniors and skate parks. Places to relax and socialise were also rated as below average by the majority of respondents. It is important to critically analyse these results as they represent expressed opinions and may not accurately reflect the provision of facilities and activities.



South Burnett Regional Council

Outdoor recreation

In addition to the network of recreation and sport parks available to residents, there are rail trails, lakes, dams, waterways, as well as national, state and conservation parks and forests providing a range of outdoor recreation opportunities. Council has an opportunity to leverage these natural assets in addition to the open space network it manages directly, to extend the recreation, nature-based and ecotourism opportunities available to residents and visitors.

Rail trail

Sections of both the Kilkivan to Kingaroy Rail Trail (KKRT) and the Brisbane Valley Rail Trail (BVRT) run through the South Burnett LGA, with the KKRT being deliberately designed to complement, and not conflict with, the BVRT.

The Kilkivan to Kingaroy Rail Trail (KKRT) is a unique and valuable recreation corridor extending for 88km winding through picturesque rural and agricultural landscapes, and connecting several villages, towns, recreation parks, public spaces, natural areas and water features. The Murgon to Kingaroy section, referred to as the 'South Burnett Rail Trail', is managed by South Burnett Regional Council and the Kilkivan to Murgon section is managed by Gympie Regional Council. Access points (trail heads) at each town are located at the former train stations with varying facilities and services such as car parking, toilets, water, shops, pubs, cafes, visitor information centres and accommodation (dependent on the location). Interpretive signs tell historical stories of the railway at key locations.

The 'South Burnett Rail Trail' (Murgon to Kingaroy section) has a sealed surface making it highly accessible and use by residents and visitors for walking and cycling has been steadily increasing after construction was completed in August 2017 and its official opening in September 2017. As a recreation and transport route, the KKRT contributes to the livability and connectivity of South Burnettt towns and villages, supporting walking and cycling as safe and realistic transport options for people of all ages, and particularly those living in villages not far from larger towns. For example, youth living in Memerambi can travel independently to Kingaroy, 11km along the rail trail, to use the skate park, access the cinema, meet friends at McDonalds, attend sport training or competition or attend high school or TAFE for further training and education. Horses and dogs are not permitted on the Murgon to Kingaroy section of the rail trail.

The BVRT follows the disused Brisbane Valley rail line and commences at Walkuraka Station near Ipswich, to Yarraman. The section between Toogoolawah and Moore has recently been constructed, completing 148km of recreation trails. The BVRT passes through Benarkin and Blackbutt in the South Burnett LGA with these communities benefitting from tourists and promotion.

The KKRT is part of the Theebine to Kingaroy rail corridor which is 131km long and has the potential to connect to the Brassall Bikeway, BVRT and Bicentennial National Trail. If developed, the rail corridor would provide a continuous recreation trail extending 350km from Ipswich to the Sunshine Coast passing through villages and towns in Somerset, Toowoomba, South Burnett and Gympie local government areas².



Lakes, dams and waterways

Within the South Burnett there are lakes, dams and waterways providing extensive outdoor recreation opportunities including nature appreciation, camping, swimming, canoe/kayaking, fishing and motorised boating activities, for example. Access to these water features typically requires walking along trails providing complimentary recreation experiences.

Council is one of six LGA members of the Wide Bay Burnett Regional Organisation of Councils (WBBROC), which has produced the *Water Trails of the Wide Bay Burnett* brochure. For the South Burnett, this document highlights inland freshwater rivers and creeks, lakes created by dams and wetlands including:

- » Broadwater Reserve
- » Coomba Falls
- » Ficks Crossing
- » Goodger Wetland
- » Gordonbrook Dam
- » Lake Barambah and Bjelke-Petersen Dam
- » Lake Boondooma
- » Wooroolin Wetland.

The Plan examines the available water-based recreation opportunities and provides strategic recommendations to enhance access, recreation experiences and promotion both locally and as tourism destinations.

National, state and conservation parks

State Forests as well as National and Conservation Parks exist within easy access to many villages and towns within the South Burnett and include opportunities for outdoor recreation. The increasing trend in unstructured activities compared with traditional activities such as sport, is leading more people to explore natural areas and 'get back to nature'. South Burnett's location within easy driving and flying distance from South East Queensland provides an opportunity to 'package' the diversity of recreation opportunities on offer for promotion locally and to visitors for either weekend getaways or longer stays. The formation of partnerships and commitment to a collaborative approach with relevant land managers will be required to maximise outdoor recreation opportunities and benefits while protecting natural area ecological and biodiversity values.



South Burnett Regional Council



Overview of recreation sites in the South Burnett



Positioning - Community service obligations

Interviews with Council officers, discussions with individuals and user group representatives, and community survey outcomes appear to paint a picture of where recreation, open space and sport might be positioned within Council. Competing demands on limited resources result in challenging decision-making and prioritisation, and the provision of quality opportunities in recreation, open space and sport can at times be perceived as a lower level community service obligation, compared with roads, waste, water and wastewater management.

Inspections of existing facilities highlights the extensive breadth of the open space network and that a range of park embellishments are nearing the end of their useful life and/or in need of replacement. Further, there is an identified need for additional shade, improved connectivity of walk and cycle paths and identifying key town parks to avoid Council resources being stretched across competing demands and to ensure parks are fit-for-purpose.

Role clarification

The role of recreation, open space and sport planning and provision appears split amongst a number of areas of responsibility within Council. Officers across the areas of natural resource management, sport and recreation, property, and economic development and tourism all appear to be involved in this area without necessarily communicating effectively with one another when appropriate. A clear example of this is the natural resource management team having little influence on marketing and promotion of recreation opportunities and facilities at Bjelke-Petersen Dam and Lake Boondooma.

It is important to identify all Council staff impacted by service and program delivery and involve them in planning and decision making. This will increase efficient use of limited Council resources (staff and material/ financial). Similarly, clarifying the first 'point of contact' for community, sport and recreation organisations within Council requires review as most groups reported uncertainty regarding who in Council to contact when seeking assistance. In many cases, when pressed, club members stated they contacted their local Councillor. While Councillors can provide a conduit to Council administration, it is not the most efficient means for clubs to access assistance. It can also divert Councillors from their core role of strategic planning and policy development, involving them in operational matters.

Planning and delivery

The planning and delivery of recreation, open space and sport opportunities has inherited legacies from local government amalgamations ten years ago. It is not uncommon for parochialism to surface and the 'squeakiest wheel' often gains traction with Council regardless of the actual level of demand.

This Plan will be the means to ensure that accurate demand-driven planning remains the focus for Council provision of recreation and sport outcomes.

The Plan outlines a need for Council to focus resources to support recreation activities with the highest participation rates including walking/bushwalking, recreational swimming, playing in the park, fishing, canoe/kayaking and cycling. Future development of playgrounds needs to continue to include a wide range of elements such as nature play, challenging climbing activities, opportunities to crawl and hide, active play such as ball rebound walls and bike activity tracks, and more contemplative areas for role play.

Further, the Plan highlights the need for far greater delivery and promotion of outdoor recreation opportunities. With a quality network of rivers, creeks and lakes and nearby access to renowned National and Conservation Parks and State Forests, the LGA is wellpositioned as a hub on the fringe of SEQ for outdoor recreation activities and enthusiasts.

Policies and procedures

Council has existing policies to support delivery of recreation, sport, and event services and programs, and has in place formal lease, license and user agreements where appropriate. Council's considerable effort in this area needs to be recognised and supported in turn by the community.

Amendments to policies are recommended to:

- require community, sport and recreation organisations to update contact details for the Community Directory via Council's website at least annually
- » require community, sport and recreation organisations to acknowledge SBRC as a sponsor for any grant, in-kind or subsidy assistance received including appropriate media promotion
- » require promotion of community, sport and recreation events via Council's online events calendar to improve awareness and encourage social connection.

The Plan also outlines two new policies to help the community and user groups to understand Council processes and resource constraints:

- Community and commercial use of Council land
- » Public art in open space.

Strategic direction

Recreation and sport play an important role in achieving the community's aspirations and priorities for the future. It is important that the community's current and future values (balanced against resource realities) guide the provision and management of Council's open space network. The three key values, as identified throughout the Plan, include:

- » appreciation of and interaction with the natural environment
- » a place that appeals to all ages where you can visit with family and friends and enjoy social interaction
- » a place where one can participate in a variety of activities and experiences¹.

I SBRC Sport and Recreation Infrastructure and Strategic Plan community survey, 2017

Fundamental directions

The following directions are seen as fundamental in responding to the key values and guiding the overall open space network to provide recreation and sport opportunities at a strategic level:

- 1 Walking and cycling for short, medium and long trips
- a shared pathways connect high quality recreation parks with residential areas and key destinations (e.g. shops, schools)
- b inclusion of shade is an essential element of pathway design and construction (retention of existing and planting new trees)
- c trails connecting towns and villages, along rail trails and within natural areas including State and National Parks are identified and promoted
- 2 Outdoor recreation
- a strategically position the KKRT (particularly the South Burnett section) as a state and nationally recognised destination
- b strategically position Bjelke-Petersen Dam and Lake Boondooma as land- and water- based outdoor leisure and adventure destinations
- c recreation activities provided by natural areas and waterways are recognised as fundamental components of Council's infrastructure network
- d further establish partnerships with National Parks managers to facilitate greater public access and promotion
- e access to appropriate water-based and nature-based recreation opportunities are promoted
- 3 Open space and play
- a provide high quality feature recreation parks with a variety of play experiences that cater for all ages by upgrading a number of existing local-level facilities
- b play experiences should complement and embrace the surrounding natural environment
- c shade is provided in key activity areas, in green corridors and along walk and cycle routes
- 4 Informal recreation and physical activity
- a continue to maintain (and renew/replace) wheeled recreation device facilities (skate parks)
- b facilitate physical activity programs, community programs and community events across the open space network
- 5 Sport
- a sports parks are developed to a standard where players, officials and spectators can enjoy quality experiences at the facility
- b close liaison between Council and sporting organisations is maintained
- 6 Swimming pools
- a initiate the conversation with the community regarding the whole-of-life asset cost to the community of public swimming pools
- b identify options for alternate service delivery models to provide access to swimming pools
- 7 Community halls and activity spaces
- a activate community halls and activity spaces to ensure sustainable use.

Engagement summary Community engagement

A wide ranging community engagement strategy was adopted during the development of the Plan to gain an understanding of the role recreation and sport play in the social fabric of the community. Additionally, the project coincided with the engagement phase of the Corporate Plan preparation. As a result, relevant consultation outcomes from this process have also been considered.

A range of tools and techniques were used to engage target groups and the general community, ensuring all interested people had multiple opportunities to comment during the development of the Plan.

Engagement with the general community and sport and recreation groups involved six key methods:

- 1. Community workshops
 - Blackbutt
 - Nanango
 - Murgon
 - Proston
 - Kingaroy
 - Wondai
- 2. Community survey online and hard copy surveys
 - Council received 196 community surveys. The majority of respondents lived in Kingaroy (37%) with Nanango (14%), Proston (12%) and Wondai (10%) participating well. 66% of respondents were aged below 50.
- 3. Sporting club online and hard copy surveys
 - Council received 38 surveys from local sport and recreation groups with a good cross-section of traditional and non-traditional sports responding.
- 4. Sport and community group interviews/site visits
 - Follow up interviews were conducted with clubs or groups that indicated a need for further investigation
 - Telephone interviews or site visits were conducted to gather additional information when required
- School visits/interviews with eleven primary and four secondary schools as well as other hosted 'schools' targeting indigenous youth.
- Service agencies including community development and outreach, tertiary education and private fitness providers.

Additional community engagement activities included intercept surveys at recreation and sport parks.

Council engagement

Council engagement activities included small group and individual interviews with Council officers and workshops with elected Councillors.



Key issues

Below is a summary of the key issues that arose from the engagement process.

Popular places and activities

Overall, the community report mixed perceptions regarding the quality of the open space and recreation opportunities available across the LGA. Areas such as local footpaths, swimming pool, parks, local roads and the rail trail were popular places to recreate. (Additionally, it should be noted that *home* was the most common venue for recreating).

Walking, swimming (for recreation not club), gardening, playing in the park and bushwalking are the most popular activities to participate in. Interestingly, with 21% participation noted, cycling (for recreation) was not as highly participated in as expected. This finding is in contrast to state and national level results¹ that show cycling as one of the highest participation activities (behind only walking, fitness/gym, running and swimming). It should also be noted that waterbased activities were popular, with swimming (for recreation not club), fishing and canoe/kayaking filling three of the top seven responses.

More community events in public parks was identified as the highest priority for support over the next ten years.

Natural settings are highly valued

One of the opened-ended questions included in the survey asked respondents to identify their favourite open space/ park. It is important to recognise that many of the most common responses relate to areas with key natural features - BP Dam/Lake Barambah, Lake Boondooma, Ficks Crossing, Coomba Falls and Wooroolin Wetland. Memorial Park in Kingaroy and the rail trail (trail heads in villages and towns) also received high volume responses, noting that Memorial Park is spacious with established mature trees, and the recreation setting along the rail trail is predominantly natural.

These findings are reinforced by:

- » the natural setting being the second most valued aspect of open space (only bettered by they allow me to spend quality time with my family); and by
- » improved facilities at water bodies being highlighted in the top five highest priorities for Council.

Lack of shade

The lack of shade throughout the open space network was a common theme identified throughout the engagement processes. Indeed, shade was a barrier to open space use for more than 34% of survey respondents (and was the highest barrier identified).

ABS Participation in Sport and Physical Recreation, 2013-2014

Maintenance standards

Almost a third of survey respondents expressed dissatisfaction with the standard of maintenance being undertaken in parks, along pathways and the rail trail. The size, geographic spread and amount of land making up Council's open space network creates a significant maintenance schedule of vegetation control (slashing, mowing, trimming), facility inspection, cleaning and maintenance. Council needs to either decrease the level of service (number of parks and/or maintenance standard) for open spaces, including recreation parks, or increase dedicated resources (staff and operational budget).

Lack of variety

Despite there being an abundance of open space across the LGA, the youth felt that there was a lack of variety of play opportunities, with many of the parks only catering for toddlers and young children. The community survey and workshop attendees also highlighted the lack of activities for youth, and the need for *provision of places/facilities for young people* was also identified as one of the highest priorities for Council.

Connectivity of walk and cycle paths

Lack of connectivity between pathways to key destinations was identified by 21% of respondents. With an ageing community and schools in close proximity to residential areas, provision of walk and cycle pathways can impact recreation participation significantly. A 'quick win' is achievable by identifying and completing short 'gaps' (50-100m) in otherwise continuous pathways.

Lack of supporting infrastructure

Despite an ageing community, increasing participation numbers in walking and access to existing natural scenery; the open space network is significantly lacking infrastructure that allows users to relax and enjoy the serenity. Additional walk/cycleways are required to link and loop these key assets. Further, bench seats and water bubblers along the walk/ cycleways would create a more comfortable environment for users.

The lack of ancillary facilities was also identified as an ongoing issue at sports parks. Many clubs noted that simple upgrades such as spectator areas, shade covers and bench seats would improve their facility.

Accessible playgrounds and places

A local service club and community members have indicated a need for improved play opportunities for children with disabilities living in the South Burnett. It is important to aim for inclusive play opportunities rather than stand-alone 'modified' play equipment. Accessible play equipment can be incorporated into playgrounds and be used where children of all abilities can experience fun and challenging play alongside their friends and family members. 'Play for all' spaces use a range of natural and built elements to encourage different types of play experiences, such as active, exploratory, social and quiet play. Innovative approaches in the design and construction of these spaces create expanded opportunities for children with a disability. It is ideal for accessible play facilities to include the following features:

- adequate shading
- rubber softfall and under surfacing that is wheelchair and pram accessible
- access to a water fountain or bubbler
- adequate toilet amenities
- adequate access to disabled parking
- connecting pathways accessible by wheelchair and prams.

Universal Design Principles

There is a growing awareness and acceptance of universal design principles in development of community infrastructure. The benefits of doing so includes greater functionality, safety, flexibility and inclusiveness. The seven principles of universal design are:

- » equitable use
- » flexibility in use
- » simple and intuitive use
- » perceptible information
- » tolerance for error
- » low physical effort
- » size and space for approach and use.

Community use of school facilities

Community use of school facilities is increasingly recognised as a way to maximise the use of existing facilities and provide recreation and sport opportunities. Current examples of community groups utilising school facilities successfully include the South Burnett Little Athletics operating from Taabinga State School, futsul at St Mary's Catholic College and junior cricket utilising school ovals.

There are clear benefits when community organisations contribute to development and maintenance of school facilities including access to external grants and funding that schools may not be eligible for. In turn, school facilities are established and usually in locations central to residential areas in towns and villages.

The primary function of a school is as a place of learning and during school hours it is essential that schools are used for educational purposes. The Queensland Department of Education, Training and Employment recognises that schools are valuable community resources (funded by taxpayers) that need to be used to their full potential. The *Community use of Queensland state school facilities* policy and procedure aims to streamline community use of schools and make clear that schools have an obligation to make their facilities available to the community outside of school hours. Requests to use school facilities must be made to the Principal and will require payment of a fee and providing evidence of public liability insurance.

Open space classification framework

Council's open spaces have been classified according to their function (classification) and role (hierarchy) within that function. A summary of the hierarchy is included in the adjoining table and discussed in detail on the following pages.

Classification	Hierarchy	
Recreation park	Local, town, regional	
Sports park	Local, town, specialised, private	
Other open space	Undeveloped, private, utility, camping	

Recreation parks

Recreation parks are open space areas that have been modified to create an informal space to support community recreation, development and well being through a variety of informal/unstructured recreation activities. Recreation parks provide a range of embellishments such as play nodes, kick-about areas, picnic facilities, toilets, access to water bodies and car parking. In addition, they can support urban bushland as well as contain formalised walks, gardens and landscaped areas.

There are three hierarchies in the recreation parks classification. Detailed park typologies are described in the Appendix.

1	Local recreation park	Located within a residential setting, these parks cater for the surrounding residents. They are often smaller in size and usually accessed by walking or cycling. The level of embellishment varies among parks and caters for short visits by very small groups or individuals.	Butter Factory Park, Nanango
2	Town recreation park	Town recreation parks are recognised as 'feature' locations. They service several suburbs or whole communities depending on the surrounding population density. Some may experience high levels of visitation for short periods of time (such as during a community event), while others tend to have a more consistent level of visitation over the year. These parks have facilities to cater for large groups and will host a variety of play opportunities, seating and picnic facilities, amenity lighting, paths and toilets. These parks may also include boat ramps, canoe launch facilities and fishing infrastructure. Local community events that require a park-based setting such as markets, musical events and film nights can usually be accommodated in a town recreation parks are located near, or are well-connected to social infrastructure such as schools, community centres, halls and	Memorial Park, Kingaroy
3	Regional recreation park	 activity centres or along natural assets such as rivers and lakes. Seen as destination parks, regional recreation parks have high levels of visitation. Some may experience very high levels of visitation for short periods of time, such as an event or over the holiday season, while others tend to have a more consistent level of visitation over the year. Regional Parks are provided where the opportunity arises therefore they may not be distributed equally across the LGA. They have unique values that differentiate them from other types of recreation parks. They are usually associated with attractive natural landscapes that make them very popular with residents and visitors. Typically the park will offer a high order recreation experiences e.g. extensive outdoor recreation opportunities or play experiences for toddlers through to teenagers. The park should also contain a sufficient number of picnic facilities including barbecues and shelters, and 	
		clean, contemporary public amenities to keep visitors entertained and comfortable for several hours. Regional Parks generally require good public transport and pedestrian/ cycle access or be capable of supporting significant car parking.	Bjelke-Petersen Dam, Lake Barambah

Sports parks

Open space that is designed to primarily support a variety of formal sporting activities through the provision of a range of training and competition infrastructure and ancillary infrastructure to support these activities.

Free, unrestricted access to the community is provided at times when formal sporting activities are not being conducted.

There are three hierarchies within the sports parks classification. Detailed park typologies are included in the Appendix.

-1	Local sports park	Local sports parks generally cater to one sporting code per season (summer and winter) and have one semi-formal to formal maintained sports field/oval. The facilities would be of a good standard but may not have the required playing surface or ancillary infrastructure of a town level facility nor comply with State regulations for the sport. Infrastructure at local sports parks is basic:	El Burke Park, Kumbia
2	Town sports park	 Town sports parks generally contain one or more formally maintained sports fields/ovals/court areas that cater for a mixture of winter and/or summer sporting codes. The fields/ovals/courts are of a high standard. Town sports parks generally include: basic spectator seating amenities and canteen building storage facilities formalised car parking floodlights that enable evening training floodlights that enable evening competition games on at least one field/oval/court. Playground equipment may be provided at town sports parks to enhance user experiences. The facility will be suitable to attract competition at a local- and district- level. 	Bjelke-Petersen Recreation Reserve, Kingaroy
3	Specialised sports park	Specialised sports parks are specific in nature, requiring particular infrastructure to make them usable. The nature of the sport precludes the easy transfer of use to an alternative sport, and the management arrangements generally preclude free, unrestricted access to members of the public. Typical specialised sports parks include: » aquatic facilities » indoor sports facilities » tennis facilities.	Pcyc. Mütgor

Other open space

'Other open space' is land that contributes to the aesthetics of the open space network, but does not contribute towards the recreation value of the network. Where recreation values do exist, they are usually the secondary function of the land.

T	Undeveloped	Land acquired or zoned for open space purposes to protect assets, or to be embellished in the future to meet community demand.	
		The land may be a vacant (mown) or covered with vegetation (not of ecological significance).	
			Earle Park, Kingaroy
2	Private	Privately owned open space facility that may provide frequent or infrequent access for sport and recreation purposes.	Manar Park
3	Camping	Council-owned or -managed land developed as a camping (or caravan) facility.	UVERNIGHT CAMPING GROUND Proston overnight camping
4	Utility	Typically constrained open space with limited formal recreation value. May include telecommunication and electrical infrastructure easements, drainage corridors and water bodies.	Drain adjacent to Butter Factory Park, Nanango

South Burnett Regional Council

Classifying open space parcels

An open space element can be comprised of one or multiple land parcels. Additionally, an open space element can have either one singular function, or multiple functions (such as a primary function of town sport, with a secondary function of local recreation).

The overall/final classification of the land parcel is determined by its primary function (depicted by the largest portion of the pie graphs below). The table below provides some examples:

Name	Composition	Classification
Bjelke-Petersen Recreation Reserve (Kingaroy)	80% Town sports park 20% Local recreation park	Primary function: town sports park Secondary function: local recreation park
Pioneer Park (Nanango)	80% Town recreation park 20% Specialised sports	Primary function: town recreation park Secondary functions: specialised sports (skate park)
JA Gorton Memorial Park (Maidenwell)	60% Local sports park 40% Local recreation park	Primary function: local sports park Secondary function: local recreation park



Section three - State Government priorities

At the time of this Plan's development, the Queensland State Government were in the process of developing a new Queensland Sport and Active Recreation Strategy 2019-2029. The aim of the strategy is to identify barriers to participating in sport and active recreation and improving the experience for those who do participate. The following four key focus areas have been identified for the strategy.

Healthy Queenslanders

Encourage and support Queenslanders to get moving earlier and keep moving for longer

Community connection and equality

Enhance community connection and social inclusion in vibrant places and spaces across the state

Economic growth and jobs

Deliver jobs and local economic benefits by investing in facilities, spaces and programs that meet the needs of Queenslanders now and into the future

Elite success

Support our athletes to achieve success in national and international sport and ensure our major sporting facilities are world class so that we continue to attract national and international audiences and events





This page has been left blank intentionally

Section four - Emerging trends

Open space/play trends Informal recreation/physical activity trends Sporting trends Outdoor recreation trends Community halls and activity



SOUTH BURNETT REGIONAL COUNCIL

Page 250

Participation patterns in recreation are changing at a community level. Factors such as a move toward unstructured sport, increased use of technology, and increased time pressures have all had a significant impact on how people recreate. Understanding these trends (and their impacts) is important as Council looks to develop strategies, programs and facilities to encourage people to engage in recreation activities.

Open space/play trends

Open space planning is beginning to take a new direction. While people still value their local recreation park and the green escape they provide, many contain the 'kit playground', often described as boring, lacking in creativity and too safe. There is a growing trend towards more challenging and imaginative play for all age groups at the one location.

'Challenge' parks

Challenge parks are an emerging type of park. They generally feature multiple play nodes to cater for different ages, gardens, water play areas and lagoons, large open grassy spaces, shady picnic spots with quality facilities, ponds and water features, areas of natural woodland and vegetation and kilometres of shared paths and boardwalks to explore. High tree house structures, sky walks and natural elements are introducing risk back into play, enabling children to develop an awareness of limits and boundaries.

Currently, there is no facility that offers this level of recreation experience for all ages in the LGA. However there is potential to develop this in Kingaroy (Memorial Park), BP Dam or Lake Boondooma. A more challenging play node is needed within the LGA.

Nature play

In just one generation, there has been a dramatic shift in childhood activity from outdoors to indoors. This has been driven by factors such as computer technology, a significant reduction in the size of backyards and an increasingly riskaverse culture.

Nature play is an emerging trend particularly in urban environments, where access to nature is not as readily available as it is in the South Burnett. Residents and visitors should be encouraged to engage with their natural environment. Awareness of the benefits of children's contact with nature is also growing, and many councils are embracing the concept of developing nature play spaces within their parks and bushland reserves.

More natural play elements should be developed in conjunction with traditional play spaces across the LGA.



Informal recreation/physical activity trends

Ageing community

South Burnett is an aging community, with a median age of 45 years (higher than the State with a median age of 37 years)¹.

An ageing community requires:

- » greater emphasis on low impact physical activity
- » access to community infrastructure will require wider pathways, improved wheelchair/disabled access/parking, more lighting, shaded seats for resting along pathways and wider hallways
- » increased use of mobility scooters as a convenient method of transportation.

Impacts of technology

Technology remains one of the main contributors towards decreased physical activity and increased sedentary behaviour. However, active gaming is becoming a contemporary approach to exercise. In technology-based games, participants are engaged in physical movement by using their bodies as the controllers (while increasing their heart rate and burning calories).

There are also increasing expectations of technology within recreation areas including WiFi access in key parks, promoting existing geocaching and by using digital tools for information and marketing on tracks and signage.

Move towards informal recreation

National participation rates in organised sport have been declining for a number of years as participants move toward more social (drop-in drop-out) sport and informal recreation.

With outstanding natural areas for informal recreation (lakes, dams, rivers and bushland), South Burnett is well-placed to take advantage of this emerging trend.

Rationalisations

Where open space parcels are undeveloped, are poorly located, are attracting regular anti-social behaviour and/ or are not providing recreation opportunities desired by the nearby catchment (and are thus sitting idle), opportunities may exist to rationalise the land. Depending on the land tenure, this may include re-purposing as an alternate use, 'planting out' with trees to reduce maintenance, sale of the land or returning the land to the State.

Councils are becoming more cognisant of not retaining (and maintaining) open space that does not serve a community recreation function.

ABS, Census data, 2016





South Burnett Regional Council

31

1

Sporting trends

Field sharing

With many sports extending the lengths of pre-season and season fixtures, sharing of field space is becoming more difficult. Additionally, there is a trend toward year-round sport with a number of codes also providing alternate opportunities in the off-season (e.g. small-sided football conducted in the summer sporting season). While providers strive to maximise the use of community resources (and State Governments espouse field sharing), the reality is that shared use of ancillary facilities more so than fields (e.g. clubhouses, carparks) may be a more appropriate goal.

Field and court quality

Facility providers face an increasing trend to develop and re-develop sporting fields and courts to a higher level in order to increase carrying capacity. Upgrades, such as lighting and field irrigation, allow training and competition times to be extended and increases the ability of turf playing fields to cope with the resulting wear and tear. Further, to achieve ongoing field quality, fields need 'rest periods' (of up to four weeks) where necessary maintenance can be undertaken.

Generally, the playing fields within the LGA are in appropriate condition, with some requiring irrigation upgrades to provide safe playing surfaces. However, it is important to note that a number of upgrades are proposed for ancillary facilities such as storage, spectator facilities, changerooms and/or clubhouses.

Volunteer sport organisations

The rate of volunteering in sport and recreation clubs has been declining for many years. Often, the responsibility for running clubs falls to one or two key personnel. To address this issue, there is a move toward amalgamations, with multi-sport clubs becoming more common. In other cases, organisations may become aligned to larger licensed clubs that take over some or all of the volunteers' roles as well as asset management responsibilities.

It is vital to note that 78% of the thirty-eight clubs that responded to the club survey indicated that the same people volunteering/no new volunteers was a high or medium issue for their club. Similarly declining number of volunteers was identified as a high (42%) or medium (29%) issue.

Lack of time

Shift work, increasing numbers in part-time and casual employment and family commitments influence participation as:

- » people do not have the time to commit to organised sport and social clubs as a regular member and/or volunteer
- » participants are seeking facilities with flexible hours.

However, it is important to note that *I just don't have time* was identified by only 8.5% of community survey respondents as a barrier to participation in the project survey suggesting that lack of time may not be a trend impacting the LGA.



Participation trends

The Australian Bureau of Statistics (ABS) conducted a nation-wide Children's (5 to 14 years) Participation in Cultural and Leisure Activities Survey every three years between 2000 and 2012. Overall, participation in organised sport has not changed significantly across these years with rates of between 59% and 64%, identified across the five surveys (2000, 2003, 2006, 2009 and 2012). For those children involved in organised sport, 32% are only involved in one sport.

At a national-level, the reduction in available leisure time has resulted in a trend for adults to move away from organised sport toward physical activity and non-organised (social) sport. The ABS has conducted a nation-wide Participation in Sport and Physical Recreation Survey for adults over 15 years of age in 2005/06, 2009/10 and 2011/12. The survey shows that participation in organised sport reduced slightly while non-organised sport reported increases.

Participation trends in organised sport in South Burnett is mixed depending on the location, level of promotion and type of activity (structured/social). Generally club survey responses indicate many sports maintaining or growing junior participation while senior participation results are declining. Club's not conforming to these trends are those experimenting with more social competitions, promoting the sport to target markets (e.g. women), or have formed strong management committees with clear priorities and focus. Despite limited population growth projected in the South Burnett, the majority of clubs expect membership to increase (71%); an aspiration that is not realistic for most of them. Almost a quarter of clubs expect membership to remain the same with 5% identifying declining membership as likely citing trends, the economy, ageing population and leaving the area as reasons.

The table below shows a summary of the national, state and local participation trends (across the last 3-5 years where data was available) in the South Burnett's most popular organised sports. Interestingly, South Burnett clubs reported increasing junior membership in cricket, athletics and rugby league, trends that are not consistent with the national and/or state trends for these sports. Additionally, 71% of clubs responding to the survey expected membership to increase over the next three years, while over half of the same clubs (55%) reported falling membership as a significant issue affecting the club¹. With limited population growth expected in the LGA, and clubs already experiencing falling membership, it is unlikely that over two thirds of sport clubs will increase membership significantly.

Sport	National participation trends		State partici	pation trends	South Burnett participation trends*		
	Children	Adults	Children	Adults	Children	Adults	
Athletics	increasing	increasing	steady	steady	increasing	no competition	
Basketball	increasing	increasing	increasing	increasing	increasing	steady	
Cricket	decreasing	decreasing	decreasing	decreasing	increasing	steady	
Football (soccer)	increasing	increasing	increasing	increasing	increasing	steady	
Netball	steady	steady	increasing	increasing	increasing	steady	
Rugby league	decreasing	steady	decreasing	increasing	increasing	increasing	
Tennis	decreasing	decreasing	steady	steady	steady	steady	
Touch football	increasing	increasing	increasing	increasing	increasing	increasing	

* South Burnett participation trends are taken from sports club surveys and/or engagement with clubs undertaken throughout the development of the Plan and reflects information provided by sport clubs at a point-in-time.

1 South Burnett Sport and Recreation Infrastructure and Strategic Plan Club Survey, 2017

Outdoor recreation trends

Increasing health and environmental awareness

People are becoming increasingly concerned about their health, with conditions such as obesity and stress on the rise. Surveys conducted in Melbourne and Sydney indicated that residents having good access to the natural environment reported a higher quality of life (regardless of public or private housing)¹ (and it is acknowledged that these areas are cities unlike the South Burnett). The surveys showed steady increases in people's preference for large, managed and accessible natural areas. This, combined with a growing awareness of the environment and its challenges (global warming, pollution and urbanisation), has led to a growth in visitation to natural areas. A term referred to as 'returning to nature' has emerged where people feel the desire to become reconnected to their natural environments.

The South Burnett enjoys vast amounts of lake-, dam-, river- and creek-side natural areas, unspoilt National Parks, Conservation Parks and State Forests. A relatively convenient 2-3 hour drive from Brisbane and South East Queensland results in it being well positioned to expand its role as an outdoor recreation hub.

Technology advances (apps)

Changes in technology for recreation are also bringing about an increasing divergence of outdoor recreation activities. Participants are able to map their route, record their times and upload digital images of their experience. This allows them to compete and compare results with past and/or future users (Strava, Map My Ride etc). Growth in these activities has encouraged research into more refined technologies to encourage wider participation in activities such as geocaching and mountain biking.

From a Council perspective, a disadvantage of the growing trend in the use of technology for outdoor recreation is that it is difficult to monitor the information users share. It is through the means of social media, blogs and forums that users can promote areas as sites for inappropriate activities (despite them being considered unsafe or not preferred by authorities).

Increasing affluence and expectations of recreation

As a society, Australians are becoming more affluent - the proportion of income being spent on recreation goods and leisure is increasing. While outdoor recreation equipment such as kayaks, mountain bikes and camping goods may have previously been considered too expensive for many in the community, discount department stores (such as Kmart, Aldi and Target) are increasing access to affordable options. As people spend more money on outdoor recreation and associated equipment, an increase in outdoor recreation activities by individuals has been observed. (Previously, these activities were associated with commercial operators). As such, demand is increasing for a diversification of natural areas offering unique experiences and higher levels of infrastructure.

Tourism – cultural and nature appreciation

It is estimated that the market for nature-based tourism is increasing at six times the rate of tourism overall². Some of the factors that have contributed to this growing trend in nature-based tourism are that people are looking for new experiences, adding diversity to their experiences, combining business travel with holidays, and looking to "get back to nature".

The number of nature-based visitors to Queensland National Parks reached 51 million from domestic travellers and 7.9 million visits from international travellers in 2012³.

Interestingly, three of the top five most popular nature-based experiences that visitors seek are readily available in the South Burnett:

- » visit national parks/state forests
- » bushwalking/rainforest walks
- » cultural heritage experiences.

Tourism Australia, 2015

Queensland Ecotourism Plan 2016-2020

Sport and Recreation Infrastructure and Strategic Plan

2

3

SKM 2006, Recreation Implication from Residential Densification

Community halls and activity spaces trends

The planning and provision of community infrastructure (and community halls and activity spaces more specifically) is changing:

Multi-purpose

» there is a clear move away from single-purpose or dedicated buildings towards a more cost and land-use efficient model of multi-purpose and multi- activity buildings

Flexible and modern

» flexible design is essential to cater for a variety of potential user groups. Councils (and community groups) have moved on from the stereotypical community hall with its single large room with timber floor, kitchenette, servery and fold-away plastic tables and chairs. Expectation is now for modern conveniences, multi-use breakout rooms and commercial-style kitchen and food preparation areas

Storage

» there is an increasing demand for on-site storage to be provided to reduce the need for activity participants to carry equipment to- and from- the facility, making participation more convenient, particularly for activities attracting older aged people

Centralised

» community halls and activity spaces are becoming more centralised - being built in shopping centres, as part of a leisure/ aquatic centre or attached to education institutions.

Reflecting these trends, a sample review of hall hire usage, intercept surveys of residents and discussion with Council officers suggest that many of the community halls are not being utilised as well as they could be - sitting idle for much of the time. Anecdotally, the current fee structure may be a barrier to increased use.

Interestingly, in a number of councils where use of community halls is low but community attachment is high, some halls are being turned over to community groups under trust (with the community groups responsible for all maintenance and management).

Emerging trends - what this means for South Burnett

А	Open space and play
1	» need for more creative, challenging and natural play elements
В	Informal recreation and physical activity
1	» continue to develop recreation facilities attractive to all ages and abilities
2	» establish quality walk/cycle loops at key locations
3	» recognise a move away from traditional sport
С	Sport
1	» consider the need to develop training fields to relieve pressure on competition fields and share ancillary facilities
D	Outdoor recreation
1	 in addition to traditional sport planning and development, investigate opportunities to assist residents and visitors seeking outdoor recreation experiences (even where these may be on land outside Council's direct control)
E	Community halls and activity spaces
1	» based on current use, look to reactivate community halls and activity spaces by promoting them as key venues for community groups seeking meeting spaces, social areas and facilities for active and passive recreation (indoor bowls, card games, voga, martial arts, playgroup, wet weather exercise/training etc.)



Section five - Analysis of recreation and sport

Council-wide analysis

Open space analysis Recreation and physical activity analysis Outdoor recreation analysis Sport analysis Community halls and activity spaces analysis



SOUTH BURNETT REGIONAL COUNCIL

Page 258

Council-wide analysis

Council is in the process of developing Local Government Infrastructure Plans (LGIP) as a requirement of the Sustainable Planning (Infrastructure Charges) and Other Legislation Amendment Act 2014 (SPICOLA 2014). While the scope of this Plan does not extend to LGIP inclusions, the open space classification system previously decribed and the following open space analysis will contribute to Council's LGIP for public parks and land for community purposes. This section presents an overall analysis of open space, recreation and physical activity, outdoor recreation, sport and community halls and activity spaces at a whole of Council level. It forms the precursor to the town and village analysis and recommendations in the following Section. Further detailed analysis will be required to finalise Council's LGIP.

Open space analysis Standards-based approach

Desired standards of service

It is important to develop open spaces that meet the needs of the community. It can also be important that development reflects desired standards of service (DSS) for provision. These standards articulate the preferred directions that Council strives to provide. DSS for open space are, generally, categorised under three broad measures:

- » quantity of land for open space
- » access to open space
- » level of embellishment.

The *quantity standard* identifies the recommended minimum standards for the provision of land for open space. Standards are generally presented as hectares/1,000 (population).

The access standard refers to preferred maximum distances between residential areas and each open space type.

The *level of embellishment standard* indicates preferred facilities and activities within each open space type.

The access and quantity standards are, traditionally, the two primary measures used to assess and plan for open space land demands. However, for a number of key reasons (outlined in the adjoining discussion) this 'traditional' approach to open space planning is not preferred for South Burnett Regional Council.

Needs-based approach

The standards-based approach (DSS) to open space planning is most effectively used in greenfield situations where significant population growth is forecast. However, in a number of instances, this approach is not necessarily the only approach for consideration. Alternate approaches may be appropriate when:

- » infill development (rather than greenfield development) is planned
- » limited population growth is expected
- » planning areas consist of a number of separate smaller towns and villages.

South Burnett is typified by

- » limited expectations of growth over the next 20 years
- » small villages and towns distributed across the LGA
- » generally larger residential block sizes.

Given these aspects of the LGA, the analysis presented in the Plan is a needs-based approach to open space planning as it relates to the provision of recreation and sport. While the standards-based approach outcomes for access and embellishment have been considered for each planning area, more weight is given to the planning area 'needs' as it considers the social, demographic and environmental characteristics of an area for which open space is needed and/or the type of embellishment required in an open space. Not only does the needs-based approach consider the number of people living in the area (more akin to standards-based planning), but importantly it also takes into account recreation preferences, demographic changes and existing facilities.

Access to experiences

For each town and village, the Plan considers the location, activities (or experiences) and embellishment of existing open space facilities and preferred outcomes for that planning area to address any demand.

The range of activities and experiences considered as key elements in the Council's open space network include:

- » water-based recreation
 - access to nature
- » escape, break out and recreation areas
- » comfort/safety

35

- » indoor recreation/community meetings
- » outdoor recreation

- » picnics» playgrounds
- » sport
- » activities
- » walking and cycling
- » cultural/community events.

It is recognised that not every locality will provide access to each of these experiences (especially given how small a number of the villages are). However, ensuring that each of these opportunities is, at least, available at a Council-wide level is a key component of the Plan.

Tiered approach to access and distribution

A tiered hierarchy of open spaces within the South Burnett has been proposed, in order to appropriately plan for the future sport and recreation needs of each community. The tiers provide detail on the level of facilities and embellishments that the community can expect, as well as indicative travel distances for the community to access additional facilities.

The sustainability of open space and sports facilities must be considered in the provision of future open space, with an important component being Council's ability to fund, operate and maintain the network and assets.

Tier	Recreation Parks				Sports Pa	rks	Other Open Space		
	Regional	Town	Local	Town	Local	Specialised	Private	Utility	Camping
ONE									
Kingaroy	J	J	1	1	J	J	J	1	1
TWO									
Nanango		1	1	1		<i>J</i> ^	1	1	1
Murgon		<i>√</i>	1	1		√^	V	1	J
Wondai		1	J	1		√^	5	1	1
Blackbutt		1	5	J	1	J^-	J	<i>√</i>	J
THREE									
Benarkin			\frac{*}{}		1*	√^*	1	1	1
Kumbia			√*		V*	V*	J	1	1
Maidenwell			V*		J*	J*	J	1	J
Memerambi			J*						
Wooroolin			√*		J*	√*	1	1	1
Tingoora			V*		J*	√*	J	J	J
Hivesville			V*		J*	√*	J	1	1
Proston			*		J*	J*	1	1	1

* preferably shared use of the playground/oval at the local school (where they exist)

^ only tennis courts, preferably shared use of the tennis courts at the local school (where they exist)

Embellishment

As previously noted, the Plan proposes an open space classification and hierarchy based around local and town level sport and recreation facilities (as the core open space). The table below outlines indicative embellishment standards (facility inclusions) for each of these five classifications of park. It assists to classify existing facilities and to guide future development and upgrade. Parks should be developed with appropriate facilities and embellishments to suit their intended roles and functions.

Embellishment standard	R	ecreation pa	irks	Sports parks	
	Local	Town	Regional*	Local	Town
Playground (activity node)	•	٠	•		
Wheeled recreation device activity node (Skate park)					
Shade trees clustered near activity nodes			•		
Lighting		•	•	•	•
Internal pathways		•	•		
Bicycle racks			•		
Shade structures			•	•	٠
USB recharge stations	•	•	•		•
Tap/bubbler		٠	•		
Bench seating			•		
Electric barbecue		•	•		
Picnic shelters			•		
Bins			•		•
Toilets		10.7	•		
Internal road and car parking					
Clubhouse					
Spectator facilities				•	
Sports fields					
Sports courts		1		•	•

*Regional recreation parks in the South Burnett include BP Dam, Boondooma Dam and the KK Rail Trail and these regional recreation parks or corridors are predominantly natural in setting. In relation to embellishment of these parks, it is important that the natural setting is retained and installation of park furniture, buildings and signs does not negatively impact and detract from visitor's recreation experiences. Outdoor recreation activities should be facilitated at regional recreation parks.

Setting

People seek out different types of parks for different types of recreation experiences. The setting of a park has a direct relationship with the recreation experience being sought and is influenced by how developed or how natural a park or 'setting' is. A scale is provided below to demonstrate this further.

Wild/ remote/ natural	note/ area		Disturbed site		Suburban park	Urban/ developed/ industrial		
Examples Goodger		Coomba Falls			Carroll Recreation Reserve		Memorial Park	>
1	2	3	4	5	6	7	8	9

Sport and Recreation Infrastructure and Strategic Plan

40

Future direction for open space in South Burnett

The following guiding principles have been developed to lead the future provision and planning of open space across South Burnett:

- » provision and access to a range of recreation settings in order to meet the changing recreation needs and aspirations of the community
- » fair and equitable access to open space and activities for all members of the community
- » variety of play opportunities (including challenging play and natural play elements)
- » maintenance of open space continues to meet community expectations.

Priority actions

Develop the Local Government Infrastructure Plan (LGIP) using the open space classification system, tiered approach and embellishment list as a basis
Identify core infrastructure required to support community events in parks
Negotiate with the adjacent school to use and maintain part of Adermann Park for children's play and sport activities. If fencing occurs, retain a corridor on the western edge of the park (5m wide) for general pedestrian and cycling access
Rationalise Green Park
Rationalise Autumn Park
Rationalise Parkside Park
Rationalise Grant Crescent Park
Refurbish up to two tennis courts, consider marking one multi-sport
Redesign the layout of APEX Park to separate vehicle movements (caravans and motor homes) from pedestrians, particularly those accessing the toilets from the playground
Repurpose the oval for use by unmanned aerial vehicles (UAV) and drones due to its location outside of flight paths
Repurpose the Hivesville sports ground (cricket oval) to reflect recreation use rather than sport use, including planting of additional trees in a way to reduce maintenance in the long term

Recreation and physical activity analysis

Informal recreation and physical activity

With adult participation rates in organised sport appearing to be steady (or declining) for adults across the LGA, participation in informal recreation activities is increasing. Consistent with national and state sporting trends, walking is the most popular activity that residents enjoy. Council recognises and supports this growing trend. Development of a Walk and Cycle Strategy will see the existing footpath and shared path network expanded to provide greater connectivity and opportunities for safe active transport. With an ageing population and desire to continue to attract visitors, it is important that the network includes complementing infrastructure, such as bench seats, water bubblers and bike racks to allow users to rest. Directional and information signage will promote areas of recreation, scenic and/or cultural importance.

Play

Council has been progressively updating key playgrounds in town parks to provide challenging and interesting play opportunities. However, school workshops and respondents to the community survey identified limited opportunities for pre-teens and teens. Youth expressed the desire for larger, more challenging opportunities such as flying foxes, climbing nets and giant slides (such as those found on the coast and in Toowoomba). Continued development of higherlevel destination parks at Kingaroy, Nanango, Murgon, Wondai and Blackbutt should include challenging play opportunities that cater for all ages and abilities.

Water play opportunities were identified by primary aged and older youth, as well as adults responding to the community survey. Zero depth water play is becoming an increasingly popular play experience due to easy access and safety.

In the smaller villages, opportunities for community access to the high quality play facilities within the local public school is recommended for investigation, or collocation at trail heads adjacent rail trail recreation nodes.

Wheeled recreation device nodes

Wheeled recreation device node is the modern term for 'skate parks'. It more accurately reflects the fact that skateboards are generally a more infrequent use of the facility behind scooters and bmx.

As noted throughout the Plan, lack of activities for youth is a concern. These nodes are considered quality facilities to develop for youth - they are hard-wearing and require limited maintenance. Additionally, they not only provide an activity space for users but also an area for youth to socialise (particularly when suitable ancillary facilities such as shade, seating, bubblers and power are provided).

Facilities currently exist in Kingaroy, Nanango, Murgon, Wondai and Blackbutt. It is recommended that these areas are further developed with shade, seating, bubblers and USB recharge stations to activate their use as physical activity and socialisation hubs.

The facility in Kingaroy is well constructed, has ample shelter and is collocated with a bmx pump track and basketball half-court.

The Wondai facility is adjacent the pool and provides basic opportunities, however, would benefit from redesign in the medium to long term.

The Nanango, Murgon and Blackbutt facilities are well located in town key recreation parks with access to seating, water and shade. Access to toilet facilities at Wondai and Murgon requires resolution.

Physical activity programs

Council does not oversee any physical activity programs within the LGA and due to the population, geographic spread and resource constraints of the Council it is unlikely that resources will extend to program provision in the future.

Council currently provides annual funding through a competitive application process for individuals or groups wishing to provide a program or service to the community. Targeted promotion to qualified sports coaches and private fitness instructors and personal trainers could be undertaken to generate interest in providing programs for residents. Funding could be considered as 'seed funding' for equipment purchase, portable signage and promotion activities to activate parks and community halls.

In addition, Council could expand advertisement and promotion of existing relevant community activities undertaken through the libraries and the existing private physical activity providers (personal trainers, yoga, dance etc) under a new Active and Healthy banner. Activating the open space areas is a key recommendation of the Plan.

Future direction for recreation and physical activity in South Burnett

The following guiding principles have been developed to guide the future planning and promotion of recreation and physical activity within the South Burnett:

- » appropriate facilities are provided in line with the needs of the community and identified target groups
- » there is a diversity in the function, type and setting of recreation facilities
- » appropriate embellishments are provided within open space to encourage physical activity
- » recreation and physical activity opportunities are accessible to the whole community
- » recreation nodes are collocated with sports, community buildings and other public spaces where possible
- » regular activation of open space is encouraged and facilitated.

Priority actions

Council-wide	Use the information in this Plan to develop the South Burnett's Local Government Infrastructure Plan for public parks and land for community purposes
Council-wide	Develop a Walk and Cycle Plan to identify key destinations for walk and cycle trips and plan footpaths, shared paths and cycle lanes to support active transport and recreation
Council-wide	Continue to maintain (and renew/replace) wheeled recreation device facilities (skate parks)
Council-wide	Identify core infrastructure required to support community events in parks
Council-wide	Develop a shade tree planting program and consistently increase the number of shade trees in parks and along pathways throughout the LGA
Council-wide	Liaise with primary school principal's to 'activate' (outside school hours) the opportunities available at the school for local residents
Kingaroy	Develop a master plan over Bjelke-Petersen Reserve to ensure coordinated development of structured and unstructured physical activity and recreation
Nanango	Develop a master plan over Pioneer Park incorporating a range of facilities that support recreation and physical activity
Wondai	Toward the end of its useful life (within the next 3-5 years) investigate suitable sites for replacement of the skate park using siting checklists contained in published skate facility guides

Outdoor recreation analysis

The South Burnett includes a wide range of natural open space assets including rivers, creeks, lakes, extensive bushland, State Forests, Conservation and National Parks. The Kilkivan to Kingaroy rail trail forms a green corridor winding through part of the LGA. Together, these areas have the potential to provide an array of outdoor recreation experiences. The Plan highlights the opportunity to embrace outdoor recreation as a key form of recreation that is becoming increasingly popular and sought after.

The natural setting of Council's open space network and the opportunities it provides for interaction with the natural environment is highly valued by the majority of residents that completed the community survey. Dams, lakes, rivers, creeks, the rail trail and State and National Parks are some of the most popular places to recreate. It is no surprise that the vast majority of the top eight most popular activities that residents participate in while visiting the LGA's open space network can be categorised as outdoor recreation. The top activities were:

- » walking
- » recreation swimming
- » gardening
- » playing in the park
- » bushwalking
- » fishing
- » recreation cycling
- » canoe/kayaking
- » golf
- » arts and crafts
- » running.

Council already promotes outdoor recreation opportunities available in the LGA and partner on initiatives of WBBROC, such as the Water Trails of the Wide Bay Burnett brochure.

This Plan recommends investigating opportunities to promote and build upon the existing outdoor recreation activities. In particular, master planning of the KKRT, BP Dam and Lake Boondooma as well as opportunities to provide additional nonmotorised access to waterways, identify and promote bushwalking and walking trails and to further embed partnerships with managers of State and National Parks are all key aspects.

Level of impact

Each outdoor recreation activity has a potential level of impact on the natural area it occurs in. The level of impact of each activity has been determined through industry research and by assessing the level of infrastructure required for each, as well as the likely ongoing impact of the activity on a site. This categorisation should be used as a guide only, and should not be considered in isolation to a natural area's unique ecological and biodiversity values.

Level of impact	Description
Low	When undertaken on a designated facility (i.e. bushwalking on a designated track) these activities have a relatively low level of impact on the natural area and typically require a low level of landscape modification
Medium	Medium impact activities may have a relatively low impact, however, may require vegetation clearing or low level infrastructure to support its use (e.g. camping)
High	High impact activities are those that affect a large area and are intensive in nature. These activities often cause environmental impact including erosion. They often require vegetation clearing or extensive infrastructure to support its use (e.g. four wheel driving)

Sport and Recreation Infrastructure and Strategic Plan

44

The table below summaries the level of impact of the outdoor recreation activities available throughout the South Burnett. It also summarises the 'providers' of each form of outdoor recreation (or facilities that provide access to the opportunity).

Activity	Level of impact	C	urrently provided in	n the South Burn	ett
		Council	Department of Housing and Public Works [#]	SunWater	Private
bushwalking	low		•	•	
picnicking	low		•		•
nature study	low		•		. •
bird watching	low		•		
photography	low		•		
sight seeing	low	•	•	•	
camping	medium		•		•
horse riding (endurance and trail)	medium		٠		•
recreational cycling (mountain bike touring)	medium		•		
downhill mountain biking	medium	•	•		
trail running	low*		•		
geocaching	medium*		•		0
canoeing and kayaking	low^	•	•	•^	
fishing	low^		•	•^	
boating, waterskiing and jet skiing	medium to high	•		•^	
motor/trail bike riding	high		•		٠
four-wheel-driving	high		•		
outdoor recreation events	low to high				

formerly the Department of National Parks, Sport and Racing

* when undertaken as individuals or small groups i.e. not events

^ when access to the water body is by formal ramp or launch point



Kilkilvan to Kingaroy Rail Trail

The Kilkivan to Kingaroy Rail Trail is part of the Theebine to Kingaroy rail corridor which is 131km long and has the potential to connect to the Brassall Bikeway, Brisbane Valley Rail Trail (BVRT) and Bicentennial National Trail.



Brisbane Valley Rail Trail

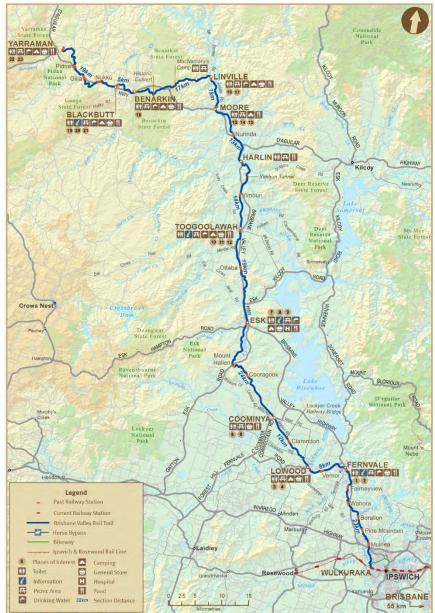
The Brisbane Valley Rail Trail (BVRT) is now the longest rail trail in Australia extending for 161km, following the disused Brisbane Valley rail line from Wulkuraka near Ipswich to Yarraman.

At its southern end, the BVRT passes through the villages of Benarkin and Blackbutt before terminating at Yarraman. Benarkin and Blackbutt are located within the South Burnett local government area.

Keen rail trail users have identified routes extending further north from Yarraman to connect with Nanango and then Kingaroy, making it possible for rail trail users to connect from the BVRT to the Kilkivan to Kingaroy Rail Trail (KKRT).

These connecting routes are currently under investigation.

Map sourced from Queensland Department of Transport and Main Roads



South Burnett Regional Council

Future direction of outdoor recreation in South Burnett

The community and Council aspire to continue being a community that respects and values the natural environment. It also acknowledges the need to balance recreation and conservation values to ensure the sustainability of the natural environment.

The following guiding principles have been developed to guide the future provision and management of outdoor recreation within the South Burnett:

- » the conservation prioritisation of natural areas be considered in determining appropriate levels of activity
- » determine the carrying capacity of each natural area to host sustainable outdoor recreation activities prior to permitting the activity (including the identification of restricted sensitive areas)
- » outdoor recreation activities are managed to take account for seasonal conditions and sensitivities
- » outdoor recreation activities are to include only low maintenance infrastructure
- » outdoor recreation should utilise previously disturbed areas/bushland reserves where possible to prevent further impact.

Priority actions

Council-wide	Partner with Gympie Regional Council to develop a master plan for the Kilkivan to Kingaroy Rail Trail to leverage the recreation, social, tourism and economic benefits of this asset and ensure pragmatic, effective and efficient development, embellishment, activation, promotion and sustainability for the long term
Council-wide	Continue to investigate funding to connect the Kilkivan to Kingaroy Rail Trail and the Brisbane Valley Rail Trail
Council-wide	Leverage opportunities to promote and connect other opportunities (e.g. Mt Wooroolin and Wooroolin wetland) with the rail trail experience
Council-wide	Develop master plans for BP Dam (Lake Barambah) and Boondooma Lake focussed on identifying current and potential future outdoor recreation activities to develop these sites into outdoor recreation leisure and adventure areas
Council-wide	Review the location and type of tourist attraction and drive signs across the LGA and develop a detailed plan for replacement and upgrade, carefully considering replacement with the most appropriate tourist attraction signs
Council-wide	Collaborate with WBBROC to develop a walking trails network across the LGA and related promotion including print, online, and potentially a digital application (app)
Council-wide	Foster a strong relationship with land managers of State and National Parks to identify, develop and promote outdoor recreation opportunities available in the LGA
Kingaroy	Install direction and information signage to encourage and promote walking and mountain bike trails at Mt Wooroolin
Wondai	Support the South Burnett Mountain Bike Club's efforts to develop mountain bike trails at McEuen Forest and formalise a mountain bike trail connection with the Kilkivan to Kingaroy Rail Trail
Ficks Crossing	Establish improved access to the waterway (e.g. floating pontoon) to allow for fishing and non- motorised boat access (and tie-up)



South Burnett Regional Council

Sport analysis

Council currently manages sports parks in towns and villages that provide a variety of traditional sporting opportunities for the South Burnett's residents (and visitors).

Membership

Two relevant surveys (community and sports club) were available to the community during the project's engagement phase. Just under one half of community survey respondents participated in organised sport. Participation trends identified by the sports clubs were generally consistent with the national and state participation trends with junior participation increasing since 2014, while senior participation held steady (or declined).

Optimistically, over two thirds of the sports club respondents predict an increase in membership over the coming years as a result of local club promotion efforts and introduction of social competitions to attract new members. In regards to membership, the main areas of concern for clubs were lack of female participation and lack of youth participation.

Quality sports parks

Two thirds of community survey respondents rate the quality of sport facilities as either *above average* or *great*. This was reflected by the sporting club with consistently two thirds of respondents to the club survey rating facilities as satisfactory or exceeding the club's needs. Clubs were provided with a list of facilities most commonly found at the Council's sports parks and asked to indicate whether the facilities that they used were suitable for their requirements. The facilities the clubs identified as not suitable included toilets, changerooms and spectator facilities including shade, seating and water. In Council-wide type analyses (such as this Plan) it is common for clubs to report their primary issue to be a lack of fields/ovals/courts available for use. However, in a positive outcome for Council, the majority of respondents indicated that the number of playing fields/ovals was suitable. The main concerns for clubs were themed around ancillary facilities such:

- » shade, seating and water
- » public toilets
- » canteen facilities
- » changerooms
- » storage.

Current and future desired facility improvements (provided in survey responses) were also themed around ancillary facilities. Simple improvements and/or new infrastructure requests included:

- » shade for players and officials
- » better quality changerooms and toilets
- » storage facilities
- » basic clubhouse upgrades.

	needs		suitable	required
Seating/shade/water	5%	38%	52%	5%
Public toilets	6%	50%	(39%)	5%
Canteen facilities	3%	46%	34%	17%
Changerooms	0%	40%	(33%)	27%
Storage	0%	53%	33%	14%
Lighting standards	0%	56%	30%	14%
Maintenance of buildings	0%	64%	28%	8%
Facilities provided (e.g. chairs / tables / stage)	5%	54%	27%	14%
Clubhouse	0%	54%	26%	20%
Spectator area	8%	54%	23%	17%
Car parking	8%	68%	22%	2%
Number of playing fields/ovals /courts	1%	56%	17%	25%
Access and circulation	3%	74%	15%	9%

Exceeds Suitable

Not

New/upgraded infrastructure requests

Sporting clubs had mixed responses when asked who they contacted at Council regarding new/upgrading infrastructure and/or maintenance issues. Additional clarify should be provided by Council on its website and in other promotional material to increase awareness of what assistance is available from Council and the most appropriate section/Officer.

A Club Development Plan (or Business Plan) is a key tool to guide future planning for clubs. Any club that is serious about sustainability and future development should have a blueprint that shows the direction that it wishes to take. The plan should also justify why new and/or upgraded infrastructure is required and how the club plans to contribute financially to the development. Just under one half of South Burnett's sports clubs that responded to the survey indicated that they have a development plan. This level of planning could be improved and should be encouraged. Without a Club Development Plan (or similar) the organisation is likely to lurch in different directions as volunteers change over time. The Club Development Plan gives direction to the organisation and membership.

To prevent future ad-hoc development, Council should encourage clubs to prepare development plans, with assistance provided regularly by the State Government. Club Development Plans can then become requirements within Council's community grant and funding process.

Specialised sports

Aquatic facilities

Two thirds of community survey respondents rate the quality of aquatic facilities as *very good* or *great*. Perhaps even more encouraging, only 10% of respondents consider these facilities as *below average* or *poor*.

Key comments regarding the existing aquatic facilities included:

- » need for longer opening hours
- » complete maintenance in winter months
- » too many swimming pools for geographic area costing ratepayers a lot compared with usage.

Clearly, each of these suggestions is related to Council's ability to resource the aquatic facilities and what Council accepts as a suitable level of community service obligation.

It is important to note that Council owns and manages (currently via contract) the pools at Kingaroy, Nanango, Murgon and Wondai. The pools at Blackbutt and Proston are owned by Education Queensland with Council funding management and supervision.

Council needs to undertake structural investigations of the swimming pools to determine: the condition of these assets, whether extension of the life of the assets is possible (and the costs involved), the cost to replace the pools when they reach the end of their asset lives and the ongoing maintenance costs year-on-year. This factual information will provide the basis for an informed conversation with the community regarding the level of service Council can afford to provide within existing budget constraints. Alternate methods to provide community access to pools (e.g. community bus) should also be investigated.

Indoor sport

Council owns the indoor sporting facility housing the South Burnett PCYC. Operations and programs at the PCYC are managed by the Queensland Police Citizens Youth and Welfare Association (PCYC). The PCYC services the entire South Burnett as well as the nearby Cherbourg Aboriginal Shire Council area and is open weekdays and closed on weekends and public holidays. PCYCs' have a strong focus on providing youth services using sport and recreation as an effective community development tool. A diverse range of activities are offered at the PCYC catering for all ages.

Responses from PCYC program providers, Council staff and respondents to the community survey indicated that the PCYC was not supported by the broader South Burnett community as well as it could be, with travel distance from other towns and villages cited as the main barrier. Interestingly the time to travel to Murgon from Wondai and Kingaroy is comparable, or less than, travel times required to access indoor sporting facilities in larger urban centres and cities.

With ample space in the facility and potential for extension of hours, if warranted, there is opportunity for Council to facilitate additional complementary sub-tenants at the PCYC to increase utilisation and create a hub for youth outreach services (or similar).

Basketball and netball in Kingaroy currently access the indoor sports hall at the local high schools with the full support of the current Principals. Access to these facilities provides an all-weather venue for training and competition for basketball, and training venue for netball.

It is recommended that Council develop and maintain a strong working relationship with the high schools in the South Burnett to identify opportunities for community use of school facilities, and support local clubs and schools to make suitable arrangements.

Master plans

Master plans (or concept plans) are important tools to guide facility decision-making. They are particularly important for sports facilities where changes in club officials can alter former preferred directions.

Given the number of existing users, the range of facilities and identified need for upgrade, simple master plans are proposed for the sport grounds at Bjelke-Petersen Recreation Reserve, Murgon and Wondai sports grounds. It is important to point out that master planning of these sites can be completed quickly and inexpensively, provided open and honest communication with users and adherence to sport dimensions and safety distance occurs.

Extensive user group consultation and further site analysis should be the cornerstone for these planning activities.

Attracting events

During consultation, a number of sporting club representatives expressed a desire to attract more frequent regional- and Statelevel events and carnivals to the LGA. There are clear economic benefits that can be gained from hosting events of this nature. However, this Plan highlights that seeking to attract events for traditional sports is not a preferred directive.

State sporting organisations indicated that there are currently no traditional sports with a high enough level of infrastructure to attract events. Additionally, the proximity of the LGA to larger centres at Toowoomba and on the coast (Bundaberg and Hervey Bay), as well as Ipswich and South East Queensland make it unlikely for traditional sports to hold major events in the LGA.

With few clubs experiencing significant membership growth, there is little demand for higher levels of infrastructure (particularly if this is only being sought in an effort to attract events). Rather, the Plan recommends that Council supports non-traditional sporting groups (e.g. gliding) that have suitable existing facilities and are seeking to attract (or to continue hosting) state and national events.

Hard To Locate Sports (HTLS)

South Burnett will recognise the opportunities available for Hard To Locate Sports (HTLS) within the region. Hard to Locate Sports are defined as sports/recreation activities which do not traditionally or easily fit within an urban environment due to noise, dust, visual impact, or safety risks that are inherent in the activity.

Council will support a diverse range of accessible HTLS opportunities relevant to the targeted needs of the community and will support partnerships and external investment in existing facilities and future opportunities and precincts where they are deemed sustainable and appropriately located. Council encourages and supports HTLS to co-locate with compatible activities and facilities where possible.



Future direction of sport in the South Burnett

The community and Council aspire to be a healthy and active community that has access to a diverse range of places, spaces and activities that encourage and enable healthy lifestyle choices.

The following guiding principles have been developed to guide the future provision and management of sport within South Burnett:

- » ensure maximisation of facilities (formal and informal activities)
- » base decision-making on sound data and demand
- » master planning of key sports parks to ensure there is a demonstrated need for infrastructure upgrades
- » provide ongoing support and education to sport and recreation clubs
- » ensure ancillary facilities reflect the needs of participants, officials and spectators.

Priority actions

Council-wide	Commission a structural investigation of Council owned public swimming pools ('pool proper') in Kingaroy, Nanango, Murgon and Wondai to identify the remaining life of the assets and options for extension of the asset lives, to enable a conversation with the community regarding long-term replacement
Council-wide	Create incentives to encourage clubs and organisations to provide updated details for the community directory
Council-wide	Promote opportunities for sport and recreation organisations to access the range of club administration, coaching and officiating education and grant writing workshops available
Council-wide	Provide support to non-traditional sports currently attracting state and national titles
Council-wide	Partner with and support sport and recreation organisations to provide improved shelter, seating and access to water for spectators
Kingaroy	Support the redesign and reconstruct the Kingaroy netball courts including car parking areas
Kingaroy	Support the South Burnett Rugby League to light an additional field at Bjelke-Petersen Recreation Reserve for use by both rugby league and touch football
Kingaroy	Support Senior Soccer to upgrade field lighting and provide female-friendly facilities
Kingaroy	Support Kingaroy Tennis to upgrade court light fittings
Kingaroy	Support Senior Soccer to upgrade field lighting on two fields and develop female-friendly amenities
Kingaroy	Support Australian rules football to upgrade field lighting and develop female friendly amenities
Nanango	Support Nanango Netball Club with further redevelopment of courts and facilities
Murgon	Investigate opportunities for suitable additional tenants at the South Burnett PCYC to enhance utilisation and program delivery
Murgon	Upgrade training lights on one field and irrigation on playing fields
Wondai	Support the Shooting Complex to upgrade targets to meet current safety and competition standards
Kumbia	Refurbish two tennis courts (consider marking one as multi-sport)

South Burnett Regional Council

Community halls and activity spaces

While community halls and indoor activity spaces do not fall 'under the banner' of parks and open space, they do provide key areas for recreation and socialisation. In smaller towns and villages, a well-programmed community hall can play an important role as the indoor sport and recreation hub. The term 'community hall' used here refers to halls owned by Council and halls owned by churches, schools, not-for-profit and private organisations.

Of particular note is the increasing use of community halls for activities including pilates, yoga and aerobics classes and various forms of martial arts including karate and judo for example. Various forms of dancing are also taught and practiced in halls such as the dance academy operating from the Nanango Showgrounds pavilion for example.

In the South Burnett, many older community halls are reaching the end of the asset's useful life and require either major maintenance (at considerable cost), complete replacement, disposal (usually selling for private use) or demolition. This latter option is typically an emotional decision for users and the broader community to process due to memories made at these venues and the role the facilities played in creating social connections in the community. A range of social changes have contributed to changed use of community halls and has impacted on the number, size and distribution of halls in towns and villages.

Residents of towns and villages in the South Burnett have access to a community hall in most cases, with residents on rural properties required to travel into population centres. Anecdotally, the activities offered at different halls across the South Burnett draw people from across the area, for example residents of Cherbourg travel to Proston to participate in line dancing - a 40 minute drive each way.

Council has invested significant capital funds to ensure that residents in most towns and villages have access to high quality community halls. The cost to maintain and operate these facilities is considerable, with a key challenge being partial cost-recovery through hire fees and charges. Hire fees for Council owned halls varies across the local government area and can directly impact use of halls for recreation activities. Free or very low-cost access will not necessarily result in increased activation of community halls.

Activating existing facilities

Council is keen to have the existing network of community halls, libraries and community centres as vibrant and busy community recreation and event facilities. Currently, it appears that many of these facilities are largely under-utilised and there is no central role within Council driving this desire for well-activated spaces.



Future direction of community halls and activity spaces in South Burnett

The community and Council aspire to be a vibrant and engaged community that has access to a diverse range of places, spaces and activities.

The following guiding principles have been developed to guide the future provision and management of community halls and activity spaces within the South Burnett:

- » assist to promote existing activities and opportunities
- » encourage greater use of existing facilities
- » base decision-making on sound data and demand.

Priority actions

Council-wide	Investigate opportunities to increase community access and programming at community halls and centres (particularly where it encourages socialisation for older residents)
Council-wide	Target promotion of Council's grants for services and programs to private providers of physical activity and fitness classes to encourage use of community halls (for all ages)
Council-wide	Expand the role of the libraries as community centres and activity spaces. (Consider after-school activities for children, activities for the unemployed, activities for those not interested in traditional sport and parents caring for very young children/infants)
Council-wide	Provide in-principle support to not-for-profit community groups applying for grants and funding to improve facilities such as halls (not owned by Council) and services that provide sport and active recreation benefits for residents



This page has been left blank intentionally

Section six - Community town and village priorities

Kingaroy Nanango Murgon Wondai Blackbutt Key issues Villages Benarkin Kumbia Maidenwell Memerambi Wooroolin Tingoora Hivesville Proston



SOUTH BURNETT REGIONAL COUNCIL

Kingaroy

Kingaroy is the administrative centre of the LGA. With a 2016 population of 10,020 people, limited future growth is projected.

With a median age of 37, Kingaroy's population is only slightly older than Queensland's median age of 35. However, the proportion of children aged 0 to 14 years is slightly higher than the Queensland figures, suggesting there are a number of young families in the area. This is further supported by the fact that there are four primary schools and three high schools in the town.

Kingaroy's central business district is located 'centrally' in the town and includes the town's main sporting grounds, community and cultural facilities, retail and administrative services. Upgrades to the Kingaroy CBD are being considered that include activation of the area with improved vehicle and pedestrian movement as well as furniture to create an enhanced community meeting place.

Residential areas surround the CBD to the north, west and south with agricultural and industrial activities directly to the east.

Overall, Kingaroy is an active town and offers a variety of recreation and sporting opportunities to residents and visitors. The main sporting hub of the LGA, there is a large sporting precinct including a variety of field sports and tennis courts, showgrounds, a private golf course, netball courts and a public swimming pool adjacent the town's main recreation park and community event space.

Memorial Park, located a city block to the west of the CBD, is a key community asset and a popular location for informal recreation and community events. Swimming for sport and leisure at the pool located at the corner of the park is also popular. A well designed and shaded playground for toddlers through to pre-teens is a popular feature at the park with large shelters, tables and chairs and toilets in close proximity. The park is well shaded by trees with open areas and internal paths make it highly accessible.

Apex Park and Lookout, Mt Wooroolin and Carroll Nature Reserve also provide opportunities for recreation, with netball facilities being located at Rotary Park.

The recently developed Kilkivan to Kingaroy Rail Trail provides a recreation corridor extending north, and is fast becoming a popular recreation facility with an all weather sealed surface attracting walkers and cyclists, individually and in groups.

Further development of Kingaroy's recreation and sport parks is required to ensure the needs of the community are met, as well as extension of the town's walk and cycle pathway network to support these popular activities. Overall, Kingaroy's open space network is well established for the existing and future population.



Snapshot

Current population (2016)	10,020
0 - 14 years	21.7%
15 - 24 years	13.2%
25 - 34 years	12.7%
35 - 44 years	11.5%
45 - 54 years	11.4%
55 - 64 years	11.5%
65 years and over	18.2%
Median age (2016)	37
Households with children	56.6%
Unoccupied private dwellings	10.7%
Do not have a motor vehicle	7.1%

In addition to Kingaroy's open space network, residents and visitors have the opportunity to participate in a number of outdoor recreation activities, offered by the surrounding natural areas:

- » Bjelke-Petersen Dam (Lake Barambah)
- » Boondooma Dam (Lake Boondooma)
- » Gordonbrook Dam
- » Ficks Crossing
- » State and National Parks.

Recreation and sport in Kingaroy

Map ID	Reserve name	Current classification	Activity
Recre	ation parks		water
8	O'Neill Square	Town	walking, cycling, resting, trail head
4	Memorial Park	Regional	playground, picnicking, walking,
6	Bjelke-Petersen Recreation Reserve	Local	walking, cycling, exercise stations
18	River Road Park	Local	playground, informal sport
17	Lions Park	Local	playground, picnicking, walking, cycling
12	APEX Park	Local	playground, picnicking, lookout
16	Senior Citizens Park	Local	picnicking, nature appreciation, bird watching, walking, cycling
3	Earle Park	Local	undeveloped
15	Youth Park	Local	wheeled recreation device facility
9	Rotary Park	Local	picnicking
10	Adermann Park	Local	playground
13	Carew Park	Local	undeveloped
14	Carroll Nature Reserve	Local	nature appreciation, bird watching, walking
2	Mt Wooroolin	Local	nature appreciation, bird watching, walking, mountain bike riding, sight seeing
Sport	s parks		
6	Bjelke-Petersen Recreation Reserve	Town	rugby league, cricket, touch football, tennis, football (soccer) football (Australian rules)
9	Rotary Park	Town	netball
Speci	alised sports		
÷	WJ Lang Memorial Olympic Pool	Aquatic	swimming, learn to swim
7	Kingaroy Showgrounds	Showgrounds	motor sports, equestrian, community halls
20	Kingaroy Soaring Club	Private	gliding
21	Kingaroy Golf Club	Private	golf
-	Kingaroy Pistol Club	Private	pistol shooting
Comn	nunity facilities		
-	Kingaroy Town Hall	Community facility	indoor bowls, various
•	Kingaroy Town Common Hall	Community facility	yoga, various
-	Kingaroy Satellite Cinema	Private	squash
Schoo	l facilities		the second s
-,	Kingaroy State High School	Education	netball, basketball, futsal, volleyball
-	St Mary's Catholic College	Education	futsal

South Burnett Regional Council

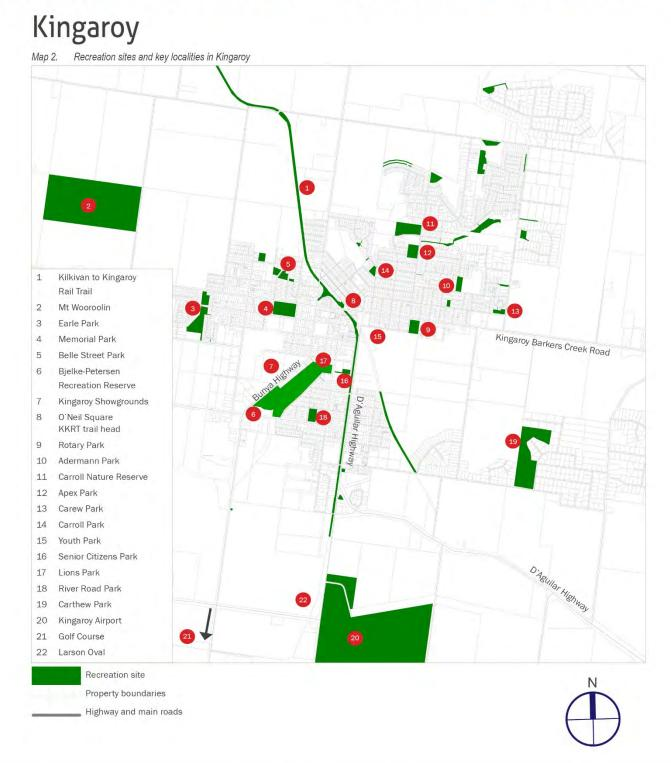
Access to experiences

The open space network in Kingaroy offers a number of experiences and activities for residents and visitors. Creating supportive environments for these opportunities is also an important ingredient to facilitating increased use and value of the open space network.

The experiences in the table adjacent are provided in Kingaroy and surrounding areas.

Residents have access to a variety of sport and recreation experiences. However, site inspections identified a lack of infrastructure to support informal recreation, such as connecting pathways, signage, and bench seats along walk cycle routes. Despite this, residents continue to be physically active and participate in a number of organised informal recreation activities.

Activity/ Experience	Supporting embellishments/facil	ities	
Water based	Aquatic facility		
Access to nature	Undeveloped green space		
	Natural areas		
Escape, break-out	Lookout		
nd recreation reas	Shaded seating areas		
areas	Formal/structured gardens		
Comfort/safety	Public toilets		
	Signage		
Indoor recreation/	Community halls	٠	
community meetings	Indoor sports hall		
mooringo	Indoor community space		
Outdoor	Bushwalking		
recreation	Mountain biking		
	Wheelchair friendly activities		
Picnics	Covered gazebos to cater for large groups	•	
	Table, seats and shade		
	BBQ facilities (electric)		
Playgrounds	Toddler		
	Young children	•	
	Youth		
Sport	Fields/ovals/courts (Council)		
	School fields/ovals/courts (for public use)	•	
	Horse friendly facilities		
	Private		
Activities	Skate park	•	
	BMX track		
	Outdoor fitness equipment		
Walking and	Footpaths		
cycling	Shared paths/cycleways		
	Bicycle parking		
Cultural/	Open space for markets		
community events	Open space for events	-	



South Burnett Regional Council

Use and values

Kingaroy's open space network is well used with two-thirds (66%) of survey respondents using the network once a week or more.

Consistent with State and national trends, walking remains the most popular activity participated in at 51% of respondents; 80% when combined with bushwalking. Other popular activities included:

»	swimming (recreation not club)	39%
>>	gardening	36%
»	playing in the park	31%
>>	fishing	27%

Of those surveyed, 43% also participated in organised sport.

Interestingly, the most popular place to recreate was at home (50%) followed by:

>>	local footpaths	43%
>>	swimming pool	41%
>>	parks	37%
»	rail trail	34%

South Burnett's dams, lakes and surrounding natural areas were also important places for recreation (between 20% to 30% of respondents).

Respondents were also asked to note their favourite open space in the LGA. Kingaroy residents' favourite locations were:

»	Memorial Park	35%
»	APEX Park	10%
»	Mt Wooroolin	10%
>>	Kilkivan to Kingaroy Rail Trail	7%
>>	Bjelke-Petersen Dam/Lake Barambah	6%

The majority of respondents (90%) rated the importance of open space as either important or very important and valued their surrounding open space because:

- » it allows people to spend time with their family and friends
- » the natural setting and interaction with nature
- » place to unwind and relax and exercise
- » close to home.

The majority of respondents also believed that open space should be a high or very high priority for Council. If given the opportunity to improve open space network, Kingaroy survey respondents would support/improve/develop:

- » more community events in public parks
- » provision of places/facilities for young people
- » shade across all parks and pathways
- » improved picnic facilities and facilities at water bodies
- » infrastructure development along the rail trail
- » enhancement of Senior Citizens Park ('duck pond park')

- » upgrade of the swimming pool
- » walk cycle track connection and upgrade of Mt Wooroolin
- » upgrade APEX Park lookout
- » access to sport facilities for social use.

Respondents were also in favour of rationalising small, under utilised parks in favour of larger quality town parks. They would also like to see Mt Wooroolin activated to reduce undesirable behaviour.

When asked if they had experienced any barriers to using open space, the top five responses were:

- » lack of shade
- » they are poor maintained and/or unclean
- » lack of connectivity between walk/cycle paths
- » there is a lack of variety/boring
- » there is a lack of toilets.

Respondents were asked to rate the quality of the LGA's sport and recreation facilities.

	poor quality	neutral	great quality	don't know
Aquatic facilities	10%	23%	60%	7%
Sportsfields	8%	31%	48%	13%
Equestrian facilities	18%	10%	4%	68%
Playgrounds	9%	29%	54%	8%
Skate parks	18%	22%	28%	32%
Natural bushland	14%	21%	52%	13%
Places to relax and socialise	20%	27%	43%	10%
Community hall / centre	13%	24%	45%	17%
Activities for youth	40%	24%	16%	20%
Activities for seniors	18%	17%	24%	41%
Low cost/free activities	39%	20%	17%	24%

If respondents were in charge of the provision of open space over the next 10 years, the top three priorities identified include:

- » more community events in public parks
- » provision of places/facilities for young people
- » shade across all parks and pathways.

Analysis of open space

Land for recreation open space

Kingaroy has a range of recreation parks that provide a range of activities for all ages. However, younger children are seeking more challenging play opportunities while older youth need the skate park to be in a safer location, and generally more shade within parks and an improved path system.

Council has invested in a number of master and concept plans to guide contemporary development of recreation parks. To ensure implementation of these plans it is recommended they are reviewed by the community and Council and formally adopted to allow appropriate budget and resource allocation.

Improved connectivity through additional pathways will support activation of recreation parks, and additional directional and information signage and promotion is recommended to assist residents and visitors discover and explore the opportunities on offer.

Land for sport open space

Kingaroy has an adequate supply of land for outdoor sporting purposes. Some sports have expressed the need for 'home' grounds and these can be accommodated within existing grounds. New arrangements for collocation will require facilitation by Council to ensure equitably access for training and competition. Additional field and court lighting, upgrades or refurbishment of ancillary facilities and provision of spectator facilities will be a key requirement to support participation in sport. The exception to this is Kingaroy netball courts which require redevelopment in the near future.

Access to local high school indoor sport facilities is filling the need for indoor sport, and the PCYC in Murgon is a comparatively short driving distance providing additional opportunities. There is an opportunity for activity providers to arrange 'outreach' expansion of programs to other towns and villages in the LGA (e.g. gymnastics).

Community facilities

It is not necessarily Council's role to be a provider of activities. However, Council should take a more active role in recognising and promoting the activities that are currently undertaken by private providers particularly within community facilities.

Council facilities such as the town hall, town common hall, showground halls and library should also be further promoted as areas available for indoor community activities.

Kingaroy Airport is a certified airfield with the Civil Aviation and Safety Authority (CASA) for Regular Passenger Transport (RPT) services. Council is obliged under the Commonwealth Government's Aerodrome Local Ownership Plan (ALOP) to maintain and operate the Kingaroy Airport as an airport. Strategically, Council needs to retain certification of the airport for current commercial use, and for RPT or further commercial opportunities in the future.

When considering state and national gliding competitions and events, development at the Kingaroy Airport needs to occur without impacting the primary purpose of the airport.

Access and experiences

While there are a range of sport and recreation opportunities currently available for residents and visitors, enhanced promotion and activation are required. For example, the town is well-suited as a base to access outdoor recreation opportunities and yet activities such as mountain biking, bushwalking and kayaking have historically received very limited resourcing or attention.

Additionally, greater emphasis is required on the provision of directional and interpretive signage. Areas such as Mt Wooroolin, Apex Park Lookout and Carroll Nature Reserve are well-suited to interpretive signage such as flora and fauna species and other points of interest. As the walk/ cycle network continues to be developed across the town, directional signage should be installed so that users understand how far it is to key areas such as the central business district, key sport and recreation facilities and other community facilities.



Kingaroy priority actions

Town	-wide
K1	Develop and maintain strong working relationships with high schools in Kingaroy to support and facilitate continued use of indoor sport court facilities by local sport clubs
K2	Actively promote and encourage use of the South Burnett PCYC, supporting community-based solutions (e.g. car pooling to activities)
K3	Rationalise Adermann Park
Aqua	tic Centre
K4	Within the life of this Plan, Council's public swimming pools will be at the end of their useful asset lives. In the next 3-5 years Council needs to investigate the feasibility of replacing its public pools in Kingaroy, Nanango, Murgon and Wondai in consultation with the community and with a clear picture of the probable capital cost of replacement and ongoing operations year-on-year
К5	Commission suitably qualified engineers to undertake a detailed and 'intrusive' investigation of the structural integrity of Council's public swimming pools, and provide a report on the remaining life of pool structures and associated plant and equipment. Include concrete testing of pool structures and balance tanks, intrusive CCTV inspection of in-ground pipe work and pool leak testing. The report should include recommendations to cost effectively extend the life of existing assets
K6	Develop a high level concept plan for redevelopment of WJ Lang Memorial Pool prior to works on the amenities, offices and kiosk, to allow a strategic approach to incorporation of potential future changes to the facility
K7	 When redeveloping the amenities, offices and kiosk for the WJ Lang Memorial Pool consider: orientation of the kiosk to allow a serving window directly facing Memorial Park (preferably in clear sight of the playground) access to the pool from Memorial Park consideration and orientation of facilities to accommodate potential future experiences including water-play and leisure pool
Kinga	aroy Golf Club
К8	Support the Kingaroy Golf Club to apply for external funding for improvements including upgrading of greens, irrigation system and refurbishment of the clubhouse (e.g. internal painting)

Memo	orial Park
K9	Upgrade the dog off-leash area with improved fencing, seating, shade, water and agility equipment. Consider segregated areas for small and large dogs
K10	Identify core infrastructure requirements for community events (e.g. power, water) and make improvements to facilitate easier access for this purpose
K11	Construct internal pathways connecting play nodes, toilet, shelters, water bubblers and entry gate(s) to improve access
Kinga	roy Airport
K12	Develop clear terms of reference for the Kingaroy Airport Working Group including appropriate Council staff and representatives of the Kingaroy Soaring Club to identify options for redevelopment of facilities at the Airport to support ongoing success of the club, and that contributes to economic benefit to the South Burnett LGA
K13	Recognise and support the Kingaroy Soaring Club's efforts to regularly attract and secure state and national events to Kingaroy and leverage these events to promote broader attractions of the South Burnett region
K14	Develop a high level concept plan over land adjacent the Kingaroy Airport to cater for location/ potential relocation of motor sports
Lions	Park
K15	Remove old existing signage. As the playground equipment reaches the end of its useful life, remove it and create a rest stop with basic all ages play equipment e.g. swings, as well as information and promotion signage encouraging visitors to explore the South Burnett
Mt Wo	ooroolin
K16	Install directional and information signage to encourage and promote walking and mountain bike riding on existing trails
K17	Incorporate allowance for widening of the verge (on Haly Street and Mt Wooroolin Road) in any civil works to allow off-road walking and mountain bike riding to Mt Wooroolin

Bjelke	-Petersen Recreation Reserve	APEX	Park
K18	Continue to implement the 'Town Common Master Plan' including recommendations from this Plan	K33	Clear vegetation currently impeding the views from APEX lookout
K19	Identify core infrastructure requirements for community events (e.g. power, water) and make improvements to facilitate easier access for this purpose	K34	Provide simple directional signage to direct people from either end of APEX park e.g. playground to lookout; lookout to playground.
K20	Identify locations for spectator shade and seating, and access points for drinking water	K35	Construct an accessible pathway to connect the car park to the toilet building
K21	Light an additional field to accommodate rugby league and touch football training	K36	Consult with residents in Farr and Mcdiarmid Streets regarding an additional small car park at the western entry to the park prior to design and costing
K22	Investigate the collocation of junior cricket with	Senio	r Citizens Park
	football (soccer) or alternative sites for junior cricket including use of school facilities	K37	Remove timber BBQs and park furniture at the end o its useful life
K23	Assess the condition of the toilets and canteen at the rugby league/touch football fields and tennis	K38	Install park benches with arms to support sitting and standing by older aged people
	courts to determine if refurbishment or replacement is warranted	K39	Construct pathways to accommodate mobility scooters and connect pathways to bench seating locations
K24	Support the tennis club to develop a court lighting design using contemporary technology (e.g. LED),		I Nature Reserve
	cost the design and support the tennis club to apply for external funding to replace light fittings	K40	Install simple directional signage at key locations to guide people through the site
K25	Support football (Australian rules) to develop unisex	K41	Replace the property boundary fence
14	or female friendly amenities and upgrade field lighting for training purposes	K42	Consider establishment of a 'Friends of Carroll Nature Reserve' group to assist Council to control
K26	Support the Senior Soccer Club to develop female/		weeds and plant native endemic specie
	unisex change rooms including accessible toilets and showers, baby change facility and lockable shower cubicles	Youth K43	Park Investigate and secure tenure of the land that the Youth Park is constructed on
K27	Support the Senior Soccer Club to upgrade to LED lights on two training fields	K44	Collaborate with the South Burnett CTC to develop a transparent agreement with Council regarding
Netba	Il Courts		cleaning of the Youth Park and repairs and
K28	Support the redesign of netball courts (in accordance		maintenance of assets, for the benefit of users
	with Netball Australia specifications) to include required run off clear space at sides and end lines, resolve drainage issues and accommodate lighting and for at least one court, shade and spectator seating.	K45	Investigate suitable alternate sites for a new skate park in Kingaroy using siting checklists contained in published skate facility guides, to provide options if relocation is required in the future
K29	Install low (500mm) fencing to prevent balls rolling	Carew	Park
	into car parks and nearby roads. Fencing should not prevent access by residents for casual use	K46	Investigate the development of a green space with the members of the Carew family and other community
K30	Review/redesign the car park including entry and exit. Grade the unsealed car park in the short term to limit		organisations.
	water pooling and potential damage to courts and consider sealing in the medium to long term	Earle K47	Investigate the development of a green space in
K31	Work in partnership with netball to co-fund refurbishment		partnership community organisations.
	of the clubhouse, toilets and changerooms, particularly	Comn	nunity Halls
Dotor	measures to increase security.	K48	Provide support to not-for-profit community groups
Rotary K32	In consultation with the Rotary Club, rationalise		applying for grants and funding to improve facilities





Nanango



Snapshot

Current population (2016)	3,599
0 - 14 years	17.9%
15 - 24 years	10.0%
25 - 34 years	8.9%
35 - 44 years	9.3%
45 - 54 years	13.0%
55 - 64 years	14.4%
65 years and over	26.3%
Median age (2016)	48
Households with children	48.7%
Unoccupied private dwellings	12.7%
Do not have a motor vehicle	7.1%

Located on the D'Aguilar Highway, Nanango has a history of timber-felling, farming and mining, and is the fourth oldest town in Queensland. With a population of 3,599 (as at the 2016 Census) Nanango is the LGA's second largest township.

Overall, the Nanango community is predominantly older, with a median age of 48, 3 years older than the South Burnett's median age of 45, and 5 years older than Kingaroy's median age of 37. Compared to the South Burnett (at 50.7%), Nanango has a lower proportion of families with children (48.7%), this is further reflected by two primary schools and single high school.

Similar to the South Burnett's population trend, Nanango's population is ageing, with limited growth predicted. The future planning of recreation and sport in the town will need to cater for both the youth and elderly, two different niches. Youth will require access to higher impact activities such as organised sports, interesting play elements that cater for a variety of ages and hang out spaces. The older population will prefer low impact activities such as walking and supporting infrastructure (bench seating, shade and formalised walking paths).

Nanango offers a variety of recreation and sporting opportunities for residents and visitors. There are sport fields and courts, playgrounds, walking tracks, skate park, aquatic centre, showgrounds, golf course, motor sport facility and community halls. A number of State Forests and National Parks are in close proximity to Nanango, most notably the Bunya Mountains to the south-west providing outdoor recreation opportunities for residents.

Recently upgraded, the main street of Nanango is pedestrian friendly and features many historic references and points of interest.



Recreation and sport in Nanango

Recreation and sport is well catering for in Nanango with a range of Council and privately provided opportunities available.

Map ID	Reserve name	Current classification	Activity
Recreati	ion parks		
1	Pioneer Park	Town	wheeled recreation devices, picnicking, playground, nature appreciation
3	Lions Park	Local	playground, picnicking, tourist stop
9	Butter Factory Park	Local	playground, children's bike track, bmx, fishing
16	Reg McCallum Park	Local	rest
19	Mt Stanley Road Dog Park	Local	dog off-leash
17	Green Park	Local	playground
4	Tipperary Flat	Local	walking, bushwalking, cycling
20	National Serviceman's Park	Local	memorial
Sports p	parks		
12	Nanango Sports Ground	Local	cricket, football (soccer), dog obedience
6	Nanango Netball Courts	Local	netball
2	Kassulke Park	Local	rugby league
Speciali	sed sports parks	-	
18	Nanango Golf Club	Private	golf
15	South Burnett Aquatic Centre	Aquatic	swimming, learn to swim
7	Nanango Showground	Showgrounds	equestrian, markets, dance (hall)
11	The Burnett Courts	Tennis	tennis
	Burnett Equestrian Group Grounds	Private	equestrian
14	Nanango Bowling Club	Private	lawn bowls
5	Lee Park / Nanango Race Club	Private	equestrian, horse racing
13	Go-kart	Private	go-kart
Commu	nity facilities		
÷	Nanango Cultural Centre	Community facility	indoor bowls, meetings
-	Nanango Blue Light Disco	Private	disco, skating
3	Nanango Darts Club	Private	darts, playgroup
-	Nanango Squash Courts	Private	squash, fitness
School f	acilities		the Part of the second s
-	Nanango High School	Education	potential for indoor court sports

Nanango Map 3. Recreation sites and key localities in Nanango Diaguijar Huy (96) MStanley Rd 18 Pioneer Park 1 2 Kassulke Park 3 Lions Park Drayton St 4 **Tipperary Flat** 5 Lee Park 11 6 Nanango Netball Courts 7 Nanango Showgrounds 8 Grey Street wetlands 9 Butter Factory Park 10 Mount Stanley Road Dog Park 11 Tennis courts Aguilar Hwy 12 Nanango sports ground 13 Go-kart 14 Lawn Bowls 15 South Burnett Aquatic Centre 16 Reg McCallum Park 17 Green Park 18 Golf Course 19 Nanango Fauna Sanctuary 20 National Serviceman's Park Recreation site N Property boundaries Highway and main roads

Access to experiences

The open space network in Nanango offers a number of experiences and activities for residents and visitors. Creating supportive environments for these opportunities is also an important ingredient to facilitating increased use and value of the open space network.

Activity/ Experience			Activity/ Experience
	Aquatic facility	•	Playgrour
Access to nature	Undeveloped green space		
	Waterways	•	
	Natural areas	•	Sport
Escape, break-out	Lookout		
and recreation	Shaded seating areas	•	
areas	Formal/structured gardens		
	Library	•	
Comfort/safety	Public toilets	•	Activities
	Signage		
Indoor recreation/	Community hall		
community meetings	Indoor sports hall	•	Walking a
meetings	Indoor community space	•	cycling
Outdoor	Bushwalking		
recreation	Mountain biking		Cultural/
	Fishing facilities		communi
	Camping		
	Wheelchair friendly activities		-
Picnics	Covered gazebos to cater for large groups		
	Table, seats and shade		
	BBQ facilities (electric)	•	

The following experiences are provided in Nanango and surrounding areas.

Activity/ Experience	Supporting embellishments/facilities		
Playgrounds	Toddler	•	
	Young children		
	Youth		
Sport	Fields/ovals/courts (Council)		
	School fields/ovals/courts (for public use)		
	Horse friendly facilities		
	Private		
Activities	Skate park		
	BMX track		
	Outdoor fitness equipment		
Walking and	Footpaths		
cycling	Shared paths/cycleways		
	Bicycle parking		
Cultural/	Open space for markets		
community events	Amphitheatre/gazebo/stage	•	
	Open space for events		



Use and values

Overall, open space and recreation is rated as a high priority for Nanango residents (that completed the survey). Approximately 84% indicated this should be a *high* to very *high* priority for Council, while 72% noted that it was a *high* priority for themselves and their family.

Just over 56% of Nanango respondents visited the open spaces in the area at least once a week. The most popular open spaces to visit were:

1.	Pioneer Park	53%
2.	Lions Park	47%
3.	local footpaths and at home	35%
4.	local roads for walking and cycling	29%
5.	park	24%
The	e ton five activities that respondents n	articinated

The top five activities that respondents participated in while visiting the open space include:

1.	swimming (recreation not club)	56%
2.	walking	50%
З.	playing in the park and fishing	44%
4.	gardening	39%
5.	horse riding	28%.

Under half of the respondents indicated that they participated in organised sporting competitions within the LGA.

Consistent with the most popular activities and open space to visit, the residents valued the following attributes of the open space network:

- » they are close to my home
- » they appeal to the whole family
- » then encourage social interaction with the community
- » they allow me to spend quality time with my family
- » they provide me with a place to exercise
- » the interaction with the natural environment
- » the natural setting.

Respondents were asked what their favourite open space/ park within the South Burnett was and why. Memorial and Apex Parks in Kingaroy, BP Dam and Butter Factory Park were popular places. Many liked the children's bike track at Butter Factory Park and the variety of play equipment in Memorial and Apex Parks (flying fox), while others preferred the natural environment and water-based recreation activities provided at BP Dam.

Despite 56% of respondents visiting the open space network at least weekly, some experienced a number of barriers to using the open space. The most common barriers were:

- » they are poorly maintained and/or unclean 39%
- » no public access to sports grounds (football) 39%
- » there is no shade 33%.

Residents were asked to rate the quality of open space and recreation opportunities across the LGA.

	poor quality		great quality
Aquatic facilities	22%	50%	22%
Sports parks	28%	22%	50%
Equestrian facilities	22%	11%	17%
Playgrounds	(44%)	44%	11%
Skate parks	33%	33%	11%
Natural bushland	22%	17%	50%
Places to relax and socialise	33%	28%	33%
Community hall / centre	50%	22%	11%
Activities for youth	67%)	0%	11%
Activities for seniors	33%	22%	11%
Low cost/free activities	61%	17%	6%

It should be noted that the Nanango Cultural Centre is an excellent venue, particularly for town the size of Nanago.

When residents were asked their opinion on what the top three open space priorities should be for Council over the next ten years, priorities included:

- » new/upgraded playgrounds
- » provision of places/facilities for young people
- » more community events in public parks

Respondents also noted the following open spaces in Nanango that they would upgrade:

- » Nanango Showgrounds for equestrian activities
- » Nanango netball courts
- » Pioneer Park.



Analysis of open space Land for recreation open space

Overall, Nanango residents are well supplied with land for recreation. However, the quality and variety of embellishments within these parks is a growing concern among residents and users. Consistent with the results from the community survey, school visits also highlighted that the existing recreation parks did not meet school children's recreation needs. The dirt bmx track is located in a stormwater overflow and separate to the skate park located at Pioneer Park. Pioneer Park's play equipment is only suitable for toddlers and young children.

The creation of three recreation hubs in Nanango would provide separate spaces for the older youth and younger children. Pioneer Park has the opportunity to be developed as a space to cater for older children and teenagers with an upgraded wheeled recreation device facility, dirt bmx track, hang-out areas, and walk and cycle trails throughout the park. It is also recommended that the dog park is relocated from Mt Stanley Road to Pioneer Park, to increase its accessibility and the socialisation benefits of the facility. Lions Park should continue to cater for Nanango's toddlers and young children, along with Butter Factory Park, catering primarily for toddlers and preschool aged children.

The wetland area adjacent to Grey Street and Mount Stanley Nature Reserve are located in close proximity to residential areas in Nanango, however neither have been enhanced to provide informal recreation opportunities for residents. Simple developments such as directional signs and/or recreation paths connecting them to town, picnic facilities and bench seats could activate these spaces.

Green Park is a small 'pocket park' with a play unit for toddlers. Responses to the community survey indicated that this park is not valued, therefore rationalisation is proposed. Once the dog park is relocated to Pioneer Park, rationalisation of Mt Stanley Road Park is also proposed.

Land for sporting facilities

Nanango is well supplied with land for sporting facilities. The Nanango sports ground provides good local facilities for football (soccer) and cricket although improved irrigation is required to maintain turf to a safe standard. The toilets and change rooms at the sports grounds require refurbishment. Rugby league is well catered for at Kassulke Park with plans to develop a mini-mod field in the future for training and juniors. Burnett tennis courts are in good condition with serviceable amenities and clubhouse. During development of this Plan the Nanango netball courts were identified as requiring urgent works, preferably reconstruction. Having secured a range of funding from different sources, the netball courts are in the process of being replaced. Ancillary facilities such as the clubhouse and toilets also require refurbishment.

Nanango Showgrounds provide facilities for a range of equestrian pursuits, as well as dance in its large hall, community markets, and host community and commercial events. The showgrounds has excellent facilities and is a wellmanaged and maintained site. Further development of the site has been planned and is recommended in this Plan.

As well as equestrian sports, other specialised sporting activities that are popular in Nanango included golf and lawn bowls.

Access to experiences

As previously mentioned, Nanango is lacking a variety of play experiences. *New/upgraded playground* and increasing the provision of *places/facilities for young people* were identified as the top two priorities respondents would focus on if they were in charge of Council's open space network planning. The upgrade of Pioneer Park as the older youth park and Lions Park and Butter Factory Park as the toddler and younger youth park will ensure that a variety of play experiences are provided and are age-appropriate for the desired users.

Nanango Showgrounds provides an excellent facility to hold community events. Upgrades to the showgrounds should include additional facilities and services that support community events, such as arena lighting.

Swimming is popular particularly during warmer months, and the hydrotherapy pool is used for learn-to-swim and other programs. All year access to the facility is valuable to users from across the LGA. A relatively new facility, it is recommended that attendance figures are recorded to inform annual operational and service reviews.

Nanango priority actions

Town-w	ide
N1	Develop and maintain a strong working relationship with Nanango High School to suppor and facilitate potential future use of indoor sport facilities by local sport clubs
N2	Rationalise Green Recreation Reserve
NЗ	Rationalise unnamed and undeveloped open space (Lot 90 SP 122591)
N4	Rationalise Mt Stanley Road Park after relocation of the dog off-leash facility to Pioneer Park
Pionee	r Park
N5	Develop an overall concept plan for Pioneer Park including the following elements:
	 upgraded play node incorporating inclusive elements (paths, sensory garden, tactile) expand existing skate park USB recharge points in shelters circuit of walk/cycle trails throughout the park off-leash dog area directional, distance and information signs gate/bollards to restrict vehicle access planting plan to create additional shade, define entries and boundaries and create outdoor rooms
N6	Commence planting additional shade trees throughout the park at key locations where people gather
Butter I	Factory park
N7	Construct a pathway to connect the park with the footpath across the road in front of the school
N8	Remove the dirt bmx pump track from the drainage reserve adjacent Butter Factory Park
N9	Construct an additional shelter with tables and chairs inside the fenced park area
N10	Plant shade trees within the fenced park area and along the creek bank to the rear of the park and install bench seating where people fish
Mt Star	nley Road park
N11	Remove the cricket nets
N12	Relocate the dog park to Pioneer Park

number of visits to the South Burnett Aquatic Centre to inform annual operational and service reviewsTipperary FlatN14Install signage to indicate the distance, time to walk, and markers along the pathway circuitShowgroundsN15Support the Nanango Showgrounds to seek external funding to light the main arena to facilitate sporting and community eventsN16Support the Nanango Showgrounds to seek external funding to reorient the smaller arena accommodate additional equestrian activities and eventsN17Redevelopment of existing grass courtsN18Work in partnership with netball to co-fund refurbishment of the canteen, toilet and chang rooms sufficient for local useBurnett CourtsN19Liaise with the club to arrange a pedestrian ga to remain unlocked to provide public access to tennis court for social gamesNanango Sports GroundN20Promote the Cultural Centre as a key venue for recreation activities, meetings, social functions training courses and wet weather training and exerciseN21Design and seek external funding for upgrades to the clubhouse to achieve appropriate changerooms, toilets, canteen and storage facilitiesN22Support the sport clubs at the Nanango sports	N13	Implement an accurate method to record the
reviewsTipperary FlatN14Install signage to indicate the distance, time to walk, and markers along the pathway circuitShowgroundsSupport the Nanango Showgrounds to seek external funding to light the main arena to facilitate sporting and community eventsN15Support the Nanango Showgrounds to seek external funding to reorient the smaller arena a accommodate additional equestrian activities and eventsN16Support the Nanango Showgrounds to seek external funding to reorient the smaller arena a accommodate additional equestrian activities and eventsN17Redevelopment of existing grass courtsN18Work in partnership with netball to co-fund refurbishment of the canteen, toilet and chang rooms sufficient for local useBurnett CourtsN19Liaise with the club to arrange a pedestrian ga to remain unlocked to provide public access to tennis court for social gamesNanangoPromote the Cultural Centre as a key venue for recreation activities, meetings, social functions training courses and wet weather training and exerciseN20Promote the Cultural Centre as a key venue for recreation activities, meetings, social functions training courses and wet weather training and exerciseN21Design and seek external funding for upgrades to the clubhouse to achieve appropriate changerooms, toilets, canteen and storage facilitiesN22Support the sport clubs at the Nanango sports	NIO	number of visits to the South Burnett Aquatic
walk, and markers along the pathway circuitShowgroundsN15Support the Nanango Showgrounds to seek external funding to light the main arena to facilitate sporting and community eventsN16Support the Nanango Showgrounds to seek external funding to reorient the smaller arena a accommodate additional equestrian activities and eventsN17Redevelopment of existing grass courtsN18Work in partnership with netball to co-fund refurbishment of the canteen, toilet and chang rooms sufficient for local useBurnett CourtsN19Liaise with the club to arrange a pedestrian ga to remain unlocked to provide public access to tennis court for social gamesNanangoCultural CentreN20Promote the Cultural Centre as a key venue for recreation activities, meetings, social functions training courses and wet weather training and exerciseNanangoSports GroundN21Design and seek external funding for upgrades to the clubhouse to achieve appropriate changerooms, toilets, canteen and storage facilitiesN22Support the sport clubs at the Nanango sports		이 같은 것 같았다. 전 가지에 한 것이지 않는 것 같아요. 이 것이 가장 것 것 같아요. 이 가지 않는 것 것 같아요. 이 것 같아요. 이 것
walk, and markers along the pathway circuitShowgroundsN15Support the Nanango Showgrounds to seek external funding to light the main arena to facilitate sporting and community eventsN16Support the Nanango Showgrounds to seek external funding to reorient the smaller arena a accommodate additional equestrian activities and eventsN17Redevelopment of existing grass courtsN18Work in partnership with netball to co-fund refurbishment of the canteen, toilet and chang rooms sufficient for local useBurnett CourtsN19Liaise with the club to arrange a pedestrian ga to remain unlocked to provide public access to tennis court for social gamesNanangoCultural CentreN20Promote the Cultural Centre as a key venue for recreation activities, meetings, social functions training courses and wet weather training and exerciseNanangoSports GroundN21Design and seek external funding for upgrades to the clubhouse to achieve appropriate changerooms, toilets, canteen and storage facilitiesN22Support the sport clubs at the Nanango sports	Tippera	ry Flat
external funding to light the main arena to facilitate sporting and community eventsN16Support the Nanango Showgrounds to seek external funding to reorient the smaller arena accommodate additional equestrian activities and eventsNanango Netball CourtsN17Redevelopment of existing grass courtsN18Work in partnership with netball to co-fund refurbishment of the canteen, toilet and chang rooms sufficient for local useBurnett CourtsN19Liaise with the club to arrange a pedestrian ga to remain unlocked to provide public access to tennis court for social gamesNanango Cultural CentreN20Promote the Cultural Centre as a key venue for recreation activities, meetings, social functions training courses and wet weather training and exerciseNanango Sports GroundN21Design and seek external funding for upgrades to the clubhouse to achieve appropriate changerooms, toilets, canteen and storage facilitiesN22Support the sport clubs at the Nanango sports	N14	Install signage to indicate the distance, time to walk, and markers along the pathway circuit
external funding to light the main arena to facilitate sporting and community eventsN16Support the Nanango Showgrounds to seek external funding to reorient the smaller arena accommodate additional equestrian activities and eventsNanango Netball CourtsN17Redevelopment of existing grass courtsN18Work in partnership with netball to co-fund refurbishment of the canteen, toilet and chang rooms sufficient for local useBurnett CourtsN19Liaise with the club to arrange a pedestrian ga to remain unlocked to provide public access to tennis court for social gamesNanango Cultural CentreN20Promote the Cultural Centre as a key venue for recreation activities, meetings, social functions training courses and wet weather training and exerciseNanango Sports GroundN21Design and seek external funding for upgrades to the clubhouse to achieve appropriate changerooms, toilets, canteen and storage facilitiesN22Support the sport clubs at the Nanango sports	Showgro	bunds
external funding to reorient the smaller arena a accommodate additional equestrian activities and eventsNanangoNetball CourtsN17Redevelopment of existing grass courtsN18Work in partnership with netball to co-fund refurbishment of the canteen, toilet and chang rooms sufficient for local useBurnett CourtsN19Liaise with the club to arrange a pedestrian ga to remain unlocked to provide public access to tennis court for social gamesN20Promote the Cultural Centre as a key venue for recreation activities, meetings, social functions training courses and wet weather training and exerciseN21Design and seek external funding for upgrades to the clubhouse to achieve appropriate changerooms, toilets, canteen and storage facilitiesN22Support the sport clubs at the Nanango sports	N15	external funding to light the main arena to
N17Redevelopment of existing grass courtsN18Work in partnership with netball to co-fund refurbishment of the canteen, toilet and change rooms sufficient for local useBurnett CourtsN19Liaise with the club to arrange a pedestrian ga to remain unlocked to provide public access to tennis court for social gamesNanango Cultural CentreN20Promote the Cultural Centre as a key venue for recreation activities, meetings, social functions training courses and wet weather training and exerciseNanango Sports GroundN21Design and seek external funding for upgrades to the clubhouse to achieve appropriate changerooms, toilets, canteen and storage facilitiesN22Support the sport clubs at the Nanango sports	N16	external funding to reorient the smaller arena to accommodate additional equestrian activities
N18 Work in partnership with netball to co-fund refurbishment of the canteen, toilet and chang rooms sufficient for local use Burnett Courts N19 Liaise with the club to arrange a pedestrian ga to remain unlocked to provide public access to tennis court for social games Nanango Cultural Centre N20 Promote the Cultural Centre as a key venue for recreation activities, meetings, social functions training courses and wet weather training and exercise Nanango Sports Ground N21 Design and seek external funding for upgrades to the clubhouse to achieve appropriate changerooms, toilets, canteen and storage facilities N22 Support the sport clubs at the Nanango sports	Nanang	o Netball Courts
refurbishment of the canteen, toilet and changerooms sufficient for local use Burnett Courts N19 Liaise with the club to arrange a pedestrian gato remain unlocked to provide public access to tennis court for social games Nanango Cultural Centre N20 Promote the Cultural Centre as a key venue for recreation activities, meetings, social functions training courses and wet weather training and exercise Nanango Sports Ground N21 Design and seek external funding for upgrades to the clubhouse to achieve appropriate changerooms, toilets, canteen and storage facilities N22 Support the sport clubs at the Nanango sports	N17	Redevelopment of existing grass courts
N19Liaise with the club to arrange a pedestrian ga to remain unlocked to provide public access to tennis court for social gamesNanango Cultural CentreN20Promote the Cultural Centre as a key venue for recreation activities, meetings, social functions training courses and wet weather training and exerciseNanango Sports GroundN21Design and seek external funding for upgrades to the clubhouse to achieve appropriate changerooms, toilets, canteen and storage facilitiesN22Support the sport clubs at the Nanango sports	N18	refurbishment of the canteen, toilet and change
to remain unlocked to provide public access to tennis court for social games Nanango Cultural Centre N20 Promote the Cultural Centre as a key venue for recreation activities, meetings, social functions training courses and wet weather training and exercise Nanango Sports Ground N21 Design and seek external funding for upgrades to the clubhouse to achieve appropriate changerooms, toilets, canteen and storage facilities N22 Support the sport clubs at the Nanango sports	Burnett	Courts
N20 Promote the Cultural Centre as a key venue for recreation activities, meetings, social functions training courses and wet weather training and exercise Nanango Sports Ground N21 Design and seek external funding for upgrades to the clubhouse to achieve appropriate changerooms, toilets, canteen and storage facilities N22 Support the sport clubs at the Nanango sports	N19	Liaise with the club to arrange a pedestrian gate to remain unlocked to provide public access to a tennis court for social games
recreation activities, meetings, social functions training courses and wet weather training and exerciseNanango Sports GroundN21Design and seek external funding for upgrades to the clubhouse to achieve appropriate changerooms, toilets, canteen and storage facilitiesN22Support the sport clubs at the Nanango sports	Nanang	o Cultural Centre
 N21 Design and seek external funding for upgrades to the clubhouse to achieve appropriate changerooms, toilets, canteen and storage facilities N22 Support the sport clubs at the Nanango sports 	N20	
to the clubhouse to achieve appropriate changerooms, toilets, canteen and storage facilitiesN22Support the sport clubs at the Nanango sports	Nanang	o Sports Ground
	N21	changerooms, toilets, canteen and storage
ground to seek external funding to upgrade the irrigation system for playing fields	N22	Support the sport clubs at the Nanango sports ground to seek external funding to upgrade the irrigation system for playing fields

N23	Support South Burnett Rugby League to apply for funding to develop a mini-mod field at Kassulke Park
Lions P	ark
N24	Develop Lions Park into a feature recreation park with an extended playground for toddlers and young children up to 8 years of age. Ensure embellishments area included to support parents and carers comfort and safety
Mt Star	nley Nature Reserve
N25	Install directional signage to guide people to visit the wetlands at Grey Street and Mt Stanley Nature Reserve. Install bench seating at sight seeing locations

Priority actions

Refer to council-wide actions contained in the *Implementation Plan* as these apply to all towns and villages in the South Burnett.



Murgon

Snapshot

0 - 14 years

Households with children

Do not have a motor vehicle



Murgon the South Burnett's third largest town, with an estimated population of 2,378 as at the 2016 Census. It is located near the north-eastern side of the LGA and is the closest town to the neighbouring Cherbourg Aboriginal Shire Council area. Many of the 1,249 residents living in Cherbourg access sport and recreation opportunities in Murgon and planning needs to take this into consideration.

Despite a median age (44 years) higher than the Shire (37 years) average, Murgon is family friendly and boasts diverse and good quality outdoor sport facilities as well as the only indoor sport facility in the LGA.

The town's nine-hole golf course, sports ground with three turf cricket wickets also accommodating rugby league, soccer and touch football, tennis courts, swimming pool, skate facility, recreation parks and the South Burnett PCYC offer a range of formal and informal opportunities for residents and visitors.

The town is located within easy driving distance to Bjelke-Petersen Dam (Lake Barambah) providing water-based outdoor recreation activities such as boating, kayaking and fishing as well as bushwalking, picnicking and mountain bike riding, for example.

There are a range of services based in Murgon that use sport and recreation activities as a tool to engage youth and build the capacity of individuals and the community. There is an opportunity to improve coordination between these services, potentially through collocation.

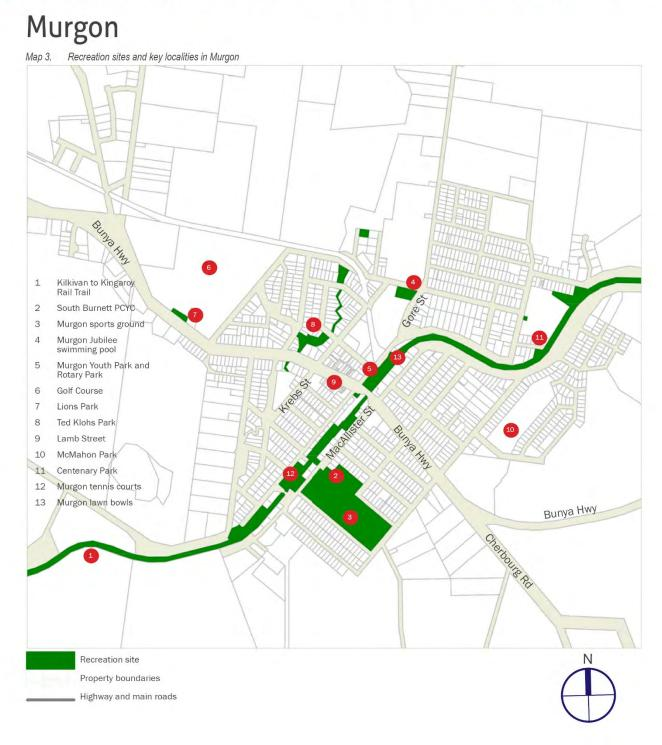
An ageing community, residents will be seeking low impact recreation activities and complimentary infrastructure. Future planning needs to include consideration of walk and cycle pathways to support independent non-motorised transport.



The mural was a collaborative effort of the South Burnett PCYC, independent arts coordinator Olivia Everitt and artists Bronte Naylor and Kane Brunjes

Recreation and sport in Murgon

Map ID	Reserve name	Current classification	Activities
Recreat	ion parks		
1	Kilkivan to Kingaroy Rail Trail	Regional	walking, cycling, community events, horse riding (Murgon to Kilkivan)
5	Murgon Youth Park and Rotary Park	Town	wheeled recreation device node, playground, picnicking, community events
7	Lions Park	Local	playground, picnicking,
8	Ted Klohs Park	Local	escape, nature appreciation, walking
5	Old Rotary Park	Local	play
9	Lamb Street	Local	escape, community events
11	Centenary Park	Local	
10	McMahon Park	Local	playground, escape, walking
Sports p	parks		
3	Murgon Sports Ground (showground)	Town	rugby league, cricket, touch football, football (soccer)
Speciali	sed sports parks		
2	South Burnett PCYC	Indoor	aerobics, basketball, bike education, dance, gymnastics, personal training, gym, squash, futsul. boxing, yoga, volleyball, physical activity and health programs
12	Murgon Tennis Club	Private	tennis
6	Murgon Golf Club	Private	golf, nature appreciation, walking
13	Lawn Bowls Club	Private	lawn bowls
4	Murgon Jubilee Swimming Pool	Aquatic	swimming, aquatic programs
Commu	nity facilities		
-	Murgon Town Hall	Town	indoor activities, meetings



Access to experiences

The open space network in Murgon offers a number of experiences and activities for residents and visitors. Creating supportive environments for these opportunities is also an important ingredient to facilitating increased use and value of the open space network.

Activity/ Experience	Supporting embellishments/fac	ilities	Activity/ Experience	Supporting embellishments/facil	lities
Water-based	Boat ramps		Picnics	Covered gazebos to cater for	
recreation	Jetties			large groups	
	Natural swimming holes			Table, seats and shade	•
	Aquatic facility			BBQ facilities (gas)	
Access to nature	Undeveloped green space		Playgrounds	Toddler	•
	Waterways			Young children	
	Natural areas	•		Youth	
Escape, break-out	Lookout		Sport	Fields/ovals/courts (Council)	•
and recreation areas	Shaded seating areas	•		School fields/ovals/courts (for public use)	
	Formal/structured gardens			Horse friendly facilities	
	Library	•		Private	
Comfort/safety	Public toilets	•	Activities	Skate park	
	Signage			BMX track	
Indoor recreation/	Community building			Outdoor fitness equipment	
community meetings	Indoor sports hall		Walking and	Footpaths	
meetings	Indoor community space		cycling		-
Outdoor	Bushwalking		, ,	Shared paths/cycleways	
recreation	Mountain biking			Bicycle parking	
	Fishing facilities		Cultural/	Open space for markets	٠
	Camping		community events	Amphitheatre/gazebo/stage	
	Wheelchair friendly activities			Open space for events	

The following experiences are provided in Murgon and surrounding areas.



Use and values

A community survey was distributed around Murgon (and the entire South Burnett). The number of completed surveys from Murgon residents was almost the same as Nanango, showing an interest in contributing to this Plan and future development of the South Burnett.

Overall, Murgon's residents have a range of places to support them to be physically active. Walking was recorded as the most popular activity among all age groups, especially senior residents. Swimming for recreation and gardening completed the top three activities residents participated in.

Participation in organised sport, especially at the Murgon sports grounds, PCYC, and tennis courts, is relatively high in Murgon. The junior rugby league competition is strong. Discussions with school children identified that the majority of those that played some form of organised sport, did so at the facilities mentioned earlier.

The PCYC is well supported by the Murgon community, however support from residents of other towns and villages in the South Burnett is not strong. The travel distance (time and fuel cost) was the barrier most identified by people at the community workshops and respondents to the community survey. The range of programs on offer at the PCYC and the active presence of the manager in the community are commendable. Increased utilisation of the PCYC could be enhanced by collocating complementary services in the building, such as the South Burnett CTC, for example. Murgon Youth Park and Rotary Park have been well developed into a youth space and is well used by the community, especially due to its location adjacent to the school. This 'hub' of play experiences creates an environment where children and youth of all ages can play at the same time. Park users require access to toilet facilities to enhance use.

The Murgon Jubilee Swimming Pool is a valued local asset, especially during the summer months. Ancillary facilities were recently updated at the facility and the pool structures, while older, remain in good condition currently. Many children travel from Cherbourg to use the Murgon swimming pool.

A large proportion of Murgon's parks are connected by the KKRT providing a well-connected and safe walking and cycling corridor between residential areas, health services, school and sport and recreation opportunities.

Residents noted the beauty of the surrounding natural area and the many outdoor recreation opportunities they offered. Improved maintenance at Ficks Crossing was a common comment provided by community survey respondents.





Analysis of open space

Land for recreation open space

Murgon is well supplied for land for recreation purposes. Focussing on development of a well-embellished recreation park has resulted in Youth Park and Rotary Park that attracts regular use. Investigations to provide access to well-managed amenities will help complete this area and further enhance its use. Other recreation parks in Murgon are either ageing or predominantly undeveloped and rationalisation of some of these will allow Council to continue the success of its focussed approach to developing key 'feature' recreation parks. McMahon Park is currently relatively undeveloped, however, it is well located and in the longer term will contribute to a well-connected network of diverse opportunities in the town.

Land for sporting facilities

With access to a quality outdoor fields at Murgon sports ground, indoor courts at the South Burnett PCYC, tennis courts being upgraded and a swimming pool, residents have access to a range of indoor and outdoor sporting opportunities. Targeted upgrades are required at the sports ground to support current sporting activities, including irrigation and lighting.

Community facilities

The PCYC provides a range of indoor sport, recreation, physical fitness and personal development programs and activities to residents of Murgon and the South Burnett. Greater promotion of the activities and profiling instructors/teachers, as well as dispelling the perception that the travel distance is too great may encourage broader support for this community asset. In a practical sense, collocation of suitable services may enhance utilisation of the PCYC.

Priority actions

Town-w	vide	Murgor	Jubilee Swimming Pool
M1	Develop a high level concept plan over McMahon Park recognising that development is proposed in the long term (10+ years)	M8	Implement an accurate method to record the number of visits to the Murgon Jubilee Swimming Pool to inform annual operational and service
M2	Activate the community hall to increase use and	-	reviews
	provide recreation opportunities for all ages	South E	Burnett PCYC
МсМа	hon Park	M9	Investigate options and identify criteria for
MЗ	Seek feedback from the community on the McMahon Park master plan, incorporate changes		potential additional tenants to enhance utilisation and program delivery and uptake
	and present to Council for formal adoption	M10	Develop a promotional campaign for the South
M4	Implement the McMahon Park master plan in stages		Burnett PCYC advertising the scope of programs on offer and dispelling the 'travel distance'
Lions I	Park	10 Conception	paradigm
M5	As the playground equipment reaches the end	Murgor	Sports Ground
	of its useful life, remove it and create a rest stop	M11	Upgrade the irrigation system for playing fields
	with basic all ages play equipment, eg swings	M12	Upgrade lighting to training standard on one field
Youth	and Rotary Parks		for 'large' ball sports
M6	Investigate access to toilet facilities to service the park. Consider CPTED and management considerations to minimise vandalism and misuse	sider CPTED and management Priority actions	
M7	Continue implementation of the Youth Park concept plan	Implementation Plan as these apply to all towns and villages in the South Burnett.	

Wondai



Snapshot

Current population (2016)	1,973
0 - 14 years	17.6%
15 - 24 years	9.5%
25 - 34 years	8.5%
35 - 44 years	8.4%
45 - 54 years	11.7%
55 - 64 years	11.9%
65 years and over	30.5%
Median age (2016)	49
Households with children	49.8%
Unoccupied private dwellings	10.9%
Do not have a motor vehicle	6.1%

Wondai has a population of 1,973 and is located approximately 16km (15 minutes drive) south from Murgon. A school provides education for students from primary to year 10. Some students travel to Kingaroy or Murgon for schooling.

Wondai sports ground, golf course, netball and tennis courts, showgrounds and recreation parks provide a good range of structured and unstructured recreation activities. In addition, specialised sports including shooting and equestrian are very well catered for by the South Burnett Shooting Complex and the Wondai Showgrounds.

Recreation parks vary in embellishment and condition. Similar to Murgon, Council has focussed on development of key 'feature' parks and increased use is evidence of the success of this approach. A number of undeveloped parks could be rationalised.

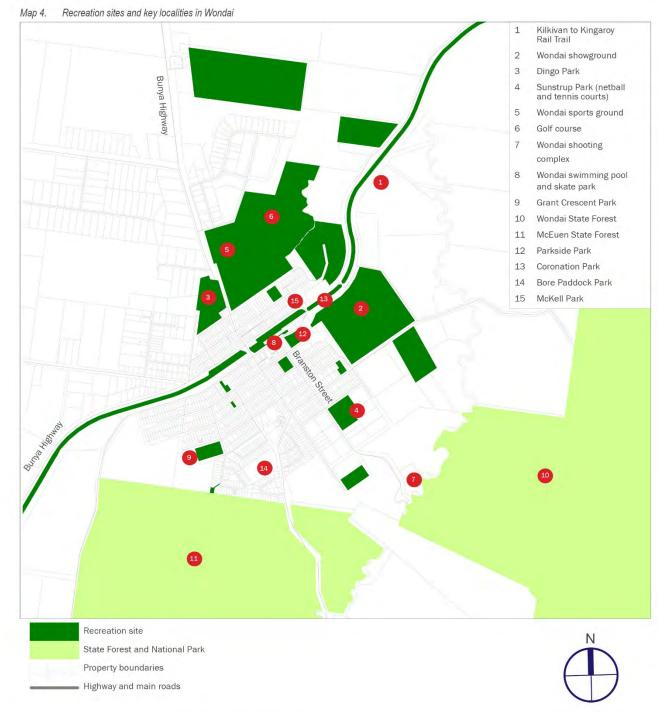
Wondai's swimming pool is ageing and further investigation is required to provide Council with information on which to base the future of this facility, particularly given the close proximity of the Murgon swimming pool. Similarly the skate park adjacent the pool is older and lacks interest for youth. While it is shaded, it lacks other support facilities and could be better located.

Wondai residents are fortunate to have access to the KKRT as well as McEuen and Wondai State Forests for walking and mountain bike riding; individually or joining organised club activities. Ficks Crossing, Boondooma Dam (Lake) and Bjelke-Petersen Dam (Lake Barambah) are also short distances from town providing water- and land-based outdoor recreation activities.

Recreation and sport in Wondai

ID	Reserve name	Current classification	Activity
Recrea	tion parks		
1	Coronation Park	Town	playground, community events, picnicking, walking, escape, public art appreciation
2	Grant Crescent park	Local	escape
3	Parkside Park	Local	undeveloped
4	Dingo Park	Local	playground, picnicking, nature appreciation
5	Bore Paddock Park	Local	playground, exercise equipment, walking
6	McKell Park	Local	playground, community events, picnicking, walking, escape, public art appreciation
Sports	parks		
4	Wondai sports ground	Town	rugby league, motor sport, football (soccer), cricket
5	Sunstrup Park	Town	tennis, netball, cricket
Specia	lised sports parks		
6	Wondai Swimming Pool	Aquatic	swimming, aquatic programs, wheeled recreation device node adjacent
7	Wondai Golf Club	Private	golf
8	Wondai Showgrounds	Showgrounds	equestrian
9	South Burnett Shooting Complex	Private	shooting
Comm	unity facilities		
10	Wondai Memorial Hall	Community facility	indoor activities, meetings

Wondai



Access to experiences

The open space network in Wondai offers a number of experiences and activities for residents and visitors. Creating supportive environments for these opportunities is also an important ingredient to facilitating increased use and value of the open space network.

Activity/ Experience	Supporting embellishments/faci	lities
Water-based activities	Aquatic facility	•
Access to nature	Undeveloped green space	
	Waterways	
	Natural areas	
Escape, break-out	Lookout	
and recreation	Shaded seating areas	
areas	Formal/structured gardens	
	Library	
Comfort/safety	Public toilets	
	Signage	
Indoor recreation/ community meetings	Community hall	•
Outdoor	Bushwalking	
recreation	Mountain biking	
	Fishing facilities	
	Camping	
	Wheelchair friendly activities	

ts/facilities		Activity/ Experience	Supporting embellishments/facil	/facilities	
- 1	•	Picnics	Covered gazebos to cater for large groups	•	
			Table, seats and shade	٠	
	• •		BBQ facilities (electric)		
	•	Playgrounds	Toddler		
	_		Young children		
	•		Youth		
S	•	Sport	Fields/ovals/courts (Council)		
•	•		School fields/ovals/courts (for public use)		
			Horse friendly facilities	•	
	•		Private		
		Activities	Skate park	٠	
	-	1.12.	BMX track		
	•		Outdoor fitness equipment		
_	•	Walking and	Footpaths		
		cycling	Shared paths/cycleways		
	•		Bicycle parking		
es		Cultural/	Open space for markets	•	
		community events	Amphitheatre/gazebo/stage		
			Open space for events		

The following experiences are provided in Wondai and surrounding areas.

Use and values

Wondai residents provided opinions and insights when responding to the community survey and workshops, particularly school students, sport club administrators and residents. The number of completed surveys from Wondai was relative to its population size, compared with the number of responses from larger towns.

Overall, Murgon's residents have a range of places to support them to be physically active. Consistent with other towns in South Burnett, walking was recorded as the most popular activity among all age groups, especially senior residents. Swimming for recreation and gardening completed the top three activities residents participated in. The popularity and extent of the Wondai Garden Expo is evidence of this activity's popularity.

Participation in organised sport is relative to the population size and age groups, however ageing facilities in need of better maintenance impacts on participants enjoyment of sport. Discussions with school children identified that the majority of those that played some form of organised sport, played either rugby league, football (soccer) and netball. Dingo Park has been well developed with a playground and picnic facilities located to complement the natural water feature and area shaded by trees to the rear of the park. Removal of old exercise stations, and relocation of the skate park from beside the pool, when the current facility is no longer useful, will further enhance this area. Development of a dirt bmx track could also be considered. Additional bench seating to allow residents and visitors to wander through the park and rest a key locations would encourage use.

Residents noted the outdoor recreation opportunities available to them in the surrounding State Forests, particularly for mountain bike riding. A new club has been formed and is growing quickly and steadily, providing opportunities for people from across the South Burnett to participate. Like Murgon, Wondai is in close proximity to Ficks Crossing and Bjelke-Petersen Dam (Lake Barambah) and therefore a range of water- and land-based outdoor recreation activities.

While the Wondai Swimming Pool is ageing, it remains a valued recreation location for residents, and current management has an impressive range of programs activating the facility. Council needs to commence detailed analysis of the cost of this facility in the medium-long term future.

Analysis of open space

Land for recreation open space

Wondai has a diverse range of sporting and recreation parks providing a broad scope of recreation opportunities. Most of the sport and recreation facilities and park embellishments in Wondai are ageing and due to the population size and limited growth, some of the undeveloped recreation parks can be rationalised. This will allow Council to focus on development of a well-embellished recreation park, such as Dingo Park.

Land for sporting facilities

With access to outdoor fields at Wondai sports ground, netball and tennis courts at Sunstrup Park, shooting at the South Burnett Shooting Complex, golf, showgrounds and a swimming pool, residents have access to a range of sporting opportunities. The South Burnett PCYC is located only 10 minutes drive away providing indoor sporting opportunities as well. Targeted upgrades are required at the sports ground to support current sporting activities, including irrigation, lighting and upgraded amenities.

Community facilities

Similar to all towns and villages in the South Burnett, the Wondai Memorial Hall is under-utilised and further activation of this indoor space would contribute to additional recreation opportunities, particularly (but not only) for preschool and older aged people. With access to the South Burnett PCYC in Murgon, Wondai is well services by community facilities.

Sport and Recreation Infrastructure and Strategic Plan

86

Wondai's priority actions

Town-w	ide
W1	Rationalise Parkside Park
W2	Rationalise Grant Crescent Park
Dingo F	Park
WЗ	Remove the old exercise stations and timber amphitheatre
W4	Develop nature play opportunities for children utilising the natural features of the park
W5	Install up to four bench seats in locations throughout the treed parts of the park for rest, escape and nature observation
Skate F	Park
W6	Toward the end of its useful life (within the next 3-5 years) investigate suitable sites for replacement of the skate park using siting checklists contained in published skate facility guides
Sunstru	up Park
W7	Assess the condition of the courts annually and undertake repairs to extend the life of the courts
W8	Install a large shelters and seating for participants and spectators
W9	Develop a fenced dog off-leash park on part of the park ensuring it does not impact on use of the cricket oval
Wonda	i Sportsground
W10	Support the Wondai Sportsground Association to investigate sustainable irrigation options including safe use of treated wastewater to support improve playing surfaces
W11	Support the Wondai Sportsground Association to upgrade field lighting to support training during evenings for 'large' ball sports

W12	Implement an accurate method to record the number of visits to the Wondai Swimming Pool to inform annual operational and service reviews
South E	Burnett Shooting Complex
W13	Support the organisation to apply for external grants to fund upgrade of targets to required standards
McEuer	n State Forest
W14	Support the South Burnett Mountain Bike Club to apply for external funding to develop mountain bike trails
W15	Create a trail connecting the KKRT with McEuen State Forest to facilitate rail trail users exploring mountain bike trails in the State Forest
Corona	tion Park
W16	Plant additional shade trees to create a shaded and cool park environment in the long term
Bore Pa	addock Park
W17	At the end of its useful life, remove park embellishments including play and picnic facilities from Bore Paddock Park and limit development to walking tracks and bench seating
McKell	Park
W18	Plant additional shade trees to create a shaded and cool park environment in the long term

Priority actions

Refer to council-wide actions contained in the *Implementation Plan* as these apply to all towns and villages in the South Burnett.

Blackbutt



Snapshot

Current population (2016)	836
0 - 14 years	16.2%
15 - 24 years	6.3%
25 - 34 years	7.5%
35 - 44 years	8.4%
45 - 54 years	11.6%
55 - 64 years	17.2%
65 years and over	32.7%
Median age (2016)	55
Households with children	63.4%
Unoccupied private dwellings	10.4%
Do not have a motor vehicle	2.5%

Priority actions

Refer to council-wide actions contained in the *Implementation Plan* as these apply to all towns and villages in the South Burnett.

Blackbutt is a small town that is located in the south-eastern most corner of the South Burnett. Travellers from SEQ pass through Benarkin and Yarraman (Toowoomba Regional Council LGA) before reaching Blackbutt.

A key feature of Blackbutt is the continuous parkland created by Les Muller Park, the trail head for the Brisbane Valley Rail Trail, and the showgrounds, to the north of the highway passing through town.

Despite being a small town, Blackbutt offers the community a variety of recreation experiences, including:

- a local recreation park with a playground, shelters, picnic facilities and access to Council administration and library
- » youth skate park
- » tennis courts (not Council owned/managed)
- » showgrounds (private)
- » community hall
- swimming pool (managed by Council/owned by Education Queensland).

Discussions with students and staff at the school, and residents who attended the community workshop, highlight a number of key issues and directions for consideration:

- » participation in organised sport is not high
- » children prefer to ride horses and trail bikes on private property
- » families travel to Nanango or Kingaroy to play competition sport or to access more exciting recreation parks
- » when the shade over the skate park was removed (destroyed in bad weather), use of the skate park declined due to heat and exposure
- » the swimming pool is not well patronised by residents and is a cost burden
- » activation of the community hall has commenced with 'yoga by DVD' and other innovative practices.

Blackbutt's priority actions

Recrea	tion
BL1	Activate the community hall to increase use and provide recreation opportunities for all ages
BL2	Plant additional shade trees in Les Muller Park to enhance the appeal of this park and create a visual cue leading residents and visitors along the corridor of park, trail head, skate park, museum, community hall and showgrounds
BL3	Construct a hard shade structure over the Blackbutt skate park and install a shelter with seats and USB recharge stations
School	facilities
BL4	Implement an accurate method to record the number of visits to the Blackbutt pool to inform annual operational and service reviews

Blackbutt







Benarkin

Snapshot

Current population (2016)	61
0 - 14 years	24.8%
15 - 24 years	10.4%
25 - 34 years	7.7%
35 - 44 years	12.2%
45 - 54 years	
55 - 64 years	19.0%
65 years and over	19.1%
Median age (2016)	41
Households with children	73.8%
Unoccupied private dwellings	25.5%
Do not have a motor vehicle	4.1%

Priority actions

Refer to council-wide actions contained in the *Implementation Plan* as these apply to all towns and villages in the South Burnett.

10.4% predominantly outdoor recreation focus:
7.7% » First Settlers Park provides a small range of covered, ageing play opportunities and a picnic node
7.7% walking, mountain bike riding, horse riding opportunities on the BVRT and Bicentennial National Trail

facilities at the First Settlers Park.

- » motor and trail bikes, and four wheel driving
- » Benarkin State Forest provides opportunities for nature appreciation, bird watching and approved recreation activities including use of tracks and trails.

Benarkin is located on the far south-eastern side of the South Burnett LGA. The small village includes a public school, a small number of

shops and services. The village lies adjacent to the Brisbane Valley Rail Trail and the Bicentennial National Trail with overnight camping

Recreation options available for residents and visitors have a

Benarkin's priority actions

Village-	Village-wide	
BE1	Liaise with the local principal to 'activate' (outside school hours) the opportunities available at the school for local residents. Consider funding support to the school for upgrades to play or sport facilities available for community use	
BE2	Rationalise the old and ageing playground from First Settlers Park at end of useful life and consider replacement with a new nature play area that aligns with master plans for the rail trail	
BE3	Upgrade picnic facilities and shelters at First Settlers Park	



Map 6. Recreation sites and key localities in Benarkin

91

Kumbia

Snapshot

Current population (2016)	294
0 - 14 years	17%
15 - 24 years	9.3%
25 - 34 years	9%
35 - 44 years	11%
45 - 54 years	12.7%
55 - 64 years	15.4%
65 years and over	14.3%
Median age (2016)	51
Households with children	48.5%
Unoccupied private dwellings	15.5%
Do not have a motor vehicle	2.4%

Priority actions

Refer to council-wide actions contained in the *Implementation Plan* as these apply to all towns and villages in the South Burnett. Kumbia is located 32km south-west of Kingaroy, at the foothills of the Bunya Mountains. The statistics highlighted in the adjacent table have been sourced from the 2016 Census data for the 'suburb' of Kumbia. Residents of Kumbia and the surrounding district indicate that approximately 1,500 people access the village regularly.

Kumbia State School provides primary education to approximately 80 children in the school's catchment area. The school incudes large open space play areas and a modern covered playground.

Kumbia's residents and visitors have access to a range of play and recreation opportunities including tennis courts, sports ground, community hall, racecourse and a playground. The sports ground may benefit from a community driven planning process to develop a simple concept plan to guide increased use and facility improvements (once demand is demonstrated through increased use).

Apex Park is small park and includes a basic children's playground that is fully fenced and a public toilet. The park has also been approved by Council for overnight camping for people travelling with motor homes and caravans. There are conflicts between these uses, particularly vehicle movement on an internal road within the park that crosses between the playground and toilet. Redesign of the park is proposed to separate people (particularly children) from vehicle movements within the park. Alternatively, consideration could be given to relocating the overnight camping to the sports grounds. Access to toilets would need to be resolved if this option was progressed. As this is a 10 year plan, it is also worthwhile liaising with the school principal regarding community use of school facilities, now and in the future.

A short drive away, outdoor recreation opportunities are available at the Bunya Mountains and include walking, nature appreciation and bird watching, for example.

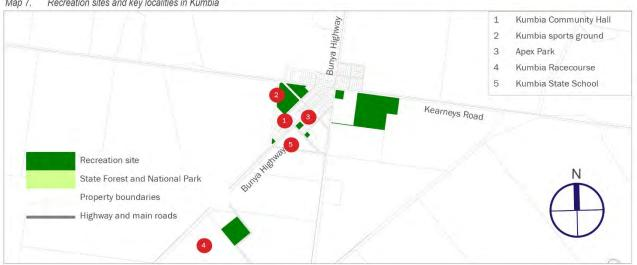
Residents in Kumbia are currently in the process of forming a community committee to distribute funds generated due to the Coopers Gap AGL wind farm. It is expected these funds will assist with projects identified in this Plan.

Kumbia's priority actions

Village-	wide
KU1	Liaise with the local principal to 'activate' (outside school hours) the opportunities available at the school for local residents. Consider funding support to the school for upgrades to play or sport facilities available for community use
KU2	Refurbish two tennis courts (consider marking one as a multi-sport court)
KU3	Engage the community to collaborative redesign APEX Park to separate internal pedestrian paths of travel from vehicle movements, particularly between the playground and toilet
KU4	As an alternative to KU3, consider relocating the overnight motor home and camping to the sports ground
KU5	Support the Race Club to seek external funding for upgrades to ancillary facilities
KU6	Activate the community hall to increase use and provide recreation opportunities for all ages
KU7	Support the community to drive development of a single concept plan over the sports ground including a walking/ cycling track

Sport and Recreation Infrastructure and Strategic Plan

92



Recreation sites and key localities in Kumbia Map 7.

Maidenwell

Snapshot

Current population (2016)	199
0 - 14 years	9.9%
15 - 24 years	11.4%
25 - 34 years	4.7%
35 - 44 years	11.8%
45 - 54 years	13.3%
55 - 64 years	24.1%
65 years and over	24.6%
Median age (2016)	54
Households with children	31%
Unoccupied private dwellings	23.3%
Do not have a motor vehicle	O %

Priority actions

Refer to council-wide actions contained in the *Implementation Plan* as these apply to all towns and villages in the South Burnett. Maidenwell is located in the southern part of the LGA and has a small population of 199 people. Maidenwell is ageing with a median age of 54 years. Almost half the population are over 55 years old.

Maidenwell is located on the intersection of the Bunya Highway and the Kingaroy-Cooyar Road. Its close proximity to Coomba Falls and the Bunya Mountains make it a destination for outdoor recreation enthusiasts, as either passersby or to obtain supplies. A master plan has been developed for visitor facilities at Coomba Falls.

A master plan has also been developed to guide upgrades and further development of the sports ground and village centre, with the community actively seeking external funding with the support of Council. It is recommended that these efforts are continued.

Maidenwell's priority actions

Village-wide	
MA1	Support the Maidenwell Community Committee to continue to implement the Maidenwell master plan as funds become available
MA2	Implement the Coomba Falls master plan
MA3	Activate the community hall to increase use and provide recreation opportunities for all ages



Sport and Recreation Infrastructure and Strategic Plan

94

Memerambi

Snapshot

Current population (2016)	272
0 - 14 years	22.7%
15 - 24 years	9.4%
25 - 34 years	8%
35 - 44 years	17.1%
45 - 54 years	10.8%
55 - 64 years	11.5%
65 years and over	20.1%
Median age (2016)	39
Households with children	60.6%
Unoccupied private dwellings	10.3%
Do not have a motor vehicle	5%

Memerambi is a small village of 272 people located on the Bunya Highway just under 10km north of Kingaroy. A primary school existed in the village until 2006.

The recently constructed KKRT travels through Memerambi, running parallel with the Bunya Highway and a trail head with embellishments including a toilet, interpretive signs and a sheltered bench seat draw passers by to investigate further. A small general store is located across the road from the KKRT trail head.

Further planning of the KKRT is recommended by this Plan to leverage the recreation, social, tourism and economic benefits of this asset. Memerambi should be included in this planning.

Memerambi's priority actions

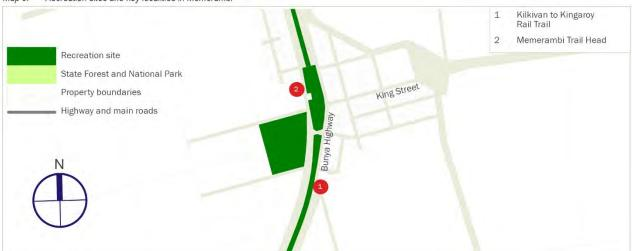
Village-wide	
ME1	Plant shade trees on both sides of the KKRT corridor
ME2	Consider development of a small recreation area node near the trail head at Memerambi in conjunction with the KKRT master planning process

Refer to council-wide actio

Priority actions

the Implementation Plan as these apply to all towns and villages in the South Burnett.

Map 9. Recreation sites and key localities in Memerambi



Wooroolin

Snapshot

Current population (2016)	315
0 - 14 years	17.3%
15 - 24 years	8.5%
25 - 34 years	6.6%
35 - 44 years	13.4%
45 - 54 years	20%
55 - 64 years	15.1%
65 years and over	19.0%
Median age (2016)	48
Households with children	50%
Unoccupied private dwellings	9.7%
Do not have a motor vehicle	0%

Wooroolin's population is 315 people and the village is located almost 18km from Kingaroy and 13km from Wondai. The Wooroolin State School caters for 42 primary aged students.

The recently constructed KKRT travels through Wooroolin, running parallel with the Bunya Highway passing along the south-eastern flank of the village. Wooroolin Wetlands is the dominant natural feature of the village and walking trails and bird hides provides opportunities for nature observation.

Dalton Park is located adjacent the KKRT and includes toilets, shade trees, a fenced playground and caravan parking. A master concept plan has been developed over Dalton Park to guide future embellishment. The Grand Hotel Wooroolin looks over the KKRT and Dalton Park and cafes and stores are located directly across the highway.

Further planning of the KKRT is recommended by this Plan to leverage the recreation, social, tourism and economic benefits of this asset. Wooroolin should be included in this planning.

Priority actions

Refer to council-wide actions contained in the *Implementation Plan* as these apply to all towns and villages in the South Burnett.

Wooroolin's priority actions

Village	Village-wide	
W01	Liaise with the local principal to 'activate' (outside school hours) the opportunities available at the school for local residents. Consider funding support to the school for upgrades to play or sport facilities available for community use	
W02	Activate the community hall to increase use and provide recreation opportunities for all ages	
W03	Identify two locations around the perimeter of the Wooroolin wetlands to construct simple access points for launching non-motorised water craft (kayak/canoe) when conditions are suitable	
W04	Install directional and information signage to assist visitors navigate the walking tracks and bird hides at the wetlands	
W05	Investigate the construction of a boardwalk in the Wooroolin Wetlands	



Tingoora

Snapshot

Current population (2016)	273
0 - 14 years	17.7%
15 - 24 years	10.7%
25 - 34 years	7.6%
35 - 44 years	11.4%
45 - 54 years	11.8%
55 - 64 years	13.5%
65 years and over	27.3%
Median age (2016)	50
Households with children	41.9%
Unoccupied private dwellings	19.2%
Do not have a motor vehicle	0%

Priority actions

Refer to council-wide actions contained in the *Implementation Plan* as these apply to all towns and villages in the South Burnett.

Tingoora has a population of 273 people and the village is located 22km from Kingaroy and 7km from Wondai. Tingoora has a primary school with approximately 30 students.

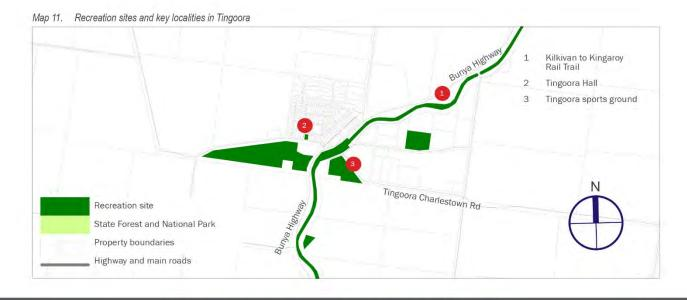
Similar to Wooroolin, the recently constructed KKRT travels through Tingoora, running parallel with the Bunya Highway passing along the south-eastern flank of the village. A sports ground (cricket oval) is located adjacent the KKRT and includes a basic amenities building with water tank, shade trees and a small shelter (dug out). Tingoora residents are 8km by walking or cycling from Wondai.

The Tingoora Hotel looks over the KKRT and sports ground from the slope above and is a prominent land mark in this otherwise small village.

Further planning of the KKRT is recommended by this Plan to leverage the recreation, social, tourism and economic benefits of this asset. Tingoora should be included in this planning.

Tingoora's priority actions

Village	Village-wide	
T1	Plant shade trees on the KKRT corridor between the Bunya Highway and Hoares Road, and additional trees on the perimeter of the sports ground.	
T2	Repurpose the oval for use by unmanned aerial vehicles and drones due to its location outside of flight paths. At the end of its useful life, remove the cricket nets and dugout at the sports ground	



Sport and Recreation Infrastructure and Strategic Plan

98

Hivesville

Snapshot

Current population (2016)	169
0 - 14 years	11.5%
15 - 24 years	6.3%
25 - 34 years	9.5%
35 - 44 years	7.0%
45 - 54 years	14.6%
55 - 64 years	23.5%
65 years and over	27.8%
Median age (2016)	56
Households with children	43.1%
Unoccupied private dwellings	8.9%
Do not have a motor vehicle 4.3%	

Priority actions

Refer to council-wide actions contained in the *Implementation Plan* as these apply to all towns and villages in the South Burnett.

Hivesville's population is 169 people and the village is located 33km from Murgon and 11km from Proston. No school is located at Hivesville.

Residents currently use the sports ground for a range of recreation activities (e.g. walking, tai chi, social sport games) and markets, rather than structured competition sport. A relatively new amenities building at the sports ground serves the needs of recreation users and visitors attending the markets. It is recommended that part of the sports ground is planted with trees to repurpose this area into a recreation park, rather than sports park, and reduce maintenance in the longer term (i.e. slashing, mowing and trimming).

The Hivesville Hall was sold by tender and purchased for private use in early 2017. A public toilet is located across the road from the hall and is reported to be well used by travellers passing through the town.

With a median age of 56 years and over and half the community aged 55 years or older, there is very limited need or demand for additional sport and recreation facilities in the village as those provided are deemed sufficient for the current and future projected population.

Hivesville's priority actions

Village	-wide
H1	Investigate the feasibility of a community bus to transport residents to larger towns to access sport, recreation and other services
H2	Repurpose the sports ground (cricket oval)



Map 12. Recreation sites and key localities in Hivesville

Proston

Proston is a small village located in the north-west of the LGA, geographically close to Lake Boondooma. About 20% of Proston's population is aged between 0-24 years and over a third of the 379 residents are aged 65 years and older. As with other villages in the South Burnett, residents from surrounding rural properties visit Proston regularly and therefore the population size being serviced by this village is larger than the Census data presents.

For its size and population, residents in Proston have access to a range of recreation opportunities and facilities including: a new and large community hall, men's shed, golf course, lawn bowls, showgrounds, a recreation park adjacent to the community hall that includes a playground, picnic facilities, dirt bmx pump track, and walk and cycle trails. Nearby Conservation Parks and Lake Boondooma provide access to further outdoor recreation opportunities.

Proston State School (prep to year 10) caters for approximately 110 students and school facilities include a 25m 6 lane swimming pool that is accessible by the village residents. While the pool facility is owned by Education Queensland, Council funds a pool manager to facilitate public access.

Activation to increase use of the community hall and provide recreation opportunities for all ages is recommended.

Snapshot

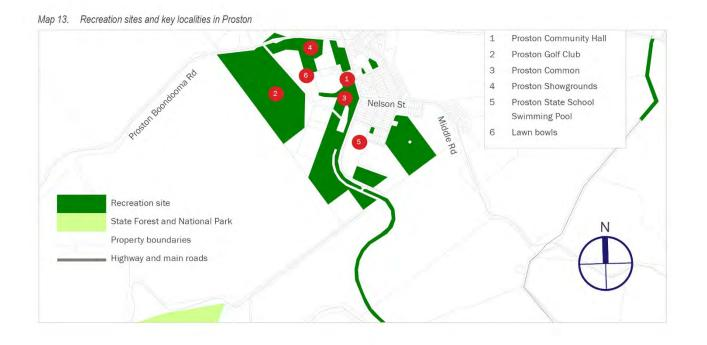
Current population (2016)	379
0 - 14 years	13.9%
15 - 24 years	6.2%
25 - 34 years	5.1%
35 - 44 years	9.2%
45 - 54 years	15.10%
55 - 64 years	15.9%
65 years and over	34.6%
Median age (2016)	55
Households with children	34.5%
Unoccupied private dwellings	13.0%
Do not have a motor vehicle	5.7%

Priority actions

Refer to council-wide actions contained in the *Implementation Plan* as these apply to all towns and villages in the South Burnett.

Village-wide	
P1	Activate the community hall to increase use and provide recreation opportunities for all ages
P2	Implement more accurate methods to record the number of visits to the Proston pool to inform annual operational and service reviews
P3	Investigate the feasibility of a community bus to transport residents to larger towns to access sport, recreation and other services

Proston's priority actions









Section seven - Local Government collaboration

South Burnett Regional Council shares its boundaries with five separate local government areas. With stretched human and financial resources, opportunities for cross-council collaboration can assist to 'share the load' in developing and promoting quality sport and recreation products for residents and visitors.

The area has been proactive in networking and discussing sport and recreation issues and opportunities through the Wide Bay Burnett Regional Organisation of Councils' Sport and Recreation Committee. As key outcomes, this group has prepared the Water Trails of the Wide Bay Burnett brochure and interactive webpage and led the development of the Wide Bay Burnett Sport and Outdoor Recreation Infrastructure Strategy. Given this cross-council collaboration has proven successful in recent years, it augurs well for potential sub-regional collaboration between South Burnett Regional Council, North Burnett Regional Council and Cherbourg Aboriginal Shire Council (that are all concurrently undertaking council-wide sport and recreation planning activities),

Preference for collaborative projects focuses on those sports and recreation activities where:

- » there is already one key feature facility located between the three councils (and no demand for duplication)
- » opportunity exists to attract regular patronage from outside the region.

The list of sports and recreation activities included below is not restrictive. As community sport and recreation preferences change, or as funding becomes available through additional sources, officers from the three councils can discuss potential additional opportunities.

Boxing

The Eidsvold Boxing Club has recently been re-formed with the development of a quality training facility. In a collaborative approach, the Club is being registered through South Burnett PCYC (Murgon) and the intention is for boxers to be able to train from the two venues. Further opportunity may exist for training and fights to also include the Gayndah Amateur Boxing Club and the recently established boxing group in Cherbourg.

Gliding

The Kingaroy Soaring Club is considered one of only three high-level gliding fields in Queensland suitable for hosting State and National Championships. Any future interest or expressed demand for additional gliding facilities in the Burnett area should be re-directed to the Kingaroy facility.

Motocross

The Central Burnett Motorcycle Club facility (located in Mundubbera) is a well regarded venue in a natural setting. The facility hosts regular motocross training and successful events and is centrally located within the Burnett area. The development of any additional facility for motocross is not supported.

Rail trails and mountain biking

Clear cross-council collaboration exists where trails travel from one council to another. The development of the Kilkivan to Kingaroy Rail Trail is an example of a quality joint project between South Burnett Regional Council and Gympie Regional Council. Similarly, North Burnett Regional Council is partnering in an investigation of a potential Inland Rail Trail in a project being led by Gladstone Regional Council.

While not focussed on collaborations between the three Burnett councils, further opportunity exists to investigate a rail trail between Bundaberg Regional Council and North Burnett Regional Council (North Bundaberg to Mount Perry) and for extension of the Kilkivan to Kingaroy Rail Trail.

Mountain bikers are key users of rail trails. Where mountain bike parks (natural areas where mountain bike trails are planned and developed) can be established adjoining (or near to) rail trails there is clear scope for high levels of usage. The works undertaken by South Burnett Regional Council and the South Burnett Mountain Bike Club in the McEuan State Forest should be further encouraged and are expected to see this facility become a popular venue for training and events.



SOUTH BURNETT REGIONAL COUNCIL

As new mountain bike facilities are developed in the area, the councils should take a collaborative approach to ensure that these mountain bike opportunities are included in the relevant promotional publications updated regularly by Organised Grime.

Speedway

The Kingaroy Speedway (located within the Showgrounds) is a high-quality venue that hosts Australia's largest modified sedans race each year - a 3-day event attracting up to 150 competitors. There are no other speedway facilities in the Burnett area. With the popularity of the Kingaroy facility, the development of any new speedway facilities is not supported.

Additional considerations

Opportunities for cross-council collaboration extend beyond the planning and development of new facilities.

Reduced rates and subsidies

There is potential for councils to offer each other reduced rates (or subsidies) for asset usage where it is appropriate to do so. For instance, there is no public pool within Cherbourg Aboriginal Shire Council. However, a quality pool is located in Murgon (only 7km from Cherbourg yet owned by South Burnett Regional Council). As recognition of the popularity of this pool for Cherbourg residents, the Cherbourg Aboriginal Shire Council has made contributions in the past toward the maintenance of the Murgon facility. Similarly, if (for example) South Burnett Regional Council was due to host a swimming event and all of its 50m pools were out-of-action for some reason, North Burnett Regional Council may make the Mundubbera or Gayndah pools available at a significantly reduced rate.

Joint sponsorship

Councils may consider joint sponsorship of activities and events that have potential for economic benefit across the Burnett area. For example, Bicycle Queensland conducts a number of multi-day cycle touring events. There may be potential to attract (or establish) an event within the Burnett (or Wide Bay Burnett) Region if a collaborative approach, including joint sponsorship arrangements, was undertaken.

Similar to the manner in which the Australian Campdraft Association conduct 'The Big 3' with events conducted on three consecutive weekends in Warwick, Condamine and Chinchilla, scope may exist to conduct fishing or skiing events across a number of locations throughout the Burnett area on consecutive weekends. Here again, would be an opportunity for joint collaboration and sponsorship that creates economic benefit across council areas.

Travel distances

While the Plan highlights key facilities that should not be duplicated and potential opportunities for facility-sharing, the reality is that the area covered by the three councils is particularly large. There is more than 5 hours drive time between the southern and northern ends of the North and South Burnett Regional Council boundaries. While it may seem a little inequitable that a gliding enthusiast in Biggenden is encouraged to travel to Kingaroy, limited resources dictate the importance of careful planning and development.

Section eight -Implementation plan

Council-wide **Operational matters** Rail trail Lakes, dams and waterways Community partnerships and activation Community capacity building **Kingaroy** Nanango **Murgon** Wondai Blackbutt Villages **Benarkin Kumbia** Maidenwell Memerambi Wooroolin Tingora Hivesville Proston



SOUTH BURNETT REGIONAL COUNCIL

The Sport and Recreation Infrastructure and Strategic Plan represents an opportunity for Council to maintain and build upon the diversity of sporting facilities and recreation parks for locals and visitors.

Implementation of the recommendations outlined in this Plan will require strong leadership, appropriate resources from Council and a commitment to making some difficult decisions.

The dominant theme that came through the range of engagement processes and analysis is a direction to maintain and upgrade the existing network without necessarily focussing on building more facilities. There is limited population growth across the South Burnett. As a result, population-related demand for additional facilities is very limited. In essence, the focus of the Plan is to embrace the quality open space facilities that Council (and the community) has achieved - to further activate existing open spaces through programming and tailored facility upgrades and embellishment.

While this Plan presents a key guiding vision for Council (and the community), the overlaying issue will be the capacity to resource it. Exact individual project timing will be dependent on the availability of necessary funding (be it from local clubs, Council, State or Federal Governments).

The recommendations of this study are detailed below and are grouped by planning area - Council-wide first followed by each of the localities within the LGA. This allows interested readers easy access to those actions most directly related to them.

Priorities are assigned for each action. A high recommendation should be undertaken as soon as resources allow while medium (in the next 5 years) and low priorities (in the next 5-10 years) are not as urgent. The information provided is designed as a flexible guide—changes in user priorities or earlier opportunities for funding may alter development.

A project leader is assigned for each action. This indicates the responsible party to take action, form a project team and drive the project to its successful completion. It is recommended that project leaders identify other groups and individuals in the community for assistance and support to achieve projects identified in the Plan.

The term 'rationalise' has been used in recommendations contained in the implementation plan. For the purpose of this plan and depending on the land tenure, this may include re-purposing as an alternate use, 'planting out' with trees to reduce maintenance, sale of the land or returning the land to the State. Where open space parcels are undeveloped, are poorly located, are attracting regular anti-social behaviour and/or are not providing recreation opportunities desired by the nearby catchment (and are thus sitting idle), opportunities may exist to rationalise the land.

Action	Action	Project
No.		Leader
COUNCIL		
and a subscription of the	nal matters	
CW1	Investigate opportunities to establish a new position to oversee planning and development of sport and recreation	SBRC
CW2	Ensure that the Sport, Recreation Infrastructure and Strategic Plan informs Council's future Operational Plans and Budgets, recognising that the lead role for implementation of recommendations requires allocation to the most appropriate officer with the most relevant skill set/area of responsibility	SBRC
CW3	Engage operational staff in compiling an accurate list of park assets and embellishments, and utilise their knowledge to identify gaps in available information e.g. year of construction, cost of construction/replacement and remaining life of the asset, to inform the upcoming Parks and Open Space, and Building and Other Structures asset management planning processes. These tasks could potentially be commenced during months when vegetation control reduces (i.e. winter)	SBRC
CW4	Develop a campaign to promote specific destinations within the South Burnett to increase awareness and access to existing recreation and outdoor recreation opportunities to residents and potential visitors	SBRC
CW5	Develop a campaign to encourage community, sport and recreation organisations to update contact information via Council's website to ensure the Council's Community Directory is updated annually	SBRC
CW6	Council has developed master or concept plans for a number of recreation parks. These plans have not been formally adopted by Council and consequently implementation to date has been inconsistent. Develop a simple process (online and hardcopy form) to seek community feedback on existing master/concept plans, collate community feedback and present it with master/concept plans for Council consideration and formal adoption: Memorial Park, Kingaroy Kingaroy Town Common Mt Wooroolin, Kingaroy Blackbutt Rail Trail Head Bore Paddock, Wondai Butter Factory, Nanango Dingo Creek Park, Wondai McMahon Park, Murgon Proston Common/Railway Park Dalton Park and trail head, Wooroolin Coomba Falls Ficks Crossing	SBRC
CW7	Develop a shade tree planting program by undertaking a planning process to identify open spaces (particularly recreation and sport parks) and walking routes/circuits in each town that require shade. Identify suitable species (preferably native endemic) to reduce this barrier (lack of shade) to participation in recreation and physical activity. When nature strips or groupings of trees are mulched, this may also contribute to reduced vegetation control (slashing, mowing and trimming). Consider CPTED principles during planning.	SBRC

South Burnett Regional Council

Action No.	Action	Project Leader
-	-WIDE (cont)	
CW8	Apply Universal Design principles to guide design of parks including embellishments, buildings, internal pathways and playground equipment	SBRC
CM3	Consider development of a Walk and Cycle Strategy for the towns of Kingaroy, Nanango, Murgon, Wondai and Blackbutt. Community engagement will be an essential part of the process to identify suitable routes for shared paths (walk and cycle), footpaths and on- road cycle lanes to overcome barriers to active transport and connecting people to key destinations. Routes through open space and parks should help form the network	SBRC
CW10	Conduct a detailed audit of the number and location of public toilets throughout the LGA to determine: adequate provision of public toilets the location minimises anti-social behaviour cost effectiveness to provide and maintain the needs of users are being met. Consider using a ranking system to assist prioritise refurbishment/upgrade or rationalising including: environmental sustainable design, crime prevention through environmental design (CPTED), accessibility, efficiency, maintenance and features	SBRC
CW11	Undertake a structural investigation of Council owned public swimming pools ('pool proper') in Kingaroy, Nanango, Murgon and Wondai to gather factual information on the current asset condition, remaining life and potential remedial work that can be undertaken to extend the life of assets in the short-medium term. Use the report to assist the community understand the problems, alternatives, opportunities and/ or solutions. Use the report as evidence-based information to guide Council decision making.	SBRC
CW12	Develop a Signage Strategy identifying the style and best locations for name, information, direction, interpretation and wayfinding signage to support independant and confident navigation to sport and recreation parks by residents and visitors. Standardise park signage across the region including park naming signs, park directional signs and walk/cycle opportunity signs	SBRC
CW13	Conduct an information session for councillors, the executive team and senior officers regarding modern play opportunities (consider undertaking site visits of modern play nodes in nearby councils e.g. Toowoomba, Bundaberg or Hervey Bay)	SBRC
CW14	Identify locations and plan necessary infrastructure (fixed or portable) to support community events across the region (e.g. outdoor wedding ceremony on creek bank, family reunion picnic, family activity day, corporate Christmas party). Investigate a partnership approach with service clubs to provide support to community events	SBRC
CW15	Investigate the feasibility and delivery options (Council/private) to provide a community bus (21-28 seat) to transport residents from villages to larger towns to access pools, sport and recreation opportunities (e.g. skate parks)	SBRC
CW16	In recognition of the value to the community, provide support in-principle support to not-for-profit community groups applying for grants and funding to improve facilities (not owned by Council) and services that provide sport and active recreation benefits for residents	SBRC

Action No.	Action	Project Leader
COUNCIL	-WIDE (cont.)	
Policies		
CW17	Investigate options and implement a system to develop a new, or improve content and maintenance of an existing, Community Directory for the South Burnett to allow residents and visitors to find out about activities and events in the area and how to participate	SBRC
CW18	Amend the <i>Community Grants Program Policy</i> to require community, sport and recreation organisations to update contact details for the Community Directory to be deemed eligible to apply.	SBRC
	Council could require online registration of organisations' expression-of-interest to receive the application form, simultaneously updating the Community Directory details required.	
CW19	Encourage qualified sports coaches and fitness instructors/personal trainers to apply for Healthy Communities Sponsorship funding under Council's <i>Community Grants Program</i> <i>Policy</i> to provide fun and engaging physical activity programs in Council's parks and community halls. Funding could be used for portable equipment, marketing, portable signage and relevant insurances, to 'kick-start' establishment/ expansion of small businesses. Aim to initiate privately run programs in different towns across the LGA	SBRC
CW20	Proposed new policy (or local law) - <i>Community and Commercial Use of Council Land</i> - to guide individuals and groups on issues such as: approval and building on Council land, donating structures/assets to Council (Rotary, Lions etc.), lease, licence or permit to occupy agreements between Council and sporting bodies, welfare organisations, churches, commercial business (e.g. using an open space area for bootcamp, yoga/ pilates, marketing or promotional purposes)	SBRC
CW21	Proposed new policy - <i>Public Art in Open Space</i> – to activate parks and open spaces via murals, light projections on buildings, sculptures (including those that can be incorporated in play nodes as recreation elements). Ensure the policy provides rigour around matters including risk assessment (eg finger entrapment, climbing and fall zones etc), intellectual property, and community awareness of the need to decommission the artwork (asset) at the end of its useful life	SBRC
CW22	Clarify the process for sport, recreation and community organisations to obtain support letters from Council when seeking external funding for projects, particularly for facilities and infrastructure proposed for construction on Council owned or managed land. Ensure the process includes identifying and consulting internal Council stakeholders to ensure projects supported align with Council's adopted strategic, master, operational and other relevant plans.	SBRC
CW23	Encourage and support a diverse range of accessible HTLS opportunities relevant to the targeted needs of the community and support partnerships and external investment in existing facilities an dfuture opportunities and precincts where they are deemed sustainable and appropriately located. Encourage and support HTLS to co-locate with compatible activities and facilities where possible.	SBRC

Action No.	Action	Project Leader		
COUNCIL-WIDE (Cont)				
Rail Trail				
RT20	Partner with Gympie Regional Council to develop a Master Plan for the Kilkivan to Kingaroy Rail Trail to leverage the recreation, social, tourism and economic benefits of this asset. Ensure the following elements are included in the scope of the master planning process:	SBRC		
	 w clearly identify and articulate the point(s) of universitie to the contribute to the uniqueness of the Kilkivan to Kingaroy Rail Trail w identify current and potential future private providers of accommodation, cafes, restaurants, bars, camping and recreation and tour activities and opportunities, to support use of the rail trail 			
	 identify complimentary activities and recreation opportunities in close proximity to the rail trail, to extend and expand visitor's overall experience identify trail heads, 'recreation nodes' and key embellishments to support access and use of the trail without over development risking deterioration of the 'naturalness' of the recreation experience being sought develop a consistent approach for signage identifying locations for trail head, regulatory, warning, behavioural, information, interpretive, promotional and temporary signs 			
	 marketing and promotion including identification of target markets, branding, brand awareness and mobile marketing systems identify indicators and measures that will allow Council to transparently communicate the economic benefit of the rail trail to the community 			
RT21	Continue monitoring use of the rail trail by counters and cross-reference gathered data with condition assessments of segments to identify maintenance priorities and potential locations for embellishments and signage (refer to master plan recommendation)	SBRC		
RT22	Create a succinct (maximum four pages) fact sheet for entrepreneurial people stepping- out the process to apply for Council approval to operate accommodation, cafes, restaurants, bars, recreation and tour activities to support use of the rail trail, and include reference to other approval agencies e.g. liquor licensing	SBRC		

Action No.	Action	Project Leader
COUNCIL	-WIDE (cont)	
Lakes, da	ams and waterways	
LDW1	 Develop a Bjelke-Petersen Dam/Lake Barambah Master Plan focussed on increasing outdoor recreation opportunities including water- and land-based opportunities, particularly: » development of a network of tracks and trails for lookouts/sightseeing, walking/ bushwalking, mountain bike riding and trail running as well as complimentary activities (nature appreciation, bird watching, additional picnic areas etc.) » identification of locations for adventure activities including rock climbing for example » identification of commercial opportunities including guided tours and activities (e.g. adventure camps, corporate team building, youth personal development) 	SBRC
LDW2	Thoroughly and systematically review the location and type of tourist attraction and drive signs across the LGA and develop a detailed plan for replacement and upgrade, carefully considering replacement with the most appropriate tourist attraction signs from those available. The overarching goal of the project should be to make it as easy as possible for locals and visitors to navigate to outdoor recreation opportunities (tourist destinations). Implementation is likely to be prioritised and progressive over a number of years and operational budgets. Approach Sunwater and the Queensland Department of Environment and Science (formerly National Parks) to partner with Council on this project and co-fund relevant signage.	SBRC
LDW3	 Develop a Boondooma Dam Master Plan focussed on increasing outdoor recreation opportunities including water- and land-based opportunities, particularly: » development of a network of tracks and trails for lookouts/sightseeing, walking/ bushwalking, mountain bike riding and trail running as well as complimentary activities (nature appreciation, bird watching, additional picnic areas etc.) » identification of locations for adventure activities including rock climbing for example » identification of commercial opportunities including guided tours and activities 	SBRC
LDW4	Investigate installation of a non-motorised boat launching facility at Ficks Crossing to support kayaking/canoeing and other water-based recreation activities	SBRC
LDW5	Provide basic facilities for day users at Gordonbrook Dam, restrict access to the water and install signs with clear health notices (e.g. water quality), as well as regulatory and information signage (eg advising people to remove rubbish when they leave).	SBRC
LDW6	Implement the Coomba Falls master plan	SBRC

Action No.	Action	Project Leader
COUNCIL	-WIDE (cont)	
Commur	ity, partnerships and activation	
CPA1	Collaborate with user groups to develop master plans over the following sports grounds to ensure a planned approach to future development, avoid ad hoc development and support applications for external funding: Bjelke-Petersen Recreation Reserve Wondai sports ground Murgon sports ground. Ensure sport court and field dimensions including run off clear areas and safety zones are included in master plan layouts.	Sports Clubs
CPA2	Collaborate with the WBBROC to develop a regional database of qualified sport coaches (including contact details and school term availability) for distribution to schools to support local principals' implementation of the Sporting Schools program (Australian Sports Commission)	SBRC WBBROC
CPA3	Collaborate with the WBBROC to develop a promotion campaign (website, print and digital application) for tracks and trails within the region, particularly the Bicentennial National Trail (BNT), Brisbane Valley Rail Trail (BVRT), Kilkivan to Kingaroy Rail Trail (KKRT) and additional walking, mountain biking and horse riding trails throughout the region	SBRC WBBROC
CPA4	Partner with TAFE Queensland and local high schools to investigate completion of Certificate II in Sport and Recreation by senior students (years 11 and 12), coordinating practical components with primary schools (Sporting Schools Program) and local recreation and sport clubs/organisations e.g. PCYC, public swimming pools etc. Include qualified students in the database for primary schools, as a resource and to provide youth employment opportunities	SBRC
CPA5	Liaise with Education Queensland and local principals to 'activate' (outside school hours) the sport and play opportunities available at schools in smaller villages for local residents	SBRC
CPA6	Continue to activate the open spaces throughout the LGA by hosting and supporting community events	SBRC
CPA7	Educate sport and recreation organisations regarding the range of available funding opportunities and Council's role in facilitation of quality grant submissions	SBRC
CPA8	Support golf clubs in the South Burnett to incorporate sustainable design elements into golf course development, upgrades and operations such as waterwise strategies, water reuse and renewable energy sources, for example	Golf Clubs
CPA9	Support and encourage sport clubs to compile Development Plans detailing governance, membership, participation, land tenure, and facility development goals for the next 3-5 years	Sport Clubs
CPA10	Support showground management committees to access and leverage external funding by assisting them to secure appropriate land tenure and governance arrangements	Showground Committees

Action No.	Action	Project Leader
COUNCIL	-WIDE (cont)	
Commur	hity capacity building	
CAP1	Identify and promote resources (potentially via links on Council's website) that support community organisation's capacity building, particularly in the following focus areas: improving volunteer recruitment and training volunteer roles and delegation of tasks leadership succession financial management securing grants and other funding updating technology development or business planning risk planning and management governance models and arrangements.	SBRC
CAP2	Consider collaborating with key stakeholders, such as sport, recreation and community organisations, South Burnett CTC, high schools and employment agencies (to name some), to hold an annual event(s) aimed at increasing awareness about and encouraging volunteering as well as connecting organisations with potential volunteers	SBRC
CAP3	Consider promotion and use of <i>Volunteering Queensland</i> (https://volunteeringqld.org. au/) in the South Burnett as a means to connect potential volunteers with organisations that require volunteers	SBRC
CAP4	Promote resources available through the Australian Sports Commission (https://www. ausport.gov.au/supporting/clubs) particularly the <i>Club Health Check</i> and other club development tools and resources, and the Queensland Government sport and recreation resource website (https://www.npsr.qld.gov.au/clubs-organisations/)	SBRC
CAP5	Collaborate with health promotion agencies and media outlets in the South Burnett to promote Australia's Physical Activity and Sedentary Behaviour Guidelines, highlighting each of the guides applicable to age brackets and distinct groups (e.g. older adults, families), and promote current activities available in towns and villages	SBRC
CAP6	Maintain awareness of increasing pressures on the administration of community-based sport organisations as accountability increases. Investigate and remain open-minded about options for governance models for community sport organisations, including amalgamation of complementary incorporated organisations and the potential of corporate structures and/or 'umbrella' governance arrangements for multiple activities/ sports. Facilitate connections and positive discussions between groups if/when required	SBRC

Action No.	Action	Project Leader
KINGAR	Y	
Town-wic	e	
K1	Develop and maintain strong working relationships with high schools in Kingaroy to support and facilitate continued use of indoor sport court facilities by local sport clubs	SBRC
K2	Actively promote and encourage use of the South Burnett PCYC located at Murgon, supporting community-based solutions (e.g. car pooling to activities)	PCYC
КЗ	Rationalise Adermann Park	SBRC
Aquatic (Centre	
К4	Within the life of this Plan, three of Council's four public swimming pools will be at the end of their useful asset lives. In the next 3-5 years Council needs to investigate the feasibility of replacing its public pools in Kingaroy, Nanango, Murgon and Wondai in consultation with the community and with a clear picture of the probable capital cost of replacement and ongoing operations year-on-year, and how these costs will impact rates.	SBRC
К5	Commission suitably qualified engineers to undertake a detailed and 'intrusive' investigation of the structural integrity of Council's public swimming pools, and provide a report on the remaining life of pool structures and associated plant and equipment. Include concrete testing of pool structures and balance tanks, intrusive CCTV inspection of in-ground pipe work and pool leak testing. The report should include recommendations to cost-effectively extend the life of existing assets.	SBRC
K6	Develop a high level concept plan for redevelopment of WJ Lang Memorial Pool prior to works on the amenities, offices and kiosk, to allow a strategic approach to incorporation of potential future changes to the facility	SBRC
K7	 When redeveloping the amenities, offices and kiosk for the WJ Lang Memorial Pool consider: orientation of the kiosk to allow a serving window directly facing Memorial Park (preferably in clear sight of the playground) access to the pool from Memorial Park consideration and orientation of facilities to accommodate potential future experiences including water-play and leisure pools 	SBRC
Kingaroy	Golf Club	
K8	Support the Kingaroy Golf Club to apply for external funding for improvements including upgrading of greens, irrigation system and refurbishment of the clubhouse (e.g. internal painting)	SBRC
Memoria	l Park	
K9	Upgrade the dog off-leash area with improved fencing, seating, shade, water and agility equipment. Consider segregated areas for small and large dogs	SBRC
K10	Identify core infrastructure requirements for community events (e.g. power, water) and make improvements to facilitate easier access for this purpose	SBRC
K11	Construct internal pathways connecting play nodes, toilet, shelters, water bubblers and entry gate(s) to improve access	SBRC

Action	Action	Project
No.		Leader
KINGARO		
Kingaroy		0000
K12	Develop clear terms of reference for the Kingaroy Airport Working Group including appropriate Council staff and representatives of the Kingaroy Soaring Club to identify options for redevelopment of facilities at the Airport to support ongoing success of the club, and that contributes to economic benefit to the South Burnett LGA	SBRC
K13	Recognise and support the Kingaroy Soaring Club's efforts to regularly attract and secure state and national events to Kingaroy and leverage these events to promote broader attractions of the South Burnett region	Kingaroy Soaring Club
K14	Develop a high level concept plan over land adjacent the Kingaroy Airport to cater for location/potential relocation of motor sports	SBRC
Lions Pa	rk	
K15	Remove old existing signage. As the playground equipment reaches the end of its useful life, remove it and create a rest stop with basic all ages play equipment eg swings, as well as information and promotion signage encouraging visitors to explore the South Burnett	Lions Club
Mt Woor	polin	
K16	Install directional and information signage to encourage and promote walking and mountain bike riding on existing trails	SBRC
K17	Incorporate allowance for widening of the verge (on Haly Street and Mt Wooroolin Road) in any civil works to allow off-road walking and mountain bike riding to Mt Wooroolin	SBRC
Bjelke-Pe	tersen Recreation Reserve	
K18	Continue to implement the 'Town Common Master Plan' including recommendations from this Plan	SBRC
K19	Identify core infrastructure requirements for community events (e.g. power, water) and make improvements to facilitate easier access for this purpose	SBRC User groups
K20	Identify locations for spectator shade and seating, and access points for drinking water	SBRC
K21	Light an additional field to accommodate rugby league and touch football training	SBRC
K22	Investigate the collocation of junior cricket with football (soccer) or alternative sites for junior cricket including use of school facilities	Junior Cricket +Footbal
K23	Assess the condition of the toilets and canteen at the rugby league/touch football fields and tennis courts to determine if refurbishment or replacement is warranted	Rugby league club+ Tennis club
K24	Support the tennis club to develop a court lighting design using contemporary technology (e.g. LED), cost the design and support the tennis club to apply for external funding to replace light fittings	Tennis club
K25	Support football (Australian rules) to develop unisex or female friendly amenities and upgrade field lighting for training purposes	Football (Australian rules)
K26	Support the Senior Soccer Club to develop unisex or female friendly change rooms including accessible toilets and showers, baby change facility and lockable shower cubicles	Senior soccer
K27	Support the Senior Soccer Club to upgrade to LED lights on two training fields	Senior soccer

Action No.	Action	Project Leader
KINGAR	DY (cont.)	
Netball C	Courts	
K28	Support the redesign of netball courts (in accordance with Netball Australia specifications) to include required run off clear space at sides and end lines, resolve drainage issues and accommodate lighting and for at least one court, shade and spectator seating.	Netball club
K29	Install low (500mm) fencing to prevent balls rolling into car parks and nearby roads. Fencing should not prevent access by residents for casual use	Netball club
K30	Review/redesign the car park including entry and exit. Grade the unsealed car park in the short term to limit water pooling and potential damage to courts and consider sealing in the medium to long term	SBRC
K31	Work in partnership with netball to co-fund refurbishment of the clubhouse, toilets and changerooms, particularly measures to increase security.	Netball club
Rotary P	ark	
K32	Rationalise electric BBQs at Rotary Park to a maximum of two	SBRC
Apex Par	k	
K33	Investigate current legislation constraints to determine if vegetation currently impeding the views from Apex lookout can be cleared. If constraints exist to prevent vegetation clearing, investigate removal of the look-out structure	SBRC
K34	Provide simple directional signs from either end of APEX park e.g. playground to lookout and Carroll Nature Reserve; Carroll Nature Reserve and lookout to playground	SBRC
K35	Construct an accessible pathway to connect the car park to the toilet building	SBRC
K36	Consult with residents in Farr and Mcdiarmid Streets regarding an additional small car park at the western entry to the park prior to design and costing	SBRC
Senior C	itizens Park	
K37	Remove wood BBQs and park furniture at the end of its useful life	SBRC
K38	Install park benches with arms to support sitting and standing by older aged people	SBRC
K39	Upgrade pathways to accommodate mobility scooters and connect pathways to adjoining footpaths, key destinations in close proximity and to bench seating locations	SBRC
Carroll N	ature Reserve	
K40	Install simple directional signs at key locations to guide people through the site	SBRC
K41	Replace the property boundary fence	SBRC
K42	Consider establishment of a 'Friends of Carroll Nature Reserve' group to assist Council to control weeds and plant native endemic species	SBRC
Youth Pa		
K43	Investigate and secure tenure of the land that the Youth Park is constructed on	SBRC
K44	Collaborate with the South Burnett CTC to develop a transparent agreement with Council regarding cleaning of the Youth Park and repairs and maintenance of assets, for the benefit of users	SBRC
K45	Investigate suitable alternate sites for a new skate park in Kingaroy using siting checklists contained in published skate facility guides, to provide options if relocation is required in the future	SBRC
Carew Pa	ark	
K46	Investigate the development of a green space with the members of the Carew family and	SBRC
Earle Pa	other community organisations.	
K47	Investigate the development of a green space in partnership community organisations.	SBRC
Commur		0010
K48	Provide support to not-for-profit community groups applying for grants and funding to	SBRC
11-10	improve facilities (not owned by Council) and services that provide sport and active recreation benefits for residents.	50110

Action No.	Action	Project Leader
NANANG	60	
Town-wid	le	
N1	Develop and maintain a strong working relationship with Nanango High School to support and facilitate potential future use of indoor sport facilities by local sport clubs	SBRC
N2	Rationalise Green Recreation Reserve	SBRC
NЗ	Rationalise unnamed and undeveloped open space (Lot 90 SP 122591)	SBRC
N4	Rationalise Mt Stanley Road Park after relocation of the dog park to Pioneer Park	SBRC
Pioneer	Park	
Ν5	 Develop an overall concept plan for Pioneer Park including the following elements: upgraded play node incorporating inclusive elements (paths, sensory garden, tactile) expand existing skate park USB recharge points in shelters circuit of walk/cycle trails throughout the park off-leash dog area directional, distance and information signs gate/bollards to restrict vehicle access planting plan to create additional shade, define entries and boundaries and create outdoor rooms 	SBRC
N6	Commence planting additional shade trees throughout the park at key locations where people gather	SBRC
Butter Fa	actory Park	
N7	Construct a pathway to connect the park with the footpath across the road in front of the school	SBRC
N8	Remove the dirt bmx pump track from the drainage reserve adjacent Butter Factory Park	SBRC
N9	Construct an additional shelter with tables and chairs inside the fenced park area	SBRC
N10	Plant shade trees within the fenced park area and along the creek bank to the rear of the park and install bench seating where people fish	SBRC
Mt Stanl	ey Road Park	
N11	Remove the cricket nets	SBRC
N12	Relocate the dog park to Pioneer Park	SBRC
Swimmi	ng Pool	
N13	Implement an accurate method to record the number of visits to the South Burnett Aquatic Centre to inform annual operational and service reviews	SBRC
Tipperar	y Flat	
N14	Install signage to indicate the distance, time to walk, and markers along the pathway circuit	SBRC

Action No.	Action	Project Leader
NANANG	O (cont.)	
Showgro	unds	
N15	Support the Nanango Showgrounds to seek external funding to light the main arena to facilitate sporting and community events	Nanango Show Society
N16	Support the Nanango Showgrounds to seek external funding to reorient the smaller arena to accommodate additional equestrian activities and events	Nanango Show Society
Nanango	Netball	
N17	Redevelopment of existing grass courts	Netball club
N18	Work in partnership with netball to co-fund refurbishment of the canteen, toilet and change rooms sufficient for local use	Netball club
Burnett (Courts	
N18	Liaise with the club to arrange a pedestrian gate to remain unlocked to provide public access to a tennis court for social games	SBRC
Nanango	Cultural Centre	
N19	Promote the Cultural Centre as a key venue for recreation activities, meetings, social functions, training courses and wet weather training and exercise	SBRC
Nanango	Sports Ground	
N20	Design, apply for external funding and construct a new clubhouse with appropriate change rooms, toilets, canteen and storage facilities	Cricket, soccer and kennel club
N21	Support the sport clubs at the Nanango sports ground to seek external funding to upgrade the irrigation system for playing fields	Cricket + Soccer
Kassulke	Park	
N22	Support South Burnett Rugby League to apply for funding to develop a mini-mod field at Kassulke Park	Rugby league club
Lions Pa	rk	
N23	Develop Lions Park into a feature recreation park with an extended playground for toddlers and young children up to 8 years of age. Ensure embellishments are included to support parents' and carers' comfort and safety	SBRC
Mt Stanl	ey Nature Reserve	
N24	Install directional signage to guide people to visit the wetlands at Grey Street and Mt Stanley Nature Reserve. Install bench seating at sight seeing locations	SBRC

Action No.	Action	Project Leader
MURGO	N	
Town-wi	de	
M1	Develop a high level concept plan over McMahon Park recognising that development is proposed in the long term (10+ years) and potentially beyond the life of this plan	SBRC
M2	Activate the community hall to increase use and provide recreation opportunities for all ages	SBRC
McMaho	on Park	
MЗ	Seek feedback from the community on the McMahon Park master plan, incorporate changes and present to Council for formal adoption	SBRC
M4	Implement the McMahon Park master plan in stages	SBRC
Lions Pa	irk	
M5	As the playground equipment reaches the end of its useful life, remove it and create a rest stop with basic all ages play equipment e.g. swings	SBRC
Youth an	nd Rotary Park	
M6	Investigate access to toilet facilities to service the park. Consider CPTED and management considerations to minimise vandalism and misuse	SBRC
M7	Continue implementation of the Youth Park concept plan	SBRC
Swimmi	ng Pool	
M8	Implement an accurate method to record the number of visits to the Murgon Swimming Pool to inform annual operational and service reviews	SBRC
South B	urnett PCYC	
M9	Investigate options and identify criteria for potential additional tenants to enhance utilisation and program delivery and uptake	SBRC PCYC
M10	Partner with the South Burnett PCYC to develop a promotional campaign advertising the scope of programs on offer and dispelling the 'travel distance' paradigm	SBRC
Murgon	Sports Ground	
M11	Upgrade the irrigation system for playing fields	Rugby league+ Cricket
M12	Upgrade lighting to training standard on one field for 'large' ball sports	Rugby league

No.		
WONDA		
Town-wi	de	
W1	Rationalise Parkside Park	SBRC
W2	Rationalise Grant Crescent Park	SBRC
Dingo P	ark	
WЗ	Remove the old exercise stations and timber amphitheatre	SBRC
W4	Develop nature play opportunities for children utilising the natural features of the park	SBRC
W5	Install up to four bench seats in locations throughout the treed parts of Dingo Park for rest, escape and nature observation	SBRC
Skate P	ark	
W6	Toward the end of its useful life (within the next 3-5 years) investigate suitable sites for replacement of the skate park using siting checklists contained in published skate facility guides	SBRC
Sunstru	p Park	
W7	Assess the condition of the courts annually and undertake repairs to extend the life of the courts	SBRC
W8	Install a large shelter and seating for participants and spectators	SBRC
W9	Develop a fenced dog off-leash park on part of the park ensuring it does not impact on use of the cricket oval	SBRC
		and the second second
W10	Support the Wondai Sportsground Association to investigate sustainable irrigation options including safe use of treated wastewater to improve playing surfaces	Wondai Sportsground Association
W11	Support the Wondai Sportsground Association to upgrade field lighting to support training during evenings for 'large' ball sports	Wondai Sportsground Association
Wondai	Swimming Pool	
W12	Implement an accurate method to record the number of visits to the Wondai Swimming Pool to inform annual operational and service reviews	SBRC
South E	urnett Shooting Complex	
W13	Support the organisation to apply for external grants to fund upgrade of targets to required standards	Shooting sports
McEuer	State Forest	
W14	Support the South Burnett MTB Club to apply for external funding to develop mountain bike trails	Mountain bike club
W15	Create a trail connecting the KKRT with McEuen State Forest to facilitate rail trail users exploring mountain bike trails in the State Forest	SBRC
Coronal	ion Park	
W16	Plant additional shade trees to create a shaded and cool park environment in the long term	SBRC
Bore Pa	ddock Park	
W17	At the end of its useful life, remove park embellishments including play and picnic facilities from Bore Paddock Park and limit development to walking tracks and bench seating	SBRC
McKell	Park	
W18	Plant additional shade trees to create a shaded and cool park environment in the	SBRC

Sport and Recreation Infrastructure and Strategic Plan

Action No.	Action	Project Leader
BLACKB	UTT	
Recreation	on	
BL1	Activate the community hall to increase use and provide recreation opportunities for all ages	SBRC
BL2	Plant additional shade trees in Les Muller Park to enhance the appeal of this park and create a visual cue leading residents and visitors along the corridor of park, trail head, skate park, museum, community hall and showgrounds	SBRC
BL3	Construct a hard shade structure over the Blackbutt skate park, install a shelter with seats and USB recharge stations, and plant shade trees	SBRC
School fa	acilities	
BL4	Implement an accurate method to record the number of visits to the Blackbutt pool to inform annual operational and service reviews	SBRC
BENARK	IN	
Sport an	d recreation	
BE1	Liaise with the local principal to 'activate' (outside school hours) the opportunities available at the school for local residents. Consider funding support to the school for upgrades to play or sport facilities available for community use	SBRC
BE2	Rationalise the old and ageing playground from First Settlers Park at end of useful life and consider replacement with a new nature play area that aligns with master plans for the rail trail	SBRC
BE3	Upgrade picnic facilities and shelters at First Settlers Park	SBRC
KUMBIA		
Sport an	d recreation	
KU1	Liaise with the local principal to 'activate' (outside school hours) the opportunities available at the school for local residents. Consider funding support to the school for upgrades to play or sport facilities available for community use	SBRC
KU2	Refurbish two tennis courts (consider marking one as multi-sport)	SBRC
КUЗ	Engage the community to collaboratively redesign APEX park to separate internal pedestrian paths of travel from vehicle movements, particularly between the playground and toilet	SBRC
KU4	As an alternative to KU3, consider relocating the overnight motor home and camping to the sports ground	SBRC
KU5	Support the Race Club to seek external funding for upgrades to ancillary facilities	Race club
KU6	Activate the community hall to increase use and provide recreation opportunities for all ages	SBRC
KU7	Support the community to drive development of a single concept plan over the sports ground including a walking/cycling track	SBRC

Action No.	Action	Project Leader
MAIDEN	NELL	
Sport an	d recreation	
MA1	Support the Maidenwell Community Committee to continue to implement the Maidenwell master plan as funds become available	Maidenwell community committee
MA2	Implement the Coomba Falls master plan	SBRC
MA3	Activate the community hall to increase use and provide recreation opportunities for all ages	SBRC
MEMERA	MBI	
Sport an	d recreation	
ME1	Plant shade trees on both sides of the KKRT corridor	SBRC
ME2	Consider development of a small recreation area node near the trail head at Memerambi in conjunction with the KKRT master planning process	SBRC
WOOROC	DLIN	
Sport an	d recreation	
W01	Liaise with the local principal to 'activate' (outside school hours) the opportunities available at the school for local residents. Consider funding support to the school for upgrades to play or sport facilities available for community use	SBRC
W02	Activate the community hall to increase use and provide recreation opportunities for all ages	SBRC
W03	Identify two locations around the perimeter of the Wooroolin wetlands to construct simple access points for launching non-motorised water craft (kayak/canoe) when conditions are suitable	SBRC
W04	Install directional and information signage to assist visitors navigate the walking tracks and bird hides at the wetlands	SBRC
W05	Investigate the construction of a boardwalk in the Wooroolin Wetlands	SBRC
TINGOOF	A	
Sport an	d recreation	
T1	Plant shade trees on the KKRT corridor between the Bunya Highway and Hoares Road, and additional trees on the perimeter of the sports ground	SBRC
T2	Repurpose the oval for use by unmanned aerial vehicles and drones due to its location outside of flight paths. At the end of its useful life, remove the cricket nets and dugout at the sports ground	SBRC
HIVESVIL	LE	
Sport an	d recreation	
H1	Investigate the feasibility of a community bus to transport residents to larger towns to access sport, recreation and other services	SBRC
H2	Repurpose the sports ground (cricket oval)	SBRC

Action No.	Action	Project Leader
PROSTO	N CONTRACTOR OF CONTRACTOR	Louidor
Sport an	d recreation	
P1	Activate the community hall to increase use and provide recreation opportunities for all ages	SBRC
P2	Implement more accurate methods to record the number of visits to the Proston pool to inform annual operational and service reviews	SBRC
P3	Investigate the feasibility of a community bus to transport residents to larger towns to access sport, recreation and other services	SBRC



This page has been left blank intentionally

Section nine - Appendices

Appendix one - Open space typologies and levels of service

Age appropriate play elements Accessible play equipment Local recreation park Town recreation park Regional recreation park Local sports park Town sports park

Appendix two - Outcomes of community consultation



SOUTH BURNETT REGIONAL COUNCIL

Page 346

Appendix one: Open space typologies and levels of service

Age appropriate play elements Accessible play equipment Local recreation park Town recreation park Regional recreation park Local sports park Town sports park

Age appropriate play elements

Below is a list a different play park assets that could be considered when trying to diversify the range of opportunities available.

Toddlers (2-5 year olds)

- » climbing play structures
- » panels or themed elements e.g. kitchen, boat, train, fire truck, shop counter
- » swings
- » slides
- » spring rockers/animal riders
- » stepping stones

Small children (5-8 year olds)

- » climbing play structures
- » swings
- » slide
- » natural climbers (e.g. rocks)
- » sensory equipment
- » climbing net
- » spinner
- » undulating small bike loop zone
- » balancing elements
- » spinner
- » panels or themed elements e.g. kitchen, boat, train, fire truck, shop counter
- » spring rockers/animal riders
- » tunnels

Older children (8-12 year olds)

- » flying fox
- » rock climbing wall/natural climbers (e.g. rocks)
- » climbing nets
- » spinners
- » basketball hoop
- » skate facilities
- » BMX track
- » balancing elements
- » tunnels

Youth (12-17 year olds)

- » skate facilities
- » BMX track
- » hangout spaces (e.g. outdoor table tennis/ping pong)
- » rock climbing wall
- » power lift bar and other stationary exercise equipment
- » basketball hoop

Adults (18+ year old)

- » seating
- » shade
- » picnic and barbecue areas
- » outdoor exercise equipment (stationary and moving parts)

South Burnett Regional Council

Accessible Play Equipment Description and Intent

Accessible play equipment can be incorporated into playgrounds and be used where children of all abilities can experience fun and challenging play alongside their friends and family members. 'Play for all' spaces use a range of natural and built elements to encourage different types play experiences, such as active,



exploratory, social and quiet play. Innovative approaches in the design and construction of these spaces create expanded opportunities for children with a disability.

Design considerations

The following is a list of equipment that can be installed at playgrounds to enhance accessible play in playgrounds:

- » Accessible carousel: high backed merri-go-round where children can play together. Design allows for wheelchairs to be locked in.
- » accessible sand digger: can be operated and accessed by children in wheelchairs to help improve hand-eye coordination and motor skills and encourage imagination.
- » accessible sand pit: allows children to transfer from wheelchairs into the sand pit
- » all abilities swing seat: easy access swing for older children
- » choice boards: allow children of all abilities to communicate with each other and others
- » multi-use spinner/spinning disc: spinning dish that allows for multiple users at the one time. Users can transfer from a wheelchair to the spinning disc and can sit or lay on the disc.
- » sand table: custom designed san table allows access for all wheelchair types, allowing children to play with and mould sand
- » wheelchair accessible swing (Liberty Swing): Often referred to as a Liberty Swing, harnesses a child's wheelchair securely in the swing
- » accessible play facilities should include the following features:
 - adequate shading
 - rubber softfall and under surfacing that is wheelchair and pram accessible
 - access to a water fountain or bubbler
 - adequate toilet amenities
 - adequate access to disabled parking
 - connecting pathways accessible by wheelchair and prams

Local recreation park

Description and intent

Local recreation parks provide a range of recreation opportunities for local residents. These parks contain limited infrastructure, yet offer local community benefits.

Local recreation parks are intended to offer residents a complementary open space to their backyards. They are likely to attract users from a small catchment area (about 500m radius) and generally cater for short visits by individuals or small groups.

Local recreation parks will be centrally located to the catchment or as hubs along recreation corridors where such corridors exist. There are many cost and land efficiencies (such as from dual use of land and consolidation of embellishments) that can be gained by developing hubs along pathways that connect key community areas such as: residents to schools, retails hubs etc.

Design considerations

The following elements should be considered when designing and developing a local recreation park:

- park to be located in a residential area and easy for residents to walk and ride to >>
- recreation facilities to be clustered in an activity area, ideally located under natural shade where possible >>
- mix of 3 activity options, such as:
 - basic toddler play (spring toy, slide and swing)
 - rebound wall
 - path circuit
 - flat kick-about area
 - multi-generational equipment to service a range of age groups
 - multi-functional equipment which can be used for both play and exercise (e.g. parkour equipment, monkey bars)
- picnic table and seats to be located where they can oversee and access the activity area (preferably under a shade tree), along the internal path
- surveillance of the majority of the park should be available from adjacent properties and from the road
- internal paths to connect to on-road pathway system and connect to the key activity area in the park. If the park can act as a short cut for pedestrians it may also encourage them to stop and utilise the buildings
- embellishments in the parks complement those in nearby parks and be relevant to the local area's character and >> demographic
- design and embellishment of parks reflect the demographic desires of the local catchment >>
- landscape edge treatments in the form of screening shrubs will improve the aesthetics of the park, soften the edges and >> provide some buffering to nearby residents.

South Burnett Regional Council





















Town recreation park Description and intent

Town recreation parks are larger sized open spaces providing a range of buildings and activity spaces for recreation. These parks have facilities to cater for large groups and are appealing to a wide range of users. Town recreation parks can service several suburbs depending on population density, and are well known destinations for those people living within their catchment. Ideally, town recreation parks are located near social infrastructure such as schools, community centres and halls.



Design considerations

The following elements should be considered when designing and developing a town recreation park:

- » design should reflect a broad range of needs (i.e. something for all ages and abilities)
- » one main activity node which has clusters of activities for different age groups (i.e. park equipment designed for teenagers to be together, and near to the activity node for younger age groups). This helps separate the age cohorts but keeps all activities in one larger area to assist carers monitoring activities
- activity area could include (in addition to those listed in the local recreation park type):
 - skate facility, climbing structure, outdoor table tennis
 - bike activity track/learn-to-cycle facility
 - outdoor exercise stations
 - all-abilities play (design and layout should seek to integrate all of the play buildings together to provide social inclusion and integration of all abilities)
 - gazebos for larger groups
 - unisex toilets

>>

- grouped picnic facilities
- » activity area to be ideally located under natural shade, however, may be supplemented by artificial shade
- » there should be clear sight-lines into the park from nearby road and other land uses, especially the main activity area
- » picnic areas located where they oversee the activity area
- » embellishments in the parks could be themed
- » if there are multiple town recreation parks in the same town each should have a range of (preferably different) recreation opportunities
- » amenities to be near road and active area for surveillance
- » pathways link areas within the park and externally
- » off-street car parking is required.

Regional recreation park Description and intent

These open spaces are major recreation parks that offer a wide variety of opportunities to a broad cross-section of the population and visitors. They are large, embellished for recreation, are wellknown amongst residents and are major destinations.



People are usually content spending several hours in these parks. Regional recreation parks offer unique experiences.

They are often used to host large community events such as carols in the park, Australia Day celebrations and other festivals. Regional parks offer exciting and no cost activities for residents and visitors.

Design considerations

The following elements should be considered when designing and developing a regional recreation open space:

- » undertake a master plan of the park. This is likely to include a long-term vision that can take many years to activate (potentially 10-15 years). The master plan should be staged so that it can be rolled out as demand is generated (and as resources allow)
- » community input into the design of the park should occur (at master plan stage and as changes occur). This is important as the community will have specific thoughts and concerns regarding this level of park
- » design must consider all age groups, people of all abilities and different cultural backgrounds
- » detailed design is often required for specific elements
- » multiple activity nodes may exist. However, these nodes will be unique, not replicated within the park and will add to the overall quality and attractiveness of the park
- » potential to have some low key commercial activity such as kiosks, cafes, museums
- » potential to have an array of buildings that offer some community service such as a nursery offering free street trees,
- environmental education centres, community training rooms, libraries etc.
- » park to be located where people can access easily
- » park should preferably have a variety of settings, from natural areas to highly-embellished activity areas.

Local sports park

Description and intent

Local sports parks are small sports facilities that generally only cater to one sporting code (or one code per sporting season). They typically only include one field/oval. Local sports parks will not have surfaces or facilities at the same level as town sports parks (and will not necessarily meet state sporting body regulations).

Design considerations

>>

The following elements should be considered when designing and developing local sports parks:

- eloping local sports parks: keep infrastructure at a basic level - amenity block (with no club facilities such as change rooms or canteen), informal car parking and potentially basic training standard lighting
- (depending on the sporting code
 maximise trees and natural shade around the fields and courts (although careful tree selection for court areas is important
- to avoid issues associated with root invasion and limb, leaf or seed fall)
- » long benches and spectator areas should be placed under shade trees where possible
- » consideration to be made regarding noise and light spillage with regards to its impact on surrounding land uses
- » all field and court orientation to be north-south (or as close to as possible)
- » consider development of simple play facilities to complement formal sports use.











Town sports park Description and intent

Town sports parks and courts provide the vast majority of the venues for the region's training and club fixtures. A range of sports are catered for in these multi-use facilities including both field and court sports. Supporting ancillary facilities provided at town sports parks and courts allow clubs to effectively operate and include amenities, clubhouse, storage, lighting and car parking.





Design considerations

The following elements should be considered when designing and developing town sport parks:

- » undertake a site master plan to set the direction for the facility
- » where possible, aim for sports facilities to meet state sporting organisation standards (for lower level competition and training)
- » internal path network to allow for connections within and to land adjacent to the facility
- » maximise trees and natural shade around fields and courts (although careful tree selection for court areas is important to avoid issues associated with root invasion and limb, leaf or seed fall)
- » long benches and spectator areas should be placed under shade trees where possible. Shaded spectator grass mounds can also provide good viewing areas
- » hard surfaces should be minimised by developing the minimum number of sealed parking bays, and providing turf/ unsealed overflow parking (for bigger spectator games, if required)
- » consideration to be made regarding noise and light spillage with regards to its impact on surrounding land uses
- » all field and court orientation to be north-south (or as close to as possible)
- » facility to include clubhouse with basic infrastructure that is suitable for a variety of uses. Clubhouse to be centrally located where possible. Internal spaces to include:
 - amenities, change rooms and public toilets
 - kitchen/kiosk
 - first aid, massage/strapping areas
 - office and storage
 - social area
- » flexible design to allow for multiple current (e.g. summer and winter sporting season) and future uses of the open space
- » design consideration to allow for potential alternative events and temporary uses (circus, festivals, event registration area)
- » consider collocating with local/town recreation open space especially in smaller communities to maximise land efficiencies.



Appendix two: Outcomes of community consultation Council workshop excerpts

The following information is material copied from workshops with Council held during development of the plan to inform them of community consultation results that were emerging. Additional information (surveys completed, survey results etc.) may have been compiled after presentation of this material, therefore some statistics quoted in the Plan may not match those provided in this appendix.

>>

Outcomes of community consultation - Council workshop excerpts

Where do people recreate? Highest value open spaces

- 50% recreate at home >>
- 43% on local footpaths (walk/cycle) >>
- 41% at swimming pools >>
- >> 39% use local roads (walk/cycle)
- Parks (37%) and Rail Trail (34%) >>
- Boondooma Lake >>
- Private property >>
- Playgrounds
- Lake Barambah 32
- >> Gym/fitness centre
- National or state park/forest >>
- Rivers and creeks (Ficks Crossing)

Key barriers?

- 33% of respondents reported no barriers
- The remaining 67% reported the following:
- lack of shade (34%) 55
- poor maintenance or unclean (29%)
- lack of connectivity between walk/ cycle paths (21%)
- >> lack of variety (20%)
- lack of toilets (16%) >>

Community use of schools

- community access to school facilities varies
- high school indoor courts valued 55
- participation drops at age 14 particularly for females
- database of sport coaches willing >> to work in area for active schools program
- initiatives are school community specific e.g. bike riding
- trend in declining sport skills (e.g. ball skills) and participation
- budget impact by pools at Blackbutt and Proston

- Overall quality of
- Percent of respondents rating very good and great:
- Aquatic facilities 60% >>
- Sport facilities 48% >>
- Playgrounds 54%
- Skate parks 29%
- Natural bushland 52% 35
- 35 Places to relax and socialise 43%
- Community halls/centres 44% >>
- Activities for youth 17%
- Activities for seniors 24%
- Low cost/free physical activities/ programs 17%

Unnecessary parks/open spaces?

- free camps undermining revenue from clubs, commercial parks
- Senior Citizens Centre ('duck pond park'), Kingaroy
- Carew Park, Kingaroy
- » Adermann Park, Kingaroy
- 55 Autumn Park, Nanango
- small under utilised 'pocket' parks

- Travel and affordability need for travel was raised
- affordability of sport participation
- perception that travel is less in other >> areas
- perception that sport is 'cheaper' in 33 other areas

135

South Burnett Regional Council

- opportunities
- natural setting >>
- place to relax and unwind >> interaction with natural environment

spend quality time with family

- >>
- >> close to home place to exercise >>
- » spend time with friends
- appeal to the whole family
- Key upgrades?
- more shade and shade trees

- and expanded
- Dam

native plants / no annuals >>

- - Fick's crossing

>>

Memorial Park, Kingaroy

dog off-leash area (fenced) - new

- >>
 - Boondooma and Bjelke-Petersen

Outcomes of sport club consultation - Council workshop excerpts

Survey responses

- 38 responses from broad spectrum » of organisations including some arts/cultural
- >> 71% of respondents have a lease/ license or seasonal user agreement » 5% expect membership to decrease with Council
- facilities are generally suitable
- 78% clubs reported that the 'same people volunteering/no new » lack of female participation was volunteers' was a high or medium issue
- » 63% groups offer social/casual competitions/ activities

Membership

- 71% of groups expect membership to » increase over the next three years
- 24% expect membership to remain >>
 - the same
- as an issue
- except for shade, water and seating » lack of youth participation was a high » Spare capacity at some fields and or medium issue for 63% of clubs
 - noted by 54%

Facility improvements

Shade

- Water security / irrigation >>
- Field or court lighting >>
- Toilet/change room upgrades/ replacement
- » 55% reported 'falling membership' » Use of sports grounds and tenure arrangement
 - halls identified

Relationships

- 60% reported a good or very good relationship with Council >>
- 82% reported a good or very good relationship with their peak body >>
- >> 51% stated they did not receive any financial or training/education support from their peak body

Key Findings - Council workshop excerpts

Parks and playgrounds

- Towns and villages have access to good/very good playground(s)
- Broader range of age groups (5-12 years) catered for at some (e.g. climbing nets)
- » Evidence of 'ad hoc' development e.g. 3 x electric BBQs in one park
- » Quite a few parks and playgrounds are looking 'tired'
- » Lack of consistent signage and cross- » promotion of parks and playgrounds
- » Opportunity to promote parks with different settings e.g. Carroll Nature Reserve, Mt Wooroolin

Rail trail

- » Excellent facility with huge potential for outdoor recreation, nature-based and ecotourism
- » Use by locals and visitors increasing
- » Leverage economic benefits by supporting private investment in accommodation options, restaurants, cafés, bars, other recreation activities
- » Master planning to avoid ad hoc development and maintain 'point of difference'

Sport facilities

- » diverse range of opportunities within 30-40 minutes drive
- » lack of signage and directions 'local knowledge'
- Facebook pages, some websites, no Community Directory
 - varying condition of facilities reflecting organisation revenue, management and maintenance facility maintenance and life of assets
 - water for irrigation and field lighting

Walk and cycle

- Most popular and participated in physical activities
- Good pathway routes and circuits using internal park paths, footpaths and roads
- PIP identifies 15 additional footpaths » (1.5m wide) in Kingaroy, Nanango, Blackbutt, Kumbia and Proston »
- Consideration of shared paths (2.5m wide) and cycle ways to encourage active transport as well as exercise and recreation
- Recommend additional planning for circuits
- Residents and visitors don't see property boundaries

Natural areas and lookouts

- » Limited promotion to visitors
- » Mt Wooroolin walk and mountain bike trails
- Apex Park lookout poor signage at playground end of park
 - Improved entry and internal signage to support exploration and navigation of Carroll Nature Reserve – interpretation and nature play - Hide 'n' Seek children's trail, 'Find the Fairies' trail

Dams and water courses

- Extensive opportunities at dams, lakes and natural water courses
 Activation via private business is very positive e.g. fishing charters, competitions and kayaking
- 'Get back to nature' / 'Returning to nature'
- Opportunity to create outdoor recreation adventure parks – trails for walking, mountain biking, orienteering, regaining, ropes, slack line, rock climbing etc.

National and state parks

- » Outdoor recreation opportunities
- » Partnership approach to offer extensive range of activities beyond what Council can offer
- » Range of settings and recreation experiences different vegetation communities, trails, water features
- » Increase the number of overnight stays by providing an experience 'trail' through LGA

Key Findings - Council workshop excerpts

Challenges and opportunities

- » Current management capacity and resources are over-subscribed
- » Limited communication and promotion
- » Ageing assets and limited funds to renew/replace
- » Lack of planning resulting in ad hoc development and missed opportunities
- » Demographic realities particularly where growth is stagnant
- » Canvas for outstanding sport and recreation
- » commercial use permit system
- » programming and activation
- » walk and cycle paths and circuits
- » outdoor recreation nature and ecotourism opportunities
- » shade trees and native plants (no annuals)

Communication and promotion

- » What activities, where do they take place, when, who is welcome, how do I get involved?
- » Community Directory
- » Events when, where, who, how much, food, parking, accommodation, kid friendly
- » Promotion websites, Facebook, radio, community directory, Council events page

Sporting facilities

- » Consistent lease, licence, seasonal agreements clear policy applied consistently
- » Review grants and subsidies to ensure equity/proportion of community participating in sport
- » Council take increased role in asset condition assessments and maintenance
- » Reduce maintenance schedules on 'excess' sports grounds to reduce cost of service

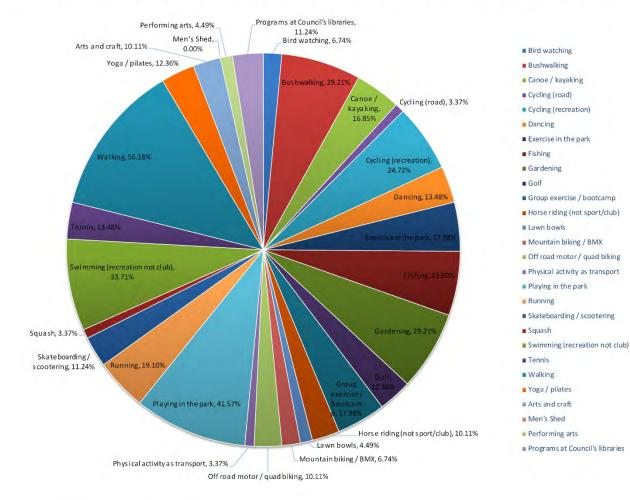
Parks and playgrounds

- Establish a desired standard of service or needs based service for open space particularly sport and recreation parks
- Establish the level of service (including embellishments) for parks and playground and communicate this to the community
- Promotion of parks and playgrounds location and key facilities

Outdoor recreation

- Develop Master Plans identifying outdoor recreation opportunities for Lake Boondooma and Bjelke-Petersen Dam
- Develop a brochure map detailing walk, cycle, mountain bike and rail trail opportunities across the LGA (hardcopy and pdf)
- Partner with NPSR to identify authorised outdoor recreation opportunities and promote via website and hardcopy promotion materials

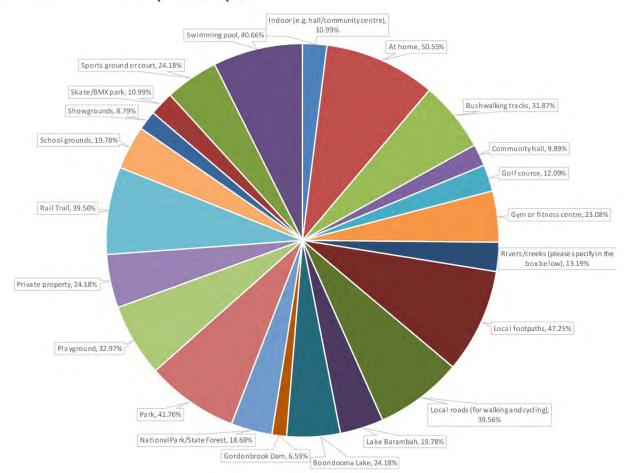
'What do you do for recreation/sport?' - Council workshop excerpts



Summary of participation preferences as at November 2017

'At which parks, open space or facilities do you recreate?'

- Council workshop excerpts



Summary of park, open space and facility preferences as at November 2017

How often do you visit? (from survey as at November 2017)

- » 68.09% visit one or more times per week
- » 4.26% visit daily
- » 13.83% visit most days
- » 17.02% visit twice per week
- » 32.98% visit weekly

- » 3.19% visit fortnightly
- » 14.98% visit monthly
- » 12.77% visit rarely
- » 1.08% visit never

Top three priorities (from surveys as at November 2017)

- » Provision of places/facilities for young people
- » More community events in public parks
- » Improved quality of sports grounds/ovals/ courts

Sport and Recreation Infrastructure and Strategic Plan





-

ROSS Planning Pty Ltd

Upper floor, 63 Bay Terrace Wynnum QLD 4178

PO Box 5660 Manly QLD 4179

Telephone: (07) 3901 0730 Fax: (07) 3893 0593

- 10. Portfolio Natural Resource Management, Rural Services, Parks and Indigenous Affairs
- 10.1 Natural Resource Management, Rural Services, Parks and Indigenous Affairs Portfolio Report

Document Information

- ECM ID 2556122
- Author Cr Kathy Duff
- Date 7 December 2018

Précis

Natural Resource Management, Rural Services, Parks and Indigenous Affairs Portfolio Report

Summary

Cr Duff presented her Natural Resource Management, Rural Services, Parks and Indigenous Affairs Portfolio Report to Council.

Officer's Recommendation

That Cr Duff's Natural Resource Management, Rural Services, Parks and Indigenous Affairs Portfolio Report to Council be received.

10.2 Natural Resource Management & Parks (NRM&P)

Officer's Reports

10.2.1 NRM&P - 2556723 - Requesting consideration for naming the new Columbarium Walls in Taabinga Cemetery Kingaroy

Document Information

ECM ID	2556723
Author	Manager Natural Resources and Parks
Endorsed By	General Manager Corporate Services
Date	1 December 2018

Précis

Requesting consideration for naming the new Columbarium Walls in Taabinga Cemetery Kingaroy.

Summary

With the construction of the new Columbarium Walls at Taabinga now completed the 3 double sided walls need naming for mapping and identification purposes. The existing wall opposite has been named after local districts however this has caused some confusion with families when reserving or acquiring a niche. Many either feel they have to be a resident of that district, or prefer to reserve in a district that their family is associated with.

Taabinga is the only cemetery that has its walls named after districts. Some of the other columbarium walls in the region have used plant names which seems to work well as it is aligns better to identifiable generic local features that are more easily related to by families.

Officer's Recommendation

That Council names the walls at the new columbarium at Taabinga Cemetery.

Blue Gum	Iron Bark
Silky Oak	Red Cedar
Bunya Pine	Hoop Pine

Financial and Resource Implications

The only financial implication anticipated from this report is for the provision of the appropriate signs for the walls.

Link to Corporate/Operational Plan

INF 1 Infrastructure that meets our community's needs

Communication/Consultation (Internal/External)

This report has been discussed with the Division 3 Councillor and General Manager Corporate Services, both support the recommendation.

Legal Implications (Statutory Basis, Legal Risks)

The are no legal implications from this report.

Policy/Local Law/Delegation Implications

There are no Policy/Local Law/Delegation implications from this report.

Asset Management Implications

The columbarium wall will be added to Councils asset register and there are no additional asset management implications as a result of this report.

Report

The construction of the new columbarium walls at Taabinga now complete the 3 double sided walls require 6 names for mapping and location identification purposes.

10.2.2 NRM&P - 2557036 - Endorsement of a project to provide a signed cycling route between Yarraman and Kingaroy to link the Brisbane Valley Rail trail (BVRT) to the Kilkivan to Kingaroy Rail Trail (KKRT)

Document Information

ECM ID2557036AuthorGeneral Manager – Corporate ServicesEndorsed
ByChief Executive OfficerDate4 December 2018

Précis

Endorsement of a project to provide a signed cycling route between Yarraman and Kingaroy to link the Brisbane Valley Rail trail (BVRT) to the Kilkivan to Kingaroy Rail Trail (KKRT)

Summary

Following an approach from the Heritage Nanango Community Fund Board to undertake a project to provide a signed cycling route between Yarraman and Kingaroy to link the Brisbane Valley Rail Trail (BVRT) to the Kilkivan to Kingaroy Rail Trail (KKRT), Council's consideration on endorsement for the project and proposed route is requested.

Officer's Recommendation

That Council endorse the Heritage Nanango Community Fund project to provide a signed cycling route between Yarraman and Kingaroy to link the Brisbane Valley Rail Trail (BVRT) to the Kilkivan to Kingaroy Rail Trail (KKRT) and that the proposed route be approved.

Financial and Resource Implications

Funding for this project is to be provided by the Heritage Nanango Community Fund.

Link to Corporate/Operational Plan

EC3 An active, safe and healthy community GO3 The South Burnett is a recognised tourism destination

Communication/Consultation (Internal/External)

- Heritage Nanango Community Fund Board members met with Council representatives to outline the proposal. (Chief Executive Officer, General Manager Infrastructure, Manager Infrastructure Planning, General Manager Corporate Services, Cr Frohloff).
- David Littleproud MP (Federal Member for Maranoa) has provided a letter of support to this project.
- Deb Frecklington MP (State Member for Nanango) has provided a letter of support to this project.

- Toowoomba Regional Council. (underway)
- Department of Transport & Main Roads. (underway)

Legal Implications (Statutory Basis, Legal Risks)

The route utilises the current road network - standard road rules remain applicable to patrons utilising the trail.

Policy/Local Law/Delegation Implications

Not applicable

Asset Management Implications

No asset management implications

Report

Council has received a request form the Heritage Nanango Community Fund (HNCF) Board to undertake a project to provide a signed route to link the Brisbane Valley Rail Trail (BVRT) to the Kilkivan to Kingaroy Rail Trail (KKRT).

HNCF seek to install signage between Yarraman and Kingaroy to link the two existing rail trails.

The idea is to utilise the old stock route between Yarraman and Nanango and use low traffic roads where possible between Nanango and Kingaroy.

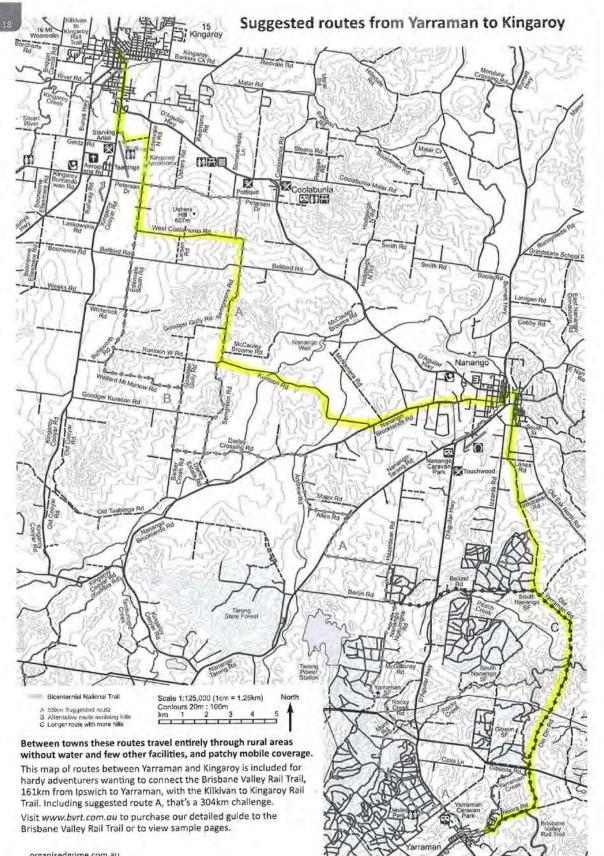
Signage would be installed below existing road/street signs. A standard design/template is to be utilised to ensure consistency.

Consultation with Toowoomba Regional Council is being undertaken in relation to the portion of the proposed route that passes through the Toowoomba Regional Council area. Consultation with the Department of Transport & Main Roads is also being undertaken in relation to any requirements the Department may have in relation to State controlled roads.

No track alterations or improvements to road surfaces are proposed at this stage merely signage to indicate a route to follow. Any future upgrades or improvements may incur capital or maintenance costs, however Council will need to consider and approve any level of investment in this area going forward.

A copy of the request and plan of the proposed route is attached.

Council's consideration on endorsement for the project and proposed route is requested.



organisedgrime.com.au

Heritage Nanango Community Funding Ltd.

PO Box 541,

Nanango , Qld 4615

05/09/18

South Burnett Regional Council,

Dear Mayor and Councillors,

My name is David Kenny and I am writing on behalf of the Board of Nanango HNCF.

We seek to bring your attention a matter that we feel needs urgent consideration.

Until now, the 2 cycling trails ,Brisbane Valley Rail Trail and the Kingaroy to Kilkivan Rail Trail have been successful, especially on weekends for many riders. H.N.C.F now seeks your support to install signage from Yarraman to Kingaroy to link both trails, and they are fully funded by HNCF.

KELEIVEB

2 4 SEP 2018

The increase in distance will mean more people holidaying for longer in the South Burnett.

The Benefits are obvious.

Firstly, the Nanango area lies between the two trails, and will benefit hugely from the linkage, in money spent in the area. The average cyclist spends \$ 80 to \$100 /day on accommodation ,food ,drink and general needs (reference : New Zealand Govt. Dept of Tourism 2016), and the flow on effect to hotels, cafes, restaurants, 8 and 8's , and supermarkets is obvious also .

The Second Benefit is that at no cost to any level of government, there is a good return on investment which will be ongoing into the future as it is fully funded by the HNCF. Ltd.

The options for the Future are exciting as well. The HNCF would be happy to promote the Publicity for the Rail Trails both in Australia and Internationally.

At present the majority of Cyclotourism trails are in Victoria and Tasmania. We feel with the creation of a Northern Rail Trail route, and its closer access to the Great Barrier Reef and Gold Coast, the Tourist potential would be enormous.

HNCF again would be happy to cover cost of advertising and the creation of an App that could be placed in the advertisements in national and international cycling and tourism magazines. The App links the adds to all service providers related to the Trail eg hotels, cafes etc.

MEETING	66	POM	CFO	V	GMC&ED	
	VIEW	6 Coffettes	MAYOR	V	GMF&IS	
	1			- 1	GMI	
ATTAC	IMENT	s >			GMP&E	

LG215.1830

.The Council may wish to be an active player in the future, by improving the Stock Route with a bit of minor road maintenance, and either by a grant or within their Budgetry process, create a small pedestrian (cyclist) bridge across Yarraman Creek on the Stock Route.

In the short term , we seek the support of the Council's Work Dept to provide advise and cooperation to the private contractors so the signage can be installed.

Yours Faithfully,

.

David Kenny Board Member HNCF Pty Ltd. Phone contact : 0457327342



DAVID LITTLEPROUD MP Federal Member For Maranoa

Nanango Heritage Community Fund c/- Mr David Kenny PO Box 16 NANANGO QLD 4615

By email: dlkenny@bigpond.net.au

Dear Mr Kenny,

I am writing in support of the Nanango Heritage Community Fund's (NHCF) endeavours to fund the cost of cycling signage between Yarraman and Kingaroy, linking the Brisbane Valley Rail Trail and the Kingaroy to Kilkivan Trail creating a 320km non-stop trail for cyclists and with that expand tourism opportunities in the area.

I understand the NHCF is advocating for this upgrade in cycling signage to increase tourism and economic activity across the region through connecting established routes and access points. I understand the NHCF is envisaging that the new cycling trail would create a "cyclotourism" destination, creating a proper cycling tourism holiday opportunity. Furthermore, this will enable them to compete with other major cycling tourism destinations across the country, including prominent locations in Victoria and Tasmania.

I support the NHCF in funding this project themselves through the Heritage Bank Nanango. I commend the NHCF in recognising the importance of this project and stepping up themselves to fund the Yarraman to Kingaroy trail. I understand they are asking South Burnett Regional Council to support their project by maintaining the upgrade once NHCF has completed the initial signage.

We know our region is vibrant and exciting and this project will help the South Burnett region to better engage with, attract and increase tourism in our region.

A recent Tourism Research Australia survey (2017) found domestic and international tourism spending has hit a record of \$121 billion dollars. This is great news for the Australian economy, workers and small business so I anticipate this project will help our region to grab a larger piece of this tourism action.

Tourism is driving our economy and will continue to into the future. It is creating and supporting jobs right across the country.

Whether it's enjoying the great outdoors or dining in one of our local café's in the South Burnett, there is something for everyone with a diverse range of local attractions and experiences. In addition, supporting our local hospitality industry and bringing new tourism activities to the region.

DALBY ELECTORATE OFFICE: PO Box 641, Ualby QLD 4405 P 07 4662 2715] WWW.DAVIDLITTLEPROUD.COM.AU

The record spending by Australian tourists is being driven by more people holidaying at home in Australia. Overnight trips by Australians have increased to a record 93.7 million, up five per cent, while nights reached a record 338 million, up four per cent (2017 data).

I strongly support and commend the Nanango Heritage Community Fund's advocacy and endeavours to deliver cycling signage for the Yarraman to Kingaroy trail and the opportunities it will bring to the region.

Yours sincerely,

THE HON DAVID LITTLEPROUD MP 28 August, 2018

DLP:hcr

Dep Freckington MP Member for Nanango

5 September 2018

To Whom it May Concern,

RE: Linking the Rail Trail between Kingaroy and Yarraman

I write in support of the **Heritage Nanango Community Fund** who are seeking to install signage to mark a cycling/hiking route connecting the Brisbane Valley Rail Trail and the Kingaroy-Kilkivan Rail Trail.

With the recent completion of the 161km Brisbane Valley Rail Trail (BVRT), starting at Wulkuraka, west of Ipswich, and running to Yarraman, interest in riding, hiking and horse riding on the BVRT has grown substantially. The same has occurred following the opening of the Kingaroy-Kilkivan Rail Trail, and the region is seeing an increased focus on tourism, generated by the Rail Trail and the opportunities it has to offer.

Unfortunately, there is no connecting rail trail between Yarraman and Kingaroy. The Heritage Nanango Community Fund (HNCF) is actively involved in community projects and has helped to improve services and infrastructure in the region. They have identified an opportunity to map and signpost a cycling route to connect the two trails, therefore offering visitors and locals the chance to ride from Kilkivan right through to Wulkuraka. This will allow the township of Nanango to also be a part of the economic boost the rail trail is achieving.

The HNCF will fully fund the cost of the signage. The section between Yarraman and Nanango will be marked along the current Stock Route linking the two towns. The second section, between Nanango and Kingaroy will be marked along quieter roads and tracks. This will fully connect the two Rail Trails and provide a continuity of flow and a cycling experience unmatched in Australia.

I would like to offer my support for this project and acknowledge the funding HNCF is offering to make the project a reality. If I can be of any further assistance, please do not hesitate to contact my office on 4190 7100.

Yours sincerely,

Manch

Deb Frecklington MP Member for Nanango



- 11. Portfolio Finance, ICT & Human Resources
- 11.1 Finance, ICT and Human Resources Portfolio Report

Document Information

ECM ID	2556121
Author	Cr Ros Heit
Date	7 December 2018

Précis

Finance, ICT and Human Resources Portfolio Report

Summary

Cr Heit presented her Finance, ICT and Human Resources Portfolio Report to Council.

Officer's Recommendation

That Cr Heit's Finance, ICT and Human Resources Portfolio Report to Council be received.

11.2 Finance (F)

Officer's Reports

11.2.1 F - 2556737 - Monthly Financial Statements

Document Information

ECM ID2556737AuthorActing Manager FinanceEndorsed
ByGeneral Manager FinanceDate4 December 2018

Précis

Monthly Financial Report as at 30 November 2018.

Summary

The following information provides a Council's position as at 30 November 2018.

Officer's Recommendation

That the Monthly Financial Report as at 30 November 2018 be received and noted.

Ratio	Description	Formula	SBRC's Target	Status Nov-18	-18. Comments
Cash Ratio	Number of months operating expenditure covered by total cash held	(Total Operating Expense	Target greater than or equal to 1 months	¥ 10.4	4
Operating Cash Ratio	Number of months operating expenditure oovered by working cash held	Cash Held – Restricted Cash (Total Operating Expense – Depreciation)/Number of Periods	Target greater than or equal to 1 months	6.1	
Current Ratio (Working Capital Ratio)	This measures the extent to which Council has liquid assets available to meet short term financial obligations	Current Assets Current Liabilities	Target between 2.0 & 4.0	X 4.32	Significant Current assets due to large amount of Trade and Other receivables (\$8,506,288). This is because first 6 month Rates. Levies and Charges are still waiting to be collected. This ratio will come back into range in later periods.
Funded Long Term Liabilities	Percentage of Restricted Cash and Long Term Liabilities backed by Cash	Cash Held Restricted Cash + Non – Current Borrowings	Target greater than or equal to 59%	%08	8
Debt Servicing Ratio	This indicates Council's ability to meet current debt instalments with recurrent revenue	Interest Expense + Loan Redemption Total Operating Revenue	Target less than or equal to 10%	3.5%	94
Cash Balance -\$M	Total Cash that Council held	Gash Held at Period End	Target greater than or equal to \$23M	42.37	12
Debt to Asset Ratio	To what exent our debt will be covered by total assets	Current and Non – Current Loans Total Assets	Target less than or equal to 10%	3.8%	36
Operating Performance Ratio	This ratio provides an indication of Council's cash flow capabilities	Net Cash from Operations + Interest Revenue and Expense Cash Operating Revenue + Interest Revenue	Target greater than or equal to 20%	34%	99
Interest Coverage Ratio	This ratio demonstrates the extent which operating revenues are being used to meet the financing charges	Net Interest Expense on Debt Service Total Operating Revenue	Target between 0% and 5%	2.4%	ŝ

Key Performance Indicators - Monthly Reporting

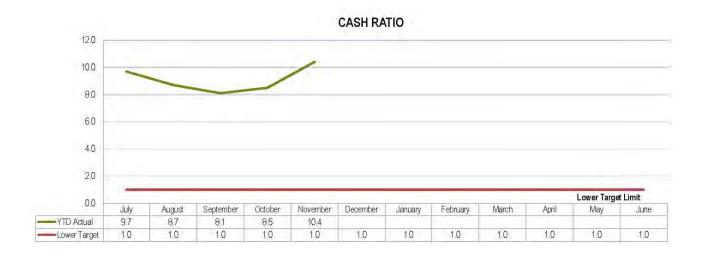
Statement of Comprehensive Income as at 30 November 2018

42% of Year Complete

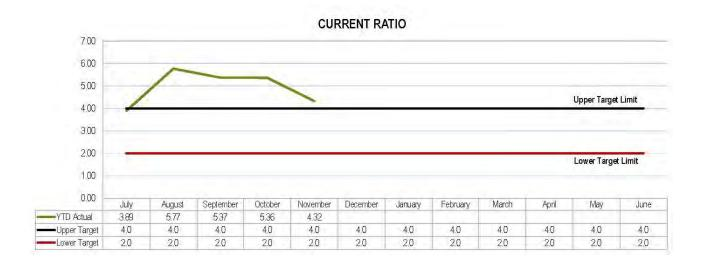
	2018/19	Original Budget	Amended Budget
	\$	\$	\$
Income			
Revenue			
Recurrent Revenue			
Rates, Levies and Charges	23,804,603	47,493,748	47,493,748
Fees and Charges	2,071,315	3,790,662	3,816,162
Rental Income	156,914	473,693	473,693
Interest Received	410,321	1,005,453	1,005,453
Sales Revenue	1,537,513	3,474,362	3,474,362
Other Income	351,582	417,562	421,062
Grants, Subsidies, Contributions and Donations	3,130,646	7,412,560	7,483,466
	31,462,893	64,068,040	64,167,946
Capital Grants, Subsidies, Contributions and Donations	846,617	6,544,702	5,229,181
Capital Revenue	445,532	455,100	455,100
Total Revenue	32,755,042	71,067,842	69,852,227
Total Income	32,755,042	71,067,842	69,852,227
Expenses			
Recurrent Expenses			
Employee Benefits	9,622,266	23,530,179	23,500,175
Materials and Services	9,934,166	21,685,237	21,773,076
Finance Costs	813,501	2,150,197	2,316,560
Depreciation and Amortisation	6,490,828	15,577,986	15,577,986
	26,860,761	62,943,599	63,167,797
Total Expense	26,860,761	62,943,599	63,167,797
Net Result	5,894,282	8,124,243	6,684,430

Statement of Financial Position as at 30 November 2018

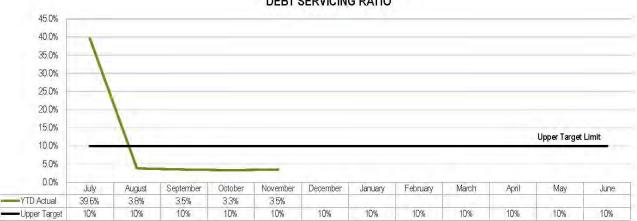
	2018/19 \$	Original Budget \$	Amemded Budget \$
Current Assets	- Total Street		
Cash and Cash Equivalents	42,372,387	43,021,415	38,778,616
Trade and Other Receivables	8,506,228	4,858,960	4,837,187
Inventories	1,017,985	1,164,711	1,164,711
Investments			
Total Current Assets	51,896,601	49,045,087	44,780,514
Non-Current Assets	1.000		
Trade and Other Receivables	1,896,757	1,999,654	1,999,654
Property, Plant and Equipment	939,816,214	946,617,628	943,755,414
Intangible Assets	8,720,694	8,678,362	8,678,362
Total Non-Current Assets	950,433,665	957,295,644	954,433,430
TOTAL ASSETS	1,002,330,266	1,006,340,731	999,213,944
Current Liabilities	10000		
Trade and Other Payables	4,294,678	3,427,717	3,427,975
Borrowings	2,623,849	3,234,879	2,758,080
Provisions	3,318,194	3,582,934	3,582,934
Unearned Revenue	1,777,273		
Total Current Liabilities	12,013,994	10,245,529	9,768,989
Non-Current Liabilities	Provide State		
Borrowings	35,732,440	41,029,888	33,978,660
Provisions	13,498,085	13,700,835	13,700,835
Unearned Revenue	1,936,896		1,840,794
Total Non-Current Liabilities	51,167,420	104,251,012	49,520,289
TOTAL LIABILITIES	63,181,414	64,976,253	59,289,278
NET COMMUNITY ASSETS	939,148,852	941,364,479	939,924,666
Community Equity	- 256 AV	the second second	
Retained Surplus/(Deficiency)	431,374,473	433,691,086	432,251,273
Asset Revaluation Surplus	507,774,104	507,673,393	507,673,393
TOTAL COMMUNITY EQUITY	939,148,577	941,364,479	939,924,666
	And a second sec		

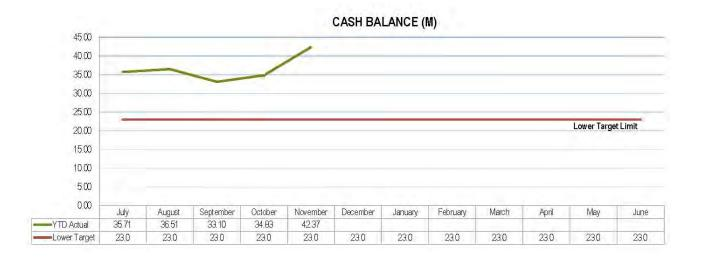




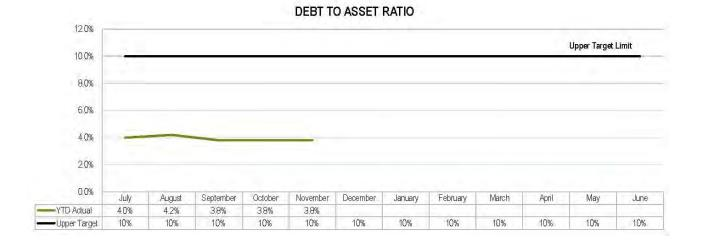




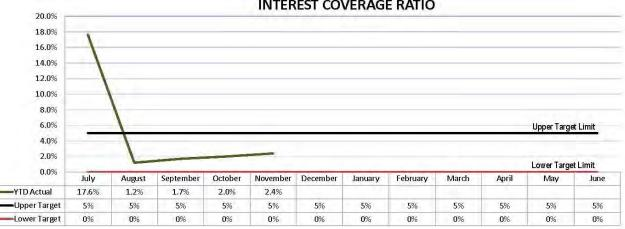




DEBT SERVICING RATIO







INTEREST COVERAGE RATIO

Financial and Resource Implications

Tracking actual revenue and expenditure compared to budget as adopted at the Council meeting held on 25 June 2018.

Link to Corporate/Operational Plan

EXC1 *Effective financial management*: Ensure Council's financial management planning is based on realistic, sustainable, equitable policies and practices.

Communication/Consultation (Internal/External)

Monitored by budget managers.

Legal Implications (Statutory Basis, Legal Risks)

Monthly financial report prepared in accordance with Section 204 of the *Local Government Regulation 2012*.

Policy/Local Law/Delegation Implications

Budget prepared taking into account the Revenue Policy, Debt Policy and Investment Policy actual result is compared to budget.

Asset Management Implications

Depreciation levels adopted with budget with assets in all asset classes maintained to appropriate standards and service levels.

12. Consideration of Notices of Motion

No Report.

- 13. Information Section (IS)
- 13.1 IS 2552115 List of Correspondence Pending Completion of Assessment Report

Document Information

ECM ID 2552115

Author Executive Assistant

Endorsed By Chief Executive Officer

Date 4 December 2018

Précis

List of Correspondence Pending Completion of Assessment Report

Summary

Reports pending completion of assessment

Officer's Recommendation

That the List of Correspondence Pending Completion of Assessment Report be received.

Report

2550753 - Material Change of Use Development Application for proposed Medical Centre & Office at 113-117 Lamb Street Murgon - Lot 1 SP301859

2553060 - Material change of use application for Alkaloids Processing Plant (Staged) at Oil Seed Road & Postles Road Memerambi - Lot 100 SP285938 - MCU18/0020

2553809 - Forwarding Development Application - Operational Work - Crumpton Holdings Pty Ltd - Crumpton's Peanut Processing Plant at 11155 Bunya Highway Kingaroy - Lot 18 SP186414 - ROLC2017/0005 - OPW18/0015

13.2 IS - 2557103 - Delegated Authority Report

Document Information

ECM ID 2557103

Author Executive Services

Date 4 December 2018

Précis

Reports signed by the Chief Executive Officer under Delegated Authority

Summary

This report comprises a listing of any reports that have been approved by Delegated Authority.

Officer's Recommendation

That the Delegated Authority Report be received.

ReportECM ID	DESCRIPTION AND LOCATION	APPROVAL DATE
2517102	Reconfiguration of a Lot Application Staged (Boundary Realignment, Easement Realignment & Subdivision) at Boat Mountain Road & Levers Road Tablelands - Lots 1 RP229998 & 2 RP848466 - RAL18/0014	
2528293	Reconfiguration of a Lot application - 2 Lots into 3 Lots at Braithwaites Road Murgon - Lot 4 SP175184 & 6 SP207668 - RAL18/0017	28 November 2018
2539980	Reconfiguration of a Lot application - Boundary Realignment at Old Wondai Road Charlestown - Lots 10 FY2640 Lot 11 FY767 & Lots 176-181 FY714 - RAL18/0021	19 November 2018
2543232	Operational works application for Earthworks for Stormwater, pavement and carpark at proposed Bunnings site at 2 & 30 Walter Road Kingaroy - Lots 27 & 28 SP233460 - OPW18/0014	29 November 2018
2545688	Reconfiguration of a Lot application - 3 Lots into 3 Lots at 7-9 Gipps Street Coolabunia - Lot 18 & 19 RP15177 & Lot 224 FY2121 - RAL18/0028	19 November 2018
2551637	Requesting Negotiated Decision Notice - Conditions RAL3, RAL4 & RAL5 - Boundary Realignment - Reconfiguration of a Lot at 225 Beils Road and Woodalls Road Inverlaw - Lot 120 FY330 & 118 FY449 - RAL18/0019	29 November 2018

13.3 IS - 2556644 - Monthly Capital Works Report

Document Information

ECM ID	2556644
Author	General Manager Finance
Date	4 December 2018

Précis

Report of the Capital Works of South Burnett Regional Council as at 30 November 2018.

Summary

The following information provides a snapshot of Council's Capital Works as at 30 November 2018.

Officer's Recommendation

That the South Burnett Regional Council's Monthly Capital Works Report as at 30 November 2018 be received.

2018/2019 Capex Report for Council as at 30 November 2018

Project Code	2018/2019 Adopted Budget	2017/2018 Budget Carryover	First Quarter Budget Adjustments	Total Available Budget	2018/2019 Commitments	2018/2019 Actual Expenditure	2018/2019 Actual Expenditure & Commitments
uildings & Other Structure	S						Communication
Admin Office - Nanan	200,000.00	777,645.00	650,000.00	1,627,645.00	-	202,584.93	202,584.93
Admin Office - Wonda	10,000.00		2	10,000.00	745		-
Cemeteries - Kingaro	10.000.00	4,413.00		14,413.00	1,440.00	2,131.81	3,571.81
Cerneteries - Nanango				And Shirts of State	1,440.00	2,151.01	
Cemeteries - Wondai	10,000.00	14 A		10,000.00		- 1	940)
Cemeteries - Murgon	10,000.00	51-1-1-1-1-1-1-1-1-1-1-1-1-1-1-1-1-1-1-		10,000.00			- - - 7
Depot - Nanango	10,000.00	•	, 90	10,000.00	÷	\$\$=	- - -
Hall - Blackbutt Mem	-	30,000.00	÷	30,000.00	40	÷	
	<u> </u>		\mathcal{D}	- C.D.		1,100.00	1,100.00
Museum - Nanango Rin	10,000.00	305,000.00	÷.	315,000.00	1. C. C.	140,000.00	140,000.00
Parks & Gardens	455,000.00	-7		455,000.00	8,046.34	3,044.56	11,090.90
Priv Hospital - Buil		170,515.00		170,515.00	2,520.00	41,088.50	43,608.50
Saleyards - Coolabun	-						
Swimming Pool - King	40. 		9 0	الوق المالية. المرقب المالية	3,455.91	10 A	3,455.91
Swimming Pool - Nana	1,500,000.00	200,000.00	· · · ·	1,700,000.00	24	86.23	86.23
Tourism - Yallakool	65,000.00	1.00	5	65,000.00			7.4.9
	-	3 - 7	•0		445.45	246.66	692.11
Tourism - Lake Boon		3,202.00	-	3,202.00	14.	215.00	215.00
Public Conveniences	-	94,327.00		94,327.00		44,895.75	44,895.75
W4Q - Round 1							1.11
W4Q - Round 2			÷		29,510.91	4,349.93	33,860.84
Parks - Kingaroy		495,490.00		495,490.00	43,424.90	145,079.13	188,504.03
Parks - Murgon		÷.	÷	÷.	÷-	172.55	172.55
General		16,497.00	÷.	16,497.00		26,500.00	26,500.00
General	217,511.00	8.	-	217,511.00	÷0	3,318.18	3,318.18
	2,497,511.00	2,097,089.00	650,000.00	5,244,600.00	88,843.51	614,813.23	703,656.74
ntangibles Business System							
	280,000.00	588,162.00	÷0.	868,162.00	154,616.37	179,089.21	333,705.58
Plant & Equipment	280,000.00	588,162.00	÷	868,162.00	154,616.37	179,089.21	333,705.58
Admin Office - Kinga	20,000.00			20,000.00	_	600 40	622.40
Info Serv - ICT			*			623.10	623.10
Plant & Fleet Manage	307,000.00	82,838.00		389,838.00	107,804.71	193,936.74	301,741.45
	2,413,000.00	296,574.00		2,709,574.00	407,192.07	302,627.07	709,819.14
oads	2,740,000.00	379,412.00	8	3,119,412.00	514,996.78	497,186.91	1,012,183.69
W4Q - Round 2	430,000.00	1,642,407.00	- 430,000.00	1,642,407.00	147,600.00	329,648.82	477,248.82
Bridges		- Sector		1.824			
Rural Drainage		717,882.00		717,882.00	90.91	99,802.92	99,893.83
and the second se	334,262.00		170,000.00	504,262.00	142.73	5,463.52	5,606.25

2018/2019 Capex Report for Council

Page 1 | 2

SOUTH BURNETT REGIONAL COUNCIL GENERAL MEETING – AGENDA - WEDNESDAY 12 DECEMBER 2018

Project Code	2018/2019 Adopted Budget	2017/2018 Budget Carryover	First Quarter Budget Adjustments	Total Available Budget	2018/2019 Commitments	2018/2019 Actual Expenditure	2018/2019 Actual Expenditure & Commitments
Pavement Rehab	4,784,501.00	32,215.00	- 650,000.00	4,166,716.00	496,740.85	1,390,963.92	1,887,704.77
Footpaths & Cycleway		7,485.00	260,000.00	267,485.00		3,398.92	3,398.92
Reseals		1,100,00	200,000.00	201,105.00		0,000,02	5,000,02
A	3,000,000.00	64,270.00	÷	3,064,270.00	35,789.32	161,361.89	197,151.21
Town Development	4,263,000.00	535,852.00	- 3,862,227.00	936,625.00	205,589.72	41,147.90	246,737.62
TIDS - LRRS Projects	555,000.00	93,547.00	÷ -	648,547.00	10,242.60	500,482.68	510,725.28
Roads to Recovery							
General		87,376.00		87,376.00		375,895.50	375,895.50
	<u> </u>	4,960.00	•	4,960.00			÷.,
Water Services	13,366,763.00	3,185,994.00	- 4,512,227.00	12,040,530.00	896, 196. 13	2,908,166.07	3,804,362.20
Water - Blackbutt	09 050 05	66 040 00		164 000 05	42 205 54	44 676 96	24 074 26
Water - Kingaroy	98,950.95	66,049.00		164,999.95	12,395.51	11,675.85	24,071.36
Water - Kumbia	1,815,412.39	3,258,209.00	Ŷ.	5,073,621.39	164,754.37	478,943.26	643,697.63
Water - Murgon		190,970.00	Ŷ.	190,970.00	7,809.50	7,259.76	15,069.26
	93,000.00	÷	÷	93,000.00	-	115,484.49	115,484.49
Water - Nanango	248,907.66	141,094.00		390,001.66	45,038.26	126,381.89	171,420.15
Water - Proston	170,000.00	42,265.00	- ÷	212,265.00	545.45	49,397.17	49,942.62
Rural Water - Prosto		100,000.00		100,000.00			- • -
Water - Wondai	-	222,642.00	÷	222,642.00		4,350.82	4,350.82
Water - Wooroolin	2	100,000.00		100,000.00	-	1,000,02	
		1. A		2.2	and a state of the		
Wastewater Services	2,426,271.00	4,121,229.00	6.	6,547,500.00	230,543.09	793,493.24	1,024,036.33
Water - Kingaroy	47,500.00			47,500.00	2,650.00	1,886.87	4,536.87
Wastewater - Blackbu	86,720.62	253,279.00	÷	339,999.62			
Wastewater - Kingaro	629,122.33	273,696.00		902,818.33		11,283.06	11,283.06
Wastewater - Murgon	137,343.02	833,495.00		970,838.02		15,800.11	15,800.11
Wastewater - Nanango							
Wastewater - Wondai	195,344.03	611,656.00	. k	807,000.03			*
		1,000,607.00		1,000,607.00		908.59	908.59
Waste	1,096,030.00	2,972,733.00	•	4,068,763.00	2,650.00	29,878.63	32,528.63
Waste Management - R	226,025.00	322,318.00		548,343.00			
	226,025.00	322,318.00		548,343.00		- 2.	-72

- ins at 30 November 2018 -

13.4 IS - 2556658 - Road Maintenance Expenditure Report

Document Information

ECM ID 2556658

Author General Manager Finance

Date 4 December 2018

Précis

Report of the Road Maintenance Expenditure of South Burnett Regional Council as at 30 November 2018.

Summary

The following information provides a snapshot of Council's Road Maintenance Expenditure Report as at 30 November 2018.

Officer's Recommendation

That the South Burnett Regional Council's Road Maintenance Expenditure Report as at 30 November 2018 be received.

Road Maintenance Expenditure Report as at 30 November 2018

Task Task Description	Project Code	Project Description		3 Miccollon	YTD Actuals	YTD Commitments	ACTUALS
set Number: 0022459 - Aberdeen Avenue P.028601 Aberdeen Avenue street sweeping	005467	Maintenance 2018/19			473.85		473.8
acoust mulder reade sheet sheeping	000107		Subtotal		473.85		473.8
sset Number: 0022476 - Aerodrome Road		and the second			1.2.2		
P.029422 Aerodrome Road Supervision	005467	Maintenance 2018/19	Subtotal	1	0.00		
sset Number: 0032774 - Albert Street			Suciolai				
P.028612 Albert St K'Roy Signage	005467	Maintenance 2018/19		4	534.23		534.2
P.029260 Albert street premix patching	005467	Maintenance 2018/19	Sugar.	3	1.364.02		1.364.0
set Number: 0022486 - Alcocks Road			Subtotal		1,898.25	~	1,898.2
P.029169 Alcocks Rd - Medium Grade	005467	Maintenance 2018/19		1	6.013.25		6,013.3
			Subtotal		6,013.25		6,013.2
set Number: 0000145 - Alexander and Lawson Ro	and the second second				table -		
9.029647 Alexander & Lawson Rd Medium Grade	005467	Maintenance 2018/19	Subtotal	1	2,614.85	100	2,614.8
set Number: 0032880 - Alford Street			Subiotal		2,014.00		2,014.0
0.028898 Alford st premix patching	005467	Maintenance 2018/19		1	1.632.04		1,632.
028996 Alford st roundabout giveway sign repair	005467	Maintenance 2018/19		1	818.55		818.
029096 Alford st repair kerb	005467	Maintenance 2018/19		1	840.65	~	840.
029240 Alford Street Drainage	005467	Maintenance 2018/19		1	873.97	16	873.
P.029258 Alford Street premix patching	005467	Maintenance 2018/19		1	803.16	-	803.
P.029321 Alford st footpath repairs	005467	Maintenance 2018/19		1	282.18	1.8	282.1
2.029926 Alford Street - Clean out open drains	005467	Maintenance 2018/19	22.44	1	4,928.11	181.82	5,109.
set Number: 0015296 - ALFORD STREET CARPA	PK.		Subtotal		10,178.66	181.82	10,360.4
2.028834 Alford st carpark premix patching	005467	Maintenance 2018/19			3,436.28		3,436.
.020034 Anora st carpark premix paterning	003407	Maintenance 2010/13	Subtotal		3,435.28	-	3,436.
set Number: 0033010 - Alford Street East							
029084 Alford st pavement repair	005467	Maintenance 2018/19		1	23,177.61	1.8	23,177.
030043 Alford st pipe seperation	005467	Maintenance 2018/19			225.74		225.
and the second second second second			Subtotal		23,403.35		23,403.
set Number: 0033047 - Alice Street	007107	M-1-1-1			240.44		240
2.028981 Alice st premix patching	005467	Maintenance 2018/19	Subtotal	,	716.11		716.
set Number: 0022533 - Allen Road			Subtotal		/10.11		/10.
2029604 Allen Rd - Replace name blade	005467	Maintenance 2018/19		1	103.00		103.
steriet function and and periods		Number and a later	Subtotal		103.00	•	103.
set Number: 0022555 - Althause Road							
029680 Allhause Rd - Tree removal	005467	Maintenance 2018/19		1	137.13		137.
			Subtotal		137.13	•	137.
set Number: 0022562 - Anderson Road	Sec. en	A State of the second					141
P.029920 Anderson Road- Remove Trees/Saplings	005467	Maintenance 2018/19		1	481,81		481,
set Number: 0022569 - Andrews Road			Subtotal		481.81		481.
0.029605 Andrews Rd - Replace name blade	005467	Maintenance 2018/19			267.18		267.
029612 Andrews Road - Jet patch	005467	Maintenance 2018/19		1	1.323,48		1,323.4
and the second second second			Subtotal		1,590.66		1,590.0
set Number: 0038020 - Appin Street East							
2.029008 Appin st East stop sign	005467	Maintenance 2018/19		1	180.04		180.
			Subtotal		180.04		180.
set Number: 0038033 - Appin Street West	005467	Maintenance 2018/19			34.20		24
028826 Appin st west - Jel patch	005467	Maintenance 2010/13	Subtotal		34.20		34.
set Number: 0033076 - Armstrong Street			Contorn				
028792 Armstrong St - Replace Give Way sign	005467	Maintenance 2018/19		1	382.66	-	382.
			Subtotal		382.66		382.
set Number: 0033086 - Arthur Street							
028570 Arthur Street drainage	005467	Maintenance 2018/19	14147	1	588.31	- Y	588.
not Number: 0020115 College Change			Subtotal		588.31	11	588.3
set Number: 0039111 - Bailey Street 029516 Bailey Street - Repair Edge Drop Off	005467	Maintenance 2018/19			1,140.89	2	1,140,
1020010 Dalley Street - Kehall Edge Drop Off	000407	Mainenance 2010/19	Subtotal		1.140.89		1,140.
set Number: 0022634 - Ballin Road			Concession.				
.028536 Ballin Rd - Hp defects	005467	Maintenance 2018/19		1	1,054.53		1.054.
			Subtotal		1,054.53		1,054.
set Number: 0033175 - Barbara Street	1000	CT4THO 13 41.414					
028830 Barbara st kerb repair	005467	Maintenance 2018/19		1	2,461.89		2,461.
set Number: 0022664 - Barrons Road			Subtotal		2,461.89	× .	2,461.
.028458 Barrons Rd - Medium Grade	005467	Maintenance 2018/19			22,607,91		22.607.
.029123 Barrons Rd - Gravel supply & delivery	005467	Maintenance 2018/19		1	14.073.96		14.073.
and the second second second second	0.02	1. The second	Subtotal		36,681.87	14	36,681.
set Number: 0022675 - Barsbys Road							
.029290 Barsby's rd tree removal	005467	Maintenance 2018/19			237.61		237.
029365 Barsbys Road Storm 11/10	005467	Maintenance 2018/19		1	0.00	÷	14
029423 Barsbys Road Supervision	005467	Maintenance 2018/19	Section 1	1	0.00		
not Number: 0020121 - Causes Church			Subtotal		237.61	÷	237.
set Number: 0039121 - Baynes Street 2.028682 Baynes street jelpatching	005467	Maintenance 2018/19		4	2.188.48		2,188.
2.028682 Baynes street jetpatching 2.029015 Baynes st giveway sign	005467	Maintenance 2018/19 Maintenance 2018/19		0	2,188.48		2,188.4
P.029013 Baynes st giveway sign P.029022 Baynes st premix patching	005467	Maintenance 2018/19 Maintenance 2018/19			1.262.16		1.262.
service and the at big time baround		Commentance as for 13	Subtotal		3,604.44		3,604.4

Task Task Description	Code	Project Description		%Allocation	YTD Actuals	Commitments	ACTUALS
sset Number: 0022725 - Beitzel Road	Mente	NO SULCIDE		-	102300		Vite
P.028518 Beitzel Rd - HP defects	005467	Maintenance 2018/19		1	4.386.82		4,386.
P.028825 Belizel Road Boom Mowing	005467	Maintenance 2018/19	Sec. 1	d.	2.375.22		2.375.
and Numbers 2000204 Dates Dates			Subtotal		6,762.04		6,762.
sset Number: 0022734 - Belair Drive	005467	Maintenance 2018/19		1	6,710.03		6.710.
P.029034 Belair drv premix patching	005467	Maintenance 2018/19	Subtotal		6,710.03		6,710.
sset Number: 0022744 - Bellbird Road			JUDIDIA		0,7 10.03		0,710.
P.029367 Bellbird Road storm 11/10	005467	Maintenance 2018/19		1	0.00	10 m - 12 m	
P.029424 Beilbird Road Supervision	005467	Maintenance 2018/19		1	0.00		
			Subtotal			1.4	
sset Number: 0022814 - Bells Road							
P.028933 Bells Road HP repairs	005467	Maintenance 2018/19		1_	1.343.24		1,343
			Subtotal		1,343.24		1,343
set Number: 0022817 - Benair Road	States a				No. 140-9-14		
P.028541 Benair Rd - Medium Grade	005467	Maintenance 2018/19		1	24.849.84		24,849
P 028543 Benair Rd - Gravel Supply & Delivery	005467	Maintenance 2018/19		1	14.917.63		14,917
P.028655 Benair Road Tree Mulching	005467	Maintenance 2018/19		1_	278.51		278
sset Number: 0022887 - Berlin Road			Subtotal		40,045.98	· 2	40,045
P.028813 Berlins Road Boom Mowing	005467	Maintenance 2018/19			1,686.47	1 C - 1 C - 1	1,686
020013 Denins Road Doom Mowing	005467	Maintenance 2010/19	Subtotal		1,686.47	-	1,686
set Number: 0022914 - Beutels Road			autotai		1,000.47		1,000
P.029122 Beutels Rd - Heavy Grade	005467	Maintenance 2018/19		1	28,162.39	1	28,162
P.029302 Beutels Rd - Gravel Supply & Delivery	005467	Maintenance 2018/19			14,619,11		14,619
ozooz Demais (d - Graver Supply & Demery	000407	Manifeliance 2010/10	Subtotal		42,781.50		42,781
set Number: 0022971 - Birt Road			Subtotal		42,701.50		44,101
P.029089 Birt rd premix patching	005457	Maintenance 2018/19		1	852.71		852
Socooo birrio prenix patering	000407		Subtotal	-	852.71		852
set Number: 0022998 - Bishops Road			Juntotai		002.111		
P.029343 Bishops rd signage road ends	005467	Maintenance 2018/19		1	96.80		96
interes planepa la signage road entas	000101	Internation to for to	Subtotal		96.80		96
set Number: 0023011 - Blackbutt Crows Nest Road	1		Purioun		00.00	2	
P.028511 Blackbult Crowsnest polhole repairs	005467	Maintenance 2018/19			449.69		449
P.029572 Blackbult Crows Nest rd- jet patch	005467	Maintenance 2018/19		1	4.666.57		4,666
income proving state there is for baran			Subtotal		5.116.26		5,116
set Number: 0038114 - Blackbutt Street							
P.028985 Blackbutt st B/Butt- Jet patch	005467	Maintenance 2018/19		1	1,447.50		1.447
Contraction and an and an a second second	2-2.11		Subtotal		1,447.50		1,447
set Number: 0039156 - Blake Street					(Accessed)		-
P.028903 Blake Street - Repair trip hazard	005467	Maintenance 2018/19		1	4,089,84		4,089
		A BOARD CONTRACTOR	Subtotal		4,089.84		4,089
sset Number: 0023050 - Boardman Road							
P.029368 Boardman Road Storm 11/10	005467	Maintenance 2018/19		1	0.00		
P.029425 Boardman Road Supervision	005467	Maintenance 2018/19		1	0.00		
			Subtotal	1. 7			
set Number: 0023053 - Boat Mountain Road							
P.028624 Boat Mountain jetpatching	005467	Maintenance 2018/19		1	1,656.88	1.1	1.656
			Subtotal		1,656.88	· · ·	1,656
sset Number: 0023142 - Bonds Road		and the second		100	and the second		
P.028664 Bonds road tree removal	005467	Maintenance 2018/19		1_	1,123.64		1,123
the second s			Subtotal		1,123.64	•	1,123
set Number: 0023251 - Boole Road	Suffrage .	in the second second			1.000.001		1263
P.028540 Boole Road - HP Defects	005467	Maintenance 2018/19		1	4,255,74	S	4,255
P.028748 Booie Road, Potholes in Shoulders	005467	Maintenance 2018/19		1	2,370.07		2,370
029189 Boole Rd- Pre-mix various location	005467	Maintenance 2018/19		(t)	2,960.29		2,960
2.029306 Boole Road - Tree removal	005467	Maintenance 2018/19			2,191.24		2,191
0.029314 Boole Road Call out	005467	Maintenance 2018/19			142.21		142
P.029344 Boole rd signgae	005467	Maintenance 2018/19 Maintenance 2018/19		1	140.58	2	140
P.029369 Boole Road storm 11/10	005467	Maintenance 2018/19 Maintenance 2018/19			0.00		
P.029427 Boole Road Supervision	005457	Maintenance 2018/19 Maintenance 2018/19			0.00	11-12-	557
2.029608 Booie Road - Jet patch	005467	Maintenance 2018/19	Subtotal	1	557.70		557
set Number: 0023330 - Boonenne Ellesmere Road			Subtotal		12,017.83		12,617
		Maintenance 2018/19			0.00		10 C. C. C.
2.029370 Boonenne Ellesmere Rd storm 11/10 2.029429 Boonenne Ellesmere Rd Supervision	005467 005467	Maintenance 2018/19 Maintenance 2018/19		4	0.00	10 C	
.029429 Doonerine cliesinere Ru Supervision	000487	mannenance 2016/19	Subtotal		0.00		
set Number: 0023427 - Bowman Road			sautotai				
2.029058 Bowmans Road - Jet patch	005467	Maintenance 2018/19			3,004.21		3,004
and a setting it and a set ballet	Sandar.		Subtotal		3,004.21		3,004
set Number: 0023468 - Bradleys Road					and a state of		210.04
0.029974 Bradleys rd premix patching	005467	Maintenance 2018/19			5.033.46		5,033
	-1-1-1-1-1-1-1-1-1-1-1-1-1-1-1-1-1-1-1		Subtotal		5,033.46		5,033
			and the second		0.014112		247.63
set Number: 0023524 - Brights Road	005467	Maintenance 2018/19		1	292.41		292
			Subtotal		292.41		292
			a contraction				
P.029911 Callout Brights rd				1	75.20		75
9.029911 Callout Brights rd	005467	Maintenance 2018/19					75
9.029911 Callout Brights rd	005467	Maintenance 2018/19	Subtotal		75.20		
9.029911 Callout Brights rd I <mark>set Number: 0038123 - Brisbane Street</mark> 9.029009 Brisbane st giveway sign	005467	Maintenance 2018/19	Subtotal		75.20		
9.029911 Callout Brights rd I set Number: 0038123 - Brisbane Street 9.029009 Brisbane st giveway sign I set Number: 0023536 - Broad Creek Road		Maintenance 2018/19 Maintenance 2018/19	Subtotal	1	492.59		492
9.029911 Callout Brights rd I set Number: 0038123 - Brisbane Street 9.029009 Brisbane st giveway sign I set Number: 0023536 - Broad Creek Road			Subtotal Subtotal	1_			
9.029911 Callout Brights rd set Number: 0038123 - Brisbane Street 9.029009 Brisbane st giveway sign set Number: 0023536 - Broad Creek Road 9.029172 Broad Creek Rd - HP potholes and washou				1_	492.59		
sset Number: 0023524 - Brights Road P.029911 Calout Brights rd sset Number: 0038123 - Brisbane Street P.029009 Brisbane st giveway sign sset Number: 0023536 - Broad Creek Road P.029172 Broad Creek Rd - HP potholes and washou sset Number: 0038174 - Brooklands Peron Road P.028731 Brooklands Peron Rd - Heavy Grade				1_ 1	492.59		492 492 8,966
2.029911 Callout Brights rd set Number: 0038123 - Brisbane Street 2.029009 Brisbane st giveway sign set Number: 0023536 - Broad Creek Road 2.029172 Broad Creek Rd - HP potholes and washou set Number: 0038174 - Brooklands Peron Road	005467	Maintenance 2018/19		1 1 1	492.59 492.59		492

Road Maintenance Expenditure Report

as at 30 November 2016

Page 2117

Task Task Description	Project Code	Project Description		%Allocation		D Actuals C	ommitments	ACTUALS
sset Number: 0023617 - Brooklands Pimpimbudge P.029286 Brooklands pimpinbudgee- Jet Patch	ee Road 005467	Maintenance 2018/19			4	6.391.05	10	6,391.0
	000407	Maintenance 2010/19	Subtotal		<u> </u>	6,391.05		6,391.0
sset Number: 0038176 - Brown Street	005467					000.40		600 A
P.028657 Brown St Nanango Signage	005467	Maintenance 2018/19	Subtotal		-	602.13 602.13		602.1
sset Number: 0023669 - Buckland Road								
P.028591 Buckland RD Scoured drain	005467	Maintenance 2018/19	Subtotal		1	9,767.42		9,767.4
sset Number: 0023673 - Bullcamp Road			SUDIOLAI			3,101.42		9110114
P.028589 Bullcamp Road - HP Defects	005467	Maintenance 2018/19			1	8,698.65	A.	8,698,6
P.028937 Bullcamp rd Heavy Grade	005467	Maintenance 2018/19			1	7,340.61	- A	7,340.6
P.028938 Bullcamp rd - Heavy Grade 6.8-7.9 P.028939 Bullcamp rd - Resheet 5.5-6.3	005467	Maintenance 2018/19 Maintenance 2018/19			1	17.695.20 4.109.86	2,021.99	17,695.2
P.028939 Buicamp rd - Resheet 6.8-7.9	005467	Maintenance 2018/19			1	4,109.06	2,021.99	21,352.5
P.028941 Bullcamp Road heavy grade	005467	Maintenance 2018/19			a	3,136.30		3,136.3
			Subtotal		1	62,333.19	2,021.99	64,355.1
sset Number: 0023697 - Bullcamp Runnymede Ro P.029135 Bullcamp Runnymede Rd - Grading	005467	Maintenance 2018/19				6.952.65		6,952.6
- 323135 Builtamp Runnymede Ru - Grading	003467	Maintenance 2010/13	Subtotal		-	6,952.65		6,952.6
sset Number: 0023700 - Bunya Avenue			1					
P.029033 Bunya Ave - Install Guideposts	005467	Maintenance 2018/19	Carton Sec.		1	1,780.23		1,780.2
and Musch and GREATER Provide Man			Subtotal			1,780.23	1	1,780.3
sset Number: 0023711 - Bunya Way P.026512 BUNYA WAY BLACKBUTT Repair sign d	an 005467	Maintenance 2018/19			1	116.79		116.3
South and beneficial interesting aging	an 000407	Manifeliance 2010/13	Subtotal		·	116.79		116.
sset Number: 0038200 - Burnett Street								
P.028750 Burnett Street, Damaged Guide Posts	005467	Maintenance 2018/19			1	98.14		98,
P.029662 Burnell Street Edge drop off repairs	005467	Maintenance 2018/19 Maintenance 2018/19			1	1,729.46	-	1,729.
P.029664 Burnell Street Drainage	005467	Maintenance 2010/19	Subtotal		<u> </u>	991.17 2.818.77		2,818.
set Number: 0039175 - Euros Road			Cuptotal			2,010.11		
P.029178 Burns Rd - Rural Addressing	005467	Maintenance 2018/19			1	99.71		99.
			Subtotal			99.71	~	99.
set Number: 0023843 - Burtons Road P.028559 Burtons Rd	005467	Maintenance 2018/19				2.668.37		2,668.
P.029373 Burlons Road Storm 11/10	005467	Maintenance 2018/19			÷ .	0.00	- C	2,000.
P.029430 Burtons Road Supervision	005467	Maintenance 2018/19			1	0.00		
			Subtotal		1	2,668.37		2,668.
set Number: 0023881 - Bushnells Road	100100	amont of annual			21			2.4
P.029710 Bushnells Road - Pre-mix	005467	Maintenance 2018/19	Subtotal		1	505.25 505.25		505.
set Number: 0023895 - Buttsworth Road			Jupitital			303.23		203.
P.028627 Bullsworth Rd - HP defects	005467	Maintenance 2018/19			1	803.52	4	803.
P.029602 Bullsworth Rd - Gravel supply & delivery	005467	Maintenance 2018/19			1	1,784.84		1,784.8
P.029624 Buttsworth Rd - Heavy Grade	005467	Maintenance 2018/19	Subtotal		1	27,387.89		27,387.
set Number: 0039161 - Cadell Street			Suprocai			29,975.25	-	29,976.
P.029016 Cardell st giveway sign	005467	Maintenance 2018/19			1	253.02		253.
a contract of the second			Subtotal			253.02	6	253.
sset Number: 0023923 - Cairns Road		Maintenance 2018/19				464.70		
P.029345 Caims rd Signage	005467	Maintenance 2018/19	Subtotal		-	151.70		151.
set Number: 0038230 - Caims Street			Gubibitat			131.29		131
P.029707 Cairns Street - Pre-Mix	005467	Maintenance 2018/19			1	406.25		406.
and the second sec			Subtotal			406.25		406.
set Number: 0023931 - Calvert Road P.028979 Calverts Road - Remove vegetation	005467	Maintenance 2018/19				1.053.51		1,053.
020373 Calvens Road - Remove vegetation	003407	Maintenance 2010/13	Subtotal		-	1,053.51		1,053.
set Number: 0033494 - Campbell Street								
P.029925 Campbells st sign post repair	005457	Maintenance 2018/19	6 10 mil		1	261.84		261.
			Subtotal			261.84		261.
set Number: 0023955 - Campbells Road P.028667 Campbells Rd Signage	005467	Maintenance 2018/19			1	3,271.54		3.271.
P.029360 Campbells Road Storm 11/10	005467	Maintenance 2018/19			î.	0.00	- 4	9,2715
P.029419 Campbells Road Supervision	005467	Maintenance 2018/19			1	0.00	· · · ·	
and the second se			Subtotal		-	3,271.54		3,271.
set Number: 0023970 - Cants Road P.028816 Cants Road - Pavement Repair & HP Def	005407	Maintenance 2018/19			÷	11.838.49		11,838,
P.020010 Cants Road - Pavement Repair & PP Der	ec 003467	Maintenance 2010/19	Subtotal		-	11,838.49		11,838.
set Number: 0023989 - Carbeen Crescent								
P.028500 Carbeen Streel remove overhanging limb	005467	Maintenance 2018/19			1	175.18		175.
The second second second			Subtotal			175.18	1.1	175.
set Number: 0033517 - Carinya Street 2.028997 Carinya st giveways signs	005467	Maintenance 2018/19			1	285.34		285.
	005467	Maintenance 2018/19 Maintenance 2018/19			1	1.643.03		1.643.
2.029167 Carinya si bed crossing			Subtotal		-	1,928.37		1,928.
set Number: 0033546 - Carroll Street		Maintenance 0040/40	1.0.0		1	442,23		442.
set Number: 0033546 - Carroll Street	005467	Maintenance 2018/19						442.
sset Number: 0033546 - Carroll Street P.029966 Carroll st stop signs	005467	Maintenance 2016/19	Subtotal			442.23		
P.029167 Carinya sl ped crossing iset Number: 0033546 - Carroll Street P.029966 Carroll st stop signs iset Number: 0024015 - Cause Road P.025519 Cause Rd - HP defects			Subtotal		1			7.193
sset Number: 0033546 - Carroll Street P.029966 Carroll st stop signs sset Number: 0024015 - Cause Road P.028519 Cause Rd - HP defects	005467 005467	Maintenance 2018/19	Subtotal Subtotal		۰	7,193.63		
eset Number: 0033546 - Carroll Street P.029966 Carroll st stop signs eset Number: 0024015 - Cause Road P.028519 Cause Rd - HP defects eset Number: 0038274 - Chester Street	005467	Maintenance 2018/19			۱	7,193,63 7,193,63	÷	7,193.0 7,193.0
sset Number: 0033546 - Carroll Street P.029966 Carroll st stop signs sset Number: 0024015 - Cause Road P.028519 Cause Rd - HP defects					1	7,193.63	+	

Task Task Description	Code	Project Description	_	%Allocation	YTD Actuals	YTD commitments	ACTUALS
set Number: 0024053 - Clapperton Road P.028514 Clapperton Rd - HP repairs	005467	Maintenance 2018/19	Subtotal		1 3,716.02	8	3.716.0
sset Number: 0024056 - Clark and Swendsons Roa	d		Subiotal		3,716.02	10	3,716.0
P.028468 Clarke and Swendson shoulder repair	005467	Maintenance 2018/19			1 5,117.29	4	5,117.2
P.028973 Clarke and Swendson Jetpatching	005467	Maintenance 2018/19			1 2,173.04	٠.	2,173.0
Number 0024428 Babby Band			Subtotal		7,290.33		7,290.3
sset Number: 0024136 - Cobby Road P.028745 Cobby Road - Replace name blade	005467	Maintenance 2018/19			1 211.50		211.5
- 1020140 COUDY Road - Replace haine blade	000407	Mainenance 2010/13	Subtotal		211.50		211.5
sset Number: 0024143 - Cobby Service Road							
P.029513 11 Coby service rd- clean drains	005467	Maintenance 2018/19			1 913.68	1.1	913.6
sset Number: 0033598 - Collier Street			Subtotal		913.68		913.6
P.028790 Collier st pavement repair	005467	Maintenance 2018/19			1 18,993.69		18,993,6
Sozoriso Comersi pavement repair	000407	indimendice 20 for 15	Subtotal		18,993.69		18,993.
sset Number: 0024154 - Coolabunia Malar Road							
P.029374 Coolabunia Malar Rd storm 11/10	005467	Maintenance 2018/19			1 0.00	1.4	
P.029432 Coolabunia Malar Rd Supervision	005467	Maintenance 2018/19	Subtotal		10.00		
set Number: 0024155 - Coolabunia Road			Summai				
P.029474 Coolabunia Road Storm 11/10	005467	Maintenance 2018/19			1 0.00		
0.029480 Coolabunia Road Supervision	005467	Maintenance 2018/19			10.00		
and and a state of the state of the			Subtotal				
set Number: 0024212 - Coomba Waterhole Road	005107						
2.028921 Coomba Waterhole Road signage repairs	005467	Maintenance 2018/19	Subtotal		1 97.30 97.30		97.
set Number: 0033612 - Coral Street			Subtotal		97,50		
P.028485 Coral Street spot maintenance	005467	Maintenance 2018/19			1 1,424.45	1.14	1,424.
			Subtotal		1,424.45		1,424.
set Number: 0024225 - Corndale Road	Sec. 1	Aller California			a and a		
029063 Corndale rd premix patching	005467	Maintenance 2018/19	Subtotal		1 14,346.28		14,346.
set Number: 0033650 - Coronation Drive			Subtotal		14,346.28		14,340.
P.029346 Coronation Drive signage	005467	Maintenance 2018/19			1 278.52		278.
and a contract of the second	street.	and and the states of which he	Subtotal		278.52	·	278.
set Number: 0024277 - Couchmans Road							
2.028659 Couchmans Rd Signage	005467	Maintenance 2018/19			1 448.42		448.
set Number: 0022036 - Coulson Street			Subtotal		448.42		448.
P.029293. Coulson Street Blackbutt-Remove tree	005467	Maintenance 2018/19			1 261.86	- Q	261.
		Indiana and a ferry	Subtotal		261.86		261.
set Number: 0024325 - Coverty Road							
P.029434 Coverty Road Supervision	005467	Maintenance 2018/19	- Andrewski		10.00		
set Number: 0033674 - Cowie Drive			Subtotal		· · · ·		
P.028931 Cowie dry premix patching	005467	Maintenance 2018/19			1 830.96		830.
Second Contract Provide Paramid		Summerianes co terta	Subtotal		830.96		830.
set Number: 0024500 - Curtis Road							
P.028892 Curtis Road Callout	005467	Maintenance 2018/19			1 826.19		826.
set Number: 0024566 - Cushnie Road			Subtotal		826.19		826.
2.029336 Cushnie Road -Repair Headwall & Sep pip	e 005467	Maintenance 2018/19			1 4,239.53		4.239.
and a second			Subtotal		4,239.53	- 9	4,239.
set Number: 0024567 - Dangore Mountain Road							
028991 Danggore mtn rd guide posts	005467	Maintenance 2018/19			1 320.24		320.
P.028992 Dangore min rd guide post	005467	Maintenance 2018/19	Published		1 150.42		150.
set Number: 0024674 - David Road			Subtotal		470.66		470.
2.029609 David Road - Jet patch	005467	Maintenance 2018/19			1 753.38		753.
029980 David Road Blackbutt - Tree removal	005467	Maintenance 2018/19			1 310.11		310.
The second se			Subtotal		1,063.49		1,063.
set Number: 0037521 - Davidson Street	005453						
2.029625 Davidson St - Pothole patch various	005467	Maintenance 2018/19	Subtotal		1 297.81 297.81		297.
set Number: 0024760 - Denmark Road			Subtotal		2.37.01	2	231.
2.028567 Denmark Rd - Shoulder Spol Maintenance	005467	Maintenance 2018/19			1 34,308,33	~	34,308,
029580 Denmark Rd - Storm 11/10	005467	Maintenance 2018/19			1 0.00	4	
029581 Denmark Rd - Supervision	005467	Maintenance 2018/19			10.00		
set Number: 0022048 - Dip Road			Subtotal		34,308.33		34,308.
2.029499 Dip Rd - Supervision	005467	Maintenance 2018/19			1 0.00		
2.030019 Dip Road, Keysland - HP Defects	005467	Maintenance 2018/19			1 2,272.03	3,200.00	5,472.
	Same C.	a to a contraction of	Subtotal		2,272.03	3,200.00	5,472.
set Number: 0033740 - Doonkuna Street		and a standard					1.1
028998 Doonkuna st giveway sign	005467	Maintenance 2018/19			1 294.82	~	294.
2.029924 Doonkunna st Jetpatch graffiti	005467	Maintenance 2018/19	Subtotal		1 586.70 881.52		586. 881.
set Number: 0038386 - Douglas Street			Subtotal		001.52		881.
2.028603 Douglas street Blackbutt footpath defect	005467	Maintenance 2018/19			1 99.79	4	99.
029185 Douglas St - RSL footsteps new handrail	005467	Maintenance 2018/19			1 1.970.96	-	1.970.
	005467	Maintenance 2018/19			1310.11		310.
			Subtotal		2,380.86		2,380.
029979 Douglas Street- Tree Removal			auptoral		2,000.00		
P.029979 Douglas Street- Tree Removal	006453	Maintenana 2010//0	Subtotal				4 500
0.029979 Douglas Street- Tree Removal	005467	Maintenance 2018/19	Subtotal		11,566.06		1,566.

Task Task Description	Project Code	Project Description	'%AI	location 971	D Actuals C	ommitments	ACTUALS
Asset Number: 0022050 - Duffs Boundary Road 0P.029269 duffs boundary rd Iree removal	005467	Maintenance 2018/19		1	167.07		167.0
DP.029292 Duffs Boundary Rd - Remove Tree	005467	Maintenance 2018/19		1	714.94	- 0	714.9
			Subtotal		882.01	-	882.0
set Number: 0024853 - East Nanango Grindston						varies.	
0P.029136 East Nanango Grindstone Rd - Grading	005467	Maintenance 2018/19	-	1	16,434.25	2,340.00	18,774.2
sset Number: 0024856 - East Nanango Road			Subtotal		16,434.25	2,340.00	18,774.2
P.028520 East Nanango Rd - HP defects	005467	Maintenance 2018/19		1	1.527.89	-	1.527.8
0P.028874 East Nanango Rd Boom Mowing	005467	Maintenance 2018/19		1	2,639.77		2,639.7
P.029308 East Nanango Rd - Medium Grade	005467	Maintenance 2018/19		1	8.226.74	-	8,226.7
OP.029338 East Ngo - Storm damage	005467	Maintenance 2018/19		11	1,130.72	1	1,130.7
sset Number: 0024871 - East Wooroolin Road			Subtotal		13,525.12		13,525.1
P.028663 East Wooroolin Drainage	005467	Maintenance 2018/19		1	5,114.76		5,114.7
			Subtotal		5,114.76		5,114.7
Asset Number: 0024913 - Edenvale North Road	10.1770a	hatestat hades					
OP.028976 Edenvale premix patching	005467	Maintenance 2018/19	Subtotal	1	1.073.62		1.073.6
sset Number: 0024929 - Edenvale South Road			Subtotal		1,073.02		1,07 3.0.
P.029064 Edenvale south rd	005467	Maintenance 2018/19		1	648.39	- A.	648.3
P.029347 Edenvale south rd Signage	005467	Maintenance 2018/19		1	146.69		146.6
0P.029377 Edenvale South Rd Storm 11/12	005467	Maintenance 2018/19		1	0.00		
0P.029435 Edenvale South Rd Supervision 0P.029960 Edenvale south premix patching	005467 005467	Maintenance 2018/19 Maintenance 2018/19		1	0.00 3.609.75	- C -	3,609.7
P.023360 Edenvale south premix patching	003467	Maintenance 2010/13	Subtotal	· · · · ·	4,464.83		4,404.8
Asset Number: 0024983 - Edward Lane							
0P.029922 Edward Lane - HP Defects	005467	Maintenance 2018/19		1	934,03	14.7	934.0
			Subtotal		934.03		934.0
Isset Number: 0039258 - Edward Street OP.028999 Edward st stop sign	005467	Maintenance 2018/19			145.06		145.0
0P.029101 Edward st premix patching	005467	Maintenance 2018/19			2,160.04		2,160.0
a sector candia a premie patering	000101		Subtotal	_	2,305.10		2,305.1
Asset Number: 0038505 - Elk Street							
OP.028719 Elk Street Guide post replacement	005467	Maintenance 2018/19	6-1-1-1-1-	1	273.45		273,4
sset Number: 0022054 - Ellesmere Road - Former	tu Ellananara M	arth Baad and part Clone	Subtotal	Hanhanat	273.45		273.4
DP.029021 Ellesmere rd Jetpatching	005467	Maintenance 2018/19	IIIIe Rovo - Kerel v	t	1,013.79		1,013.7
P.029281 Ellesmere Road Guideposts	005467	Maintenance 2018/19		1	803.53		803.5
OP 029559 Ellesmere Rd - Supervision	005467	Maintenance 2018/19		1	0.00	×	
			Subtotal		1,817.32		1,817.3
Asset Number: 0025120 - Evans Road OP.030022 Evans Road - HP Defects	005467	Maintenance 2018/19			896.50	840.00	1,736.5
Plaaters Evans Road - The Deletis	000407	Mainenance 2010/13	Subtotal		896.50	840.00	1,736.5
sset Number: 0025167 - Farmers Road			2.000		010141	-() s (2)	
0P.029488 Farmers Rd - Storm 11/10	005467	Maintenance 2018/19		1	0,00		
DP.029498 Farmers Rd- Supervision	005467	Maintenance 2018/19	47.1.2.1	1	0.00	~	
sset Number: 0033923 - Farr Street			Subtotal				
P.029965 Farr st road ends/ sight board	005467	Maintenance 2018/19		1	416.15	(1)	416.1
			Subtotal	-	416.15	- 2	416.1
Isset Number: 0038564 - Fern Street							
0P.029073 16Fern Street B/Butt- Clean drain	005467	Maintenance 2018/19		1	878.19	1	878.1
0P.029145 Fern Street Clean open drains	005467	Maintenance 2018/19	Subtotal		8,594.09 9,472.28		8,594.0
sset Number: 0025200 - Ferris Road			Suntoun				
OP.029268 ferris rd polhole patching	005467	Maintenance 2018/19		1.	500.46		500.4
			Subtotal		500.46	÷ :-	500.4
Asset Number: 0025221 - Ficks Crossing Road	005107						
OP.029061 Ficks Crossing Road	005467	Maintenance 2018/19	Subtotal		3.324.36 3,324.36	-	3,324.3
sset Number: 0025266 - Finnemores Road			Subtotal		3,324.30		5,524.5
0P.028461 Finnemores Rd - Hp's repaired	005467	Maintenance 2018/19		4	3,973.45	- W-	3,973.4
			Subtotal		3,973.45		3,973.4
Asset Number: 0033935 - First Avenue	005105	Mainten and an and			100.00		
0P.028897 First ave premix patching 0P.029005 First Avenue reinstall floodway sign	005467	Maintenance 2018/19 Maintenance 2018/19		1	439.57 474.67		439.5 474.6
DP.029985 Call out st Anvenue	005467	Maintenance 2018/19 Maintenance 2018/19		1	4/4.6/		4/4.6
and the second se	210.00		Subtotal		1,037.36		1,037.3
Asset Number: 0033993 - Fisher Street	in the second	and contraction		1.00	10.14		
OP.028620 Fisher St Kingaroy Signage	005467	Maintenance 2018/19 Maintenance 2018/19		1	631.05		631.0
OP.028930 Fisher st premix patching OP.029109 Fisher st gully pit lid repairs	005467	Maintenance 2018/19 Maintenance 2018/19		1	4,742.20	-	4,742.2 1,828.3
OP.029157 Fisher St - Replace keep left sign	005467	Maintenance 2018/19		1	588.21	4	588.2
OP.029529 Fisher premix patching	005467	Maintenance 2018/19		1	269.77	- 2-	269.7
			Subtotal		8,059.59	- 8	8,059.5
Asset Number: 0038571 - Fitzroy Street	005453						
OP.029011 Filzroy st giveway sign	005467	Maintenance 2018/19	Subtotal		221.47		221.4
sset Number: 0025275 - Flagstone Creek Road			SUDIOLAI		221.47		221.4
	005467	Maintenance 2018/19		1	0.00		
OP.029436 Flagstone Crk Rd Supervision			Subtotal			÷.	
0P.029436 Flagstone Crk Rd Supervision							
DP.029436 Flagstone Crk Rd Supervision Isset Number: 0025399 - Franklins Road		And an a subscription		1.1	240		
DP.029436 Flagstone Crk Rd Supervision Isset Number: 0025399 - Franklins Road DP.029379 Franklins Road Storm 11/10	005467	Maintenance 2018/19		3	0.00		(+
DP.029436 Flagstone Crk Rd Supervision Isset Number: 0025399 - Franklins Road	005467 005467	Maintenance 2018/19 Maintenance 2018/19	Subtotal	1	0.00	-	9

Task Task Description	Projeci Code	Project Description		%Allocation	YTD Actuals	Commitments	ACTUALS
sset Number: 0025436 - Freemans Road		in the case			alaria.		121.00
P.029100 Freemans Road - Remove Dead tree bran		Maintenance 2018/19		1	602.00	10	602.0
P.029148 Freemans Rd - Install sign as attached	005467	Maintenance 2018/19		1	250.59		250.5
P.029316 Freemans rd Jetpatching	005467	Maintenance 2018/19		1	13,283.97 807,47		13,283.9
P.029348 Freemans rd Signage	005467	Maintenance 2018/19	Subtotal		14,944.03		807.4
sset Number: 0025529 - Friebergs Road			outrout		14,044.00		14,14,1
P.029339 Friebergs Road	005467	Maintenance 2018/19		1	311.42		311.4
P.029380 Friebergs Road Storm 11/10	005467	Maintenance 2018/19		1	0.00		
P.029439 Friebergs Road Supervision	005467	Maintenance 2018/19		1	0.00		
and the second second second			Subtotal		311.42		311.4
set Number: 0025543 - G Andersons Road P.028923 G Andersons Rd HP repairs	005457	Majalaganca 2010/10			0 0 10 10		0.610
P.028923 G Andersons Ru HP repairs	005467	Maintenance 2018/19	Subtotal		8,612.16 8,612.16		8,612,1
sset Number: 0034200 - Gatto Street			annorm		0,012.10		0,012.
P.028888 Gatto st premix patching	005467	Maintenance 2018/19		1	1.054.72		1.054.3
			Subtotal		1,054.72	18	1,054.7
sset Number: 0025565 - Gayndah Hivesville Road							
P.029317 Gayndah Hivesville Rd - Tree over road	005467	Maintenance 2018/19		1	93.59	· (•	93.5
P.029325 Gayndah Hivesville Rd - Repair Separated	005467	Maintenance 2018/19		1	1,756.05		1,756.
			Subtotal		1,849.64	· · · ·	1,849.
sset Number: 0034211 - Geale Street	Countral I	Second States and a			100.00		1.00
P.029349 Geale st Guide posts	005467	Maintenance 2018/19	million tot	1	355.00		355.0
sset Number: 0038604 - George Street			Subtotal		305.00		333.
P.028983 George st premix patching	005467	Maintenance 2018/19		1	1.493.78		1.493.
P.029161 George Street, Blacbutt Clean out drains	005467	Maintenance 2018/19		1	895.64		1,495.
P.029162 George St, Blackbutt Scour in shoulder	005467	Maintenance 2018/19		4	1,176.82	- A	1,176.
P.029303 George Street - Clean open drains	005467	Maintenance 2018/19		1	1.204.53		1,204.
, , , , , , , , , , , , , , , , , , ,			Subtotal		4,770.77		4,770.
sset Number: 0025647 - Gesslers Road							
P 028522 Gesslers Rd - Shoulder spot mice	005467	Maintenance 2018/19		1	17,437.84	÷	17,437.
			Subtotal		17,437.84		17,437.
sset Number: 0025671 - Gibson Road	Contractory of	OR STREET			Anna an		
P.029072 56 Gibson Rd Benarkin- Remove trees	005467	Maintenance 2018/19	6.5.55	1.	390.25	- · · ·	390.
			Subtotal		390.25		390.
sset Number: 0038631 - Gipps Street							
P.029012 Gipps st giveway sign	005467	Maintenance 2018/19			118.98		118.
P.029515 12 Gipps Street - reshape drain	005467	Maintenance 2018/19	Subtotal		829.02 948.00		829. 948.
sset Number: 0025702 - Glencoe Road			Junioral		340.00		140.
P.029381 Glencoe Road Storm 11/10	005467	Maintenance 2018/19		1	0.00		
P.029440 Glencoe Road Supervision	005467	Maintenance 2018/19		1	0.00		
			Subtotal				
sset Number: 0034289 - Glendon Street							
P.028754 Glendon Street Foolpath Repairs	005467	Maintenance 2018/19		1	750.00	÷	750.
P.028900 Glendon st premix patching	005467	Maintenance 2018/19	anites i	1.	186.78	1	186.
			Subtotal		936.78	1.5	936.
sset Number: 0025705 - Glenmore Road		Maintenance 0010/00					
P.029508 Glenmore Rd - Storm 11/10	005467 005467	Maintenance 2018/19 Maintenance 2018/19		1	0.00		
P.029509 Glenmore Rd - Supervision	003467	Maintenance 2018/19	Subtotal		0.00		
sset Number: 0025720 - Golf View Drive			Subtotal				
P.028660 Golf View Drive Signs	005467	Maintenance 2018/19		1	232.04		232.
	200101	mannananies sa jari é	Subtotal	1.1	232.04		232.
sset Number: 0025724 - Goodger Gully Road							
P.029324 Goodger Gully Road - Pol holes	005467	Maintenance 2018/19		1	1.685.40	e	1.685.
P.029485 Goodger Gully Road Storm 11/10	005467	Maintenance 2018/19		1	0.00		
P.029486 Goodger Gully Road Supervision	005467	Maintenance 2018/19		1	0.00		
The second second second second			Subtotal	1	1,685.40	7	1,685.
sset Number: 0025727 - Goodger Kunioon Road		a man in the second					100
P.028812 Goodger Kunicon rd	005467	Maintenance 2018/19		1	2,772.33	14	2,772,
P.028820 Goodger-Kunicon rd tree removal	005467	Maintenance 2018/19	e	4.	718.10		718.
And Numbers 0021052 Constants Direct			Subtotal		3,490.43		3,490,
sset Number: 0034353 - Gooyong Street	005467	Maintenance 2018/19			134.91		124
P.029000 Gooyong st giveway signs	005467	Maintenance 2010/19	Subtotal	5	134.91		134.
sset Number: 0037591 - Gore Street			Subibiai		134.31	2	134.
P.028619 Gore St - Footpath Repair	005467	Maintenance 2018/19		1	686.43	4	686.
P.029350 Gore st signage	005467	Maintenance 2018/19		i i	612.62		612.
P.029653 90 Gore St - Clean out & Reshape Drain	005467	Maintenance 2018/19		1	1,790.01	4	1,790.
			Subtotal		3,089.06	÷	3,089.
sset Number: 0025815 - Greenslade Road		CONCERNMENT.					
P.028756 Greenslade Rd- Medium Grade	005467	Maintenance 2018/19		1	4,974.88	<u> </u>	4,974.
			Subtotal		4,974.88	15	4,974.
sset Number: 0022070 - Greenview Road	Times.	all and a started			in the second		and the second
P.028623 Greenvelw Road - Repair Separated Pipe	005467	Maintenance 2018/19			2,376,34		2,376.
P.028674 Crownthorpe Rd - Repair Separated Pipe	005467	Maintenance 2018/19		1	1.765.24		1.765.
P 028733 Greenview rd Jetpatching	005467	Maintenance 2018/19		1	11,660.90		11,660.
P.028774 Greenvelw Rd - Repair Separated Pipes	005467	Maintenance 2018/19 Maintenance 2018/19		1	9,521.20		9,521.
P:029677 Greenvelw Rd - Repair Drain Scouring	005467	Maintenance 2018/19	Sublatat	4	109.06		109.
strate and an entry of the second strategy of			Subtotal		25,432.74	· ·	25,432.
set Number: 0075818 - Greenwood Creek Based							
set Number: 0025818 - Greenwood Creek Road P.029187 Greenwood Creek Rd - HP corrugations	005467	Maintenance 2018/19		4	2,664.34		2,664.

Road Maintenance Expenditure Report

as at 30 November 2016

Task Task Description	Project Code	Project Description		%Allocation	YTD Actuals	Commitments	ACTUALS
As set Number: 0038693 - Grey Street DP.029013 Grey st giveway sign	005467	Maintenance 2018/19	Subtotal		530.18	-	530.1 530.1
Asset Number: 0025876 - Grindstone School Road			Subtotal		550.10		100.1
DP.028521 Grindstone School Rd - HP defects	005467	Maintenance 2018/19		1	11.637.74	4	11.637.7
0P.029139 Grindstone School Rd - Grading	005467	Maintenance 2018/19	-		6,570.82		6,570.8
sset Number: 0025889 - Haager Drive			Subtotal		18,208.56		18,208.5
OP.029627 Haager Dve - Pothole patch various	005467	Maintenance 2018/19			1 256.38	1.	256.3
sset Number: 0025904 - Haly Creek Road			Subtotal		256.38		256.3
DP.028648 Haly creek pipe seperation	005467	Maintenance 2018/19			9,836.09	1.1	9,836.0
0P.029234 Haly Creek remove debris	005467	Maintenance 2018/19			1.972.19	7	1.972.1
0P.029441 Haly Crk Rol Supervision 0P.029586 Haly ck road - Call out	005467	Maintenance 2018/19			0.00		704 7
P.029586 Hay ck road - Call out	005467	Maintenance 2018/19	Subtotal		12,190.01		381,7
sset Number: 0034433 - Haly Street	A-32/04	THE STAT STRATE					
P.028751 Haly Street footpath repairs	005467	Maintenance 2018/19			1,125.00		1,125.0
P.029088' Haly sI premix patching P.029098 Haly Street - Level out trip hazards	005467	Maintenance 2018/19 Maintenance 2018/19			1 2,438.37 1 759.05		2,438.3 759.0
P.029056 Haly Sileer - Level out hip hazards P.029156 Haly SI - Caravan driveway Access Repair		Maintenance 2018/19					1,449,3
P.029259 Haly street premix patching	005467	Maintenance 2018/19			1,215.02	- A	1,215.0
0P.029510 Haly st premix patching	005467	Maintenance 2018/19			1.369.28		1,369.2
P.029977 Haly Street - Installation of signs	005467	Maintenance 2018/19			492.32	-	492.3
sset Number: 0025988 - Hamilton Road			Subtotal		8,848.41		8,848.4
0P.028680 hamilton road remove hanging tree limb	005467	Maintenance 2018/19			1 1,624.07	-	1,624.0
P.029309 Hamilton Rd - Medium Grade	005467	Maintenance 2018/19			15,517,67		15,517.6
sset Number: 0026013 - Hansens Road			Subtotal		17,141.74		17,141.7
P.028915 Hansen rd blade	005467	Maintenance 2018/19			545.28		545.2
			Subtotal		545.28		545.2
Asset Number: 0026039 - Hardgrave Road P.029074 Hardgrave Road Benarkin-Clean drains	005467	Maintenance 2018/19			1 1,915,18		1,915,1
1.023014 Hurdgrave Houd Denarkin-olean arains	000407	Wainenance 20 10/13	Subtotal		1,915.18		1,915.1
sset Number: 0034703 - Harm Street	and the	attraction of datasets					
0P.029351 Harmistisignage	005467	Maintenance 2018/19	Subtotal		141.74		141.7
sset Number: 0026066 - Harris Road			Sumota		Internet		141.7
0P 028746 Harris rd pavement repair	005467	Maintenance 2018/19			26,069.66		26,069.6
OP.028835 Harris rd premix patching	005467	Maintenance 2018/19				15	2,859.0
OP.029383 Harris Road storm 11/10	005467	Maintenance 2018/19			0.00		
OP.029443 Harris Road Supervision OP.029511 Harris rd premix patching	005467	Maintenance 2018/19 Maintenance 2018/19			1 1.197.89		1,197.8
	000101	Mainenance 2010/13	Subtotal		30,126.63	÷.	30,126.6
Asset Number: 0038723 - Hart Street							
OP.029085 Hart Street B/Butt - Jet patch	005467	Maintenance 2018/19	Subtotal		3.521.03		3,521.0
Asset Number: 0033747 - Hay Street							14-12-22
0P.029014 Hay st giveway sign	005467	Maintenance 2018/19	Sectional		1 150.25		150.2
sset Number: 0026178 - Haynes Kite Millar Road			Subtotal		150.25		150.2
P.029568 Haynes Kite Millar - Pot holes	005467	Maintenance 2018/19			1.220.94		1,220.9
A DISTRICT OF BRANCH AND A DIST			Subtotal		1,220.94		1,220.9
Asset Number: 0026194 - Hays Road OP.029663 Hays Road - HP Defects	005467	Maintenance 2018/19			2.843.19		2,843.1
			Subtotal		2,843.19		2,843.1
sset Number: 0026219 - Heights Road	and the	abaratica na cabada da					
OP.028503 Heights Road - HP Defect	005467	Maintenance 2018/19	Subtotal		952.55		952.5
Asset Number: 0026231 - Henderson Road							
DP.028653 Henderson Rd - HP repairs	005467	Maintenance 2018/19	a line		1.333.47	58.50	1,391,9
Asset Number: 0026294 - Hillsdale Road			Subtotal		1,333.47	58.50	1,391.9
0P.028781 Hillsdale Rd reshape divert drain	005467	Maintenance 2018/19			1.061.09		1.061.0
0P.029174 Hillsdale rd tree removal	005467	Maintenance 2018/19					1,471.2
P.029304 Hillsdale Road - Edge drop off repairs	005467	Maintenance 2018/19			1 15,680,11	18	15,680,1
0P.029384 Hillsdale Road storm 11/10	005467	Maintenance 2018/19			0.00		
P.029445 Hillsdale Road Supervision	005467	Maintenance 2018/19	Subtotal		1 0.00		18,212,4
sset Number: 0026331 - Hines Road			Conference .				
P.029062 Hines Road - Remove vegetation	005467	Maintenance 2018/19	2017		751.46		751.4
sset Number: 0026338 - Hivesville Road			Subtotal		751.46		751.4
P.028568 Hivesville Road Jetpatching	005467	Maintenance 2018/19			11,507,47		11,507.4
OP 028914 Hivesville rd - Keep left sign	005467	Maintenance 2018/19			690.17		690.1
sset Number: 0034751 - Hodge Street			Subtotal		12,197.64	14	12,197.6
OP.029001 Hodge st giveway sign	005467	Maintenance 2018/19			84.61		84.6
	100235		Subtotal		84.61		84.6
Asset Number: 0026382 - Hodgleigh North Road DP.029471 Hodgleigh Road Storm 11/10	005467	Maintenance 2040/40			0.00		
DP.029471 Hodgleigh Road Storm 11/10 DP.029473 Hodgleigh Road Storm Supervision	005467 005467	Maintenance 2018/19 Maintenance 2018/19			1 0.00		
					4140		-

Road Maintenance Expenditure Report

as at 30 November 2016

Task Task Description	Projeci Code	Project Description	%Alio	eation YTD Actuals	YTD Commitments	ACTUALS
sset Number: 0026494 - Hoggs Road P.028460 Hoggs Rd - HP's repaired	005467	Maintenance 2018/19		1 8.065.27		8,065.1
P.029031 Hoggs rd reinstall sign	005467	Maintenance 2018/19		1 18.80		18.8
and Number 0005500, Hann Overhil an Band			Subtotal	8,084.07		8,084.0
sset Number: 0025503 - Home Creek Loop Road P.028747 Home Creek Loop Rd - HP repairs	005467	Maintenance 2018/19		1 10,413.92		10.413.9
			Subtotal	10,413.92		10,413.9
sset Number: 0026610 - Hoopers Road		and a strange				1.00
P-029584 Callout Hoopers Road	005467	Maintenance 2018/19	Subtotal	1 335.47		335.4
sset Number: 0038819 - Home Lane			Subtotal	555.41		555.4
P.028928 Horne Lane - Clearing	005467	Maintenance 2018/19		1 13,322.06	1.1.1	13,322.0
P.029337 Home lane - Storm danmage	005467	Maintenance 2018/19	Subtotal	1 932.21		932,2
sset Number: 0034797 - Industrial Avenue			Subtotal	14,254.27		14,254.3
P.028977 Industrial ave premix patching	005467	Maintenance 2018/19		1 834.49	- 14 - C	834.
P.029961 Industrial ave premix patching	005467	Maintenance 2018/19		1138.35	· · · · · · ·	138.
sset Number: 0026683 - Ironbark Road			Subtotal	972.84	*	972,
P.028905 Ironbark Rd - Heavy Grade	005457	Maintenance 2018/19		1 4.312.67		4,312.
P.028906 Ironbark Rd - Gravel supply & delivery	005467	Maintenance 2018/19		1 5.356.23		5.356.
		are the second	Subtotal	9,668.90		9,668.
sset Number: 0026686 - Ironpot Road	005457	Malatan and Descus				
P.029585 Callout Ironpot Road	005467	Maintenance 2018/19	Subtotal	1 560.07		560.
sset Number: 0026892 - Izzards Road				500101		
P.028681 Izzard Road remove dead tree	005467	Maintenance 2018/19		1 2,265.01		2,265.
P.029957 Izzards road remove tree saplings	005467	Maintenance 2018/19		1 566.97		566,
sset Number: 0022087 - Jacksons Road			Subtotal	2,831.98		2,831.
P.029340 Jacksons Road	005467	Maintenance 2018/19		1 1,133.62	-2	1,133.
			Subtotal	1,133.62		1,133.
sset Number: 0034902 - Jarrah Street				and the second se		
P.029645 Jarrah st foolpath repair	005467	Maintenance 2018/19	Subtotal	1378.15	191.00	569.
sset Number: 0034956 - Jefferies Street			Subtotal	378.15	191.00	569.
P.029352 Jefferies st Signage	005467	Maintenance 2018/19		1 153.88		153.
			Subtotal	153.88		153.
sset Number: 0027031 - Jerrards Road	dunda.	Second - Andrews				1.7.7
P.028932 Jerrards Rd HP repairs	005467	Maintenance 2018/19	Cultured	1 3,493.60 3,493.60		3,493.
sset Number: 0034968 - John Street			Subtotal	3,493.00		3,493.
P.029002 John st giveway sign	005467	Maintenance 2018/19		1 122.21	12	122.
			Subtotal	122.21		122.
sset Number: 0039407 - Jones Street	la l	Sector Constraints				0.0
P.029017 Jones st giveway sign	005467	Maintenance 2018/19	Subtotal	1 153.80		153.
sset Number: 0027074 - Jua Road			Sublota	133,00	-	(33,
P.028761 Jua Road - HP defects	005467	Maintenance 2018/19		1 4.120.36		4.120.
and a second second second			Subtotal	4,120.36		4,120.
sset Number: 0027090 - Kahler Road P.029385 Kahler Road storm 11/10	005467	Maintenance 2018/19		1 0.00		
P.029447 Kahler Road Supervision	005467	Maintenance 2018/19		1 0.00	S	
			Subtotal		- A -	
sset Number: 0027093 - Kangaroo Yard Road		Constant a Statistica				
P 029362 Kangaroo Road Yard Rd- storm 11/10	005467	Maintenance 2018/19		1 0.00		1
P.029420 Kangaroo Road Yard Rd Supervision	005467	Maintenance 2018/19	Subtotal	10.00		
ssel Number: 0027133 - Kearneys Road						
P.028972 Kearneys Road Jetpatching	005467	Maintenance 2018/19		1 2,694.88		2.694.
P.029285 Kearneys road tree removal	005467	Maintenance 2018/19		1 294.52		294.
P.029386 Kearneys Road storm 11/10 P.029448 Kearneys Road Supervision	005467	Maintenance 2018/19 Maintenance 2018/19		1 0.00		
P.029934 Kearneys rd depth marker	005467	Maintenance 2018/19		1 632.89	<u>,</u>	632.
	C	and a state of the	Subtotal	3,622.29		3,622.
sset Number: 0035061 - Keith Shaw Drive	ALC: NO	Margan States		1. 1.00 10		
P.029353 Keith Shaw drive Guideposts	005467	Maintenance 2018/19	Subtatal	1 355.00		355.
sset Number: 0035089 - Kent Street			Subtotal	355.00		355.
P.029634 Kent st premix patching	005467	Maintenance 2018/19		1 182.94	1	182.
			Subtotal	182.94		182.
sset Number: 0038881 - King Street	005467	Maintenance 2018/19		1		100
P.028642 king street line marking P.028650 King Street pipe seperation	005467	Maintenance 2018/19 Maintenance 2018/19		1 429.68 1 2.127.22		429.
P.029354 King st signage	005467	Maintenance 2018/19		1 66.30		66.
P.029633 King st premix patching	005467	Maintenance 2018/19	CO.C.	1 734.28	· · · · ·	734.3
			Subtotal	3,357.48	1.4	3,357.4
sset Number: 0035163 - Kingaroy Street P.028920 Kingaroy st premix patching	005467	Maintenance 2018/19		1 885.80		885.
1. 020320 Kingeroy St premix patching	003407	Mannenarice 2010/19	Subtotal	885.80		885.
sset Number: 0027235 - Kings Bridge Road						
P.028670 Kings Bridge Rd Floodway Marker	005467	Maintenance 2018/19		1 287.05	· · · · ·	287.
red Number 0027272 - Misse and Tourse Dead			Subtotal	287.05		287,
sset Number: 0027273 - Klass and Townes Road P.029030 Klass and Townes rd reinstall sign post	005457	Maintenance 2018/19		1 114.91		114.
. ter soo intes and romites to remain agit post		1000 100 100 100 100 100 100 100 100 10	Subtotal	114.91		114.

Task Task Description	Projeci Code	Project Description		%Allocation		TD Actuals	ommitments	ACTUALS
Asset Number: 0035328 - Krebs Street DP.029355 Krebs st signage	005467	Maintenance 2018/19	Subtotal		1	303.66 303.66		303.66
Asset Number: 0027450 - Kumbia Minmore Road								
OP.029057 Kumbia Minmore spot gravel	005467	Maintenance 2018/19			1	1,149.45		1,149,45
DP.029635 Kumbla Minmore Rd - Medium Grade	005467	Maintenance 2018/19	Subtotal		1	27,862.51 29,011.96		27,862.5
Asset Number: 0027512 - Kumbia Road including for	rmer Kumbia	Brooklands Road - refer				23,011.30		20,011,00
OP.028775 Kumbia rd Jetpatching	005467	Maintenance 2018/19			1	1,674.24	1.	1.674.24
Asset Number: 0027531 - Kunioon Road			Subtotal			1,674.24		1,674.24
OP.029455 Kunicon Road Supervision	005467	Maintenance 2018/19				0.00	10.1	
and the second states and the second states		The second second second second	Subtotal		-			
Asset Number: 0035394 - Lamb Street		and a standard						
OP.029595 Lamb St - Call out, fix sign	005467	Maintenance 2018/19	Subtotal		'	175.66		175.60
Asset Number: 0027552 - Lamperds Road			Subtotal			175.00		17 3.00
OP.028861 Lamperds Road Medium Grade	005467	Maintenance 2018/19			1	5.763.49	1 é 1	5,763.49
			Subtotal		-	5,763.49	•	5,763.4
Asset Number: 0027563 - Langan Road OP.029294 Langans Road - Edge drop offs	005467	Maintenance 2018/19			4	9.023.75		9.023.7
or lozazat Langans (load - Euge drop ons	003407	Mainterfance 2010/13	Subtotal		-	9,023.75	.54	9,023.7
Asset Number: 0027573 - Lanigan Road			Const in sec			Concerne .		
DP.028752 Lanigan Road clean out drain	005467	Maintenance 2018/19			1	1,425.45		1,425,4
OP.028776 Lanigan Rd - HP defect	005467	Maintenance 2018/19	Subtotal		1-	1.333.63 2,759.08		1,333.6
Asset Number: 0027576 - Lankowskis Road			Subtoral			2,7 39,00		2,133.04
OP 029392 Lankowskis Road storm 11/10	005467	Maintenance 2018/19			1	0.00		-
OP.029459 Lankowskis Road Supervision	005467	Maintenance 2018/19			1	0.00		
OP.029590 Lankowski's Road intersection	005467	Maintenance 2018/19	Subtotal		1	287.02		287.0
Asset Number: 0027597 - Lawson Road			Subtotal			287.02		287.0
OP.028797 Lawson Rd- Medium Grade	005467	Maintenance 2018/19			1	5,572.71		5,572.7
			Subtotal		-	5,572.71		5,572.7
Asset Number: 0027600 - Lawsons Broad Road		Grand Grand			1.1			
OP.028526 Lawsons Broad Road - Medium Grade	005467	Maintenance 2018/19	Subtotal		'-	9,106.07		9,106.0
Asset Number: 0027628 - Liesegangs Road			Subtotal			9,100.07	~	3,100.0
OP.028487 Leisagangs Road spol maintenance	005467	Maintenance 2018/19			1	2,108.65	1.7	2,108.6
OP 028527 Liesegangs Rd - Gravel supply & delivery	005467	Maintenance 2018/19			1	5,283.67		5,283.6
OP.028617 Liesegangs Rd - Emulsion seal bus T/A	005467	Maintenance 2018/19			1	3,783.04 5,464.04	- Cî 1	3,783,0
OP.028618 Liesegangs Rd - Shoulder Grade Bus T/A OP.028944 Liesegangs Road Shoulders	005467	Maintenance 2018/19 Maintenance 2018/19			÷	18,440.75		18,440.7
			Subtotal		-	35,080.15		35,080.1
Asset Number: 0038899 - Locke Lane		Charles and States and						
OP.029287 Locke Lanes - Remove trees	005467	Maintenance 2018/19	Subtotal		1	1,850.19		1,850.1
Asset Number: 0035474 - Logan Street			Subtotal			1,850.19	-	1,850.1
OP.028652 Logan St - HP defects	005467	Maintenance 2018/19			1	1.656.65		1.656.6
			Subtotal			1,655.65		1,656.6
Asset Number: 0027733 - Lucas Road DP.029478 Lucas Road Storm 11/10		Maintenance 2018/19			1.1	0.00		
OP.029478 Lucas Road Storm 11/10 OP.029484 Lucas Road Supervision	005467	Maintenance 2018/19			1	0.00		
an active readen read ouper main	000101		Subtotal		-			
Asset Number: 0027762 - Lysdale Road								
OP 028795 Lysdale Road - HP Defects	005467	Maintenance 2018/19			1	4,267.11		4,267,1
OP.029129 Lysdale Road - Drainage Works	005467	Maintenance 2018/19	Subtotal		-	12,188,41 16,455.52		12,188,4
Asset Number: 0037712 - MacAlister Street			Juniora			10,455.52		10,453.5
OP.029356 Mcalister st signage	005467	Maintenance 2018/19			1	575.22		575.2
			Subtotal			575.22		575.2
Asset Number: 0035503 - MacDiarmid Street OP.029963 MacDiamid st road ends/ end board	005467	Maintenance 2018/19				289.51		289.5
JP:029963 MacDianio si road ends/ end board	000407	Mainenance 2010/13	Subtotal		-	289.51		289.5
Asset Number: 0022109 - Mackenzie Street			-1422-44			14-10-01		11121
OP.028978 mackenzie st pavement	005467	Maintenance 2018/19			1	87.25	-	87.2
OP.029184 Mackenzie St - Storm water drain hazard	005467	Maintenance 2018/19	Subtotal		!	1.975.61 2,052.86	- 2	1,975.6
Asset Number: 0027823 - Maidenwell Glencliffe Road	d		Subtotal			2,002.80		2,002.8
DP.028515 Maidenwell Glencliffe Rd - HP repairs	005467	Maintenance 2018/19			1	2.030.39	- 2	2,030.3
			Subtotal			2,030.39		2,030.3
Asset Number: 0027829 - Maidenwell Upper Yarrama					1			
DP.028517 Maldenwell Upper Yarraman Rd - HP defec	005467	Maintenance 2018/19	Subtotal		-	19,976.55	1	19,976.5
Asset Number: 0027850 - Malar Crescent			-united			101010100		19191 013
	005467	Maintenance 2018/19			1	0.00	1.2	2
DP.029393 Malar Crescent Storm 11/10	005467	Maintenance 2018/19	A STREET		1	0.00	1	
DP.029393 Malar Crescent Storm 11/10 DP.029457 Malar Crescent Supervision			Subtotal					
OP.029457 Malar Crescent Supervision								
DP.029457 Malar Crescent Supervision Asset Number: 0027857 - Malar Road	005467	Maintenance 2018/19			1	8.758 43	- Q.	8,758 4
OP.029457 Malar Crescent Supervision	005467 005467	Maintenance 2018/19 Maintenance 2018/19			1	8.758.43 3.910.83	2	
DP.029457 Malar Crescent Supervision Asset Number: 0027857 - Malar Road DP.029081 Malar rd shoulder and Drainage repairs DP.029082 Malar rd premix patching DP.029120 Malar rd pavement repair	005467 005467	Maintenance 2018/19 Maintenance 2018/19			-	3.910.83 10,406.74	÷.	3.910.83
DP.029457 Malar Crescent Supervision Asset Number: 0027857 - Malar Road DP.029081 Malar rd shoulder and Drainage repairs DP.029082 Malar rd premix patching	005467	Maintenance 2018/19			1	3.910.83		8,758,43 3,910,83 10,406,74

Road Maintenance Expenditure Report

as at 30 November 2016

Task Task Description	Code	Project Description		%Allocation	YTD Actuals	Commitments	ACTUALS
set Number: 0027988 - Manumbar Road		name and the second			120.00		areas
P.028945 Manunbar Road call out	005467	Maintenance 2018/19		1	436.14	10	436.14
P.028969 Manumbar Road - Jel Patch	005467	Maintenance 2018/19		1	4.290.48	-	4,290,48
P.028986 Manumbar road - Tree remove	005467	Maintenance 2018/19		1	1.779.00		1.779.00
P.029144 Manumbar Rd- Scours and drainage	005467	Maintenance 2018/19		1	3,601.85		3,601.85
P.029396 Manumbar Road Storm 11/10	005467	Maintenance 2018/19		1	0.00		
P.029463 Manumbar Road Supervision	005467	Maintenance 2018/19		1	0.00		
P.029567 Manumbar Road - Repair floodway	005467	Maintenance 2018/19	Subtotal		4,541.91		4,541.91 14,649.38
sset Number: 0035574 - Markwell Street			Subtotal		14,649.38		14,049.38
P.028595 Removal of Project signs within region a	005467	Maintenance 2018/19		1	2.056.30	1.4	2.056.30
P.029909 Markwell St - Replace hazard sign w RRPM		Maintenance 2018/19		1	788.59	1.1.1	788.59
The second s	27.53-71	and a first of a second second second	Subtotal		2,844.89		2,844.89
sset Number: 0028057 - Martin Crescent							
P.028784 remove dead kanaroo 44 Martain Cresent	005467	Maintenance 2018/19		1	1,991.62		1,991.62
P.028970 Martin Cres Benarkin - Jet patch	005467	Maintenance 2018/19		1_	95.61		95.61
			Subtotal		2,087,23		2,087.23
sset Number: 0035676 - Mary Street		lane contract.			1000		
P.028600 Mary Street street sweeping	005467	Maintenance 2018/19			338.47		338.47
P.028868 Mary St (School loop Rd) - Line mark	005467	Maintenance 2018/19		1	830.91	2	830.91
P.029482 Mary Street Storm 11/10	005467	Mainlenance 2018/19	4.42.2.2	1_	0.00		
sset Number: 0028068 - McAllisters Road			Subtotal		1,169.38		1,169.38
	005467	Maintenance 2040/40		1	24 044 07		24,914,97
P.029080 McAlisters Rd - Heavy Grade		Maintenance 2018/19			24,914.97		a state to see all
P.029108 McAllister Rd - Gravel supply & delivery	005467	Maintenance 2018/19	Subtotal		11,958.84 36,873,81		11,958.84 36,873.81
sset Number: 0028119 - McClymont Road			Subtoral		30,073,01	•	30,67 3,61
P.028916 Mc Clymonts rd- Jet patch	005467	Maintenance 2018/19		1	1,165,91		1,165.91
The state of the solution of the ballen	242.031	The second second second	Subtotal		1,165.91		1,165.91
sset Number: 0039480 - McCord Street			and a second				
P.028466 McCord street premix patching	005467	Maintenance 2018/19		1	3,276,50	4	3,276.50
P.029018 McCord st giveway sign	005467	Maintenance 2018/19		1	198.02	÷	198.02
	dear and	A CONTRACTOR OF THE OWNER	Subtotal		3,474.52		3,474.52
sset Number: 0028153 - McEwans Road							
P.029132 McEwans Rd - Signage as per attached	005467	Maintenance 2018/19		1	282,46		282.46
			Subtotal		282,46		282.46
sset Number: 0028165 - McGIIIs Road							
P.029168 McGills Rd - Heavy Grade	005467	Maintenance 2018/19		1	15,485.81		15,485.81
P.029170 McGills Rd - Gravel supply & delivery	005467	Maintenance 2018/19		· · · ·	7.084.87	· · · · · · · · · · · · · · · · · · ·	7.084.87
the second second second second			Subtotal		22,570.68	1 Y	22,570.68
sset Number: 0035735 - McLucas Street							
P.029155 McLucas Street - Street Sweep	005467	Maintenance 2018/19	-	1_	338.47	*	338.47
set Number: 0028294 - Memerambi Barkers Creek	Berd		Subtotal		338.47		338.47
P.028936 Memerambi Barkers Creek Rd medium gra		Maintenance 2018/19		1	42.623.95		42.623.95
P.029994 Memerambi Barkers Creek Romedium gra		Maintenance 2018/19		0	42,623.55		42.023.35
77.029994 Wellerandi Barkers CK Ru - Shoulder Grad	000467	Wainterrance 2010/15	Subtotal		42,623.95		42,623.95
sset Number: 0028305 - Memerambi Barkers Greek	Road (Ch 7.4	-7.779)	- abrotai		12,020100		
0P.029994 Memerambi Barkers Ck Rd - Shoulder Grad		Maintenance 2018/19		1	549.14		549.14
			Subtotal		549.14	18	549,14
Asset Number: 0028325 - Mercer Springate Road							
P.028877 Mercer Springer Rd Boom Mowing	005467	Maintenance 2018/19		1	1.070.15		1,070.15
P.029190 Mercer Springale Rd - HP scours	005467	Maintenance 2018/19		1	15.481.05	2,059.20	17.540.25
			Subtotal		16,551.20	2,059,20	18,610.40
sset Number: 0038911 - Mill Flat Road							
P.029526 Mill Flat Road - Signs	005467	Maintenance 2018/19		1.	234.78		234.78
Charles and the second second			Subtotal	1. A C	234.78	18	234.78
sset Number: 0028364 - Millards Road	and the second						
P.029528 Millards Rd - Name blade	005467	Maintenance 2018/19	1000	1_	235.50		235.50
			Subtotal		235,50		235,50
sset Number: 0028443 - Mondure Crossing Road	005457	Malalawana contaite			10.010.00		
P.028538 Mondure Crossing Road - HP Defects	005467	Maintenance 2018/19		4	10.010.36	- 5	10.010,36
P.D29493 Mondure Crossing Rd - Storm 11/10	005467	Maintenance 2018/19		1	0.00		
P.029503 Mondure Crossing Rd - Supervision	005467	Maintenance 2018/19		1	0,00		
P.029967 Mondure Crossing rd sign repair	005467	Maintenance 2018/19	Subset	1.	394.63		394.63
sset Number: 0028446 - Mondure Road			Subtotal		10,404.99		10,404.99
P.028647 Mondure Road Jelpatching	005467	Maintenance 2018/19			3.195.67		3,195.67
access monume road server ming	000401	manuenance zo lo/13	Subtotal		3,195.67		3,195.67
sset Number: 0028463 - Mondure Wheatlands Road			an ana tal				
P.028772 Mondure Wheatlands Road - Remove Iree		Maintenance 2018/19		1	1.848.11		1,848.11
P.029357 Mondure Wheatlands Road - Storm 11/10	005467	Maintenance 2018/19		1	0.00		
P.029412 Mondure Wheatlands Rd Supervision	005467	Maintenance 2018/19		i.	0.00		
	1000 C		Subtotal	1	1,848.11	-64	1,848.11
sset Number: 0035747 - Moonya Street							
P.028899 Moonya st premix patching	005467	Maintenance 2018/19		1	907.05		907.05
			Subtotal	1.1.1.1.1.1.1	907.05	· · ·	907.05
sset Number: 0035799 - Moore Street							
P.029261 Moore St - New 50km sign required	005467	Maintenance 2018/19		1	450.08		450.08
			Subtotal	1	450.08	8	450.08
sset Number: 0028619 - Mount McEuen Road	1.6.0	diano di ante-					
P.029363 Mt McEuen Road storm 11/10	005467	Maintenance 2018/19		- 1	0.00	1.2	· · · ·
P.029421 MI McEuen Road Supervision	005467	Maintenance 2018/19		1	0.00		4
	states and a second second						
P.029923 Mt McEuen Rd - Separated Pipe	005467	Maintenance 2018/19	Subtotal	1	2,479.31 2,479.31		2,479.31

Road Mainmonen Expenditure Report

as at 30 November 2016

	Task Task Description	Project	Project Description		%Allocation	YTD Actuals	ommitments	ACTUALS
	set Number: 0028608 - MP Greek Road	Sec.5	Manual Contractor			- Andread		10000
	P.029932 MP Creek Rd - Heavy Grade	005467	Maintenance 2018/19		1	16,315.32		16,315,32
0	P.029933 MP Creek Rd - Gravel Supply & Delivery	005467	Maintenance 2018/19	all the second	1	7.403.05	4.000.00	11,403.05
	sset Number: 0028642 - Mt Stanley Road			Subtotal		23,718.37	4,000.00	27,718.37
	P.028547 REMOVE TREE MT Stanley Road	005467	Maintenance 2018/19		1	2.027.62		2.027.62
	OP.029133 Mt Slanley Rd - Med Grade	005467	Maintenance 2018/19		1	7,748.97	1,189.42	8,938.39
	OP.029296 Mt Stanley - Storm damage	005467	Maintenance 2018/19		4	1.000.61	11100.42	1,000.61
	0P.029315 Mt Stanely Road Call Out	005467	Maintenance 2018/19		1	357.86		357.86
	0P.029731 Mt Stanley Road - Heavy Grade	005457	Maintenance 2018/19		1	26,390.72	Q	26,390.72
		005467	Maintenance 2018/19		1	8,775.31	3,750.00	12,525.31
				Subtotal		46,301.09	4,939.42	51,240.51
1	Asset Number: 0028669 - Mult Drive							
¢	P.029613 Muir Drive Jet Patch	005467	Maintenance 2018/19		1_	682,42	1.5	682.42
				Subtotal		682.42		682.42
	Asset Number: 0038958 - Muir Street	all all a	Contractorial			a how to a		-
C	P.028611 Mulr St Blackbutt Signage	005467	Maintenance 2018/19	2.4.1.1.1	1.	97.30		97.30
	anat Number 0025019 Mumber Stand			Subtotal		97.30		97.30
	Isset Number: 0035848 - Murphy Street P.029003 Murphy st giveway sign	005457	Maintenance 2018/19			134,92		134.92
~	P. 025005 Milliphy St giveway sign	000407	waintenance 2010/15	Subtotal		134.92	-	134,92
A	sset Number: 0038977 - Myletts Lane			AUDIOLAI		104.02	· · ·	1.54,62
	P.028593 Myletts Lane - HP defects	005467	Maintenance 2018/19		- i.	6.756.62		6.756.62
	P.029134 Myletts Lane - Grading	005467	Maintenance 2018/19		á.	5,894.43	1	5,894.43
1		- Andrews	and the second second	Subtotal		12,651.05	2.4.5	12,651.05
A	sset Number: 0023704 - Nanango Brooklands Road			and a start of the		a second s		and the second
	P.028499 Nanango Brooklands repair damaged signs		Maintenance 2018/19		1	175.18	-	175.18
0	P.029652 Nanango Brooklands - pot holes	005467	Maintenance 2018/19		1	5,318.13	-	5,318,13
				Subtotal		5,493.31		5,493.31
	sset Number: 0028776 - Nanango Neumgna Road	and the	Same Same					
0	P.028484 Nanango Neumgna Road - HP Defects	005467	Maintenance 2018/19	a sur	1	8,636,36		8,636.36
				Subtotal		8,636.36		8,636.36
	sset Number: 0028779 - Nangur Road		Mathematica Anna A		1.1			
	P.029093 Nangur Road - Repair separated pipe P.029640 Nangur Rd - Remove Fallen Tree	005467	Maintenance 2018/19		1	1,909.92	Ĩ.	1,909.92
Q	P.029640 Nangur Rd - Remove Fallen Tree	005467	Maintenance 2018/19			311.84		311.84
	sset Number: 0028800 - Neale Road			Subtotal		2,221.76		2,221.76
	P.028738 Neale Rd - Medium Grade	005467	Maintenance 2018/19			23,119.94		23,119.94
ľ	P.020136 Weale Ro - Wedium Grade	003467	widimenance 2010/15	Subtotal		23,119.94		23,119,94
A	sset Number: 0028970 - Nords Road			enviola		201110104		20,110.01
	P.029278 Nords Road - HP Defects	005467	Maintenance 2018/19		1.1	1,135.57		1,135,57
¢	P.029298 Nords Rd - Heavy Grade	005467	Maintenance 2018/19		1	3.854.80	8.190.91	12.045.71
				Subtotal		4,990.37	8,190.91	13,181.28
	sset Number: 0038979 - Normanby Street							
C	P.028890 Normanby street. Clean open drains	005467	Maintenance 2018/19		1	19,107.19	э.	19,107.19
				Subtotal		19,107.19	÷	19,107.19
	sset Number: 0029022 - North Branch Road					10000		Test Ci
C	P 029681 North Branch rd premix patching	005467	Maintenance 2018/19		1.	1,853.54		1.853.54
2				Subtotal		1,853.54		1,853.54
	sset Number: 0029075 - Nystrom Duffey Road	005467	Maintanana 0040/40			0.404.00		0 404 00
0	P.028516 Nystrom Duffey Rd - HP defects	005467	Maintenance 2018/19	Subtotal	1.	9,124.88 9,124.88		9,124.88
	sset Number: 0029143 - Oaky Creek Back Road			Subtotal		2,124.00		9,124.00
	P.028757 Oaky Creek Back Rd - Medium Grade	005467	Maintenance 2018/19		4	7,688.86	- N	7,688.86
	the second stand stand and the mediate range		The second second	Subtotal		7,688.86		7,688.86
A	sset Number: 0029216 - Old Chelmsford Road					.1.00100		
		005467	Maintenance 2018/19		1	2.337.44	I.;-	2,337,44
-	the second second second second here	1.20 1.00		Subtotal		2,337.44		2,337.44
A	sset Number: 0029234 - Old Esk North Road							
0	P.028836 Old Esk North rd Clean and reshape drain	005467	Maintenance 2018/19		1_	9.219.78	-	9.219.78
				Subtotal		9,219.78		9,219.78
	sset Number: 0029258 - Old Esk Road							
	P.028984 Old Esk Road B/Butt- Jet patch	005467	Maintenance 2018/19		- 4	1,023.98	-	1,023.98
-	P.029071 Old Esk Road - Drainage other	005467	Maintenance 2018/19		1	3.040.73		3,040.73
	P.029075 Old Esk rd - Remove tree	005467	Maintenance 2018/19		4	869.86		869.86
	P.029092 Old Esk Rd B/Bull - Jet Patch	005467	Maintenance 2018/19		1	2.028.09	7	2.028.09
C	P.029986 Call Out Old Esk Road Blackbull	005467	Maintenance 2018/19		1_	164.16		164,16
	real Number 0020224 Old Diffe Dames Doord			Subtotal		7,126.82	1.1	7,126.82
	sset Number: 0029324 - Old Rifle Range Road P.028749 Old Rifle Range Road, Blocked culvert	005467	Maintenance 2018/19		× .	P70 04		670.04
5	r 1020145 Old Rille Range Road, Blocked curver	000467	Mannenance 2018/19	Subtotal		672.84		672.84
A	sset Number: 0022132 - Old Station Road			sandun		012:04		07 2.04
	P.028753 Old Station Rd - Medium Grade	005467	Maintenance 2018/19		4	6,626.59	~	6,626.59
-				Subtotal		6,626.59	12	6,626.59
A	sset Number: 0029333 - Old Taabinga Road					11. 46144		Aleraige
	P.028481 Old Taabinga Rd - HP repair	005467	Maintenance 2018/19		1	6,993.99		6.993.99
	P.028742 Old Taabinga Road Boom Mowing	005467	Maintenance 2018/19		î.	1,193.54		1,193.54
ľ	a second s		Contraction designed	Subtotal		8,187.53		8,187.53
A	sset Number: 0029340 - Old Wondal Road							
0	P.028523 Old Wondal Road premix patching	005467	Maintenance 2018/19		1	5,431.87		5,431.87
	P.028573 Old Wondal Rd - HP defects	005467	Maintenance 2018/19		4	20.144.30	-	20.144.30
	P.028575 Old Wondal Rd - HP defects	005467	Maintenance 2018/19		1	14,093.98		14,093,98
0	P.026586 Old Wondai Rd - Med Grade	005467	Maintenance 2018/19		1	13,754.20	-	13,754.20
	P.028666 Old Wondia rd Jelpatching	005467	Maintenance 2018/19		1	5,030.81		5,030.81
	P.028788 Old Wondal Road - Repair Scour	005467	Maintenance 2018/19	Subtotal	1_	10.442.90 68,898.06		10,442,90 68,898.06

Road Mainmoorn Expendition Report

as at 30 November 2016

Page 11 | 17

Task Task Description	Code	Project Description		%Allocation	9	TO Actuals C	VTD ommitments	ACTUALS
sset Number: 0029374 - Old Yarraman Road DP.028971 Old Yarraman Rd HP scours & potholes	005467	Maintenance 2018/19	Subtotal		1	2.210.28	468.00	2.678.2
Asset Number: 0035964 - Oliver Bond Street DP.029059 Oliver bond st sign repair	005467	Maintenance 2018/19	Cubbible		1	96.91 95.91	-	96.9 96.9
sset Number: 0039617 - Outridge Street OP.028524 Outridge Street premix patching	005467	Maintenance 2018/19	Subtotal		i	1,589.15		1,589.1
sset Number: 0029412 - Paines Road 0P.028828 Paines Rd - Med Grade	005467	Maintenance 2018/19	Subtotal		1	1,589.15		1,589.1
Asset Number: 0029436 - Parishs Road DP.029971 Parishs Road - HP Defects	005467	Maintenance 2018/19	Subtotal			7,918.48 2,795.95		7,918.4 2,795.9
Asset Number: 0029478 - Pates Road			Subtotal		<u></u>	2,795.95		2,795.9
DP.029397 Pates Road Storm 11/10 DP.029464 Pates Road Supervision	005467 005467	Maintenance 2018/19 Maintenance 2018/19	Subtotal		1	0.00		
Asset Number: 0029481 - Paul Holznagel Road DP.029076 Paul Holznagel Road - Spot maintenance	005467	Maintenance 2018/19	Subtotal		1	6.526.43 6,526.43	-	6.526.4 6,526.4
sset Number: 0029551 - Pedersons Road P.029582 Pederson Road - HP Defect	005467	Maintenance 2018/19			1	542.56		542.5
sset Number: 0036005 - Perkins Street 0P.029359 Perkins st signage	005467	Maintenance 2018/19	Subtotal		1	542.56 186.80		542.5
Asset Number: 0022139 - Peron Road OP.030016 Call out Peron Road	005467	Maintenance 2018/19	Subtotal			186,80 266,43	14	186.8 266.4
Asset Number: 0029564 - Perrett Road			Subtotal		1	266.43	- 3	266.4
OP.028968 Perrett Rd HP pothole repair	005467	Maintenance 2018/19	Subtotal		1	1,916.37 1,916.37	÷	1,916.3
0P.029319 Peterson Drive - Rural Addressing 0P.029398 Peterson Road - storm 11/10	005467 005467	Maintenance 2018/19 Maintenance 2018/19			1	66.46 0.00	12	66.4
P.029465 Peterson Road Supervision	005467	Maintenance 2018/19	Subtotal		'	0.00 66,46		66.4
P.028758 phipps street east repair drains	005467	Maintenance 2018/19	Subtotal		1	16,794.16 16,794.16	<u></u>	16,794. 16,794.
isset Number: 0039010 - Pine Street P.029655 Pine street Blackbult- Jel patch	005467	Maintenance 2018/19	Subtotal		1	761.06	:	761.0
isset Number: 0029623 - Pointons Road DP.028862 Pointons Road Medium Grade	005467	Maintenance 2018/19	Subtotal		1_	25.223.74		25,223.3
Asset Number: 0022145 - Pool Street 0P.029714 Pool Street- Pre-mix	005467	Maintenance 2018/19			1	562.18		562.1
set Number: 0036131 - Pound Street	005467	Maintenance 2018/19	Subtotal		1	562.18 43.669.99		43.669.9
0P.029176 Pound st replace missing bollards	005467	Maintenance 2018/19	Subtotal		i	542.60 44,212.59		542.0 44,212.5
Asset Number: 0036153 - Power Street DP.029931 Power st footpath repairs	005467	Maintenance 2018/19	Subtotal		1	245.28 245.28	- 1	245.3
Asset Number: 0036189 - Princess Court DP.028513 Princess Court Kerb repair	005467	Maintenance 2018/19	Subtotal		i	1.694.80	2	1,694.8
Asset Number: 0039640 - Pring Street DP.029164 Pring st no through rd	005467	Maintenance 2018/19			1	307.01		1,694.8
Asset Number: 0022148 - Quarry Road DP.029177 Quarry Rd - Rural Addressing	005467	Maintenance 2018/19	Subtotal		1	307.01	2	307.0
sset Number: 0029729 - Guires Road			Subtotal			27.43	-	27,4
VP.029659 Quires Road - Medium Grade Isset Number: 0029763 - Radunzs Road	005467	Maintenance 2018/19	Subtotal		-	140.47 140.47	909.09 909.09	1,049.5 1,049.5
P.029119 Radunzs road- Clean open drains P.029466 Randunzs Road Supervision	005467 005467	Maintenance 2018/19 Maintenance 2018/19	Subtotal		1_	3,205,32 0.00 3,205.32		3,205.
sset Number: 0036204 - Rae Street P.029607' Rae st signage	005467	Maintenance 2018/19			1 <u></u>	96.80		96.
sset Number: 0029812 - Rankins Road P.029644 Rankins Road - Tree Removal	005467	Maintenance 2018/19	Subtotal		1	96.80 657.46	-1	96. 657.
P.029646. Rankins Road - Medium Grade	005467	Maintenance 2018/19	Subtotal		1	1,551.95 2,209.41		1.551.
sset Number: 0029821 - Raymond Road P.028759 Raymond Road - sign repair	005467	Maintenance 2018/19	Subtotal		t	1.961.66 1,961.66		1.961.
Asset Number: 0029825 - Reagon Road DP.029483 Reagon Road Supervision	005467	Maintenance 2018/19	Subtotal		1	0.00		
ad Mainmonus Expenditure Report		as at 30 Novembry						Page 1

Task Task Description	Code	Project Description		%Allocation	YTD Actuals	Commitments	ACTUALS
sset Number: 0029885 - Red Hill Road		Markey Longitudes			and and a		
P.028755 Red Hill rd jetpatching	005467	Maintenance 2018/19		1	7,717.53	- 8 -	7.717.
P.029151 Red Hill Rd - HP spot maintenance	005467	Maintenance 2018/19		1	3.341.40		3.341.
			Subtotal		11,058.93		11,058.
sset Number: 0029907 - Red Tank Road		and a finishing					
P.029300 Red Tank Rd - Heavy Grade	005467	Maintenance 2018/19	53333	1	568.05		568.
			Subtotal		568.05		568.
sset Number: 0029954 - Redmans Road	000100	Mathematics South		5	6 0 10 77		
P.028626 Redmans Road spot gravel	005467	Maintenance 2018/19		4	6,948.77		6.948.
P.029231 Redmans Rd - Tree down on road	005457	Maintenance 2018/19		1	245.03	· · · · · · · · · · · · · · · · · · ·	245.
P.029361 Redmans rd signage	005467	Maintenance 2018/19		1	1,102.76		1,102.
P.029366 Redmans rd guideposts	005467	Maintenance 2018/19		1	2,950.11		2,950.
P.029472 Redmans Road storm 11/10	005467	Maintenance 2018/19		1	0.00	7	
P.029479 Redmans Road Supervision	005467	Maintenance 2018/19		1.	0.00		
			Subtotal		11,246.67	· · ·	11,246
sset Number: 0030015 - Redvale Road							
P.028588 Redvale Rd - Medium Grade	005467	Maintenance 2019/19		1	4,821,59		4,821
P.029494 Redvale Rd - Storm 11/10	005467	Maintenance 2018/19		1	0.00	e	
P.029504 Redvale Rd - Supervision	005467	Maintenance 2018/19		1	0.00		
			Subtotal		4,821.59		4,821,
set Number: 0030039 - Reedy Creek Road							
P.028787 Reedy creek rd Tree removal	005467	Maintenance 2018/19		3	1,576.49		1,576
P.029025 Reedy Creek Rd HP polhole repairs	005467	Maintenance 2018/19		1	2,180.69		2,180
P.029028 Reedy crk rd tree removal	005467	Maintenance 2018/19		1	350.87		350
			Subtotal		4,108.25		4,108
set Number: 0030102 - Reidys Road			and the second		ALCONTRACT.		
P.029147 Reidys Rd - Install sign as per attache	005467	Maintenance 2018/19		1	254.24		254
P.029320 Reidy's rd premix patching	005467	Maintenance 2018/19		4	10,473.10		10.473
increase compare pression parenting		maintenance to jorig	Subtotal		10,727.34		10,727
set Number: 0030187 - Remingtons Road			Subtotal		101121.04	Č	10,121
	005467	Malatanana 2010/10			1 200 00		1,362
P.029900 Remingtons Road - HP Defects	000467	Maintenance 2018/19	-		1,362.92	-	
the second second second second			Subtotal		1,362.92	•	1,362
set Number: 0036424 - Reservoir Street		water concerning					
P.028744 Reservoir st premix patching	005467	Maintenance 2018/19	6626		804.25		804
and the second se			Subtotal		804.25		804
set Number: 0030200 - Retschlag Road							
P.029138 Retschlag Road - Grading	005467	Maintenance 2018/19		1	6,961.95		6,961
P.029219 Retschlag Rd - Heavy grade	005467	Maintenance 2018/19		4	4,388.34		4,388
P.029220 Relschlag Rd Gravel supply & delivery	005467	Maintenance 2018/19		1	1.363.40	3.510.00	4.873
			Subtotal		12,713.69	3,510.00	16,223
set Number: 0030203 - Rex Schultzs Road							
P.029121 Rex Schultz Rd - Heavy Grade	005467	Maintenance 2018/19		1	4.279.63		4,279
P.029149 Rex Schultz Rd - Gravel supply & deliver	005467	Maintenance 2018/19		1	4,881.46		4,881
			Subtotal		9,161.09		9,161
set Number: 0022158 - Rickert Road							
P.028605 Ricket Road clean debris out of culvert	005467	Maintenance 2018/19		1	7,883.26		7,883
			Subtotal		7,883,26		7,883
sset Number: 0030209 - Ridge Road							
P.028902 Ridge Rd - Heavy Grade	005467	Maintenance 2018/19			13.668.63		13.668
P.028904 Ridge Rd - Gravel supply & delivery	005467	Maintenance 2018/19		1	10.584.01		10.584
P.028943 Ridge Road Drain Repair	005467	Maintenance 2018/19		1	7,982.79		7,982
Institute to be a second to the	2-31020	Attention and a second	Subtotal		32,235.43		32,235
set Number: 0030217 - Rippingale Street							2000
P.028599 Rippingale street street sweeping	005467	Maintenance 2018/19		1	1,150.79		1,150
inequal (approximation and an and an and an and an and an and an an an and an an an and an an an an an an an an	Sector.	induite an lei té	Subtotal		1,150.79		1,150
set Number: 0030226 - River Road			- Allocal		11.201.3		1,130
P.028669 River Road Sign	005467	Maintenance 2018/19		1	275.93	- T -	275
		Constitution and the second second			487.72	1.1	487
P.028791 River Rd Kingaroy Street Desil Spli	005467	Maintenance 2018/19					
P.028833 River rd jetpatching	005457	Maintenance 2018/19		1	2,361.93	2	2,361
P.028885 River rd premix patching	005467	Maintenance 2018/19		1	530.57		530
028995 River rd 1m depth marker	005457	Maintenance 2018/19		4	265.19	- n-	265
2.029289 River rd premix patching	005467	Maintenance 2018/19	and the second	1.	5,988,91	1.0	5,988
			Subtotal		9,910.25	(* ·	9,910
set Number: 0022164 - Roberts Road		4					
2.029468 Roberts Road Supervision	005467	Maintenance 2018/19	Edine ?	1	0.00	1 - CA-	
Contraction and and and			Subtotal				
set Number: 0030372 - Robin & Lee Road							
P.029411 Robin & Lee Rd Storm 11/10	005467	Maintenance 2018/19		1	0.00		
P.029469 Robin & Lee Rd Supervision	005467	Maintenance 2018/19		1	0.00		
			Subtotal		4	÷	
set Number: 0039684 - Rodney Street							
028654 Rodney St - Cut Footpath around powerpo	005467	Maintenance 2018/19		4	1.481.63	e .	1,481
P.029019 Rodney st repair school sign	005467	Maintenance 2018/19		4	81.80		81
			Subtotal		1,563.43	12	1,563
set Number: 0030384 - Royles Road							1142.0
2.029409 Royles Road Storm 11/10	005467	Maintenance 2018/19		1	0.00	1.1.1	
2.029469 Royles Road Storm 11/10 P.029467 Royles Road Supervision	005467	Maintenance 2018/19		4	0.00		
wayes in yies more supervision	000401	weinenence zu joi 19	Subtotal				
and Alivertany 0020205 December 2			Subtotal				
set Number: 0030395 - Runnymede Road	000100	and a second second			1111		124.4
9.028896 Runnymede rd - Seal pavement repair	005467	Maintenance 2018/19		1	3,938.67	2.4.1.	3,938
P.029137 Runnymede Road - Grading	005467	Maintenance 2018/19	Canal Ch	- 1	9,085.21	3.229.20	12,314
			Subtotal		13,023.88	3,229.20	16,253
The second s							
sset Number: 0000140 - Russell Lane P.029152 Russie Lane - Rural Addressing	005467	Maintenance 2018/19		1	99.77		99

Road Mainmonen Expenditum Report

as at 30 November 2016

Task Task Description	Project Code	Project Description		%Aliocation	YTD Actuals	ommitments	ACTUALS
sset Number: 0030441 - Ryan Reagon Road P.028838 Ryan Reagon Rd - HP Defects	005467	Maintenance 2018/19			1 4,645,45	912,60	5,558,
sset Number: 0030455 - Sakrzewski Road			Subtotal		4,645.45	912.60	5,558.
P.029175 Sakrzewski Rd - Install "No Through Rd	005467	Maintenance 2018/19			1 253.44		253.
sset Number: 0030467 - Sandy Ridges Road			Subtotal		253.44		253.4
P.029470 Sandy Ridges Road Supervision	005467	Maintenance 2018/19	4.000		10.00		
sset Number: 0022170 - Schloss Road			Subtotal		C 20		
P.029628 Schloss Rd - pothole Patch Various	005467	Maintenance 2018/19			1 288.34	141	288.
sset Number: 0039716 - Scott Street			Subtotal		288.34		288.
P.029023 Scotl st premix patching	005467	Maintenance 2018/19			1 2,552.81		2,552.
P.029107 Scott Street EdgeRepair	005467	Maintenance 2018/19			1 682,95	1	682.
P.029110 Dalby Street - Street Sweep P.029158 Scott St Benarkin- Line marking	005467	Maintenance 2018/19 Maintenance 2018/19			1 270.77 1 227.27	- E	270. 227.
P.029246 Scotts Street - scopurs in drains	005467	Maintenance 2018/19			1 1.282.98		1.282.
P.029657 Scott Street - Footpath Repairs	005467	Maintenance 2018/19			1 4.519.20	32.73	4,551.
P.029713 Scott st - Benarkin - Pavers	005467	Maintenance 2018/19			1 885.56		885.
P.029978 Scott Street - Installation of signs	005467	Maintenance 2018/19	Subtotal		1 492.32 10,913.86	32.73	492.
set Number: 0030675 - Scotts Lane	100000						
P.029032 Scotts Lane - HP Defects	005467	Maintenance 2018/19	Subtotal		1 8.708.49 8,708.49	-	8,708
set Number: 0022172 - Selby Lane			1.000				
P.028501 Selby Lane trim trees for sight distance P.029566 Selby Lane spot Maintenance	005467	Maintenance 2018/19 Maintenance 2018/19			1 116.79 1 7.269.53		116.
weare can't rais shor wanteusuce	000407	wannenance 2016/19	Subtotal		7,386.32		7,386.
set Number: 0039031 - Selection Lane	000000	-					
P.029968 Selection Lane - Heavy Grade P.029972 Selection Lane - Gravel supply & deliver	005467	Maintenance 2018/19 Maintenance 2018/19			1 2.960.90 1 2.209.30	1,755.00	2,960
	V. and a	A CONTRACTOR OF A CONTRACTOR A	Subtotal		5,170.20	1,755.00	6,925.
set Number: 0030687 - Semgreens Road 2.029415 Semgreens Road Storm 11/10	005467	Maintenance 2018/19			t 0.00	2.0	
2.029461 Semgreens Road - Supervision	005467	Maintenance 2018/19			1 0.00	- 3-	
and the second second second			Subtotal		*	~	
set Number: 0030754 - Siefert Street 2.028891 Siefert st Jetpatching	005467	Maintenance 2018/19			1 1.872.68		1.872
P.029557 Sienert st premix patching	005467	Maintenance 2018/19	5 1 1 1 1		1 981.15	- Y.	981
set Number: 0030758 - Silverleaf Road			Subtotal		2,854.03		2,854.
P.029095 Silverleaf Road - Pavement Repair	005467	Maintenance 2018/19			6,492,59	- 3	6,492
P.029125 Silverleaf rd premix patching	005467	Maintenance 2018/19			1 10,383.09		10,383
P.029270 silverleaf rd pothole patching	005467	Maintenance 2018/19			1 176.82		176
P.029358 Silverleaf Road - Storm 11/10 P.029417 Silverleaf Road - Supervision	005467	Maintenance 2018/19 Maintenance 2018/19			1 0.00		
P.029460 Silverleaf Road - Supervision	005467	Maintenance 2018/19			1 0.00		
P.029728 Silverleaf Road Potholes	005467	Maintenance 2018/19	-		1 10.895.26	570.23 570.23	11.465
set Number: 0030836 - Simpsons Road			Subtotal		27,947.76	570.23	28,517.
P.028668 Simpsons Rd Signs	005467	Maintenance 2018/19	Same		1 225.35	3	225
set Number: 0030855 - Slaters Road			Subtotal		225.35		225.
P.029090 Slaters rd premix patching	005467	Maintenance 2018/19	. ctarate		11,090.97		1,090
set Number: 0030875 - Sloans Road			Subtotal		1,090.97	3	1,090
P.029477 Sloans Road Storm 11/10	005467	Maintenance 2018/19			1 0.00		
P.029481 Sloans Road Supervision	005467	Maintenance 2018/19			10.00	2	
set Number: 0030878 - Smith Road			Subtotal		•	4	-
2.029277 Smilh Road - HP Defects	005467	Maintenance 2018/19			1 3.885.17	- R.C.	3.885
P.029311 Smith Road - Tree Removal	005467	Maintenance 2018/19	Subtotal		4,265.12		379
set Number: 0039779 - Smith Street			anototal		4,200.12		4,200
P.028760 Smith Street - Signage repairs	005467	Maintenance 2018/19			1 425.54		425
set Number: 0030899 - Smiths Road			Subtotal		425.54		425
029414 Smiths Road Storm 11/10	005467	Maintenance 2018/19			1 0.00	÷.	1.1
P,029458 Smiths Road - Supervision	005467	Maintenance 2018/19	Subtotal		10.00	2	
set Number: 0036645 - Somerset Street			autoual				
9.028613 Somerset St Kingaroy Signage	005467	Maintenance 2018/19			1 135.65		135
P.028785 Somerset st pavement repair P.029060 Somerset st pavement repair	005467 005467	Maintenance 2018/19 Maintenance 2018/19			1 8,049,04 1 13,743,13	- 0 -	8,049 13,743
2.029288 Somersel premix patching	005467	Maintenance 2018/19			1 860.42	-	860
			Subtotal		22,788.24		22,788
set Number: 0030968 - Speedwell School Road P.028922 Speedwell School Rd - Repair Sep Pipe	005467	Maintenance 2018/19			1 3,070.55		3,070.
			Subtotal		3,070.55		3,070.
set Number: 0030971 - Spencers Road 2.028662 Spencers road clean out culverts	005467	Maintenance 2018/19			1 1,370,46		1,370
Correct Shelloers load clean on chivel?	003401	wantenence zo 10/19	Subtotal		1,370.46		1,370
set Number: 0030984 - Sportsground Road	005157	Mathias in the second					
P.028462 Sports Ground Rd - Hp defects P.029501 Sportsground Rd - Supervision	005467	Maintenance 2018/19 Maintenance 2018/19			1 6.899.35 1 0.00	0	6,899.
		A CONTRACTOR OF CALL	Subtotal		6,899.35		6,899.
d Mainmoons Expenditure Report		as at 30 November	2010				Page

Task Task Description	Project Code	Project Description		%Allocation	YTD Actuals	YTD commitments	ACTUALS
sset Number: 0036717 - St Josephs Passover P.029371 St Josephs passover signage	005467	Maintenance 2018/19			231.28		231.28
P.029371 St Josephs passover signage	000467	Maintenance 2010/19	Subtotal		231.28		231.28
set Number: 0031015 - Staines Road							
028502 Staines Rd - Hp defects	005467	Maintenance 2018/19		1	2.710.57		2.710.57
		The second s	Subtotal		2,710.57		2,710.57
set Number: 0037905 - Stephens Street East							
P.029630 Stephens St East - Pothole Patch Various	005467	Maintenance 2018/19		1	412.42		412.42
			Subtotal		412.42		412.42
sset Number: 0037920 - Stephens Street West							
P.028587 Stephen Street West - Repair Sign	005467	Maintenance 2018/19		1_	281.44		281.44
			Subtotal		281,44		281.44
sset Number: 0031055 - Stonelands Road							
P.028614 Stonelands Rd Signage	005467	Maintenance 2018/19	Subtotal		1,132.12		1,132,12
sset Number: 0031129 - Stuart Valley Drive			Suprotai		1,192.12	0	1,132.12
P.028980 Stuart Valley Jetpatching	005467	Maintenance 2018/19		1	3,748.17		3,748,17
P.028993 Stuart Valley drive guidepost	005467	Maintenance 2018/19		1	251.22		251.22
P.029416 Stuart Valley Drive Storm 11/10	005467	Maintenance 2018/19		1	0.00	4	-
P.029456 Stuart Valley Drive - Supervision	005467	Maintenance 2018/19		1	0.00		÷
	Contract of the second		Subtotal		3,999.39	- A-	3,999.39
sset Number: 0031142 - Stubbs Armstrong Road							
P.028886 Stubbs Armstrong Road - Separated Pipe	005467	Maintenance 2018/19		1	2,129.45	(v)	2,129.45
			Subtotal		2,129.45		2,129.45
sset Number: 0031180 - Sutherland Drive							
P.029610 Sutherland Drive - Jet patch	005467	Maintenance 2018/19	5.22 A 1	1_	1,933.58		1,933.58
The second s			Subtotal	1.1.1.1.1	1,933.58		1,933.58
sset Number: 0031197 - Swenson Road	111112	The second second					
P.029495 Swenson Rd - Storm 11/10	005467	Maintenance 2018/19		1	0.00	16	-
P.029505 Swensons Rd - Supervision	005467	Maintenance 2018/19	Prise	1_	0.00		
net Number 0024244 Tenderlands Cabert Bard			Subtotal		×.	5	-
sset Number: 0031211 - Tanduringie School Road	005467	Maintenance 2018/19		- ÷.	070 77	- A -	270.77
P.028602 Tanduringle school road street sweeping	000407	maintenance 2018/19	Subtotal	<u> </u>	270.77		270.77
sset Number: 0031237 - Tarong Yarraman Road			Subiotai		210.77		2/0.11
P.028837 Tarong Yarraman Road - HP Defect	005467	Maintenance 2018/19		1	3.033.74	351.00	3,384.74
- S20007 Taking Tahaman Koad - The Delect	000407	Wantenance 2010/13	Subtotal		3,033.74	351.00	3.384.74
sset Number: 0036860 - Tessmanns Road			Shorotai		0,000.14	551.00	0,004.14
P.028780 Tessemans Rd Boom Mowing	005467	Maintenance 2018/19		1	1,338.01		1.338.01
		and the second second	Subtotal		1,338.01		1,338.01
sset Number: 0031374 - Tigells Road					1470.004		(ACCOUNTS)
P.029496 Tigells Rd - Storm 11/10	005467	Maintenance 2018/19		1	0.00		100
P.029506 Tigells Rd - Supervision	005467	Maintenance 2018/19		1	0.00		
			Subtotal				1.0
sset Number: 0022193 - Tim Shea Creek Road							
P.028935 Tim Shae Creek Rd burnt tree on roadside	005467	Maintenance 2018/19		1	325.40	909.09	1.234.49
			Subtotal		325.40	909.09	1,234.49
sset Number: 0031407 - Tingoora Chelmsford Road		Disco Canie			Verges .		100000
P.029964 Tingoora Chelmsford rd jetpatcher	005467	Maintenance 2018/19	6.000	1_	1,211.27		1,211.27
and a second a second as a			Subtotal		1,211.27		1,211.27
sset Number: 0031506 - Transmitter Road	Section.						
P.028566 Transmitter Rd - HP defects	005467	Maintenance 2018/19	minister	1_	8,181.90		8,181.90
sset Number: 0031547 - Trentham Lane			Subtotal		8,181.90	•	8,181.90
P.029982 Trentham Lane - Drain scour	005467	Maintenance 2018/19			1.084.22		1.084.22
P.023302 Treffinalli Lane - Drain Scoul	000407	wainterrance 2010/13	Subtotal		1.084.22		1.084.22
sset Number: 0036919 - Trussell Street			autoral		1,004.22		1,004.22
P.029930 Trussell st footpath repair	005467	Maintenance 2018/19			116.95	1.6-	116.95
			Subtotal	1.00	116.95		116.95
sset Number: 0031584 - Underwoods Road							
P.028798 Underwoods Rd - Medium Grade	005467	Maintenance 2018/19		1	7,375.68		7,375.68
	1000		Subtotal	1	7,375.68	- 2	7,375.68
sset Number: 0031594 - Ushers Road			0.000				
P.028631 Ushers Rd - Medium Grade	005467	Maintenance 2018/19		1	20,817.01		20,817.01
			Subtotal		20,817.01	· 2 ·	20,817.01
sset Number: 0036955 - Venman Street							
P.029078 Venman st premix patching	005467	Maintenance 2018/19	22.00	1	335.64		335.64
			Subtotal		335.64	÷	335.64
sset Number: 0031626 - Walkers Road		Sector States		1.00	June 2		
P.028765 Walkers Road -grading	005467	Maintenance 2018/19		1	19,325.48		19,325,48
P.028767 Walkers Road - supply & deliver gravel	005467	Maintenance 2018/19	enterer.	14	15,854.06		15,854.06
sset Number: 0031633 - Walsh Road			Subtotal		35,179.54		35,179.54
P.029418 Walsh Road Storm 11/10	005467	Maintenance 2018/19		1	0.00		1.1
P.029418 Walsh Road Storm 11/10 P.029656 Walsh Rd - Rural Addressing	005467	Maintenance 2018/19 Maintenance 2018/19		1	27.42		27.42
	000401	wannenance 2016/13	Subtotal		27.42		27.42
sset Number: 0036988 - Warren Truss Drive			Sumoral		21.42	0	21.42
P.029004 Warren Truss drive replace r curve	005467	Maintenance 2018/19			123.74		123.74
transat manan mas anye replace i cuive			Subtotal		123.74		123.74
			- a ground				12.0014
set Number: 0037016 - Waterview Drive					1.516.41		1.516.41
sset Number: 0037016 - Waterview Drive P.028821 Waterview Drive - HP Defect	005467	Maintenance 2018/19					
	005467	Maintenance 2018/19	Subtotal		1,516.41		1,516.41
ssef Number: 0037016 - Waterview Drive P.028821 Waterview Drive - HP Defect sset Number: 0037021 - Watt Street	005467	Maintenance 2018/19	Subtotal				
P.028621 Waterview Drive - HP Defect	005467	Maintenance 2018/19 Maintenance 2018/19	Subtotal	1		1	

Road Manminus Expanditure Report

as at 30 November 2016

Task Task Description	Project Gode	Project Description	9	Allocation	YTD Actuals	YTD Commitments	ACTUALS
sset Number: 0031730 - Wattlegrove Road	SIGNE:	helling and head had			16314		10.557
P.028656 Wattlegrove Road tree mulching	005467	Maintenance 2018/19		1	977.30	~	977.3
P.029183 Wattlegrove road drainage	005467	Maintenance 2018/19		1	2.288.43	~	2,288.4
P.029636 Wattlegrove Road - Clean Drains P.029725 Wattlegrove Road - Medium Grade	005467	Maintenance 2018/19 Maintenance 2018/19		1	15,053,33 37,330,85		15,053.3 37,330.8
P.030017 Wattlegrove road drainage	005467	Maintenance 2018/19			1,466.66	- 2-	1,466.6
Planegiove toad drawage	00.0407	Mainenance 2010/13	Subtotal		57,116.57	- 10-	57,116.5
sset Number: 0037042 - Webster Street P.029006 Webester st giveway signs	005457	Maintenance 2018/19		1	265.43		265.4
and the second states and the second states and the	003451	Within Briance 20 10/13	Subtotal	- 1	265.43		265.4
sset Number: 0031860 - Weeks Road							
P.029118 Weeks Road Boom Mowing	005467	Maintenance 2018/19		1	3,356,95		3,356,9
P.029143 Weeks rd clean out drains	005467	Maintenance 2018/19 Maintenance 2018/19		1	5.949.44	•	5,949.4
P.029442 Weeks Road Storm 11/10	005467	Maintenance 2018/19 Maintenance 2018/19		1	0.00		
P.029453 Weeks Road - Supervision	000467	Maintenance 2018/19	Subtotal	2	9,305.39		9,306.3
sset Number: 0031889 - Weens Road							
P.029103 Weens Road Shoulder Resheeling	005467	Maintenance 2018/19	Subtotal	-	4,391.77 4,391.77		4.391.7 4,391.7
sset Number: 0031965 - Wellers Road							
P.028661 Wellers Road Signage	005467	Maintenance 2018/19	Subtotal		379.35		379.3
sset Number: 0032083 - West Goolabunia Road	004045	and a subscription			are the set		
P.029446 West Coolabunia Road storm 11/10 P.029452 West Coolabunia Road - Supervision	005467	Maintenance 2018/19 Maintenance 2018/19		1	0.00		
P.029452 West Coolabulha Road - Supervision	000407	Maintenance 2010/15	Subtotal	· -	-		
sset Number: 0037064 - West Street	heni	Trans. Salar					174243
P.028486 West street spot maintenance	005467	Maintenance 2018/19			1.985.39	1	1,985.3
P.028884 West st premix patching	005467	Maintenance 2018/19		1	3,368.25	1	3,368.2
P.029556 West st premix patching	005467	Maintenance 2018/19			4.257.59		4.257.0
P.029970 West st 80kim speed sign	005467	Maintenance 2018/19	Subtotal		501.56		501.
sset Number: 0032097 - West Wooroolin Road			and the second				
P.028539 West Wooroolin Road - Shoulder Spot Mai		Maintenance 2018/19		1	9.235.55		9,235.5
P.028665 West Wooroolin silt removal	005467	Maintenance 2018/19	Subtotal	1_	4,392.98	- ×	4,392.9
sset Number: 0032177 - Wheatlands Loop Road			Subtotal		13,628.53		13,628.5
P.028598 Wheatlands Loop Road street sweeping	005467	Maintenance 2018/19		- 1 <u>-</u>	135.39		135.3
sset Number: 0022201 - Whelan Street			Subtotal		135.39		135.3
P.029518 Whelan St - Name Blade	005467	Maintenance 2018/19		1	334.84		334.8
			Subtotal	100	334.84	13	334,8
sset Number: 0032201 - Whitaker Road P.029514 Whitakers rd - Remove trees	005467	Maintenance 2018/19			145.17		145.1
P.023314 Whitekers Id - Kelhove liees	003467	Maintenance 2010/13	Subtotal		145.17		145.1
sset Number: 0032204 - Whiterock Road							
P.028628 Whiterock Rd - HP defects	005467	Maintenance 2018/19		1	858.60	-	858.6
P.029449 Whiterock Road storm 11/10	005467	Maintenance 2018/19		1	0.00	1	
P.029450 Whiterock Road - Supervision	005467	Maintenance 2018/19		4	0.00	•	
P.029654 Whiterock Road - Medium Grade	005467	Maintenance 2018/19	Subtotal	- 1	7.209.43		7.209.
sset Number: 0022202 - Wickham Street							
P.028594 Wickham st lane way pothole repairs	005467	Maintenance 2018/19		1	356.07		356.0
P.028994 Wickham st giveway sign	005467	Maintenance 2018/19	Subtotal	- t-	112.82		112.
sset Number: 0032266 - Wiedens Road			Scolotar		400.03		400.
P.029444 Wiedens Road Storm 11/10	005467	Maintenance 2018/19		1	0.00	1.4	
P.029451 Wiedens Road - Supervision	005467	Maintenance 2018/19	Subtotal	1	0.00		
sset Number: 0032273 - Wilkes Road			Subtotal				
P.029160 Wilkes Rd - install signs	005467	Maintenance 2018/19	54141	1_	492.05		492.0
sset Number: 0037131 - William Street			Subtotal		492.05	1	492.0
P.028558 William street sub soil drainage	005467	Maintenance 2018/19		1	4,232.88	14	4,232.8
P.028919 William st premix patching	005467	Maintenance 2018/19		1	3.331.77	4	3,331.1
P.029007 William st giveway sign	005467	Maintenance 2018/19		1	550.15	÷	550.
P.029341 William st signage	005467	Maintenance 2018/19		1	66.30		66.
and Number 0022275 William Webber Band - Ing	north Cloums	East Dood shares of hus	Subtotal	1004	8,181.10	× .	8,181.
sset Number: 0032276 - William Webber Road - for P.028596 William Webber Road	005467	Maintenance 2018/19	0-0100011 10/3/Z	1-	203.08		203.
			Subtotal		203.08	12	203.0
sset Number: 0022204 - Williams Road P:029186 Williams Road - Clean open drains	005467	Maintenance 2018/19		1	9,949,13		9,949.1
	and the second		Subtotal	-	9,949.13	· · · ·	9,949.
sset Number: 0032380 - Wilsons Road P.028459 Wilsons Rd - HP's repaired	005467	Maintenance 2018/19			24,629,81		
P.028459 Wilsons Road Street Sweeping	005467	Maintenance 2018/19 Maintenance 2018/19			24,629,81 270,77	30	24,629.8 270.7
P.028597 Wilsons Road Street Sweeping P.028604 Wilson Rd - Medium Grade	005467	Maintenance 2018/19 Maintenance 2018/19		1	20.953.53	5	20,953.0
P.029502 Wilsons Rd - Supervision	005467	Maintenance 2018/19 Maintenance 2018/19		1	20,953,53	4	20,903,0
the second s	1000		Subtotal	1	45,854.11		45,854.
sset Number: 0037217 - Windsor Circle	005467	Maintenance 2018/19			475.07		475.
		Manual and 50 10/13	Subtotal	2-	475.07	4	475.0
P.028982 Windsor circle premix patching							
sset Number: 0032464 - Wingfields Road		finite constants					1
a first state of the second state of the secon	005467	Maintenance 2018/19	Subtotal	1_	2,587.80		2,587.

		Code	Project Description		%Allocation	YTD Actuals	ommitments	ACTUALS
Asset Number: 0032503 - Wittman	Road	all cardinal	To be being the			1.0		
OP.029497 Wittman Rd - Storm 11		005467	Maintenance 2018/19		1	0.00		
OP.029507 Wittman Rd - Supervis	ion	005467	Maintenance 2018/19	Subtotal	d.	0.00	- E	
Asset Number: 0032522 - Wittons	Read			Subtotal		<i></i>	-	
OP.029992 wittons rd tree removal		005467	Maintenance 2018/19		1	305.18		305.1
				Subtotal		305.18		305.1
Asset Number: 0032533 - Wolff Re	oad							
OP_028740 Wolff Rd - Medium Gra	de	005467	Maintenance 2018/19		1	3,442.91	1.	3.442.9
	and and a			Subtotal		3,442.91	14 A	3,442.9
Asset Number: 0032544 - Woltman		005467	Maintananaa 2040/40			24 007 76		34 007 7
OP.028829 Woltmanns Rd - Med C	srade	005467	Maintenance 2018/19	Subtotal	1	34,007.76		34,007.7
Asset Number: 0032576 - Wooder	Hut Road			Subtotal		04,001.10		54,001.1
OP.029235 Wooden Hut Rd - remo		005467	Maintenance 2018/19		1	309.60		309.6
				Subtotal	1	309.60		309.6
Asset Number: 0032643 - Woollet			Marchen Tarth Araban			distant.		Cartania -
OP.028876 Woollells Road - Repa	ir Separated Pipes	005467	Maintenance 2018/19		1	2,817.18	. * .	2,817,1
Asset Number: 0032653 - Wooroo	under Dand			Subtotal		2,817.18		2,817.1
OP.029094 Wooroonden Rd - Rep		005467	Maintenance 2018/19			5.290.60		5,290.6
or location wood of the rep	an ocharmen bibes	000107	Indiffernative 20 (0/13	Subtotal		5,290.60	.54	5,290.6
Asset Number: 0032698 - Wyatts I	Road			C.L.C. M. CO.		part of c		Chest and
DP.028934 Wyatts Road HP repair	rs	005467	Maintenance 2018/19		4	2,598.41	1.4	2,598,4
OP.029372 Wyatts rd signage		005467	Maintenance 2018/19		- 1	151.80		151.8
A THINK AND A THINK AND A THINK AND A	and the second se			Subtotal		2,750.21	•	2,750.2
Asset Number: 0037251 - Youngn								
OP.029239 Youngman St - Repair	60km/nr sign	005467	Maintenance 2018/19	Subtotal	1.	311.03		311.0
Assel Number: 0032714 - Youngn	nane Road			Subtotal		311.03		311.0
OP.029637 Youngmans Road - Me		005467	Maintenance 2018/19		1	31.578.73		31,578.7
er verseter i sensene offense off	10003107003	699.65	Transforming a sector 13.	Subtotal		31,578.73		31,578.7
				Subtotal		2,181,005.61	40,669.78	2,221,675.3
Work Orders Not Linked to Asset OP.028463 Traffic Control	5	EXTPUR	0000097435			224.62		
OP.028478 North Slashing		WONDSTO				38,272.95		
OP.028479 South Slashing		LAB100	RLAB			23.257.39		
DP 028480 Central Slashing		LAB100	RPLT			11,826.15		
OP.028482 Kingaroy Street Banne	er:	LAB100	RSUP			3,679.26		
OP.028489 Blackbult Township Str		LAB524.2	RPLT			2.978.51		
OP.028490 NanangoTownship Str	eet Sweeping	LAB100	RPLT			11,575.61		
OP.028491 Proston Township Stre	el Sweeping	LAB100	RPLT			1,963.12		
OP.028492 Murgon Township Stre		LAB523.1	RPLT			8,935.55		
OP.028493 Wondai Township Stre	et Sweeping	LAB100	RPLT			5,144,72		
OP.028494 Wooroolin Township S		LAB100	RPLT			406.16		
OP 028495 Tingoora Township Str	reet Sweeping	LAB100	RPLT			406.16 473.85		
OP 028495 Tingoora Township Str OP 028496 Memerambi Township	reet Sweeping Street Sweeping	LAB100 LAB100	RPLT			406.16 473.85 203.08		
OP.028495 Tingoora Township Str OP.028496 Memerambi Township OP.028497 Kumbia Township Stre	reet Sweeping Street Sweeping let Sweeping	LAB100 LAB100 LAB100	RPLT RPLT RPLT			406.16 473.85 203.06 2,098.50		
OP 028495 Tingoora Township Str OP 028496 Memerambi Township OP 028497 Kumbia Township Stre OP 028498 Kingaroy Township Str	reet Sweeping Street Sweeping ret Sweeping reet Sweeping	LAB100 LAB100 LAB100 LAB523.1	RPLT RPLT RPLT RPLT			406.16 473.85 203.08 2,098.50 28,678.31		
OP.028495 Tingoora Township Str OP.028496 Memerambi Township OP.028497 Kumbia Township Str OP.028498 Kingaroy Township Str OP.028630 Haly Creek Road Rura	reet Sweeping Street Sweeping reet Sweeping reet Sweeping al addressing	LAB100 LAB100 LAB100 LAB523.1 WONDSTO	RPLT RPLT RPLT RPLT RFRSUR			406.16 473.85 203.08 2,098.50 28,678.31 72.41		
OP 028495 Tingoora Township Str OP 028496 Memerambi Township OP 028497 Kumbia Township Stre OP 028498 Kingaroy Township Str OP 028630 Haly Creek Road Rural a OP 028641 Hamilton Road Rural a	reet Sweeping Street Sweeping reet Sweeping al addressing addressing	LAB100 LAB100 LAB100 LAB523.1 WONDSTO WONDSTO	RPLT RPLT RPLT RPLT RFRSUR RFRSUR			406.15 473.85 203.08 2,098.50 28,678.31 72.41 99.84		
OP 028495 Tingoora Township Str OP 028496 Memerambi Township OP 028497 Kumbia Township Str OP 028498 Kingaroy Township Str OP 028630 Haly Creek Road Rura OP 028641 Hamilton Road Rura Ia OP 02820 Navy Bean Road Rura	reet Sweeping Street Sweeping reet Sweeping al addressing addressing addressing	LAB100 LAB100 LAB100 LAB523.1 WONDSTO	RPLT RPLT RPLT RPLT RESUR RESUR RESUR			406.16 473.85 203.08 2,098.50 28,678.31 72.41		
OP 028495 Tingoora Township Str OP 028496 Memerambi Township OP 028497 Kumbia Township Stre OP 028498 Kingaroy Township Str OP 028498 Kingaroy Township Str OP 028630 Haly Creek Road Rural a OP 028641 Hamilton Road Rural a OP 028720 Navy Bean Road Rura OP 029721 Iszlaub Road Rural A	reet Sweeping Street Sweeping reet Sweeping al addressing al Addressing al Addressing al Addressing	LAB100 LAB100 LAB100 LAB523.1 WONDSTO WONDSTO WONDSTO	RPLT RPLT RPLT RPLT RRSUR RFRSUR RFRSUR RFRSUR			406.16 473.85 203.06 2.098.50 28.678.31 72.41 99.84 99.77		
OP 028495 Tingoora Township Sir OP 028496 Memerambi Township OP 028497 Kumbia Township Sire OP 028498 Kingaroy Township Sir OP 028498 Kingaroy Township Sir OP 028630 Haly Creek Road Rural OP 028720 Navy Bean Road Rural OP 028721 Iszlaub Road Rural OP 028734 Manumbar Road Rural	reet Sweeping Street Sweeping het Sweeping al addressing al addressing al Addressing I Addressing I Addressing	LAB100 LAB100 LAB100 LAB523.1 WONDSTO WONDSTO WONDSTO	RPLT RPLT RPLT RPLT RRSUR RFRSUR RFRSUR RFRSUR			406.16 473.85 203.06 2,098.50 28,678.31 72.41 99,84 99,77 99,77		
OP 028495 Tingoora Township Str OP 028496 Memerambi Township OP 028497 Kumbia Township Stre OP 028498 Kingaroy Township Stre OP 028630 Haly Creek Road Rural a OP 028630 Haly Creek Road Rural OP 028720 Navy Bean Road Rura OP 028721 Iszlaub Road Rural Ad OP 028734 Manumbar Road Rura OP 028736 Broclehurst Rd - Rural	reet Sweeping Street Sweeping eet Sweeping eet Sweeping al addressing addressing ol Addressing I Addressing miaMalar Rd Addressing	LAB100 LAB100 LAB100 LAB523.1 WONDSTO WONDSTO WONDSTO WONDSTO	RPLT RPLT RPLT RPLT RSUR RSUR RSUR RSUR RSUR RSUP RSUP			406.16 473.85 203.08 2.0398.50 28.678.31 72.41 99.84 99.77 99.77 99.77 99.70 83.88 99.77		
OP.028495 Tingoora Township Str OP.028496 Memerambi Township OP.028497 Kumbia Township Stre OP.028498 Kingaroy Township Str OP.028498 Kingaroy Township Str OP.028630 Haly Creek Road Rural a OP.028720 Navy Bean Road Rural OP.028721 Iszlaub Road Rural OP.028734 Manumbar Road Rural OP.028776 Remove Iree. Coolabu OP.028776 Broclehurst Rd - Rural OP.028796 Wilsons rd calioul-Sink	reet Sweeping Street Sweeping het Sweeping eet Sweeping al addressing al addressing al Addressing I Addressing miaMalar Rd Addressing choles	LAB100 LAB100 LAB100 LAB523.1 WONDSTOI WONDSTOI WONDSTOI LAB213 WONDSTOI LAB212	RPLT RPLT RPLT RPLT RPLT RSUR RSUR RSUR RSUP RSUP RSUP RSUP RSUP			406.16 473.85 203.08 2.098.50 28.678.31 72.41 99.84 99.77 99.77 99.77 99.90 83.88 99.77 207.36		
OP 028495 Tingoora Township Str OP 028496 Memerambi Township OP 028497 Kumbia Township Str OP 028498 Kingaroy Township Str OP 028630 Haly Creek Road Rura OP 028630 Haly Creek Road Rura OP 028614 Hamilton Road Rural OP 028720 Navy Bean Road Rural OP 028721 Iszlaub Road Rural Ad OP 028731 Manumbar Road Rural OP 028730 Remove tree. Coolabu OP 028736 Broclehurst Rd - Rural OP 028739 Wilsons rd caloul-Sink OP 028822 Boole Road Rural Add	reet Sweeping Street Sweeping eet Sweeping a addressing al addressing al addressing dressing (dressing (dressing miaMalar Rd Addressing c holes ressing	LAB100 LAB100 LAB100 LAB523.1 WONDSTOI WONDSTOI WONDSTOI LAB213 WONDSTOI LAB212 WONDSTOI	RPLT RPLT RPLT RPLT RSUR RSUR RSUR RSUR RSUP RSUP RSUP RSUP			406.16 473.85 203.06 2.098.50 28.678.31 72.41 99.84 99.77 99.77 99.77 99.77 99.77 207.36 99.84		
OP 028495 Tingoora Township Str OP 028496 Memerambi Township OP 028497 Kumbia Township Str OP 028498 Kingaroy Township Str OP 028650 Haly Creek Road Rura OP 028650 Haly Creek Road Rura OP 028720 Navy Bean Road Rura OP 028721 Iszlaub Road Rural Ad OP 028734 Manumbar Road Rura OP 028736 Broclehurst Rd - Rural OP 028819 Wilsons rd calioui-Sink OP 028879 Aller Road - Rural Add OP 028879 Aller Road - Rural Add	reet Sweeping Street Sweeping et Sweeping and tessing and dressing and Addressing and Addressing and Addressing and Addressing choles tressing tressing	LAB100 LAB100 LAB100 LAB523.1 WONDSTOI WONDSTOI WONDSTOI WONDSTOI LAB213 WONDSTOI LAB212 WONDSTOI NANSTORE	RPLT RPLT RPLT RPLT RSUR RSUR RSUR RSUR RSUP RSUP RSUP RSUP			406.16 473.85 203.08 2.098.50 28.678.31 72.41 99.84 99.77 99.77 99.77 99.77 99.77 207.36 99.84 66.21		
OP 028495 Tingoora Township Str OP 028496 Memerambi Township OP 028497 Kumbia Township Stre OP 028498 Kingaroy Township Stre OP 028630 Haly Creek Road Rural a OP 028630 Haly Creek Road Rural OP 028720 Navy Bean Road Rural OP 028721 Iszlaub Road Rural Ad OP 028734 Manumbar Road Rura OP 028740 Remove tres. Coolabu OP 028766 Broclehurst Rd - Rural OP 028819 Wilsons rd caliout-Sink OP 028822 Boole Road Rural Add OP 028829 Allen Road - Rural Add OP 028882 Dugdell Road - Rural Add	reet Sweeping Street Sweeping est Sweeping est Sweeping al addressing al addressing al Addressing dessing choles choles ressing dressing dressing	LAB100 LAB100 LAB100 LAB523.1 WONDSTOI WONDSTOI WONDSTOI LAB213 WONDSTOI LAB212 WONDSTOI NANSTORE WONDSTOI	RPLT RPLT RPLT RPLT RRLT RSUR RSUR RSUR RSUP RSUP RSUP RSUP RSUP			406.16 473.85 203.08 2.098.50 28.678.31 72.41 99.77 99.77 99.77 99.77 99.90 83.88 99.77 207.36 99.84 66.21 99.83		
OP 028495 Tingoora Township Str OP 028496 Memerambi Township OP 028497 Kumbia Township Str OP 028498 Kingaroy Township Str OP 028498 Kingaroy Township Str OP 028630 Haly Creek Road Rura OP 028610 Hamilton Road Rural OP 028720 Navy Bean Road Rural AG 028721 Iszlaub Road Rural Ad OP 028734 Manumbar Road Rural OP 028736 Broclehurst Rd - Rural OP 028796 Broclehurst Rd - Rural OP 028879 Allen Road - Rural Ad OP 028879 Allen Road - Rural Ad OP 028879 Dugdell Road - Rural Ad OP 028892 Dugdell Road - Rural Ad OP 028892 Dugdell Road - Rural Ad	reet Sweeping Street Sweeping eet Sweeping reet Sweeping al addressing of Addressing of Addressing dressing h Addressing miaMalar Rd Addressing choles tressing dressing dressing bott bott	LAB100 LAB100 LAB523.1 WONDSTO WONDSTO WONDSTO WONDSTO WONDSTO LAB213 WONDSTO LAB212 WONDSTO LAB212	RPLT RPLT RPLT RPLT RSUR RSUR RSUR RSUP RSUP RSUP RSUP RSUP			406.16 473.85 203.06 2.098.50 28.678.31 72.41 99.84 99.77 99.77 99.77 99.77 99.77 99.77 99.77 99.77 99.77 99.80 83.88 99.77 207.36 99.84 66.21 99.83 2.031.63		
OP 028495 Tingoora Township Str OP 028496 Memerambi Township OP 028497 Kumbia Township Str OP 028498 Kingaroy Township Str OP 028498 Kingaroy Township Str OP 028630 Haly Creek Road Rura OP 028630 Haly Creek Road Rura OP 028721 Iszlaub Road Rural Ad OP 028721 Iszlaub Road Rural Ad OP 028734 Manumbar Road Rural Ad OP 028736 Broclehurst Rd - Rural OP 028819 Wilsons rd caloui-Sink OP 028829 Allen Road - Rural Ad OP 028829 Burnet Hway - Fire cal OP 028889 Burnet Hway - Fire cal OP 028889 Burnet Hway - Fire cal OP 028889 Burnet Hway - Fire cal OP 028892 Burnet Hway - Fire cal OP 028927 W Dugdel Road Rural Ad	reet Sweeping Street Sweeping eet Sweeping addressing addressing addressing addressing I Addressing dressing choies choie	LAB100 LAB100 LAB100 LAB523.1 WONDSTOI WONDSTOI WONDSTOI WONDSTOI LAB213 WONDSTOI NANSTORE WONDSTOI LAB213 WONDSTOI LAB213 WONDSTOI	RPLT RPLT RPLT RPLT RSUR RSUR RSUR RSUR RSUP RSUP RSUP RSUP			406.16 473.85 203.08 2.098.50 28.678.31 72.41 99.84 99.77 99.77 99.77 99.77 99.77 207.36 99.84 66.21 99.84 66.21 99.83 2.031.63 99.77		
OP 028495 Tingoora Township Str OP 028496 Memerambi Township OP 028497 Kumbia Township Stre OP 028498 Kingaroy Township Stre OP 028630 Haly Creek Road Rural OP 028630 Haly Creek Road Rural OP 028720 Navy Bean Road Rural OP 028720 Navy Bean Road Rural OP 028721 Iszlaub Road Rural Ad OP 028720 Remove tres. Coolabu OP 028730 Remove tres. Coolabu OP 028740 Broclehurst Rd - Rural OP 028819 Wilsons rd callou1-Sink OP 028829 Boole Road Rural Ad OP 028829 Boole Road Rural Ad OP 028829 Burnett Hway - Fire cal OP 029027 W Dugdell Road - Rural Ad OP 029026 East Nanango Grindst	reet Sweeping Street Sweeping eet Sweeping eet Sweeping addressing addressing addressing addressing addressing choles tressing dressing dessing Addressing lout Addressing addressing addressing addressing addressing addressing addressing addressing addressing addressing addressing	LAB100 LAB100 LAB100 LAB523.1 WONDSTO WONDSTO WONDSTO WONDSTO LAB213 WONDSTO LAB212 WONDSTO LAB213 WONDSTO LAB213 WONDSTO LAB213 WONDSTO	RPLT RPLT RPLT RPLT RSUR RSUR RSUR RSUR RSUR RSUP RSUP RSUP			406.16 473.85 203.08 2.098.50 28.678.31 72.41 99.84 99.77 99.77 99.77 99.90 83.88 99.77 207.36 99.84 66.21 99.83 2.031.63 99.77 99.84		
OP 028495 Tingoora Township Str OP 028496 Memerambi Township OP 028497 Kumbia Township Str OP 028498 Kingaroy Township Str OP 028498 Kingaroy Township Str OP 028630 Haly Creek Road Rura OP 028611 Hamilton Road Rural OP 028720 Navy Bean Road Rural AG 028721 Iszlaub Road Rural Ad OP 028731 Manumbar Road Rural OP 028734 Manumbar Road Rural OP 028740 Broclehurst Rd - Rural OP 028879 Milson Road Rural Ad OP 028879 Allen Road - Rural Ad OP 028879 Dugdell Road - Rural Ad OP 028892 Dugdell Road - Rural Ad OP 028892 Burnett Hway - Fire cal OP 028929 Burnett Hway - Fire cal OP 029027 W Dugdell Road Rural OP 029026 East Nanango Grindshi	reet Sweeping Street Sweeping test Sweeping reet Sweeping al addressing bl Addressing bl Addressing dressing trassing trassing trassing trassing blott Addressing one Rd Rural Address foressing	LAB100 LAB100 LAB100 LAB523.1 WONDSTOI WONDSTOI WONDSTOI WONDSTOI LAB213 WONDSTOI LAB212 WONDSTOI LAB212 WONDSTOI LAB213 WONDSTOI WONDSTOI WONDSTOI	RPLT RPLT RPLT RPLT RPLT RSUR RSUR RSUR RSUP RSUP RSUP RSUP RSUP			406.16 473.85 203.06 2.098.50 28.678.31 72.41 99.77 99.77 99.77 99.77 99.77 99.77 207.36 99.84 66.21 99.83 2.031.63 99.77		
OP 028495 Tingoora Township Str OP 028496 Memerambi Township OP 028497 Kumbia Township Str OP 028498 Kingaroy Township Str OP 028498 Kingaroy Township Str OP 028630 Haly Creek Road Rural OP 028630 Haly Creek Road Rural OP 028720 Navy Bean Road Rural OP 028721 Izzlaub Road Rural Ad OP 028734 Manumbar Road Rural OP 028736 Broclehurst Rd - Rural OP 028819 Wilsons rd calloul-Sink OP 028829 Allen Road - Rural Ad OP 028829 Burnet Hway - Fire cal OP 028829 Burnet Hway - Fire cal OP 028926 East Nanango Grindsti OP 029056 East Nanango Grindsti OP 029099 Mi Stanley Rd - Rural Ad	reet Sweeping Street Sweeping eet Sweeping reet Sweeping al addressing al addressing al Addressing (I Addressing miaMalar Rd Addressing (choies ressing dressing dressing dressing dressing dressing dressing ane Rd Rural Address ressing Addressing	LAB100 LAB100 LAB100 LAB523.1 WONDSTOI WONDSTOI WONDSTOI WONDSTOI LAB213 WONDSTOI NANSTORE WONDSTOI LAB213 WONDSTOI CAB213 WONDSTOI WONDSTOI WONDSTOI WONDSTOI	RPLT RPLT RPLT RPLT RPLT RSUR RSUR RSUR RSUP RSUP RSUP RSUP RSUP RSUP RSUP RSUR RSUP RSUR RSUP RSUR RSUP RSUP RSUR RSUP RSUR RSUP RSUR RSUP RSUR RSUR RSUR RSUP RSUR RSUP RSUR RSUR RSUP RSUR			406.16 473.85 203.08 2.098.50 28.678.31 72.41 99.77 99.77 99.77 99.77 207.36 99.84 66.21 99.83 2.031.63 99.77 99.84 5.031.63		
OP 028495 Tingoora Township Str OP 028496 Memerambi Township OP 028497 Kumbia Township Str OP 028498 Kingaroy Township Str OP 028630 Haly Creek Road Rura OP 028630 Haly Creek Road Rura OP 028630 Haly Creek Road Rura OP 028720 Navy Bean Road Rura OP 028720 Navy Bean Road Rura OP 028720 Remove trees. Coolabu OP 028730 Remove trees. Coolabu OP 028740 Remove trees. Coolabu OP 02879 Broclehurst Rd - Rural OP 028879 Allen Road - Rural Add OP 028829 Boole Road Rural Add OP 028829 Dugdell Road - Rural Add OP 028829 Burnelt Hway - Fire cal OP 029056 East Nanango Grindsh OP 029059 Mi Stanley Rd - Rural Add OP 029059 Mi Stanley Rd - Rural Add OP 029051 East Wooroolin Rd - Rural Add	reet Sweeping Street Sweeping et Sweeping addressing addressing addressing addressing addressing dressing choies tressing tressing tressing addressing addressing and Rural Address tressing addressing addressing addressing addressing addressing addressing addressing addressing addressing addressing addressing addressing	LAB100 LAB100 LAB100 LAB523.1 WONDSTOI WONDSTOI WONDSTOI WONDSTOI LAB213 WONDSTOI LAB212 WONDSTOI LAB212 WONDSTOI LAB213 WONDSTOI WONDSTOI WONDSTOI	RPLT RPLT RPLT RPLT RPLT RSUR RSUR RSUR RSUP RSUP RSUP RSUP RSUP			406.16 473.85 203.08 2.098.50 28.678.31 72.41 99.84 99.77 99.77 99.77 207.36 99.84 66.21 99.83 2.031.63 99.77 99.84 99.77 99.84 99.77 99.84 99.77		
OP 028495 Tingoora Township Str OP 028496 Memerambi Township OP 028497 Kumbia Township Stre OP 028498 Kingaroy Township Stre OP 0284630 Haly Creek Road Rural o OP 028631 Hamilton Road Rural o OP 028720 Navy Bean Road Rural OP 028721 Iszlaub Road Rural OP 028734 Manumbar Road Rural OP 028776 Remove Iree. Coolabu OP 028776 Broclehurst Rd - Rural OP 02839 Wilsons d caloul-Sink	reet Sweeping Street Sweeping test Sweeping eet Sweeping al addressing addressing addressing (dressing dressing choles choles choles dressing Addressing addressing addressing ane Rd Rural Addres pressing Addressing coad closures ee removal	LAB100 LAB100 LAB100 LAB523.1 WONDSTOI WONDSTOI WONDSTOI UAB213 WONDSTOI LAB213 WONDSTOI LAB213 WONDSTOI LAB213 WONDSTOI WONDSTOI WONDSTOI WONDSTOI LAB440	RPLT RPLT RPLT RPLT RSUR RSUR RSUR RSUR RSUR RSUP RSUP RSUP RSUP RSUP RSUR RSUP RSUR RSUR RSUR RSUR RSUP RSUP RSUR RSUR RSUR RSUP			406.16 473.85 203.08 2.098.50 28.678.31 72.41 99.77 99.77 99.77 99.77 207.36 99.84 66.21 99.83 2.031.63 99.77 99.84 5.031.63		
OP 028495 Tingoora Township Str OP 028496 Memerambi Township OP 028497 Kumbia Township Stre OP 028498 Kingaroy Township Stre OP 028498 Kingaroy Township Str OP 028630 Haly Creek Road Rural a OP 028720 Navy Bean Road Rural OP 028720 Navy Bean Road Rural OP 028721 Iszlaub Road Rural Ad OP 028730 Mary Bean Road Rural OP 028746 Eraclehurst Rd - Rural OP 028756 Eraclehurst Rd - Rural OP 028819 Wilsons rd calout-Sink OP 028828 Boole Road Rural Ad OP 028829 Boole Road Rural Ad OP 028829 Burnett Hway - Fire cal OP 029027 W Dugdel Road - Rural Ad OP 029027 W Dugdel Road - Rural OP 029029 Wilsons draad Rural OP 029029 Wilsons draad Rural OP 029029 Wilsons draad Rural OP 029091 Pamela Dr - Rural Add OP 029099 Mil Stanley Rd - Rural Add OP 029091 Basnley Rd - Rural Add	reet Sweeping Street Sweeping test Sweeping eet Sweeping al addressing addressing addressing (dressing dressing choles choles choles dressing Addressing addressing addressing ane Rd Rural Addres pressing Addressing coad closures ee removal	LAB100 LAB100 LAB100 LAB523.1 WONDSTO WONDSTO WONDSTO UAB213 WONDSTO LAB212 WONDSTO LAB212 WONDSTO LAB213 WONDSTO WONDSTO WONDSTO WONDSTO UAB510	RPLT RPLT RPLT RPLT RPLT RSUR RSUR RSUR RSUR RSUP RSUP RSUP RSUP RSUP RSUP RSUP RSUP RSUR RSUR RSUR RSUR RSUR RSUR RSUR RSUR RSUR RSUR RSUR RSUR RSUR RSUR RSUR RSUR RSUP			406.16 473.85 203.06 2.098.50 28.678.31 72.41 99.84 99.77 99.77 99.77 99.77 207.36 99.84 66.21 99.84 66.21 99.83 2.031.63 99.77 99.77 467.88 222.59 221.57		
OP 028495 Tingoora Township Str OP 028496 Memerambi Township OP 028497 Kumbia Township OP 028497 Kumbia Township Stre OP 028498 Kingaroy Township Stre OP 028630 Haly Creek Road Rural OP 028720 Navy Bean Road Rural OP 028720 Navy Bean Road Rural OP 028721 Iszlaub Road Rural Ad OP 028720 Remove tree. Coolabu OP 028730 Remove tree. Coolabu OP 02874 Manumbar Road Rural OP 02879 Or Remove tree. Coolabu OP 02879 Bione Road Rural Ad OP 028819 Wilsons rd callout-Sink OP 028829 Boole Road Rural Ad OP 028829 Burnett Hway - Fire cal OP 028829 Surget Road - Rural Ad OP 029091 Pamela Dr - Rural Ad OP 029091 Pamela Dr - Rural Ad OP 029091 Banley Rd - Rural Ad OP 029140 Boardmans Road - Tre OP 029140 Boardmans Road - Tre OP 029140 Callul Fisher st dama OP 029275 Mary Street Supervisio	reet Sweeping Street Sweeping eet Sweeping eet Sweeping addressing addressing addressing addressing addressing didessing choles tressing dessing addressing one Rd Rural Addres tressing one Rd Rural Addres tressing addressing one Rd Rural Addres tressing addressing	LAB100 LAB100 LAB100 LAB523.1 WONDSTOI WONDSTOI WONDSTOI WONDSTOI LAB213 WONDSTOI LAB212 WONDSTOI LAB213 WONDSTOI LAB213 WONDSTOI WONDSTOI WONDSTOI WONDSTOI WONDSTOI WONDSTOI WONDSTOI WONDSTOI UAB212 LAB212 LAB212 LAB212 LAB212 LAB212 LAB212	RPLT RPLT RPLT RPLT RPLT RSUR RSUR RSUR RSUR RSUP RSUP RSUP RSUR RSUR RSUR RSUR RSUR RSUR RSUR RSUR RSUR RSUR RSUR RSUR RSUP RSUR RSUR RSUR RSUR RSUR RSUP RSUR RSUP RSUR			406.16 473.85 203.06 2.098.50 28.678.31 72.41 99.77 99.77 99.77 99.77 207.36 99.84 66.21 99.83 2.031.63 99.77 99.84 66.21 99.83 2.031.63 99.77 467.88 232.59 221.57 33.47		
OP.028495 Tingoora Township Str OP.028496 Memerambi Township OP.028497 Kumbia Township Str OP.028498 Kingaroy Township Str OP.028498 Kingaroy Township Str OP.028630 Haly Creek Road Rura OP.028630 Haly Creek Road Rura OP.028720 Navy Bean Road Rura OP.028710 Remove tree. Coolabu OP.028736 Broclehurst Rd - Rural OP.028796 Broclehurst Rd - Rural OP.028796 Broclehurst Rd - Rural OP.028879 Allen Road - Rural Add OP.028879 Allen Road - Rural Add OP.028879 Sumet Hway - Fire ca OP.028056 East Nanango Grindsh OP.029056 East Nanango Grindsh OP.029199 Mistanley Rd - Rural / OP.02916 East Wooroolin Rd - R OP.02916 Callout Fisher st dama OP.029282 Ellemmer d OP.029282 Ellemmer d	reet Sweeping Street Sweeping reet Sweeping a addressing a addressing bl Addressing ddressing l Addressing choles ressing dressing dressing dressing dressing ddressing addressing addressing addressing cone Rd Rural Addres ressing addressing addressing cone Rd Rural Addres ressing addressing cone addressing cone addressing cone addressing addressing addressing addressing cone addressing addressing addressing addressing addressing addressing	LAB100 LAB100 LAB100 LAB523.1 WONDSTOI WONDSTOI WONDSTOI WONDSTOI UAB213 WONDSTOI LAB212 WONDSTOI LAB213 WONDSTOI UADSTOI WONDSTOI LAB212 LAB212 LAB212 LAB212 LAB212 LAB212 LAB212 LAB212 LAB212 LAB212 LAB212	RPLT RPLT RPLT RPLT RPLT RPLT RSUR RSUR RSUR RSUP RSUP RSUP RSUP RSUP RSUR RSUR RPLT RSUR RSUR RSUR RSUP RSUR RSUP RSUR RSUR RSUP RSUR RSUR RSUR RSUP RSUP RSUP RSUR			406.16 473.85 203.06 2.098.50 28.678.31 72.41 99.84 99.77 99.77 99.77 207.36 99.81 66.21 99.83 2.031.63 99.84 66.21 99.84 66.21 99.84 202.157 33.47 109.57 0.00		
OP 028495 Tingoora Township Str OP 028496 Memerambi Township OP 028497 Kumbia Township Str OP 028498 Kingaroy Township Str OP 028498 Kingaroy Township Str OP 028630 Haly Creek Road Rura OP 028720 Navy Bean Road Rura OP 028721 Izzlaub Road Rural Ad OP 028730 Remove tree. Coolabu OP 028770 Remove tree. Coolabu OP 028879 Bioclehurst Rd - Rural OP 028872 Boole Road Rural Ad OP 028882 Boole Road Rural Ad OP 028882 Boole Road Rural Ad OP 028882 Boole Road Rural Ad OP 029056 East Nanango Grindst OP 029056 East Nanango Grindst OP 029059 Mi Stanley Rd - Rural Ad OP 029059 Calout Fisher st dama OP 029140 Boardmans Road - Tre OP 029145 Mary Street Supervisio OP 03003 Huston Road - Rural Ad	reet Sweeping Street Sweeping et Sweeping et Sweeping a ddressing a ddressing a ddressing a ddressing ddressing choies ch	LAB100 LAB100 LAB100 LAB523.1 WONDSTOI WONDSTOI WONDSTOI WONDSTOI LAB213 WONDSTOI LAB213 WONDSTOI LAB213 WONDSTOI LAB213 WONDSTOI WONDSTOI LAB212 LAB	RPLT RPLT RPLT RPLT RPLT RPLT RPLT RPLT RSUR RSUR RSUR RSUP RSUP RSUP RSUP RSUP RSUR			406.16 473.85 203.06 2.098.50 28.678.31 72.41 99.77 99.77 99.77 207.36 99.77 207.36 99.84 66.21 99.83 2.031.63 99.77 99.84 99.77 99.84 66.21 99.83 2.031.63 99.77 467.88 222.59 221.57 33.47 109.57 0.00		
OP.028495 Tingoora Township Str OP.028496 Memerambi Township OP.028497 Kumbia Township Str OP.028498 Kingaroy Township Str OP.028498 Kingaroy Township Str OP.028630 Haly Creek Road Rural OP.028720 Navy Bean Road Rural OP.028720 Navy Bean Road Rural OP.028720 Navy Bean Road Rural OP.028720 Remove trees. Coolabu OP.028730 Remove trees. Coolabu OP.02879 Remove trees. Coolabu OP.028879 Milsons rd callout-Sink OP.028829 Boole Road Rural Add OP.028829 Boole Road Rural Add OP.028829 Dugdell Road - Rural Add OP.028829 Nurett Hway - Fire cal OP.029056 East Nanango Grindsk OP.029057 W Dugdell Road Rural Add OP.029057 W Dugdell Road Road Add OP.029057 Stanley Rd - Rural Add OP.029058 East Nanango Grindsk OP.029059 Mil Stanley Rd - Rural Add OP.029140 Boardmans Road - Tre OP.029140 Boardmans Road - Tre OP.029140 Boardmans Road - Tre OP.029159 Callout Fisher st dama OP.029030 Huston Road - Rural Add OP.029030 Huston Road - Rural Add OP.030004 Burya Highway - Rural OP.030005 Golf View Drive - Rural	reet Sweeping Street Sweeping et Sweeping addressing addressing addressing addressing addressing addressing addressing choies tressing tressing tressing one Rd Rural Addres tressing one Rd Rural Addres tressing one Rd Rural Addres tressing one Rd Rural Addres tressing addressing	LAB100 LAB100 LAB100 LAB523.1 WONDSTO WONDSTO WONDSTO WONDSTO LAB213 WONDSTO LAB213 WONDSTO LAB213 WONDSTO WONDSTO WONDSTO LAB214 WONDSTO LAB212 WONDSTO LAB213 WONDSTO LAB213 WONDSTO LAB213 WONDSTO LAB213 WONDSTO LAB213 WONDSTO LAB213 WONDSTO LAB213 WONDSTO LAB213 WONDSTO LAB213 WONDSTO LAB213 WONDSTO LAB213 WONDSTO LAB213 WONDSTO LAB213 WONDSTO LAB213 WONDSTO LAB213 WONDSTO LAB213 WONDSTO LAB213 WONDSTO LAB212 LAB213 LAB212 LAB212 LAB213	RPLT RPLT RPLT RPLT RPLT RSUR RSUR RSUR RSUR RSUR RSUP RSUP RSUP RSUR RSUP RSUR RSUR RSUR RSUP RSUP RSUR			406.16 473.85 203.06 2.098.50 28.678.31 72.41 99.84 99.77 99.77 99.77 99.90 83.88 99.77 207.36 99.84 66.21 99.84 66.21 99.83 2.031.63 99.77 467.88 232.59 221.57 33.47 109.57 0.00 90.11 66.58 66.38		
OP 028495 Tingoora Township Str OP 028496 Memerambi Township OP 028497 Kumbia Township Str OP 028498 Kingaroy Township Str OP 028498 Kingaroy Township Str OP 028498 Kingaroy Township Str OP 028614 Hamilton Road Rural Ad OP 028720 Navy Bean Road Rural OP 02871 Izzlaub Road Rural Ad OP 028730 Remove tree. Coolabu OP 028796 Broclehurst Rd - Rural OP 028879 Allen Road - Rural Ad OP 028872 Burnet Hway - Firs ca OP 028872 Wilsons rd callout-Sink OP 028882 Dugdel Road - Rural Ad OP 028882 Dugdel Road - Rural Ad OP 028893 Wilsons rd callout-Sink OP 029027 W Dugdel Road Rural OP 029030 Pamela Dr - Rural Ad OP 029041 Banley Rd - Rural A OP 02916 East Wooroolin Rd - R OP 029169 Callout Fisher st dama OP 029242 Ellesmere rd OP 029242 Ellesmere rd OP 029003 Huston Road - Rural Ad OP 030004 Burya Highway - Rural OP 030005 Goft View Drive - Rural	reet Sweeping Street Sweeping eet Sweeping reet Sweeping al addressing of Addressing al Addressing al Addressing (choies ressing Addressing (choies ressing Addressing Addressing Addressing Addressing Addressing Addressing addressing addressing addressing addressing addressing (choies choies ressing Addressing Addressing (choies choies ressing Addressing (choies choies choies choies addressing (choies choies choies addressing (choies choies choies (choies choies choies (choies choies (choies choies (choies choies (choies choies (choies choies (choies (choies) (choies (choies) (choies (choies) (choies) (choies (choies)	LAB100 LAB100 LAB100 LAB523.1 WONDSTOI WONDSTOI WONDSTOI LAB213 WONDSTOI LAB212 WONDSTOI LAB212 WONDSTOI LAB213 WONDSTOI LAB213 WONDSTOI WONDSTOI UAB212 LAB213 LAB213 WONDSTOI LAB213 WONDSTOI LAB213 WONDSTOI LAB213 WONDSTOI LAB213 WONDSTOI LAB213 WONDSTOI LAB213 WONDSTOI LAB213 WONDSTOI LAB213 WONDSTOI LAB213 WONDSTOI LAB213 WONDSTOI LAB213 WONDSTOI LAB213 WONDSTOI LAB213 WONDSTOI LAB213 WONDSTOI LAB213 WONDSTOI LAB213 WONDSTOI LAB213 WONDSTOI LAB212 LAB213 LA	RPLT RPLT RPLT RPLT RPLT RPLT RPLT RSUR RSUR RSUR RSUP RSUP RSUP RSUP RSUP RSUP RSUR RSUR RSUR RSUR RPLT RSUR RSUR RSUR RSUP RSUP RSUR RSUR RSUR RSUR RSUR RSUR RSUR RSUP RSUP RSUP RSUR			406.16 473.85 203.06 2.098.50 28.678.31 72.41 99.84 99.77 99.77 99.77 207.36 99.81 66.21 99.83 2.031.63 99.77 99.84 66.21 99.83 2.031.63 99.77 467.88 232.59 221.57 33.47 109.57 0.00 90.11 66.58 66.38		
OP 028495 Tingoora Township Str OP 028496 Memerambi Township OP 028497 Kumbia Township Str OP 028498 Kingaroy Township Str OP 028498 Kingaroy Township Str OP 028630 Haly Creek Road Rura OP 028720 Navy Bean Road Rura OP 028721 Iszlaub Road Rural Ad OP 028720 Remove trees. Coolabu OP 028879 Remove trees. Coolabu OP 028879 Missons of callout-Sink OP 028829 Borole Road Rural Ad OP 028929 Burnett Hway - Fire cal OP 029056 East Nanango Grindski OP 029091 Pamela Dr - Rural Ad OP 029092 Mi Stanley Rd - Rural Ad OP 029092 Burnet I Kooroolin Rd - R OP 029140 Boardmans Road - Tre OP 029140 Boardmans Road - Tre OP 029140 Boardmans Road - Tre OP 029149 Stanley Rd - Rural Ad OP 02929140 Boardmans Road - Tre OP 029149 Stanley Rd - Rural Ad OP 029140 Boardmans Road - Tre OP 029140	reet Sweeping Street Sweeping eet Sweeping reet Sweeping al addressing of Addressing al Addressing al Addressing (choies ressing Addressing (choies ressing Addressing Addressing Addressing Addressing Addressing Addressing addressing addressing addressing addressing addressing (choies choies ressing Addressing Addressing (choies choies ressing Addressing (choies choies choies choies addressing (choies choies choies addressing (choies choies choies (choies choies choies (choies choies (choies choies (choies choies (choies choies (choies choies (choies (choies) (choies (choies) (choies (choies) (choies) (choies (choies)	LAB100 LAB100 LAB100 LAB523.1 WONDSTO WONDSTO WONDSTO WONDSTO LAB213 WONDSTO LAB213 WONDSTO LAB213 WONDSTO WONDSTO WONDSTO LAB214 WONDSTO LAB212 WONDSTO LAB213 WONDSTO LAB213 WONDSTO LAB213 WONDSTO LAB213 WONDSTO LAB213 WONDSTO LAB213 WONDSTO LAB213 WONDSTO LAB213 WONDSTO LAB213 WONDSTO LAB213 WONDSTO LAB213 WONDSTO LAB213 WONDSTO LAB213 WONDSTO LAB213 WONDSTO LAB213 WONDSTO LAB213 WONDSTO LAB213 WONDSTO LAB212 LAB213 LAB212 LAB212 LAB213	RPLT RPLT RPLT RPLT RPLT RSUR RSUR RSUR RSUR RSUR RSUP RSUP RSUP RSUR RSUP RSUR RSUP RSUR RSUP RSUP RSUR			406.16 473.85 203.06 2.098.50 28.678.31 72.41 99.84 99.77 99.77 99.77 99.90 83.88 99.77 207.36 99.84 66.21 99.84 66.21 99.83 2.031.63 99.77 467.88 232.59 221.57 33.47 109.57 0.00 90.11 66.58 66.38		

Grand Total

2,350,537.52

Read Manmanan Dipendition Report

ac at 71 himmon 2016

Page 17117

40,669.78 2,391,207.30

13.5 IS - 2556662 - Monthly Works for Queensland (W4Q) Grant Projects Report -Round Two

Document Information

- ECM ID 2556662
- Author General Manager Finance
- Date 4 December 2018

Précis

Report on the Works for Queensland (W4Q) Grant Projects Report - Round Two as at 30 November 2018.

Summary

The following information provides a snapshot of the Works for Queensland (W4Q) Grant Projects Report - Round Two as at 30 November 2018.

Officer's Recommendation

That the Works for Queensland (W4Q) Grant Projects Report - Round Two as at 30 November 2018 be received.

W4Q Grant Projects Report - Round Two as at 30 November 2018

Capital Projects

Financial Project Number	Project Code	Project Description	Project Budget	Life to Date Actual Expenditure as at 30-Nov-2018	Commitments	Total Project Cost (inc). Commitments)
100621	005341	W4Q Rd2 - DW - Parker Road, Ellesmere	5,314.00	94,686.29	0.00	94,686.29
100621	005342	W4Q Rd2 - DW - Mant Street, Kingaroy	2,642.00	17,357.58	0.00	17,357.58
100621	005343	W4Q Rd2 - DW - Williams Road, Bernarkin	11,393.00	38,129.97	0.00	38,129.97
100621	005344	W4Q Rd2 - DW - Mt Stanley Road, Nanango	0.00	10,477.01	0.00	10,477.01
100621	005345	W4Q Rd2 - DW - Ironpot Roads	2,402.00	17,597.57	0.00	17,597.57
100621	005346	W4Q Rd2 - DW - Mustons Road, Haly Creek	15,250.00	24,750.28	0.00	24,750.28
100621	005348	W4Q Rd2 - DW - Premier Drive, Kingaroy	298,762.00	2,515.51	0.00	2,515.51
100621	005349	W4Q Rd2 - DW - Boonenne Road, Goodger	10,105.00	9,894.67	0.00	9,894.67
100622	005350	W4Q Rd2 - DW - Coverty Road, Ballogie	39,730.00	342.65	0.00	342.65
100622	005351	W4Q Rd2 - DW - T H Burns Rd/Coverty	162,527.00	280,286.18	138,000.00	418,286.18
100622	005352	W4Q Rd2 - GR - Alice Creek Road	56,305.00	143,694.73	0.00	143,694.73
100622	005353	W4Q Rd2 - GR - Wesslings Road, Murgon	11,732.00	38,268.29	0.00	38,268.29
100622	005354	W4Q Rd2 - GR - Bullcamp Road, Bullcamp	49,985.00	18,150.17	0.00	18,150.17
100622	005355	W4Q Rd2 - GR - Bullcamp Runnymede Road	39,368.00	85,632.42	0.00	85,632.42
100622	005356	W4Q Rd2 - GR - Dangore Mt Road	99,365.00	635.32	0.00	635.32
100622	005357	W4Q Rd2 - GR - Farrers Road	10,857.00	39,143.20	0.00	39,143.20
100622	005358	W4Q Rd2 - GR - Haly Creek Road, Goodger	0.00	105,141.69	0.00	105,141.69
100622	005359	W4Q Rd2 - GR - Kumbia Back Road, Benair	0.00	73,824.97	0.00	73,824.97
100622	005360	W4Q Rd2 - GR - Maidenwell Upper Yarraman	20,968.00	29,031.92	0.00	29,031.92
100622	005361	W4Q Rd2 - GR - Redvale Road, Booie	8,803.00	66,196.78	0.00	66,196.78
100622	005362	W4Q Rd2 - GR - Weens Road, Kingaroy	38,739.00	61,260.67	0.00	61,260.67
100622	005363	W4Q Rd2 - GR - Wicks Road, Gordonbrook	0.00	53,843.35	0.00	53,843.35
100622	005501	W4Q Rd2 - GR - To Be Allocated	617,190.00			0.00
100623	005364	W4Q Rd2 - FP - Haly Street, Kingaroy	13,120.00	250,114.46	0.00	250,114.46
100623	005365	W4Q Rd2 - FP - Home Street, Nanango	73,301.00	6,701.53	0.00	6,701.53
100623	005366	W4Q Rd2 - FP - Rodney Street, Proston	0.00	50,696.91	0.00	50,696.91
100623	005367	W4Q Rd2 - FP - Haly Street, Worldai	22,675.00	120,314.92	0.00	120,314.92
100623	005368	W4Q Rd2 - FP - Murgon Footpath	461,874.00	25,090.68	9,600.00	34,690.68
100623	005395	W4Q Rd2 - FP - Hart Street, Blackbutt	0.00	69,336.47	0.00	69,336.47
100624	005369	W4Q Rd2 - KTH - Forecourt	20,256.00	59,744.07	0.00	59,744.07
100624	005370	W4Q Rd2 - KTH - Stage lights upgrade	4,647.00	40,353.49	0.00	40,353.49
100625	005371	W4Q Rd2 - K'roy Depot - lights to LED	3,672.00	31,328.17	0.00	31,328.17
100626	005372	W4Q Rd2 - Kingarov VIC - Re-sheet roof	59,834.00	152,435.09	0.00	152,435.09
100627	005373	W4Q Rd2 - WSP - Replace disabled chair	58,171.00	64,499.10	3,904 45	68,403.55
100627	005374	W4Q Rd2 - NSP - General building repairs	23,958.00	88,424.83	0.00	88,424.83
100628	005375	W4Q Rd2 - Wondai Admin - Replace roof	50,293.00	52,825,65	5,050.54	57,876.19
100629	005376	W4Q Rd2 - Ringsfield House - Gen repairs	34,104.00	63,304.17	90.91	63,395.08
100630	005377	W4Q Rd2 - Nanango Admin & Library	0.00	-5,360.30	1,543.86	-3,816.44
100631	005378	W4Q Rd2 - Boondooma Homestead	47,360.00	46,903.69	0.00	46,903.69
100632	005379	W4Q Rd2 - LBPCH - Telehealth capacity	0.00	14.55	0.00	14.55
100633	005380	W4Q Rd2 - O'Neil Square - Stage area	14.104.00	10,286.03	0.00	10.286.03
100634	005381	W4Q Rd2 - K'roy Aerodrome - Relocate gen	3,335.00	26,664.70	0.00	26,664.70
100634	005382	W4Q Rd2 - K'roy Aerodrome - Replace file	1,501.00	8,498.96	0.00	8,498.96
100634	005383	W4Q Rd2 - K'roy Aerodrome - Replace roof	78,594.00	50,177.04	31,388.00	81,565.04
100635	005384	W4Q Rd2 - Gordonbrook Dam - day use area	14.985.00	14.55	0.00	14.55
100636	005385	W4Q Rd2 - Dingo Park - shelters & paths	0.00	50.000.00	0.00	50.000.00
100636	005386	W4Q Rd2 - Murgon Youth Park - pathing	0.00	20.000.00	0.00	20.000.00
100637	005387	W4Q Rd2 - Bollards - Wooroolin Carpark	71,304.00	7.776.46	0.00	7.776.46
100637	005388	W4Q Rd2 - Bollards - Rest areas	0.00	20,919.09	0.00	20,919.09
100637	005389	W4Q Rd2 - Bollards - Mt Wooroolin	654.00	12,345.95	0.00	12.345.95
100637	005390	W4Q Rd2 - Bollards - Mit Wooldonn W4Q Rd2 - Bollards - Rotary Park	1.445.00	10.555.33	0.00	10,555,33
100638	005391	W4Q Rd2 - Boondooma Dam	6,380.00	53,975.25	1 447 14	55.422.39
100639	005392	W4Q Rd2 - BP Walking Track - rubber	893.00	34,107.05	0.00	34,107.05
100000	0000002	Total Capital Projects	2,567,897.00	2,632,909.11	191.024.90	2,823,934.01

Operational Projects

Financial Project Number	Project Code	Project Description	Project Budget	Life to Date Actual Expenditure as at 30-Nov-2018	Commitments	Total Project Cost (incl. Commitments)
100640	005393	W4Q Rd2 - MTH - Replace loading dock, security lighting & security fencing repairs	10,000.00	9,233.64		9,233.64
	Total Operational Projects		10,000.00	9,233.64	0.00	9,233.64
		Total W4Q Grants	2,577,897.00	2,642,142.75	191,024.90	2,833,167.65

14. Confidential Section

14.1 CONF - 2550407 - Operation of the Kingaroy Recycle Shop

Document Information

IR No	2550407
Author	Manager Environment and Waste Services
Endorsed By	General Manager Corporate Services
Date	4 December 2018

Reason for Confidentiality

This report is **CONFIDENTIAL** in accordance with Section 275(1)(e) of the Local Government Regulation 2012, which permits the meeting to be closed to the public for business relating to the following:

(e) contracts proposed to be made by it

14.2 CONF - 2556657 - Finalisation of Tenders for Pest Management Services in the South Burnett Region.

Document Information

ECM ID 2556657

Author Coordinator Natural Resource Management

Endorsed

By General Manager – Corporate Services

Date 3 December 2018

Reason for Confidentiality

This report is **CONFIDENTIAL** in accordance with Section 275(1)(e) of the Local Government Regulation 2012, which permits the meeting to be closed to the public for business relating to the following:

(e) contracts proposed to be made by it